### 4. Lands 20/20 Review

#### Cynthia Wilkerson

Lands Division Manager, Wildlife Program

#### Lisa Coffman

Lands 20/20 Coordinator



#### Lands 20/20 Introduction





Lands 20/20: A Clear Vision for the Future "Protecting our unique quality of life by maintaining a citizen-supported portfolio of lands to sustain Washington's diverse fish and wildlife and their habitats into the next century."

Permanent Agency Commitment

#### Today's Agenda:

- 1. Why?
- 2. How?
- 3. What?
- 4. Next Steps



## Why Does WDFW Buy Land? Protecting Land and Water for Wildlife and People



In service to our Mission

RCW 79a.15 – Acquisition of Habitat Conservation and Outdoor Recreation Lands

"It is therefore the policy of the state to acquire as soon as possible the most significant lands for wildlife conservation and outdoor recreation purposes before they are converted to other uses, and to develop existing public recreational land and facilities to meet the needs of present and future generations."

#### Specifically, to:

- Conserve and restore the diversity of Washington's fish and wildlife species and habitats
- Enhance sustainable fishing, hunting and other wildlife-related outdoor opportunities
- Improve management of current WDFW Lands
- Preserve working lands for agriculture, forestry, and other sectors of the outdoor economy, particularly in rural areas



## **Questions WDFW Asks**Protecting Land and Water for Wildlife and People



- Willing seller
- Partnerships
- Best Conservation Alternatives?
- Conservation easements?
- Long-term opportunities and ecological values
- Larger, contiguous habitats
- Ecological and social importance
- Access/recreation value
- Local community value



## Goal 1: Conserve and protect native fish and wildlife: Aquatic Habitats

- Freshwater wetlands
- Instream (stream and associated floodplains)
- Marine
- Instream flow/ Water Rights







## Goal 1: Conserve and protect native fish and wildlife: Critical Habitat for Specific Species

- Winter range for ungulates in eastern WA
- Priority habitat for ESA listed salmon, steelhead and bull trout
- Listed species: pygmy rabbit, sage and sharp-tailed grouse
- Columbian white-tailed deer, Western gray squires, nest sites for Golden Eagles or Ferruginous hawks









#### Goal 1: Conserve and protect native fish and wildlife:

#### Terrestrial Habitats

- Old-growth forests east Cascades/west, Mature Forests
- Eastside mature pine forest or oak/pine association and Oregon white oak woodlands
- Shrubsteppe, Eastside Steppe, Juniper Savannah
- Herbaceous Balds, Westside Prairie
- Channeled Scablands
- Connectivity
- Climate Change
   Resilience









### Goal 2: Provide sustainable fishing, hunting and other wildlife-related recreational and commercial experiences

- Provide access to water and lands already held in public ownership
- Secure private lands historically open to public recreation
- Secure access to marine shorelines for fishing and shellfish harvest
- Expand freshwater boat access (Lower Spokane, Lower Columbia)
- Secure lands that provide quality hunting opportunities and wildlife watching opportunities.





Goal 3: Promote a healthy economy, protect community character, maintain an overall high quality of life, and deliver high quality customer service

Goal 4: Build an effective and efficient organization by supporting our workforce, improving business processes, and investing in technology



- Prevent or ameliorate wildlife damage or conflicts
- Provide or maintain administrative access
- Achieve shared goals with partners (open spaces as part of GMA/SMA, community character)
- Secure private in-holdings to support management of existing WDFW-managed lands
- Secure access to lands needed to maintain hatchery intake structure or other necessary hatchery infrastructure




### **Acquisition Steps**

Scoping and Need


Lands 20/20

**Funding** 



Land Transaction

> Integrating Ownership



### **Acquisition Steps**

Scoping and Need

Lands 20/20

Funding







Land Transaction

> Integrating Ownership



#### Lands 20/20 Policy and Procedure

#### **Policy 6010 Acquiring and Disposing of Real Property**

- All acquisitions require Lands 20/20 assessment and approval
- Exempt vs Expedited Review

#### **Lands 20/20 Standard Operating Procedure**

- Statewide coordinator/ Lands Agents in Regions
- Standard Application
- Cross-programmatic review in Regions
- Statewide Technical Review
- Tribal Consultation
- EMT Review
- Public Review
- Commission Briefing
- Director's Decision
- Approval lasts 6 years





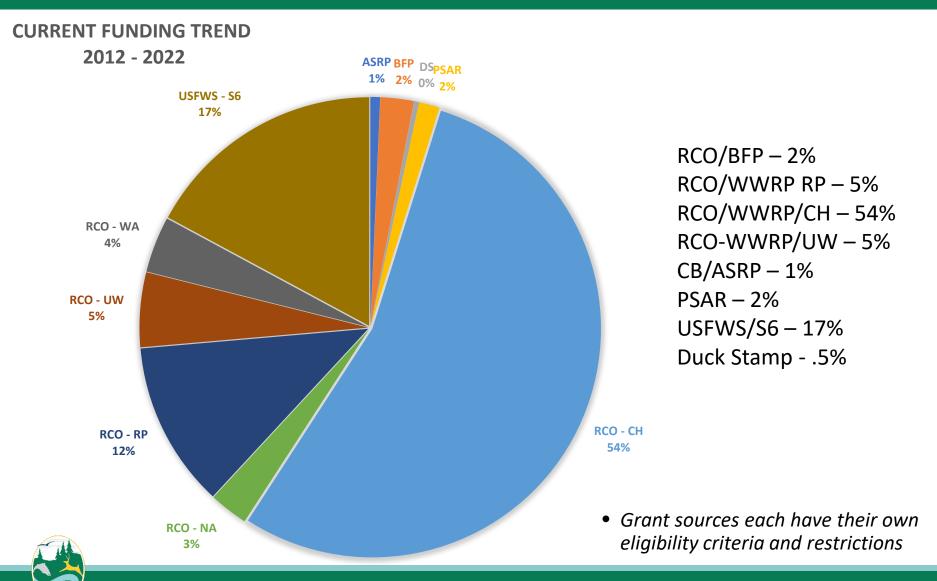
#### Lands 20/20 Key Components



- Fish and Wildlife, Habitat conservation value
- Landscape connectivity and restoration value
- Recreation value
- Threat of conversion
- Understanding key elements of ownership (water rights, fish passage, other management challenges)
- Outreach to tribes, local community, and public interests and perspectives



### Acquisition Funding Sources



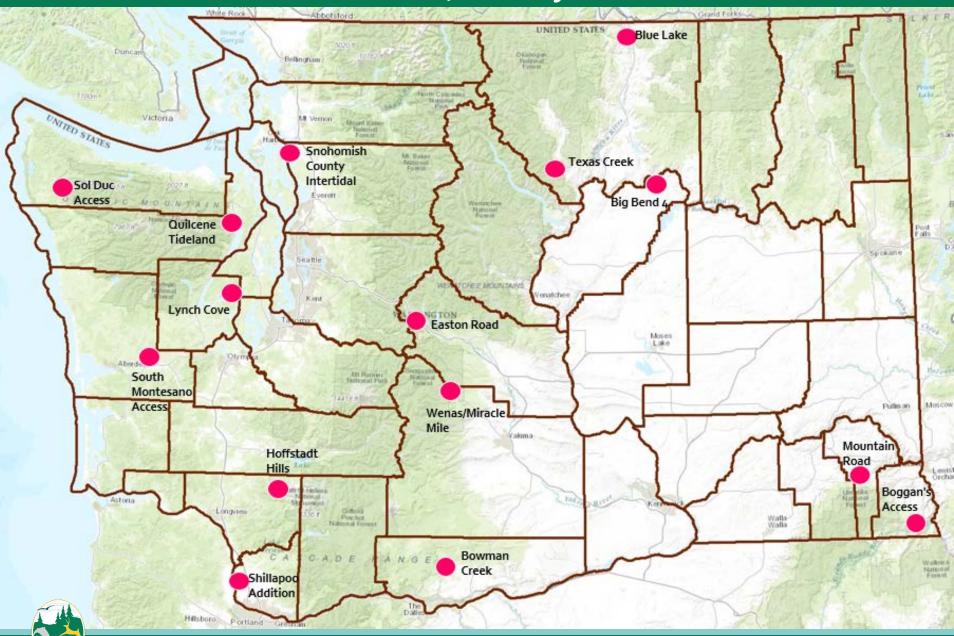
### Lands Transaction Steps



- Letter of Intent
- Due Diligence:
  - Title review
  - Water rights review
  - Culvert review
  - RMAP review
  - Environmental site assessment
  - Baseline inventory
- Appraisal and Review Appraisal
  - Just Compensation
- Offer/negotiation
- Tribal consultation
- Commission Approval
- Open Escrow/Close
- Post-closing



#### 2022 Lands 20/20 Projects

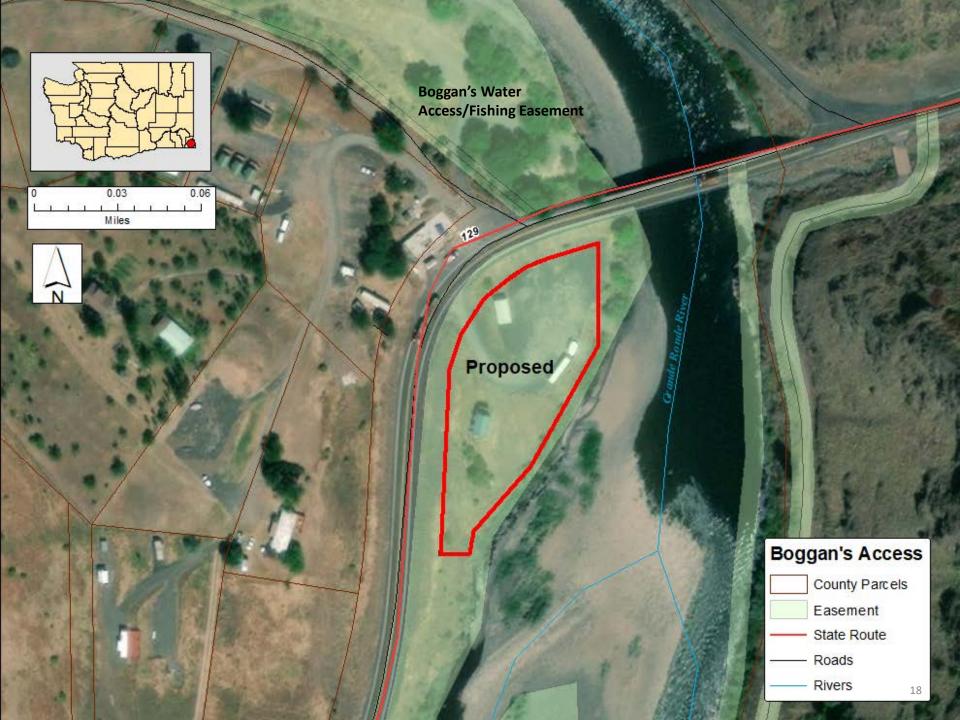


## **Boggan's Access Asotin County**

#### 1.1 acres, fee title

- Adjacent to WDFW Water Access
- Boat launch
- Additional parking
- Fishing
- Boating





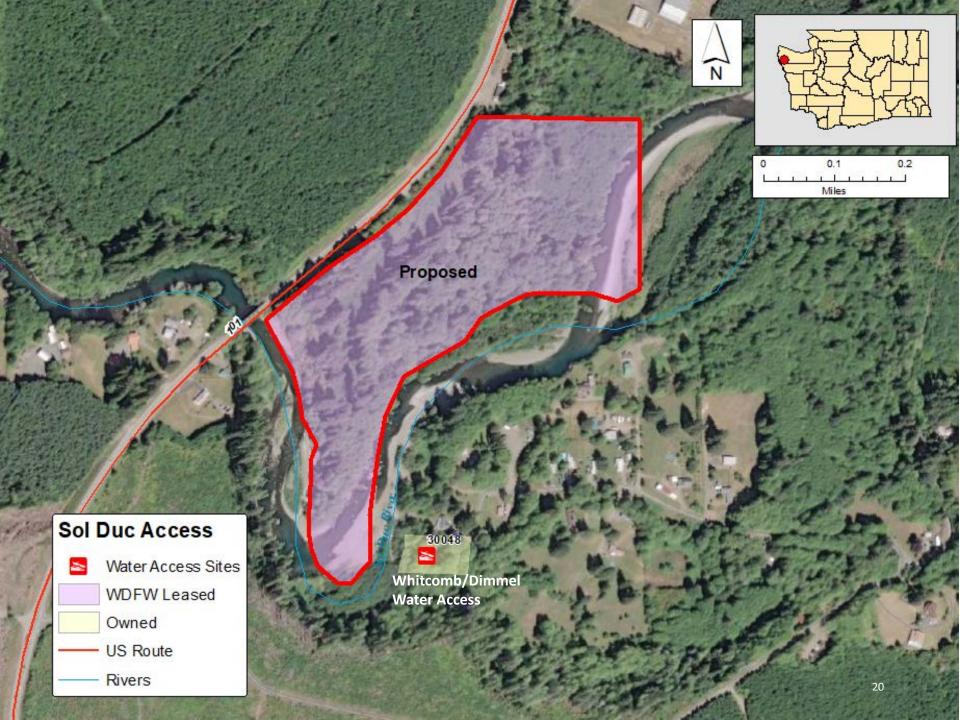
## **Sol Duc Access Clallam County**

38.12 acres, fee title

- Water access
- Boating
- Fishing





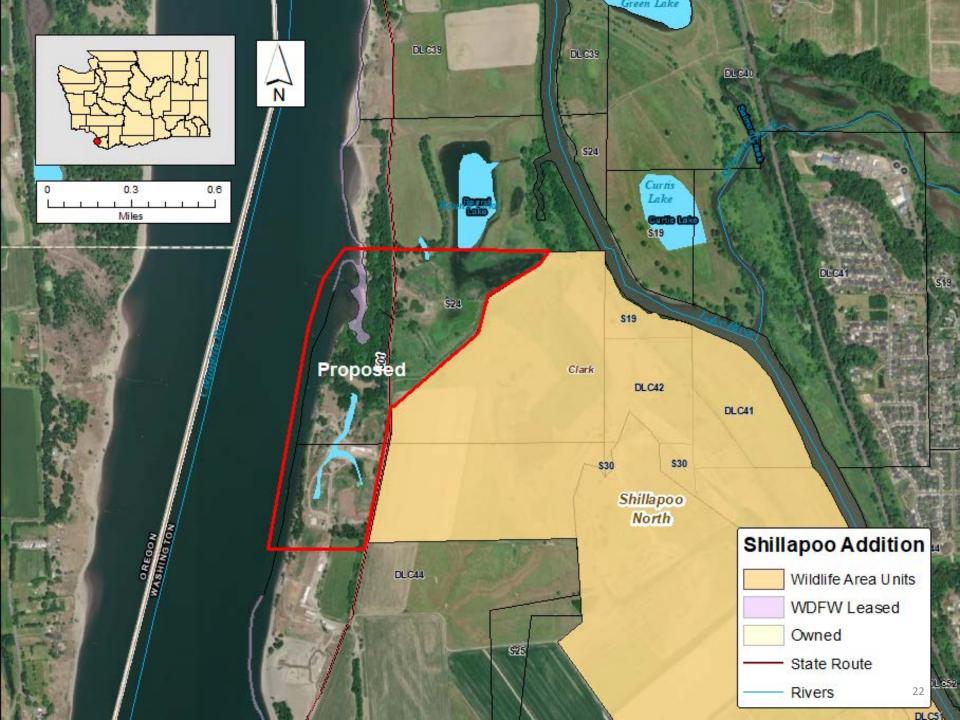


#### Shillapoo Addition Clark County

90 acres, fee title

- Shoreline and riparian habitats
- Salmonid restoration wetland habitat
- Hunting
- Fishing
- Wildlife viewing



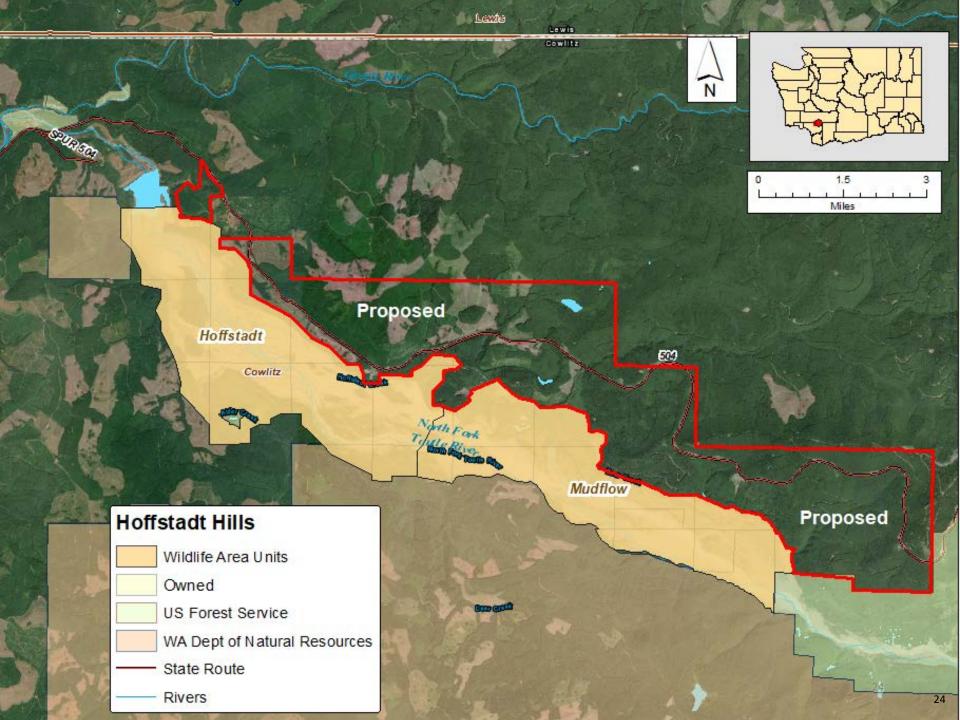


## **Hoffstadt Hills Cowlitz County**

Up to 7,300 acres, fee title

- Elk winter range habitat
- Steelhead and coho spawning and rearing areas
- 17 miles of steam and riparian habitat
- Diverse landscape
- Hunting,
- Wildlife viewing
- Fishing
- Hiking
- Horseback riding





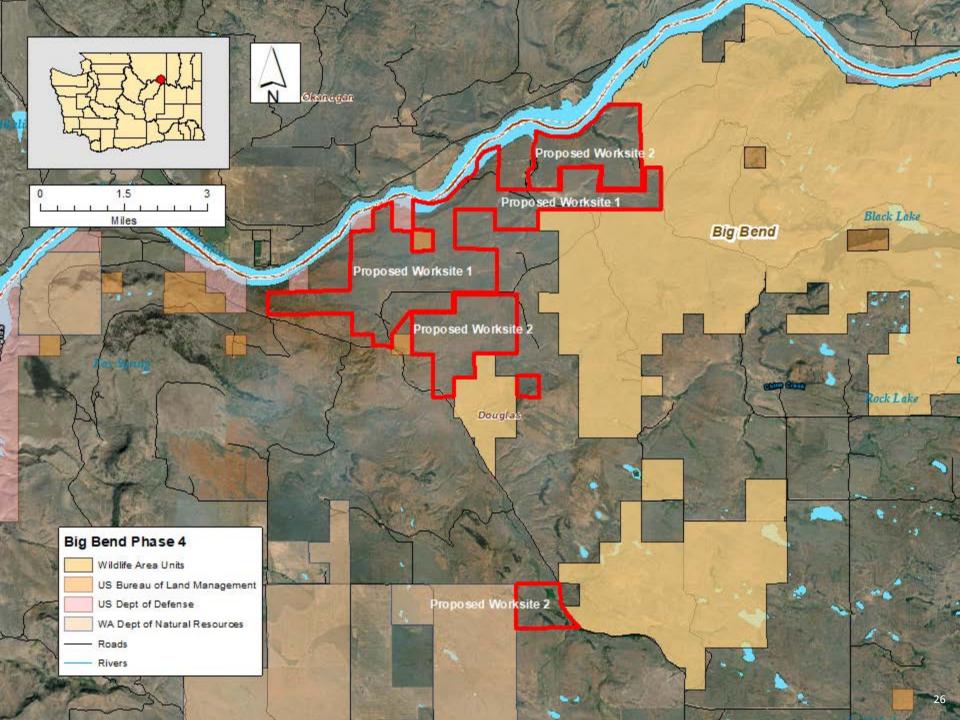
## Big Bend Phase 4 Douglas County

3,425 acres, fee title

- 2 separate worksites
- Sharp-tailed grouse
- Washington ground squirrel
- Golden eagle
- Protection of shrubsteppe and riparian habitats
- Mule deer
- Turkey
- Waterfowl
- Fishing
- Hunting





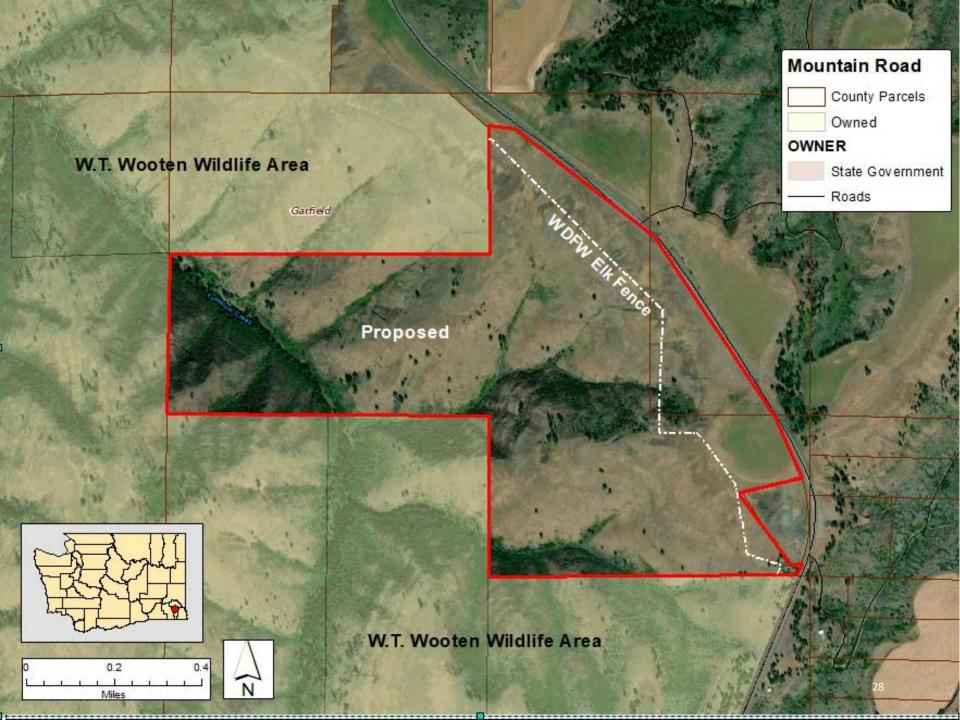


## **Mountain Road Garfield County**

285 acres, fee title

- Existing elk fence
- Blue Mountain elk herd critical calving area.
- Bighorn sheep
- Western toad
- Lewis' woodpecker
- Hunting
- Hiking
- Wildlife viewing





#### South Montesano Access Grays Harbor County

1 acre, fee title

- Expand the water access site
- Parking
- Fishing
- Boating recreation






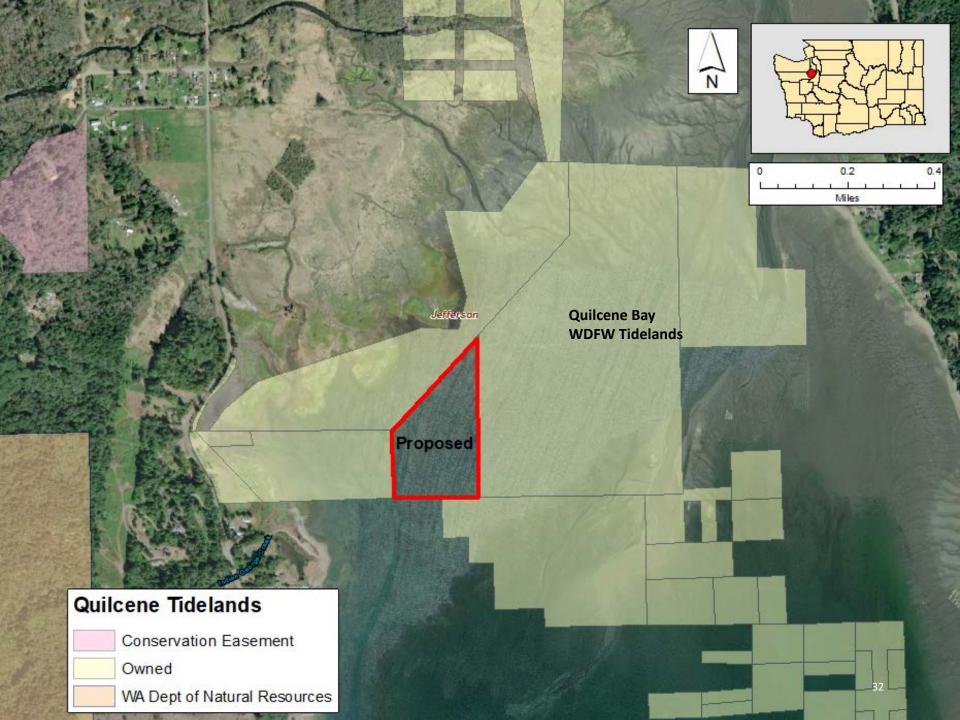


#### Quilcene Tidelands Jefferson County

15 acres, fee title

- Tideland
- Shellfish harvest
- Tideland exploration
- Waterfowl hunting
- Wildlife viewing




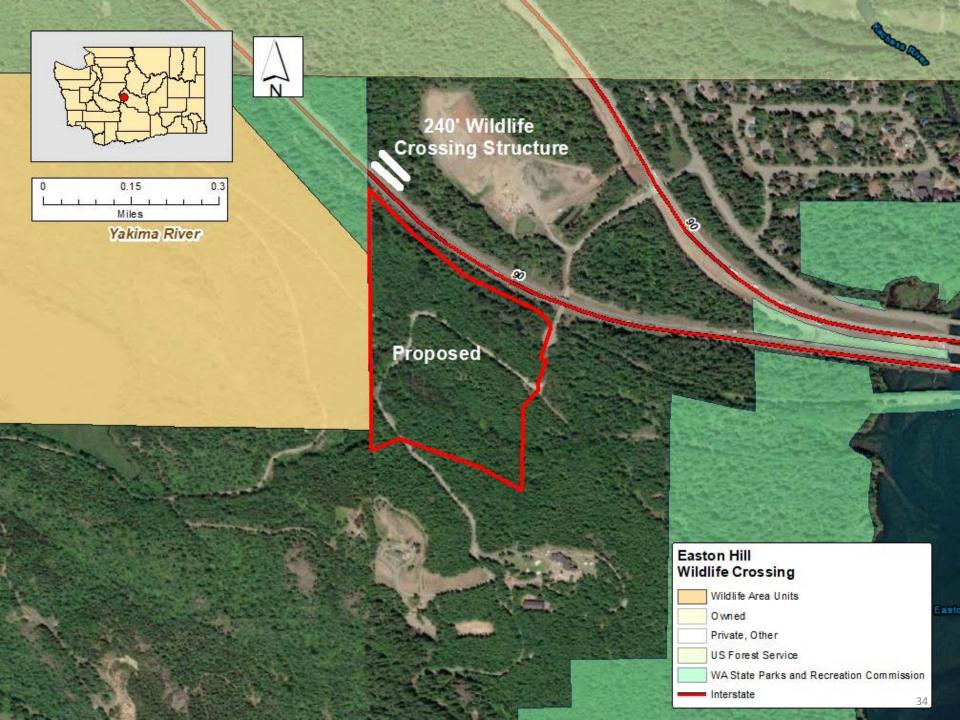


# Easton Hill Wildlife Crossing Kittitas County

22.92 acres, fee title

- Wildlife crossing area
- Conserve wildlife and habitat connectivity
- Mule deer
- Rocky Mountain elk
- Gray wolf
- Not for recreation



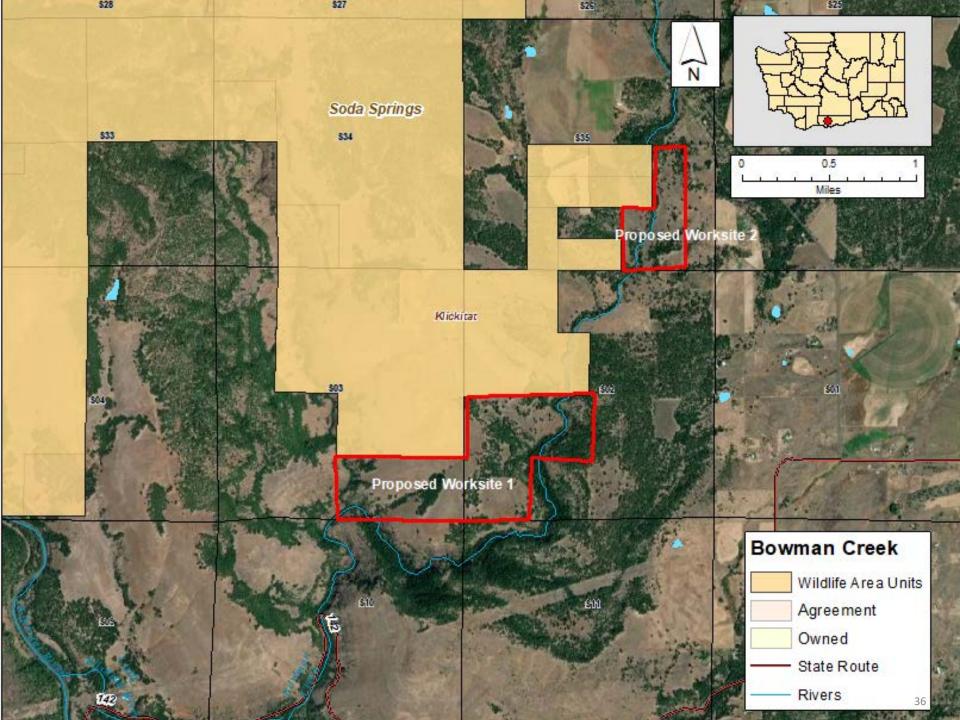


#### **Bowman Creek Klickitat County**

260 acres, fee title

- 2 separate worksites
- Perennial stream
- Riparian
- Fish
- Mussels
- Western gray squirrel
- Peregrine falcon
- Hunting
- Fishing
- Wildlife viewing



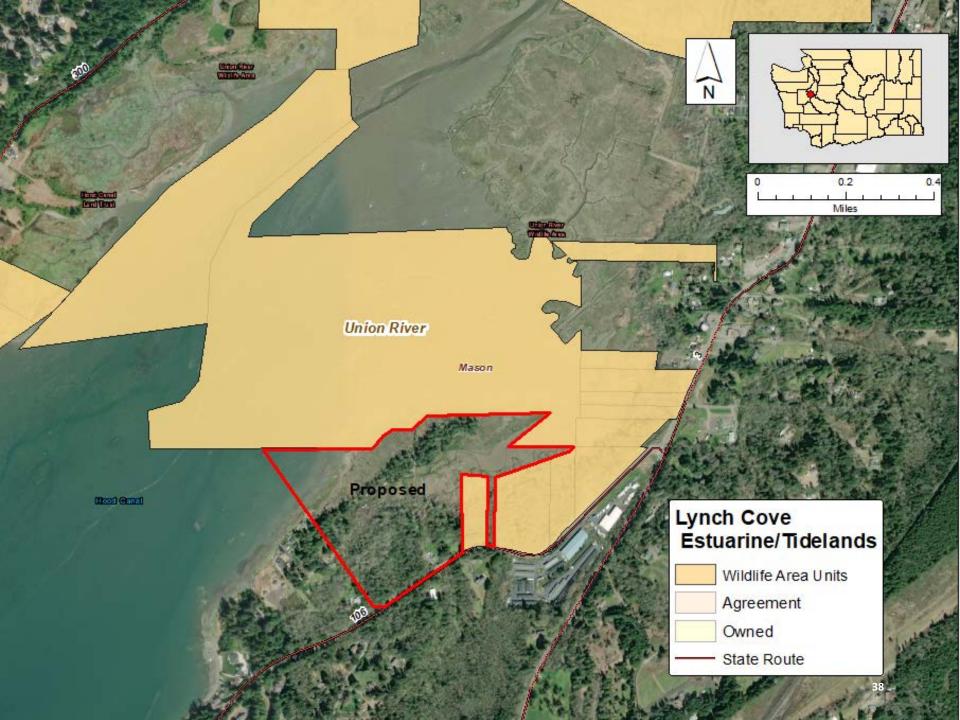


### Lynch Cove Estuarine/Tidelands Mason County

Up to 64 Acres, fee title

- 4 separate worksites
- Estuarine habitat
- Summer chum
- Puget Sound steelhead
- Large waterfowl concentration
- Waterfowl hunting
- Bird watching
- Kayaking
- Wildlife viewing




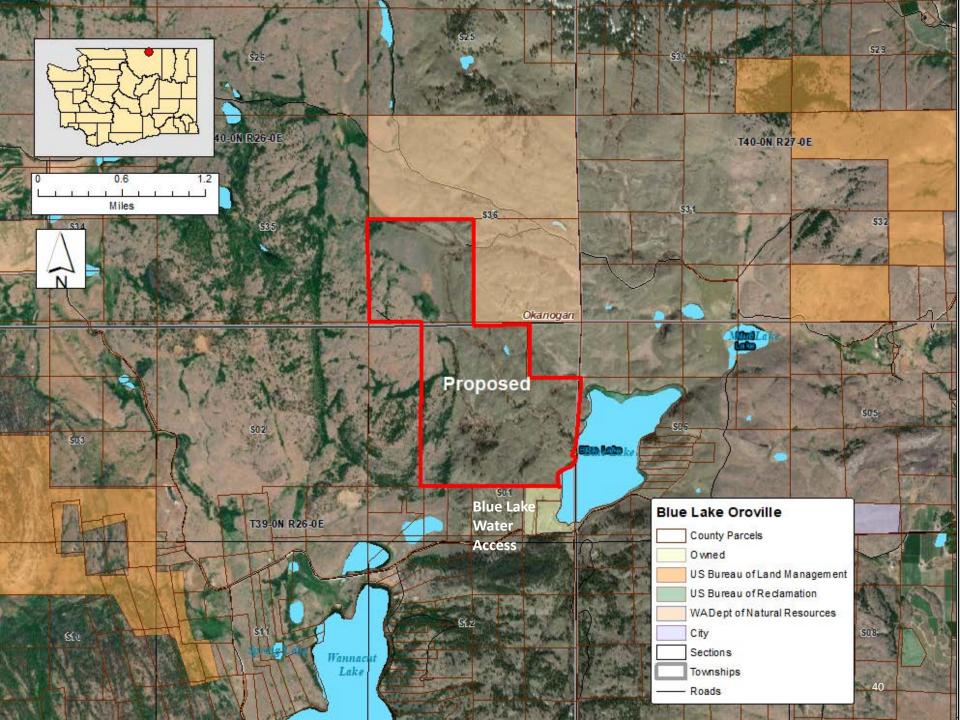


#### **Blue Lake Oroville Okanogan County**

#### 479 acres, fee title

- Adjacent to existing WDFW Water Access Area
- Lakefront
- Shrubsteppe
- Riparian
- Ponderosa pine habitat
- Mule deer
- Shrubsteppe obligates
- Gray wolf
- Hunting
- Fishing
- Water sports
- Wildlife viewing




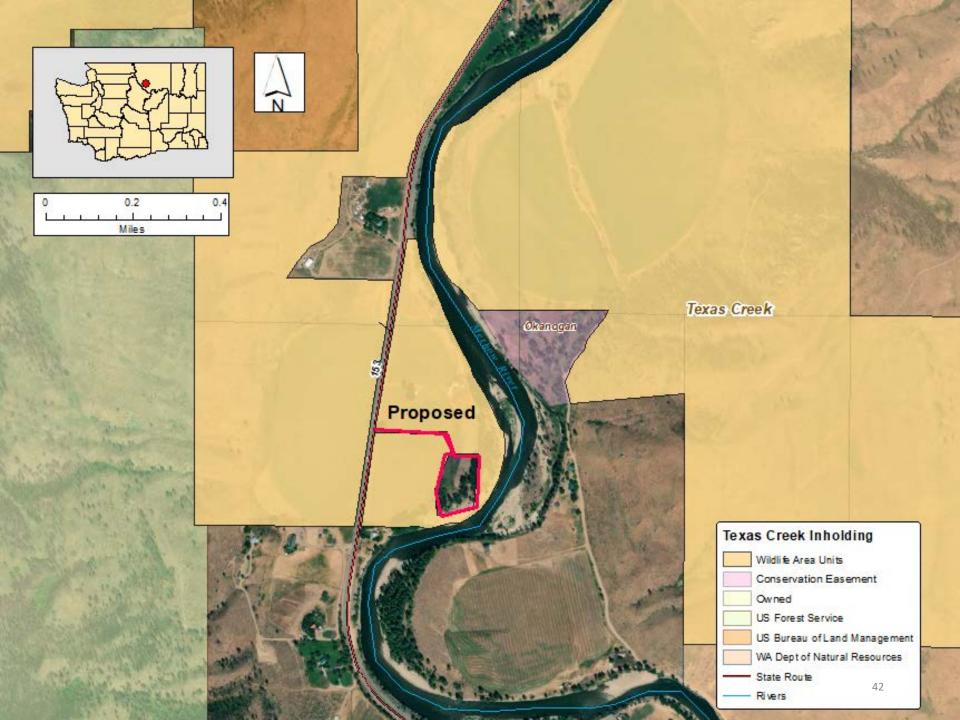


# Texas Creek Inholding Okanogan County

3.4 acres, fee title

- Riparian
- Woodland
- Shrubland
- Spring chinook
- Steelhead
- Fishing
- Wildlife viewing




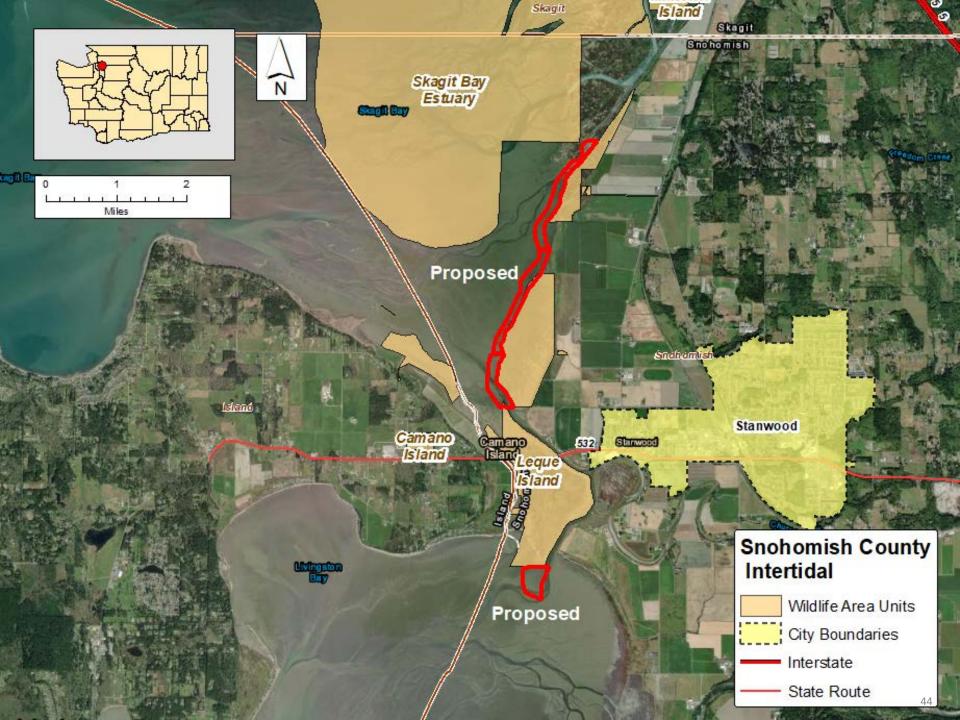


# Snohomish County Intertidal Snohomish County

166.02 acres, fee title

- Connecting intertidal
- Chinook salmon
- Bull trout
- Waterfowl
- Shorebirds
- Hunting
- Wildlife viewing
- Tidal exploration
- Kayaking



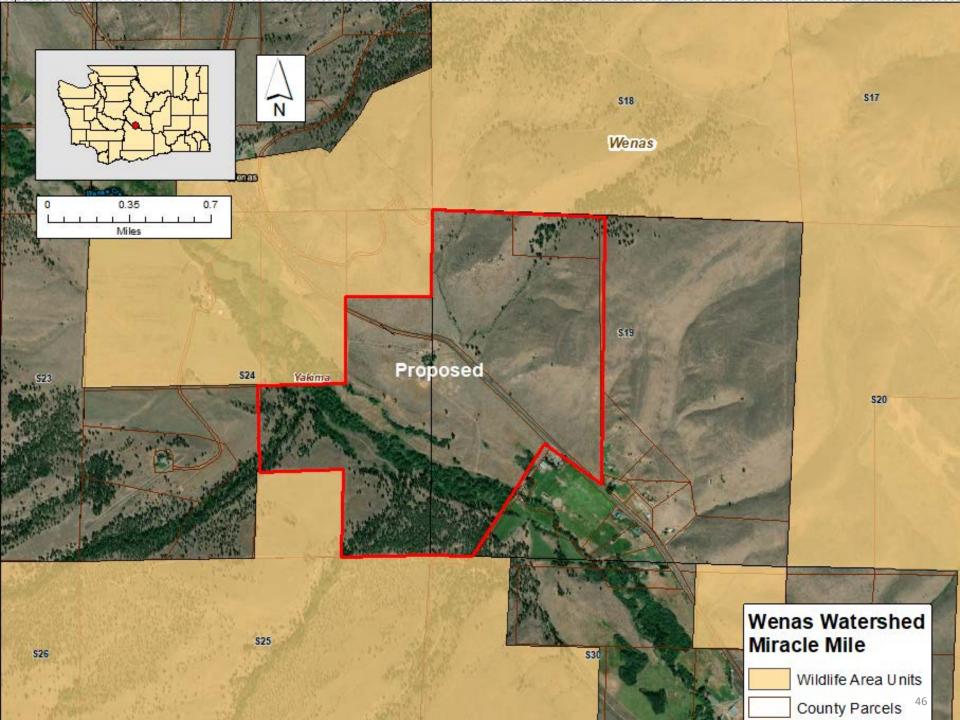


### Wenas Watershed – Miracle Mile Yakima County

440.17 acres, fee title

- Mixed shrubbstepe
- Riparian
- Coniferous forest habitat
- Significant bird species
- Mule deer
- Recreational bird watching
- Hunting
- Hiking
- Fishing
- Wildlife viewing





#### PUBLIC REVIEW Comments

Public Review – Posted for comments 1/01/2022 – 11/21/2022

- 50 comments/letters received
- 49 comments positive
- 1 comment negative

#### Letters of Support:

- Vancouver Audubon Society
- Wild Steelhead Coalition
- Clark Skamania Flyfishers
- North Washington Audubon
- Black Hills Audubon
- Audubon of Washington
- Conservation Northwest
- Washington Native Plant Society











