**STATE OF WASHINGTON** 

2001 pamphlet edition

# **BIG GAME HUNTING SEASONS AND RULES**



Washington Department of FISH and WILDLIFE

*Effective from May 15, 2001 to May 14, 2002, both dates inclusive.* 





# MAKE A STATEMENT MAKE A DIFFERENCE

When you buy Personalized License Plates, you help protect Washington's spectacular wildlife diversity.

photo by Dr. Thomas Barnes

Over 90% of the purchase and the entire renewal fee supports the conservation and management of our fish and wildlife resources.



For more information contact your local vehicle licensing office or the Washington State Department of Licensing at (360) 902-3770.

For an electronic application: www.wa.gov/dol



Initial license plate purchase: \$44.00 Annual renewal fee: \$30.00



For information on Washington's fish and wildlife: www.wa.gov/wdfw



# **Contents**

### **General Information and Regulations**

Advanced Hunter Education Age Requirements/Restrictions **Cooperative Road Management Areas** Department of Fish and Wildlife Offices Definitions Disabled Hunter Information Duplicate License, Tags **Equipment Regulations Firearm Restriction Areas** Fish and Wildlife Commission Hunter Education Class Schedules Hunter's Code of Conduct Hunting Methods - Prohibited Hunter Orange Requirements Hunting Hours .... License Fees License, Tag, and Permit Requirements Map Sources Permit Application Instructions **Property Laws Raffle Permit Information Reporting Violations** Tagging and Transporting Game

### **Other Seasons**

Hound Hunting (Fox, Raccoon, Coyote) Private Lands Wildlife Management Areas (PLWMAs) Small Game Bobcat, Coyote, Fox, Grouse, Lynx Raccoon, Rabbit & Hare Wild Turkey Fall Permits

This program receives Federal assistance from the U.S. Fish and Wildlife Service. Under Title VI of the Civil Rights Act of 1964, Section 504 of the Rehabilitation Act of 1973, Title II of the Americans with Disabilities Act of 1990, the Age Discrimination Act of 1975, and Title IX of the Education Amendments of 1972, the U.S. Department of the Interior and its bureaus prohibit discrimination on the bases of race, color, national origin, age, disability and sex (in educational programs). If you believe that you have discriminated against in any program, activity or facility, please write to:

> U.S. Fish and Wildlife Service Civil Rights Branch 4040 N. Fairfax Drive, Suite 300 Arlington, VA 22203

The publication of these regulations was paid for through sale of advertising. The Washington Department of Fish and Wildlife neither endorses products or services listed nor accepts any liability arising from the use of products or services listed.

Published for the Washington Department of Fish and Wildlife by: Outdoor Group, Inc. • 300 Market Street, Suite 105, Lebanon, Oregon 97355. Advertising sales, publication design and production were performed by Outdoor Group, Inc., 541-259-5520.

### **Deer Seasons and Permits**



Modern Firearm General Archery General Muzzleloader General Deer Special Permits

Elk Seasons and Permits



#### **Elk Seasons and Regulations**

Modern Firearm General Archery General Muzzleloader General Elk Special Permits

#### Black Bear Seasons

#### Black Bear

**Cougar Seasons** 

#### Cougar

Goat, Bighorn Sheep, Moose



#### Goat, Sheep, and Moose Permits

### **Area Descriptions**

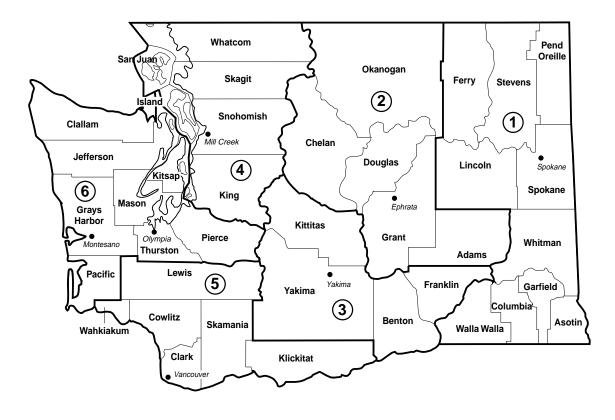
#### Area and Unit Descriptions

Bighorn Sheep Units Elk Areas Mtn. Goat Units Muzzleloader Areas Game Management Units (GMUs)

#### **WAC Summary Information**

This pamphlet is a summary of the hunting regulations and seasons (Chapters 232-12 and 232-28 of the Washington Administrative Code and Title 77 of the Revised Code of Washington) adopted by the Washington Fish and Wildlife Commission. This pamphlet does not contain nor is it intended to contain all Department regulations. Regulations specific to the hunting seasons described in this pamphlet are found in Sections 232-28-02201 through 232-28-02240, 232-28-248, 232-28-277, 232-28-278, 232-28-279, 232-28-279, 232-28-290, 232-28-291, 232-28-292, 232-28-293, and 232-28-299 of the Washington Administrative Code.

### Washington Department of Fish and Wildlife (WDFW)



#### Washington Fish and Wildlife Commission Phone: (360) 902-2267

Russ Cahill, Chair, Olympia Will Roehl, Vice Chair, Bellingham R.P. Van Gytenbeek, Seattle

Kelly White, Kettle Falls Fred Shiosaki, Spokane Lisa Pelly, Bainbridge Island Dawn Reynolds, Pullman

Don Heinicke, Wenatchee Bob Tuck, Selah

#### **Department of Fish and Wildlife**

Jeff P. Koenings, Ph. D., Director

#### Wildlife Program Dave Brittell, Assistant Director

For information, please call or visit our Olympia or regional offices (Monday - Friday 8 a.m. - 5 p.m.). (Closed on state holidays)

#### **Olympia Main Office**

(360) 902-2200 TDD (360) 902-2207 Web Site: www.wa.gov/wdfw **Enforcement:** (360) 902-2936 Hunter Educ: (360) 902-8111 Licensing: (360) 902-2464 Wildlife: (360) 902-2515

#### Olympia Visitors/Walk-in Purchases

Natural Resources Building License Division - First Floor 1111 Washington St. SE Olympia, Washington

#### **Olympia Mailing Address**

Department of Fish and Wildlife 600 Capitol Way N Olympia, WA 98501-1091

Red	ional O	ffices

Region 1 - Spokane:	(509) 456-4082
Region 2 - Ephrata:	(509) 754-4624
Wenatchee Office:	(509) 662-0452
Region 3 - Yakima:	(509) 575-2740
Region 4 - Mill Creek:	(425) 775-1311
Region 5 - Vancouver:	(360) 696-6211
Region 6 - Montesano:	(360) 249-4628

8702 N Division St., Spokane, WA 99218-1199 1550 Alder St. NW, Ephrata, WA 98823-9699 3860 Chelan Highway N, Wenatchee, WA 98801-9607 1701 S 24th Ave., Yakima, WA 98902-5720 16018 Mill Creek Blvd., Mill Creek, WA 98012-1296 2108 Grand Blvd., Vancouver, WA 98661-4624 48 Devonshire Road, Montesano, WA 98563-9618



Russ Cahill, Chair Washington Fish and Wildlife Commission



Jeff P. Koenings, Ph.D., Director Washington Department of Fish and Wildlife

### **GET INVOLVED IN WILDLIFE ISSUES**

Washington state has experienced rapid population growth in recent years. New census informations shows the state gained more than a million new residents during the 1990s. Washington, the smallest of the western states, is now the second densest.

This unprecedented growth rate is posing a number of new challenges for the Department of Fish and Wildlife. One of those challenges is this: How do we keep a growing and diverse public informed about increasingly complex fish and wildlife issues? And once we deliver that information, how do we convince citizens of the importance of participating in our decision-making processes?

One way the Department is responding to the first challenge is by turning to the Internet. Those of you with a computer at home or work have undoubtedly noticed that the Department is placing a greater reliance on the Internet to deliver information ranging from the latest hunting regulations to the best wildlife viewing spots. We have started introducing interactive features which allow us to receive quick feedback from our constituents on various issues, and we have launched video features that will allow people to view wildlife and fish from their homes.

In the months ahead, we expect to unveil more new offerings, including the state's first-ever electronic fish and wildlife magazine. We urge you visit our website at www.wa.gov/wdfw. Let us know what you like and don't like, and what new types of service you want to see.

Another way we are improving communications is by targeting information materials to specific cultural groups so we can better understand how all Washingtonians view and use their wildlife and fish resources. This, in turn, should allow us not only to make better management decisions, but also provide better customer service. In recent years, the Department has mounted special information campaigns on specific topics of Asian and Hispanic communities. We expect to do more of this in coming years as we strive to meet the needs of our state's increasingly diverse population.

The success of these communication efforts is vitally important if we are to successfully meet one of our other challenges - increased public participation in wildlife and fish decision-making.

The Department encourages public participation in the Department's affairs in several ways, including regularly scheduled Fish and Wildlife Commission meetings and workshops that are held in various locations around the state. If you haven't attended one of these meetings lately, we invite you to do so. Meeting dates and times are routinely publicized through the news media and the Department's website.

The Commission also encourages public participation through citizen advisory groups. For example, the Department's Wildlife Program has two such citizen advisory groups, one for game issues and the other for non-game issues. If you would like to learn more about these two groups, or would like to participate as a member of one of them, please e-mail or write us a letter telling us about the types of issues that most interest you.

Citizen participation in wildlife issues has never been more important. Whether it's the recovery of threatened species or deciding how best to allocate game species, the issues are critical. The Department presently is doing some brainstorming to re-examine its public involvement processes. We want to find out what works and what doesn't work. We want to find out if we need more, or fewer, advisory groups. We want to find out if there are better ways than the ones we presently use to encourage the public to get involved. We want to ensure the public's interests are adequately heard. As we embark on these tasks during the summer of 2001, we will be asking for your help and your ideas.

In closing, we hope you enjoy this hunting season. Good luck and hunt safely.

#### You may purchase a Hunting License, Permit Application, or Raffle Tickets the following ways:

- At hunting and fishing license dealerships
- At WDFW Olympia and regional offices
- By using a toll free telephone number 1-866-246-9453
- Through the internet at www.fishhunt.dfw.wa.gov.

#### You may submit a Permit Application or report Hunting Activity in the following ways:

- By using a toll free telephone number 1-877-945-3492
- Through the internet at www.fishhunt.dfw.wa.gov.

	2001 BIG	GAME SE	EASONS			
General Seasons	August	September	October	November	December	Тад
Black Bear Westside (except N. Cascades				11		
N. Cascades	1			30		Bear
Eastside (exc. Blue Mtn., Nort	heast) 1			4		]
Blue Mountains & Northeast		4		4		
Cougar	1				3/15/2002	Cougar
Deer Westside Archery Deer		1 30		21	15 or 31	
Eastside Archery White-tailed		1 30		21	8 or 15	Archery Deer
Eastside Archery Mule Deer		1 30		21	8	
Muzzleloader Deer			6-10	21	8	ML Deer
Modern Firearm Black-tailed			13 31	15-18		
Mule Deer			13 21			Modern
White-tailed			13 21 or 26	5 or 10-19		Deer
Elk (Tag area selection East or West for all user groups) Archery		1 14		21	8	Archery Elk
Muzzleloader			6-12	21	8	ML Elk
Modern Eastside			27	4		East Elk
Westside				3 11		West Elk

### Major Changes in 2001 License Sale Procedures

#### WDFW Goes WILD

Starting this year, you'll notice some important changes in the way the Department of Fish and Wildlife sells hunting and fishing licenses. Through a contract with Worldcom, the department has developed a new, automated licensing system designed to meet the needs of today's recreational hunters and fishers. To pay for the WILD system, a 9.5% transaction fee will be applied to each license sale. The transaction fee pays for the development of WILD as well as computers, printers, license paper stock and training for the life of the five-year contract.

The new Washington Interactive Licensing Database (WILD) has many advantages:

• Faster Sales - Each license dealership is linked to a main database containing license buyers names, addresses, and other identifying information. Having this information stored in the main database eliminates the hand writing that was so time consuming. The license dealer simply highlights the requested licenses and hits the print button.

- Less Paperwork Credit card sized licenses are replacing the old, much larger documents. A separate document is not required each time a new license privilege is purchased. A new license containing the previous privileges is placed over the old license.
- User Friendly The new system helps guide license sales. Licensing rules have been incorporated into the automated system which greatly reduces errors in license issuance.
- Telephone and Internet Sales -Hunting and fishing licenses can be purchased over the telephone at 1-866-246-9453 or via the Internet at www.fishhunt.dfw.wa.gov. Licenses and transport tags will be mailed. An authorization number is provided at the time of purchase. In those instances where a transport tag is not

required, the authorization number acts as your license until your license arrives in the mail.

Special Hunt Permit Application
 Submission and Harvest Reporting
 No more postcards to send in.
 Submit your Big Game Hunting Activity
 Reports and Special Hunt Applications
 toll-free at 1-877-945-3492 or via the
 Internet at www.fishhunt.dfw.wa.gov.

Beginning this year, social security numbers are required for persons 15 years or older in order to purchase a license, as required by federal law. This law was enacted as part of a nation-wide effort to improve child support compliance. Social security numbers will not be displayed on licenses or disclosed except as required by state or federal law.

If you would like more information regarding WILD, please contact WDFW Licensing Division 360/902-2434 or visit WDFW's website at www.fishhunt.wa.gov.

### NEW HUNTER REPORTING REQUIREMENT FOR DEER, ELK, BLACK BEAR, AND TURKEY HUNTERS

Accurate harvest information is essential for managing hunted wildlife. The information is used to monitor hunting regulation impacts and game population trends. It is also important to demonstrate hunters' commitment and responsibility for resource management and to maintain public confidence. When all hunters report their activity, harvest estimates, hunter effort and success rates all become much more accurate at local levels. **Hunters must report their hunting activity for each deer, elk, bear, and turkey tag acquired by January 31, 2002 by calling Toll free 1-877-945-3492 or over the Internet at www.fishhunt.dfw.wa.gov.** 

Hunters who report within 10 days of killing an animal and unsuccessful hunters who report by midnight January 10, will be entered in a drawing for one of nine deer or elk special incentive permits. To be eligible for the drawing, hunters must report their hunting activity for each transport tag acquired. Winners of the drawing will receive a special incentive permit.

- There will be two (2) any elk special incentive permits for western Washington, two (2) for eastern Washington, and five (5) statewide any deer special incentive permits in any area open to general permit or hunting seasons except Private Lands Wildlife Management Areas and GMUs 157 and 485.
- The hunt dates are September 1 to December 31, 2002.
- Open Season: The deer or elk permits will require a hunter to use archery equipment during archery seasons, muzzleloader equipment during muzzleloader seasons, and any legal weapon at other times if there are no firearm restrictions.
- Hunters who win the special incentive permit must send the appropriate license fee to the Department of Fish and Wildlife headquarters in Olympia. The Department will issue the license and transport tag and send it to the winners.

Hunters who have not reported their harvest for the tags acquired in 2001 will not be allowed to purchase a new license for that species next year until they do report.

#### HUNTER REPORTING FORM

Please use the form below to help you remember the information necessary to submit your hunter report. Written reports will not be accepted.

Game Animal	Deer	Elk	Bear #1	Bear #2	Turkey #1	Turkey #2	Turkey #3
Did you hunt?	Yes/No	Yes/No	Yes/No	Yes/No	Yes/No	Yes/No	Yes/No
GMU hunted most	GMU	GMU	GMU	GMU	GMU	GMU	GMU
Number of days hunted in that GMU	days	days	days	days	days	days	days
GMU hunted second most	GMU	GMU	GMU	GMU	GMU	GMU	GMU
Number of days hunted in that GMU	days	days	days	days	days	days	days
Did you kill an animal?	Yes/No	Yes/No	Yes/No	Yes/No	Yes/No	Yes/No	Yes/No
GMU of kill	GMU	GMU	GMU	GMU	GMU	GMU	GMU
Date of kill	/ /	/ /		/ /	/ /	/ /	/ /
Sex/age of kill	Buck	Bull	Male	Male	Male	Male	Male
	Doe	Cow	Female	Female	Female	Female	Female
	Fawn	Calf					
Age class of kill					Adult	Adult	Adult
					Juvenile	Juvenile	Juvenile
Antler points - left side	pts.	pts.					
Antler points - right side	pts.	pts.					
Deer type	Whitetail						
	Blacktail						
	Mule Deer						

All Hunters Report Hunting Activity by calling Toll Free 1-877-945-3492 or Reporting on the internet at www.fishhunt.dfw.wa.gov.

# **Required to Hunt**

### **Requirements to Hunt**

#### 1. Proof of Hunter Education

All individuals born after January 1, 1972, when purchasing a license, must show proof that they have completed a hunter education class or that they are not first-time hunting license buyers. A Washington hunting license from a preceding year is considered legal proof if the previous year license has the hunter ed. certificate number or previous year license number entered in the box.

#### **Purchasing Licenses**

Licenses may be purchased at license dealerships throughout the state. Approximately 700 sporting goods stores are license dealers. Licenses are also available for purchase over the telephone at 1-866-246-9453 or via the Internet at www.fishhunt.dfw.wa.gov and at the Department's main office in Olympia and regional offices listed.

#### 2. Licenses, Tags, and Permits

**Special Licenses:** Taxidermy (to practice taxidermy for profit) and trapping licenses are sold only at the WDFW Olympia office.

Access Stewardship Decal (formerly known as conservation license): An access stewardship decal affixed to vehicle's back window is required on WDFW lands and access facilities. An access stewardship decal is free with a hunting, fishing or trapping license. **Non-U.S. Citizens:** Special regulations concerning firearms possession may apply to non-U.S. citizens. If you are not a U.S. citizen and plan to hunt with a modern firearm, contact the Washington Department of Licensing (360) 902-3770 or your consulate before you purchase a hunting license.

NOTE: Licenses, tags, stamps, or permits may be required for wildliferelated activities not covered in this pamphlet.

#### **Duplicate Licenses and Tags**

If hunting license or tag documents are lost, duplicates can be obtained from license dealers or WDFW offices at a cost of \$10.00 for each item (each tag, license, or permit) on the license document. A state migratory bird stamp duplicate is \$6.00. (License dealer fees also will be charged.)

#### **Refunds/Exchanges**

No refunds of hunting licenses or transport tags. Exchanges of hunting license documents will not be made for hunters applying for a special permit, or after the hunting season opens.

Age Requirements and Restrictions Anyone, regardless of age, must have in their possession a valid hunting license and any required tags, permits or stamps to hunt wildlife. *Youth under 16* need a state hunting license but not a federal migratory

license but not a federal migratory waterfowl stamp. Youth are eligible for reduced license fees.

### Exhibit of License, Permits, Stamps, Tags and Wildlife

You are required to show a license, tag or permit, or display wildlife taken when asked to by a Fish and Wildlife officer or other law officer. You are also required to comply with the directions of WDFW personnel related to the collection of sampling data and/or material from wildlife.

#### **Fish and Wildlife Check Stations**

All hunters may be directed to stop at WDFW check stations and produce wildlife in their possession. Fish and Wildlife Officers may stop any person involved in a hunting or fishing activity for the purpose of inspecting hunting and fishing equipment, licenses, tags, or catch record cards and to inspect all fish and wildlife in their possession.

#### 3. License and Tag Violations You may:

-NOT buy, possess or attempt to obtain any license, tag, or permit by using false information; or if your license, tag, etc. has been revoked or the privilege has been suspended.

—NOT purchase or possess more than one of each license or tag, permit, or stamp during the same year, unless it is a legally-obtained duplicate or authorized by the Fish and Wildlife Commission.

-NOT transfer, loan to or borrow from another person any license, tag, permit, or stamp.

—NOT purchase or possess a resident license from another state.

#### You Can Make a Difference and Make a Statement With Personalized License Plates.

The Washington Department of Fish and Wildlife (WDFW) has launched a "Make A Difference – Make A Statement" campaign that is aimed at increasing public awareness of our state's Personalized License Plate program.

Proceeds from the sale of personalized license plates directly benefit Washington's wildlife species and their natural habitat. By buying personalized license plates, Washington vehicle owners support wildlife research, recovery efforts, and viewing opportunities for wildlife species such as bald eagles, burrowing owls, Columbian white-tailed deer, and spotted frogs.

Personalized plates are available for Washington passenger vehicles for \$44, with a yearly renewal fee of \$30. Forty dollars of the initial purchase and the entire renewal fee helps conserve wildlife species through WDFW's Wildlife Program. Personalized license plates allow motorists to "Make A Statement" while they "Make a Difference" to Washington's wildlife.

For more information on personalized license plates or to receive an application in the mail, call the Washington Department of Licensing at (360) 902-3770. Applications are available at your nearby license vendor or at WDFW Olympia and Regional offices. You can also log-on to the Department of Licensing web sit at www.wa.gov/dol for an electronic application. While you're on-line, be sure to try the interactive **Inquiry Plate** to see if your personalized statement is available.

#### Hunting with an Authorization Number

Under the new automated licensing system, licenses may be purchased over the telephone at 1-866-246-9453 or via the Internet at www.fishhunt.dfw.wa.gov. At the conclusion of a telephone or Internet sale, an authorization number will be issued. That authorization number may be used as your license if you are hunting for animals not requiring a transport tag.

**Big Game Licenses** - Forest grouse and unclassified wildlife such as: coyote, opossum, nutria, porcupine, skunk, and yellow-bellied marmot are the only species that may be hunted with a big game authorization number until your appropriate tags and license have arrived.

Small Game Licenses - All animals hunted with a small game license including unclassified wildlife may be hunted with a small game authorization number except wild turkey and western Washington pheasant until the valid license and tags have been received in the mail.

**Migratory Bird Validation** - All migratory birds may be hunted with a small game authorization number that includes a migratory bird validation until the valid license is received in the mail. A federal migratory bird stamp is required by hunters 16 years and older to hunt ducks and geese.

# **Licenses and Tags**

#### RCW 77 and WAC 232

Explanations of the license requirements, license revocation, and license and tag violation sections are intended as general guides. They explain the general intent, but not the exact or entire wording of laws. Actual statutes and rules can be found in RCW 77 and WAC 232.

#### **Advisory On Emergency Regulations**

**Caution:** Emergency regulations may occur while the seasons described in this pamphlet are in effect. Emergency regulations override the information stated in this pamphlet. Area news media will be informed of changes as they occur.

### **Aiding and Assisting**

It is unlawful to aid or assist anyone in the commission of a game law violation.

### Property Laws

#### 1. Do not trespass

The state of Washington has strict laws prohibiting trespass on private land and <u>owners are not required to</u> post their land.

#### 2. Littering

You may NOT place or leave litter on any land, either public or private, which is not your own.

#### 3. Traps

It is illegal to take a wild animal from another person's trap without permission or to damage, remove, or destroy a trap. Exception: A trap may be removed by the property owner.

#### 4. Driving vehicles on WDFW lands You may NOT operate a motor-

driven vehicle on lands owned, controlled, or managed by the WDFW, except as authorized. (Offroad travel on Department lands is usually prohibited).

#### Fees if Drawn for Goat, Sheep or Moose

Fees:	Resident	Non-Res.	Youth
Mtn. Goat	\$109.50	\$1,095.00	\$54.75
Bighorn Sheep	\$109.50	\$1,095.00	\$54.75
Moose	\$109.50	\$1,095.00	\$54.75

### 2001 Hunting License Fees

*License requirements and fees are set by the Washington State Legislature.* Licenses are issued on a uniform April 1 through March 31 cycle rather than by calendar year. Fees listed below include a 9.5% transaction fee.

The hunting package is divided into big game and small game licensing options. **Big Game** - The big game package contains five options. All prices include license and tags. Forest grouse and unclassified wildlife (including coyote) may be hunted with either a small game or big game license purchase.

**Small Game** - The small game license allows the holder to hunt for wild animals and wild birds, except big game. The small game license includes one transport tag for turkey and includes a prorated surcharge for Eastern Washington pheasant enhancement. There are additional charges for the second and third turkey tags, Western Washington pheasant permits, and migratory bird stamps.

			Youth (under 16)				
Big Game License Options	Res Adult/Sr.	Non-Res.	or Disabled Vet				
#1 Deer+elk+cougar+bear	\$72.27	\$722.70	\$36.14				
#2 Deer+elk	\$61.32	\$613.20	\$30.66				
#3 Deer or elk+cougar+bear	\$50.37	\$503.70	\$25.19				
#4 Deer or elk	\$39.42	\$394.20	\$19.71				
#5 Bear+cougar	\$21.90	\$219.00	\$10.95				
Small Game License Options							
Small Game	\$32.85	\$164.25	\$16.43				
3-day Small Game	n/a	\$ 54.75	n/a				
with proof of a big game	\$17.52	\$ 87.60	\$ 8.76				
package purchase							
Each additional turkey tag	\$18.00	\$ 60.00	\$ 9.00				
Sheep, goat, and moose special	Sheep, goat, and moose special permit applicants do not need to buy a license to						

Sheep, goat, and moose special permit applicants do not need to buy a license to submit an application. Successful applicants will be required to purchase their special license within 15 days after receipt of Department notification.

Resident	Non-Res.	Youth (under 16)
\$ 36.00	\$ 180.00	\$ 15.00
\$180.00	n/a	n/a
\$ 10.95	\$ 109.50	\$ 5.48
\$ 10.95	\$ 109.50	\$ 5.48
\$109.50	\$1,095.50	\$54.75
\$109.50	\$1,095.50	\$54.75
\$109.50	\$1,095.50	\$54.75
\$ 5.00	\$ 50.00	\$ 3.00
\$39.42	\$39.42	\$18.00
\$21.90	\$21.90	n/a
\$ 6.57	\$ 6.57	n/a
se Division.		
	\$ 36.00 \$180.00 \$ 10.95 \$ 10.95 \$ 109.50 \$ 109.50 \$ 109.50 \$ 5.00 \$ 39.42 \$ 21.90 \$ 6.57 tep, and Mod se Division.	\$ 36.00 \$ 180.00 \$ 10.95 \$ 109.50 \$ 10.95 \$ 109.50 \$ 109.50 \$ 1,095.50 \$ 109.50 \$ 1,095.50 \$ 109.50 \$ 1,095.50 \$ 109.50 \$ 1,095.50 \$ 5.00 \$ 50.00 \$ 39.42 \$ 39.42 \$ 21.90 \$ 21.90 \$ 6.57 \$ 6.57 rep, and Moose licenses are

**License Dealer fees** will be charged - \$2 for licenses and 50¢ for tags, stamps, and permits. There are no Senior Citizen discounts on hunting licenses, tags, or permits.

#### ENFORCEMENT EMERGENCY/INCIDENT HOTLINE Call Toll-Free at 1-800-477-6224

The Washington State Department of Fish and Wildlife, Enforcement Program has a procedure for reporting fish/wildlife violations or reporting emergency situations, such as dangerous wildlife incidents. This encourages any citizen who witnesses a fish and wildlife offense, who has knowledge of a fish or wildlife offense, or has an encounter with dangerous wildlife, to report the violation/incident. Individuals who witness and would like to report a violation, can call toll-free 1-800-477-6224. Reports are confidential and are forwarded to a Fish & Wildlife Officer for investigation. Remember, this is not an informational hotline! This number is for emergencies only. Timeliness when reporting a violation is crucial.

Hunters, who provide violator information, leading to an arrest and conviction, could be eligible for a cash reward or Hunter Preference Points. Preference Points give you a better chance for the special permit season drawings.

#### Violation Information:

- Date/Time of Violation:
- GMU/Marine Area Code:
- County:
- Nearest Town:
- Specific Location:
- Type of Violation/Species Involved:

#### Suspect(s) Information:

- First and Last Name (If known):
- Address:
- City/State:
- Zip:
- Age:
- Hair:
- Height/Weight:
- Race/Sex:
- Vehicle Information:
- Make/model/color:
- License number/State:
- Distinguishing characteristics:

**Other Information** (Please provide any other information you feel would be helpful):

#### **State Patrol Phone Numbers**

Aberdeen/Hoquiam Bellevue		
Bellingham	(360)	676-2076
Bremerton	(360)	478-4646
Burlington	(360)	757-1175
Centralia/Chehalis	(360)	748-6633
Ephrata	(509)	754-3571
Ferndale	(360)	384-1053
Gig Harbor		858-8800
Kennewick	(509)	783-6102
Long Beach Peninsula	1.1.1.1.1	533-5707
Longview/Kelso		577-2050
Marysville	(360)	658-1345
Olympia	(360)	438-7700
Port Angeles	(360)	452-3394
Shelton	(360)	426-6674
Spokane	(509)	456-4101
Tacoma	· ·	593-2424
Vancouver	· ·	696-6161
Wenatchee	· /	663-9721
Yakima	· ·	575-2320
	• •	

### If reporting a violation that has already occurred, call: WDFW Regional Offices,

8 a.m.- 5 p.m., Monday - Friday

(Closed on state holidays)

Report hunting accidents to a regional WDFW office or the local State Patrol.

# **Violations and Penalties**

# Avoid Violations of the Law - Read through the regulations outlined on the following pages.

#### **Common Violations**

The most common violations are the easiest to avoid:

- Have valid and appropriate licenses, tags, and permits on your person when you hunt.
- Don't have a loaded shotgun or rifle in or on a motor driven vehicle.
- Immediately and completely remove the tag notches that indicate the month and day the animal was killed.
- Immediately attach your appropriate tag to the animal you've killed.

#### Major Causes of Hunting Accidents

Careless handling of fireams is the cause of most hunting-related accidents. Careless handling accidents can be prevented if shooters follow three simple rules:

- 1. Treat every firearm as if it were loaded. Keep the firearm pointed in a safe direction at all times.
- 2. Keep the firearm's safety on and the chamber empty until ready to fire.
- 3. Keep fingers away from the trigger until ready to fire.

There is no excuse for careless firearms handling and there is no way to call back a bullet!

#### License Revocations/Suspensions

Anyone who shoots another person or livestock while hunting will have their hunting license suspended for up to 10 years. Anyone assaulting a Fish and Wildlife Officer or employee or agent of the agency performing their official duties will have their hunting licenses suspended for 10 years.

Hunting licenses can also be revoked on the second conviction for any of the following charges involving <u>big game</u>:

—Hunting during closed season, in a closed area, or with an artificial light or spotlight.

-Killing or possessing game in excess of the bag limit.

—Hunting, practicing taxidermy, dealing in raw furs, operating a game farm, collecting for research or displaying without required license, permit, tag, or stamp.

#### **Criminal Wildlife Penalty Assessment**

In addition to criminal penalties, courts assess a criminal wildlife penalty for conviction of illegally killing or possessing: deer, elk, bear, or cougar — \$2,000; moose, antelope, bighorn sheep, mountain goat, or any endangered species — \$4,000; trophy deer (four points or better), or elk (five points or better) — \$6,000; and mountain caribou, grizzly bear, or trophy mountain sheep (3/4 curl or better) — \$12,000.

#### **Hunting Hours**

Authorized hunting hours for big game during established seasons are one-half hour before sunrise to one-half hour after sunset. (See Hunting Hours).

#### Always know your target.

The "golden hour" may be an effective time for finding game, but as light diminishes, so does your ability to identify your target. In these situations, make sure you know your target and what is beyond.

### Hunter Orange Requirements

Under the following conditions a minimum of 400 square inches of fluorescent hunter orange exterior clothing is required. It must be worn above the waist and be visible from all sides. <u>A hat, by itself, does not meet</u> this requirement.

- Anyone hunting deer or elk in an area currently open to modern firearm deer or elk hunting is required to wear fluorescent hunter orange clothing. This includes archers and muzzleloaders while hunting in units which overlap modern firearm seasons.
- Anyone hunting in an area that is open for modern firearm deer or elk hunting must meet hunter orange requirements if they are hunting any of the following species: Bear, Bobcat,

Cougar, Coyote, Deer, Elk, Fox, Grouse, Hare, Rabbit, or Raccoon.

3. During any upland game bird season, anyone hunting upland game birds or rabbits with a modern firearm is required to wear fluorescent hunter orange clothing. (Grouse are not upland game birds.)

#### Hunter Orange Clothing Not Required

- During an upland game bird season, anyone hunting upland game birds with a muzzleloading firearm, bow and arrow, or falconry is not required to wear fluorescent hunter orange clothing.
- While hunting in a muzzleloading or archery only GMU, anyone possessing a valid muzzleloading or archery deer or elk tag is not required to wear fluorescent hunter orange clothing.

# **Definitions**

Antler Point-Deer: A projection off any part of the antler measuring at least one (1) inch in length and longer than the width as measured from the tip to nearest edge of its origin. Antler points include eye guards if at least one (1) inch long.

Antler Point-Elk: A projection off any part of the antler measuring at least one (1) inch in length and longer than the width as measured from the tip to nearest edge of its origin. Antler points include eye guards, but antler points on the lower half of either main beam must be at least four (4) inches long, measured from antler tip to nearest edge of beam. All other points must be at least one (1) inch long.

**Any Antlerless:** Deer or elk without antlers; doe and fawn deer and cow and calf elk are antlerless.

Any Buck/Bull: Only deer/elk with visible antlers may be taken (fawns/ calves illegal). Visible antler is a hornlike growth projecting above the hairline. Bag Limit: Maximum number of game animals or game birds that may be taken, caught, killed, or possessed by a person for a specific period of time, or limits on the size, sex, or species.

**Big Game:** Elk, deer, bear, moose, mountain goat, bighorn sheep, and cougar. **Black-tailed Deer:** Any member of black-tailed/mule deer (species Odocoileus hemionus) west of a line from the Canadian border south on the Pacific Crest Trail and along the Yakama Indian Reservation boundary in Yakima County to Klickitat County, and in Klickitat County west of Highway 97.

**Closed Area:** Area where the hunting of some species of wild animals or wild birds is prohibited.

**Closed Season:** All times, areas, and manners when the taking of wild animals and wild birds is prohibited.

**Dashed ------ Lines or Hyphens:** "Through" and is inclusive of those items; e.g., Sept. 1-30 means: Sept. 1 through Sept. 30. GMUs 124-136 means: all GMUs from 124 through 136. **Disabled Hunter:** See page 13.

**Eastern Washington:** Includes all areas lying east of the Pacific Crest Trail and east of the Big White Salmon River in Klickitat and Skamania counties.

Endangered Species: Wildlife so designated by the Fish and Wildlife Commission because the species is seriously threatened with extinction. General Season: Any hunting season that is open to all licensed hunters, excluding special permit-only, damage and landowner damage hunts. **GMU:** Game Management Unit. Boundary descriptions are used for

management purposes. Horn: A hard body permanent projection that grows on the head of mountain goats and bighorn sheep. Hunt Choice Number: The four-digit number required on special permit applications.

**To Hunt:** Any effort to kill, capture, injure, or harass a wild animal or wild bird.

Migratory Game Birds: Coots, ducks, geese (including brant), mourning doves, band-tailed pigeons, and snipe. Military Personnel: Military personnel, permanently stationed at a military installation within the state of Washington, regardless of length of time in the state, are entitled to purchase a resident license. All military personnel must have appropriate license, tags, stamps, or permits to fish or hunt anywhere in the state. Dependents must establish a 90-day residency.

Mule Deer: Any member of black-tailed/ mule deer (species Odocoileus hemionus) east of a line from the Canadian border south along the Pacific Crest Trail and along the Yakama Indian Reservation boundary in Yakima County to Klickitat County, and in Klickitat County east of Highway 97.

**Non-resident:** A person who has not fulfilled the qualifications (90 days) of a resident. (Exception—See Military Personnel)

**Open Season:** All times, areas, and manner for legally hunting or possessing game animals or game birds. All hunting season dates listed in this pamphlet are inclusive.

**Permit Only Season:** Any hunting season that is open to a limited number (quota) of hunters.

**Private Lands Wildlife Management Area (PLWMA):** A designated area established by a partnership agreement between the WDFW and landowner to enhance wildlife habitat and provide public hunting opportunities on private lands.

**Protected Wildlife:** Wildlife designated by the Fish and Wildlife Commission that are not to be hunted or fished.

**Public Highway:** Any road, regardless of surface, maintained by public funds. **Resident:** A person who has maintained a permanent place of abode within this state for at least 90 days immediately preceding an application for a WDFW license; has established by formal evidence (drivers license or voter registration card) an intent to continue residing within this state; and who is not licensed to hunt or fish as a resident in another state.

**Safety Zone:** An area posted to no hunting by the WDFW for safety purposes.

**Special Hunting Seasons:** Hunting seasons set by rule of the Fish and Wildlife Commission for the purpose of taking specified wildlife with a special hunting permit.

**Spike Bull Areas:** Bull elk taken in these areas must have at least one antler that is a spike beam that does not branch above the ears. An animal with branched antlers on both sides is illegal, but an animal with a spike on one side is legal in spike only areas.

**Two Point Minimum Buck:** Any buck deer with at least two antler points on one antler is legal. (See page 25)

Three Point Minimum Buck/Bull : Any buck deer/bull elk with at least three (3) antler points on one antler is legal. (See pages 25 and 33)

Three Point Minimum or Antlerless (Deer and Elk): Any buck/bull with three (3) or more points on one antler or a deer/elk without antlers; (doe and fawn deer and cow and calf elk are antlerless.) (See pages 25 and 33)

**Upland Game Birds:** Quail, chukar, pheasant, and gray partridge. Grouse are not upland birds.

Valid License: A current unaltered license issued to the holder for the specific game animal hunted.

Valid Tag: A current, unaltered, unnotched tag issued to the holder to hunt for the specified game animal on the tag.

Visible Antler: A horn-like growth on the head of deer, elk, or moose that projects above the hairline.

Western Washington: All areas west of the Pacific Crest Trail and west of (and including) the Big White Salmon River in Klickitat and Skamania counties.

White-tailed Deer: Means any whitetailed deer (species Odocoileus virginianus) except the Columbian White-tailed deer (species Odocoileus virginianus leucurus).

Wild Animals: Includes all mammals except feral domestic mammals and old world rats and mice.

Wild Birds: All species of birds that exist in Washington in the wild state. Youth: Under 16 years of age.

# **Equipment and Hunting Methods**

#### 1. Modern Firearm Regulations

**Rifles**—Elk, deer, and bear may be hunted with a minimum of 24 caliber (6 mm) centerfire. Cougar may be hunted with 22 caliber centerfire rifle. Rimfire rifles are not legal. **Handguns** must have minimum barrel length of 4 inches per manufacturers specification, and fire a minimum 24 caliber centerfire cartridge.

**Shotguns**—Deer, bear, and cougar may be hunted with 20 gauge to 10 gauge shotguns shooting slugs or #1 or larger buckshot.

Other big game may be hunted with a 10 or 12 gauge shotgun using slugs.

#### 2. Muzzleloaders

(a) It is illegal to carry or possess any firearm during special muzzleloading seasons which does not meet the following specification for muzzleloader: Is loaded from the muzzle and uses black powder or a black powder substitute as recommended by the manufacturer for use in muzzleloading firearms. Has a single or double barrel of at least 20 inches, rifled or smoothbore. Ignition is to be wheellock, matchlock, flintlock, or percussion using original style percussion caps that fit on the nipple and are exposed to the elements. Sights must be open, peep, or of other open sight design. Telescopic sights or sights containing glass are prohibited. Fiber optic sights are legal.

It is unlawful to have any electrical device or equipment attached to a muzzleloading firearm while hunting. (b) A muzzleloading firearm used for deer must fire a single, non-jacketed lead projectile of nominal 40 caliber or larger except that buckshot size #1 or larger, may be used in a smoothbore of 60 caliber or larger. (c) A muzzleloading firearm used for all other big game must fire a single, non-jacketed lead projectile of nominal 50 caliber or larger, or at least 170 grains.

(d) Muzzleloader hunters can carry a handgun designed to be charged with black powder only. It is NOT legal for hunting or dispatching big game.
(e) Muzzleloader hunters may lawfully hunt game birds with a muzzleloader shotgun.

(f) Only one barrel of a double barrel muzzleloader may be charged with a load at any one time while hunting in a muzzleloading season. Muzzleloaders hunting in a firearm restriction area, outside of a muzzleloader season, may have both barrels charged.

(g) In-line Muzzleloader: In-line muzzleloaders are legal only if ignition uses original style percussion caps that fit on the nipple and are exposed to the elements.

#### 3. Archery

(a) It is illegal to hunt big game animals with a bow that has less than 40 pounds of pull measured at 28 inches or less draw length or has a greater than 65% reduction (let off) in holding weight at full draw. (b) It is illegal to hunt big game animals with any arrow, including broadhead, measuring less than 20 inches in length, weighing less than 6 grains per pound of draw weight, and having sharp broadhead blade or blades less than seven-eighths inches wide. It is unlawful to hunt with a broadhead blade unless the broadhead is unbarbed and completely closed to the back end of the blade or blades by a smooth, unbroken surface starting at maximum blade width forming a

smooth line toward the feather end of the shaft and such line does not angle toward the point. Retractable styled broadheads are illegal. (c) It is illegal to carry or have in possession any firearm while in the field archery hunting, during the archery season specified for that area. (d) It is illegal to shoot at wildlife with an arrow from a vehicle or from, across, or along the maintained portion of a public highway. (e) It is illegal to use any device secured to or supported by the bow for the purpose of maintaining the bow at full draw or in a firing position. (f) It is illegal to have any electrical equipment or device(s) attached to the bow or arrow while hunting.

(g) It is unlawful to hunt wildlife with a crossbow.

4. Carrying a modern firearm or handgun during archery or muzzleloader seasons

It is illegal to possess a handgun or any firearm while hunting deer or elk with an archery tag/season. It is illegal to carry any modern firearm while hunting deer or elk with a muzzleloader tag/season.

5. Dispatching wounded game A hunter can only use a hunting method that meets the equipment requirements of his/her tag to dispatch wounded game.

6. Loaded firearms in a vehicle It is illegal to carry, convey, transport, possess, or control a loaded shotgun or rifle in or on any motor vehicle. A rifle or shotgun containing shells or cartridges in either the chamber or magazine, or a muzzleloading firearm that is loaded and capped or primed is considered loaded.

### Prohibited Hunting Methods

- 1. Hunting with artificial lights Hunting big game with the aid of an artificial light or spotlight is prohibited.
- 2. Shooting at wild animals or wild birds while they are on any utility line, pole, its crossarm or insulator is prohibited.

#### 3. Using aircraft

Using aircraft to spot, locate, or report the location of wildlife for the purpose of hunting, or hunting big game on the same day you are airborne, except for a regularly scheduled commercial flight, is prohibited.

- 4. Hunting wildlife from a motor vehicle is prohibited (Exceptions: see Disabled Hunters below)
- 5. Using aircraft, boats, or motor driven vehicles

Using aircraft, boats, or motor driven vehicles to pursue, concentrate, or harass wildlife is prohibited. This includes ATVs. Hunting from boats with motors is permitted if the motor is off and it is not contributing to the boat's propulsion.

- Negligently discharging a firearm from, across, or along the maintained portion of any public highway, regardless of surface, is prohibited.
- 7. Party hunting is illegal It is illegal to harvest a game animal for another hunter. (Exceptions: see Disabled Hunters below)
- 8. Using Dogs

Hunting wild animals with dogs during any deer or elk centerfire rifle season is prohibited.

Hunting or pursuing any big game animal or bobcat with dogs is prohibited.

Allowing a dog, owned or controlled by you, to pursue or injure deer or elk or to accompany you while you are hunting deer or elk is prohibited.

9. Hunting during modern firearm deer or elk seasons

You may not hunt wildlife during any modern firearm deer or elk season, with any firearm 24 caliber or larger or containing slugs or buckshot for big game, unless you have a valid license, permit and tag for one of the following: deer, elk, black bear,

### **Persons with Disabilities**

cougar, mountain goat, bighorn sheep, or moose.

During any modern firearm deer or elk season, it is illegal to hunt any wildlife after legal hunting hours. (See exception to legal big game hunting hours)

## 10. Prohibited firearms/hunting methods

#### It is illegal to:

- a. Hunt game birds with a shotgun capable of holding more than three shells.
- b. Hunt game birds with a rifle or pistol, except forest grouse.
- c. Hunt game birds or game animals with anything other than a firearm, a bow and arrow, or by falconry.
   Bullfrogs may only be taken by

angling, hand dip netting, gigging, and bow & arrow.

- d. Hunt game animals or game birds with a shotgun larger than 10 gauge.
- e. Hunt wildlife with a crossbow.
- f. Hunt wildlife with a fully automatic firearm.

WDFW issues a *Disabled Hunter Permit* to persons with permanent disabilities under certain conditions. For a complete understanding, read WAC 232-12-828. Hunters with disabilities must follow special hunting regulations and restrictions while using this permit. Not every person with a disability will qualify for the WDFW disabled hunter permit.

A person with a disability means a person with a **PERMANENT** disability who is:

(1) not ambulatory over natural terrain without a prosthesis or assistive device such as, but not limited to wheelchair, crutches, cane, or

(2) unable to hold or shoot a firearm or other legal hunting device, or

(3) totally blind or visually impaired. Visually impaired means central visual acuity that does not exceed 20/200 in the better eye with corrective lenses, or the widest diameter of the visual field is no greater than 20 degrees.

(This definition includes, but is not limited to persons with upper or lower extremity impairments who have lost the use of one or both upper or lower extremities, or who have a significant limitation in the use of upper or lower extremities, or who have a diagnosed disease or disorder which substantially impairs or interferes with mobility or the use of upper extremities.)

#### Disabled Hunter Road Entry Opportunities

Many new opportunities are being developed and existing areas may be changing for hunters with disabilities using a motor vehicle to enter "walk-in" only (closed roads) areas. These opportunities are in cooperation with the Department of Natural Resources (DNR), US Forest Service, Department of Fish and Wildlife, private landowners, and private timber companies. Hunters with disabilities who have the official WDFW Disabled Hunter Orange Placard displayed, and under certain conditions identified by special entry permits, MAY be allowed to drive on some roads, otherwise closed to all other unauthorized vehicles. Proper signage and vehicle identification is required. (Able-bodied walk-in hunters please respect hunters' with disabilities rights in these areas. and remember no harassment of properly identified persons with disabilities is allowed).

Access roads are identified though

signage at the gated entry points. Information about road entry opportunities will be posted on the department's web page at



#### www.wa.gov/wdfw.

Information on reservations or a lottery type drawing for special entry areas will be posted on the web page. Information packets will be available at WDFW regional offices after areas have been secured, or after June 30th. For information about opportunities on DNR Lands Only, call 1-877-283-3633. For other information about any other areas call WDFW at 360-902-2349.

Other opportunities are available through the special deer and elk permit drawings and the Private Lands Wildlife Management Area (PLWMA) permit drawings in this pamphlet. Accessible duck and goose blinds are located around the state on private, state, and federal lands (also located on the website or call 360-902-2349). For more information contact any office of WDFW. To request an application for a Disabled Hunter Permit contact the WDFW License Division at 360-902-2460.

# **Tagging and Transporting**

#### 1.Tag your big game immediately

Immediately after any big game animal has been killed, the appropriate tag of the person who has taken the animal must be:

• <u>Validated</u> (The proper triangle notches noting the month and day of the kill must be completely removed.)

• <u>Securely attached</u> to the carcass in a visible manner.



# Notches must be completely removed.

#### A slit is not acceptable.

#### 2. Transporting wildlife

You must transport any big game animal with the proper tag attached. The properly validated tag must remain with the meat until it is eaten (including cold storage). If quartered, the tag should remain with the carcass or largest portion of the carcass. If you need to take the head to a taxidermist and the meat to be processed, you can complete a taxidermy ledger or invoice, providing information outlined under "Possession and Use of Wildlife" for the taxidermist, and keep the tag with the meat at the processor. The tag should remain attached to the hide of a bear or cougar until it is tanned.

#### 3. Evidence of animal's sex

(a) The feathered heads of game birds must be attached to the carcass when they are in your possession in the field or are being transported.

(b) It is illegal to possess or transport big game animals unless evidence of the animal's sex is left naturally attached to the carcass until the carcass is processed or stored for consumption. Evidence of sex means:

Male — head with antlers or horns

attached or penis or testes naturally attached to at least one quarter of the carcass or to the largest portion of meat.

Female — the head or udder must be naturally attached to at least one quarter of the carcass or to the largest portion of meat.

(c) Big game taken in antler or horn restriction areas: The head or skull plate, with both horns or both antlers naturally attached, must accompany the carcass while in transit or in possession.

4. New hunter reporting requirements All deer, elk, black bear, and turkey hunters must report their hunting activity for each tag acquired by January 31 by calling Toll Free 1-877-945-3492 or over the Internet at www.fishhunt.dfw.wa.gov

### Possession and Use of Wildlife

1. Transporting game or portions of meat taken by somebody else

If you transport or possess wildlife (or parts) killed by someone else, you must possess a written statement showing the name, address, license, permit or tag number; the number and kind of animal provided, the date killed, county, and area it was taken in, and the hunter's signature.

- 2. Waste of wildlife You may NOT allow game animals or game birds you have taken to recklessly or intentionally be wasted.
- 3. Purchasing or selling wildlife or their parts

Non-edible portions of wild animals and game birds may be sold or traded (antlers, hides, teeth), except for cougar; bighorn sheep; mountain goat; velvet antlers of deer or elk; or the gall bladder, claws, and teeth of bear, except those claws or teeth permanently attached to a full bear skin or mounted bear or the raw fur of a wild animal or the wild animal itself, if the wild animal, has been trapped in this state with a body gripping trap.

#### 4. Wildlife found dead

You may remove and dispose of wildlife found dead on your property or an adjoining public roadway, but you must first notify WDFW. Dead wildlife can only be removed for disposal, not for personal use or consumption.

#### 5. Possession of antlers

It is legal to possess naturally shed antlers of deer and elk.

#### 6. Stolen wildlife

Lawfully-tagged wildlife is personal property. Theft of wildlife should be reported to local law enforcement.

#### 7. Endangered Species

It is illegal to hunt, possess, or control protected wildlife or endangered species. Endangered species are: pygmy rabbit; fisher; gray wolf; grizzly bear; sea otter; sei, fin, blue, humpback, black right, and sperm whales; Columbian white-tailed deer; woodland caribou; fisher; American white and brown pelicans; peregrine falcon; sandhill crane; snowy plover; upland sandpiper; spotted owl; western pond and leatherback sea turtles; mardon skipper and Oregon silverspot butterflies; and Oregon spotted and northern leopard frogs.

#### 8. Protected Wildlife

It is illegal to hunt, kill, possess, or control protected wildlife. Protected wildlife are: Cascade goldenmantled ground, golden mantled ground, Washington ground, red, Douglas, northern flying and western gray squirrels; steller and California sea lions; seals; dolphins; porpoises; whales, green sea, loggerhead sea and painted turtles; Larch Mountain salamanders; pygmy whitefish, margined sculpins; Olympic mudminnows; cony or pika; North American lynx; Aleutian Canada geese; common loon; least, yellowpine, Townsend's red-tailed chipmunks; hoary and Olympic marmots; wolverines: California mountain kingsnakes; all birds not classified as game birds, except, starlings, house sparrows and mappies; all bats, except when found in or immediately adjacent to a dwelling or other occupied building.

#### 9. Depredating Wildlife

Starlings and house sparrows may be taken at any time. Crows may be taken during the crow season or in the act of depredation. Crow season: Statewide, no limit, Oct. 1, 2001 -Jan. 31, 2002. Magpies may be taken only in the act of depredation (damaging crops or other property).

# **Hunting Access and Restrictions**

- **1. Military installations.** Hunting is allowed on some military lands, but these areas usually require permission or a permit from military authorities. Hunters should check with the military installation before entering these lands.
- 2. State lands. Most state lands are open to hunting unless they are closed by state, local, or municipal laws. State parks are closed to hunting and trapping.
- **3. Private lands.** It is unlawful to trespass. State hunting regulations apply to hunting private land, but do not guarantee access. Entry onto any lands which are fenced, posted, cultivated, or used for commercial agricultural crops or aquaculture without permission is considered trespass. Some private landowners (individuals or corporations) have chosen to deny access to, or across, their property. Check with landowners before entering their property. It is always best to obtain landowner permission before entering private property.

It is unlawful to:

...Hunt in areas posted with *Hunting Only by Written Permission*, without a permission card signed by the landowner on your person.

...Hunt or shoot behind a *Safety Zone* sign.

...Operate a motor vehicle (including ORVs) behind a *No Unauthorized Vehicles* sign unless specifically authorized by the landowner under the Regulated Access Cooperative Agreement with the WDFW.

Some private lands may be open weekends only.

Weyerhaeuser St. Helens Tree Farm Access Hotline 1-866-636-6531.

#### Firearm Laws

Aliens and felons may not possess firearms.

# Restricted and Prohibited Hunting Areas

These areas are closed by Fish and Wildlife Commission action. Other areas may be closed to hunting by local, state, or federal regulations. It is illegal to hunt, except where provided, in the following areas:

- 1. Little Pend Oreille National Wildlife Refuge (Stevens Co.): The southern part of the Little Pend Oreille Natl. Wildlife Refuge in Stevens Co. is closed to hunting and discharge of firearms except during the periods of April 15-May 15 and Oct. 1-Dec. 31. This closure is south of a boundary beginning at the west project boundary in Sec. 3, Township 34 N, R 40 EWM; then E along Rd. 1.0 (Bear Creek Rd.) to the intersection with Rd. 2.0 (Blacktail Mountain Rd.) in Sec. 2; then E along Rd. 2.0 to the east boundary in Sec. 8, Township 34 N, R 42 EWM. The Little Pend Oreille Natl. Wildlife Refuge north of the preceding boundary is open to all legally established hunting seasons from April 15-May 15 and September -December.
- 2. Parker Lake (Pend Oreille Co.): All lands S. of Ruby Creek Rd. (USFS Rd. 2489), N. of Tacoma Creek Rd. (USFS Rd. 2389) and W. of Bonneville Power Administration powerlines are designated as "CLOSED AREA" to the hunting of wild animals and wild birds year around. Closures #1 and #2 were established to provide a protected area for the Air Force Military Survival Training Program.
- 3. Columbia River and all the islands in the river, and the Benton County shoreline below the high water mark, and any peninsula originating on the Benton County shoreline, between Vernita Bridge (Hwy. 24) downstream to the old Hanford townsite powerline crossing (wooden towers) in Sec. 24,

### **Unlawful Possession of Firearms**

Washington State Law, RCW 9.41.040, states:

"A person, whether an adult or juvenile, is guilty of the crime of unlawful possession of a firearm in the first degree, if the person owns, has in his or her possession, or has in his or her control any firearm after having previously been convicted in this state or elsewhere of any serious offense as defined in this chapter."

Have you previously been convicted in this state or elsewhere of a crime which may affect your privilege to carry a firearm? If you have been convicted of one of the offenses as defined in Chapter 9.41 RCW and are found in possession of a firearm while hunting you may be subject to arrest. If you are in doubt, seek appropriate legal counsel. Possession rights may in some cases be restored per Chapter 9.41 RCW.

T 13 N, R 27 E, is designated as a "CLOSED AREA" to the hunting of wild animals and wild birds.

- 4. Green River (GMU 485) (King Co.): Except for special permit hunters, who may also take a black bear and/ or cougar with the appropriate license/tag options, all lands within GMU 485 are designated as a "CLOSED AREA" to the hunting of wildlife by WDFW regulated hunters. The City of Tacoma enforces trespass within GMU 485 on lands owned or controlled by the City during all times of the year.
- **5. McNeil Island (Pierce Co.):** McNeil Island (part of GMU 652) is closed to hunting year around.
- 6. Loo-wit (Cowlitz & Skamania Cos.): All hunting and trapping closed in GMU 522 (Loo-wit).
- 7. The Voice of America Dungeness Recreation Area County Park in Clallam County is closed to all hunting except Wednesdays, weekends, and holidays, from the first weekend in October to the end of January.
- 8. Hanford Reach National Monument/Saddle Mountain National Widlife Refuge: The Wahluke Unit of the Monument/Refuge is open to big game hunting in accordance with State regulations and subject to the following conditions: Only shotguns, muzzleloaders and bows and arrows are allowed. Access is allowed from 2 hours before sunrise to 2 hours after sunset. Overnight camping and/or parking is not allowed. The Columbia River islands between River Mile 351 and 341 (downstream of the B.P.A. powerline crossing in Sec. 11/12, T 11 N, R 28 E) are not open to big game hunting. Additional information is available from the Hanford Reach National Monument/Saddle Mountain NWR, 3250 Port of Benton Blvd., Richland, WA 99352, (509) 371-1801.

#### **Firearm Restriction Areas**

The firearm restriction areas listed on the next page have been established by the Fish and Wildlife Commission. Centerfire and rimfire rifles are not legal for hunting in these areas.

In firearm restriction areas, hunters may hunt only during the season allowed by their tag.

- 1) Archery tag holders may hunt during archery seasons with archery equipment.
- 2) Muzzleloader tag holders may hunt during muzzleloader seasons with muzzleloader equipment except in the GMU 652 restriction area outlined for King County.

3)Modern firearm tag holders may hunt during modern firearm seasons with bows and arrows, muzzleloaders, or revolver-type handguns meeting equipment restrictions, or legal shotguns firing slugs or buckshot.

# Firearm Restriction Areas (By County):

PLEASE NOTE - Other firearm restriction areas are established by local ordinance. Please consult your local sheriff or city for other firearm restriction areas.

- Clallam -The portion of GMU 624 (Coyle) within Clallam Co.
- Clark GMU 564 (Battle Ground). Cowlitz - GMU 554 (Yale); GMU 504
- (Stella). That portion of GMU 564 (Battle Ground) in Cowlitz Co.

#### Franklin, Grant and Adams - That part of GMU 381 W of SR 17 and US Hwy 395.

- **Grays Harbor -** The portion of GMU 658 (North River) beginning at Bay City; W on Hwy 105 to Twin Harbors State Park; S on Hwy 105 to Grayland Grocery; E on Cranberry Rd to Turkey Rd; E & N on Turkey Rd to Bayview Logging Rd; N & E on Bayview Logging Rd to Mallard Slough; E & S on Bayview Rd to Andrews Creek; N along main channel of Andrews Creek to Grays Harbor; N & W along the main navigation channel to Bay City and point of beginning.
- Grays Harbor South Elma That portion of GMU 660 (Minot Peak) described as follows: Beginning at Hwy 12 and Wakefield Rd Junction (South Elma); S on Wakefield Rd, across the Chehalis River to South Bank Rd; SE on South Bank Rd to Delezene Rd; S on Delezene Rd to a point 1 mile from the South Bank Rd: SE along a line 1 mile SW of the South Bank Rd to Oakville-Brooklyn Rd; E on Oakville-Brooklyn Rd to Oakville and Hwy 12; NW on Hwy 12 to Wakefield Rd to Elma and point of beginning. The South Elma restriction applies only during elk seasons.

**Island -** The portion of GMU 410 (Island) on Camano and Whidbey islands.

Jefferson - Indian and Marrowstone islands.

- King The area W of Hwy 203 (Monroe-Fall City, Fall City-Preston Rd) to I-90, I-90 to Hwy 18, Hwy 18 to I-5, I-5 to Pierce-King Co. line; Vashon and Maury islands.
- King The following portion of GMU 652 (Puyallup): Beginning at the intersection of Hwy 410 and southeast Mud Mountain Dam Rd near the King-Pierce Co. line N of Buckley; E on southeast Mud Mountain Rd to 284th Ave SE; N on 284th Ave SE to Hwy 410; W on Hwy 410 to point of beginning. (This restriction includes high power rifles and muzzleloaders.)
- Kitsap E of Hwy 16 originating at the Tacoma Narrows Bridge to Gorst, and E of Hwy 3 to Newbury Hill Rd, N of Newbury Hill Rd and Bremerton-Seabeck Hwy to Big Beef Creek Bridge; all of Bainbridge Island; and Bangor Military Reservation.
- Kittitas GMU 334 (Ellensburg) Closed to high power rifles during deer and elk seasons.
- Mason GMU 633 (Mason Lake) S of Hammersley Inlet; and all of Hartstene Island.
- Pacific GMU 684 (Long Beach) W of Sand Ridge Rd. The portion of GMU 658 (North River) south and west of State Hwy 105 and Airport Rd between Raymond and North River Bridge.
- Pierce GMU 652 (Anderson and Ketron islands) limited to archery, shotgun, and muzzleloader. McNeil Island closed to hunting. See GMU 652 restriction area outlined for King County. GMU 627 (Kitsap) S of Hwy 302 on Longbranch Peninsula is a firearm restriction area.
   Snohomish W of Hwy 9.
- Skagit Guemes Island and March Point N of Hwy 20.
- Thurston GMU 666 (Deschutes) N of U.S. Hwy 101 and I-5 between Oyster Bay and the mouth of Nisqually River.

Whatcom - Area W of I-5 and N of Bellingham city limits including Lummi Island and Point Roberts.

### Big Game Closures

- Clark, Cowlitz, Pacific, and Wahkiakum counties are closed to Columbian white-tailed deer hunting.
- 2. Cathlamet: Beginning in the town of Skamokawa; E on SR 4 to Risk Rd; S & E on Risk Rd to Foster Rd: S on Foster Rd to Elochoman River; upstream along Elochoman River to Elochoman Valley Rd (old SR 407); W on Elochoman Valley Rd to SR 4; E on SR 4 to SR 409; S on SR 409 to Cathlamet Channel of Columbia River; E along N shore of Cathlamet Channel to Cape Horn; S in Columbia River to the state line; W along the state line to a point directly S of the mouth of Skamokawa Creek; N on Skamokawa Creek to SR 4 and point of beginning. This area is closed to deer and elk hunting to protect the Columbian white-tailed deer.
- **3. Willapa National Wildlife Refuge:** Except for Long Island, Willapa National Wildlife Refuge is closed to all big game hunting.
- 4. Walla Walla Mill Creek Watershed (GMU 157): All lands in the Mill Creek Watershed are designated as a "CLOSED AREA" to the hunting of all wild animals and wild birds except for holders of special elk permits during the established open season. This area is closed to motorized vehicles. Entry shall be allowed only by Forest Service Permit for the duration of the hunt. Any entry into the Mill Creek Watershed at other times is prohibited.
- 5. Westport: Closed to hunting of all big game animals on that part of Westport Peninsula lying N of State Hwy 105 from the west end of the Elk River Bridge and Schafer Island Road to the ocean beach.
- **6. Colville:** The taking or hunting of big game or grouse within the Colville Indian Reservation boundaries is prohibited. The trapping of furbearers within the Colville Indian Reservation boundaries is prohibited.

# 2001 Cooperative Road Management Areas

WDFW, with the help of state, federal, and private landowners, coordinates the closure of certain roads to reduce hunter crowding and disturbance to wildlife. Roads have been closed to vehicular traffic in 75 areas, providing over a million acres of relatively undisturbed prime hunting habitat.

It is illegal to operate a motor-driven vehicle on closed roads unless exempted by WDFW or the cooperative agency or company. Road management areas are not closed to all entry, just motorized vehicles. You can walk, bicycle, or horseback ride in the area as much as you like!

There are two types of road closures in the program.

- **1. "Posted Closed" System**. Roads that are closed in an area are posted "closed to vehicular traffic."
- 2. Green Dot System. Under this system, all roads in an area are closed <u>unless posted OPEN with a</u> <u>green dot</u>. You may drive on any roads that have circular green reflectors posted along the roadway. Roads without green reflectors are closed to motor vehicles. To help users, large information boards can be found at major points of entry into the area. Areas under the Green Dot System are designated with (\*) below.

Only portions of the identified GMUs below contain road management areas. Free maps of most road management areas are available at the Olympia Enforcement office. Each WDFW regional office has copies of road management areas in that region.

#### Why Close Roads?

Studies in the Pacific Northwest have

shown that most big game animals avoid active roads by at least onequarter mile, and some move as much as four miles to escape traffic. Closing roads can provide large undisturbed areas for wildlife, like elk, deer, bighorn sheep, eagles, and wild turkeys during critical times of the year.

Intensively managed forests may have three to nine miles of road for each square mile of habitat. For each mile of road, at least four acres are directly removed as productive habitat.

Every animal has a limited amount of energy to survive. Energy spent moving away from disturbances can deplete the energy needed to survive to late spring or give birth to a healthy elk calf. By limiting disturbance, road closures can enhance the health, reproduction, and number of animals in an area.

2.30 c.15 2.30
. 30
o 01
c. 31
e 15
ec. 1
ł
1
1
1
15
1
30
30
30
ł
1
i
30
ay 1
ay 1
i
ar. 15
r. 30
c. 31
i

\* Green Dot System Roads

\*\*Contact Rainier Timberlands for permits to use their fee access areas 1-800-782-1493.

## Special Hunting Season Permit/Application Instructions

Special Hunting Season Permits are used primarily to take limited numbers of female deer and elk for recreation and population control purposes. They are also used to provide high quality hunting experiences by limiting access, allowing only mature animals to be taken, or timing the hunt when the likelihood of success is greater. These permits also provide the opportunity to hunt animals which are not numerous such as mountain goat, moose, and bighorn sheep. A permit does not allow a hunter to take an extra animal, unless specified on the permit.

#### Weighted Point Drawing System -

The system is designed to give applicants who have failed to draw in the past a better chance to draw in the future. It is based on the application history of each applicant. Each year a bonus point is earned by applicants who fail to draw a permit for a species. Points accumulate in each species category. When a hunter draws a permit, the hunter's point total for that species drops to zero. Everyone has a chance to be drawn, but those who have been applying for several years have a better chance of drawing a permit.

New Licensing System (WILD) - The new licensing system makes it possible to bring about some changes in the special hunting season permit drawing system. It will reduce the number of errors made while applying and eliminate the incidence of lost applications experienced under a system using paper application forms.

Permit applications may be purchased in the following ways:

- At hunting and fishing license dealerships
- · at WDFW Olympia and regional offices
- by using a toll free telephone number (866) 246-9453
- through the internet at www.fishhunt.dfw.wa.gov

The cost of an application for a special hunting season permit is \$5.00 for residents, \$50.00 for non-residents, and \$3.00 for youth.

Mailing Address - When purchasing your hunting license for the 2001 license year, it is very important to provide the license dealer with your mailing address. The new licensing system is able to record both your physical street address and your mailing address. If your mailing address is different from your street address, you will need to provide your mailing address. Everyone that applies for a special hunting season permit is mailed the results of the drawing or a permit. If your mailing address is not correct in your license records, you will not receive your notification or permit.

Application Deadline - Special permit applications for deer, elk, mountain goat, moose, bighorn sheep, and turkey must be submitted no later than midnight June 10, 2001. After that time, special hunting season permit applications will not be accepted.

There is no other way to submit an application. Paper documents will no longer be used or accepted.

**The Application Process** - These are the steps to follow to submit an application for a special hunting season permit: 1. Purchase an application from a

- hunting and fishing license dealership, use the toll-free telephone sales number, or the internet. If you purchase your applications from a license dealer, your only record will be your sales receipt. If you purchase your applications using the telephone, you will receive a receipt in the mail. If you purchase your applications over the internet, you can print your shopping cart. The receipt or shopping cart will display your WILD identification number, the species for which you purchased an application, and the cost of each application.
- 2. Read the 2001 Big Game Hunting Seasons and Rules pamphlet to see what hunt choices are available for each species.
- Fill in the "worksheet" to use while submitting your application. Do not mail in this form. It is not an application and will not be accepted as one.
- 4. Decide if you want to apply alone or with a group, identify the group leader (if you want to apply as a part of a group). Note: applying as a group does not increase your chances of being successfully drawn.
- 5. Decide which hunt choices you prefer and in what order.
- 6. Submit the application. Either call the tollfree special permit application number at 1-877-945-3492 or visit the WDFW website at www.fishhunt.dfw.wa.gov
  - a. WILD identification number (WILD ID) - You will be asked to provide your WILD ID, which is printed on each license or transport tag you purchase and your sales receipt. This is your permanent identification number. It will not be necessary to provide any other personal identification number when submitting special hunting season permit applications.

- b. Choose a Species Choose a species for which you would like to submit an application. The new licensing system will only accept applications for species for which you have already purchased a special hunting season permit application.
- c. *Group Number* You will be asked if you want to apply by yourself or if you want to be a part of a group. If you want to apply for a permit by yourself, you will not need to provide a group number. If you want to apply as part of a group, identify the group leader by his/her WILD ID number and the passcode for the application. If you are the group leader, choose a passcode and go on to the next step. If you are not the group leader, you are done.
- d. *Passcode* Passcodes are useful for group applications. It is a four digit number like a PIN number. Your passcode ensures that others are prevented from inadvertently becoming part of your group. Use of a passcode is not required, but if used, must be told to each individual group member before his/her application can be successfully submitted.
- e. *Hunt Choices* If you are applying by yourself or if you are the group leader, respond to the telephone prompts with your hunt choices or fill in the proper blanks on the website application form.

**Multiple Hunt Choices** - It is possible to apply for a maximum of four hunt choices. It is not necessary to apply for more than one hunt choice number, but each hunt will be considered in the drawing in order of priority if more than one is requested. Each hunter must be eligible to apply for each hunt choice requested. Make sure that you and each group member have the correct transport tag for each hunt on the application.

Identification Number - It is very important to make certain that the identification number used in previous drawings is reflected in your license records when purchasing your 2001 hunting license. Your social security number will be required when purchasing hunting licenses in 2001. Hunters under 15 years of age do not have this requirement. It is important for hunters under 15 years of age, who used their social security number when applying for permits, to provide it while purchasing a 2001 hunting license. The social security number is the identification number most commonly used. Driver's license numbers have also been used.

The new licensing system is capable of storing both of these numbers in your license records. If the identification number that was used in past permit drawings is not in your 2001 license records, the points you accrued in past drawings will not be considered.

**Group Applications** - Group applications will be accepted for any species for a group size larger than one. A group application works the same as a "partnership" application has in the past. If a group application is drawn, all of the hunters in the group receive a permit and each hunter can take an animal. The points accumulated by each hunter in the group are averaged and applied to the group application. Note that applying as a group does not increase your chances of successfully drawing a permit.

The maximum group sizes for each species are listed below:

#### 12 Deer

- 12 Elk
- 2 Mountain Goat
- 1 Moose & Bighorn Sheep (not eligible for group application)
- 2 Cougar
- 2 Black Bear
- 4 Turkey

#### Group Application Leader -

- Makes the hunt choice selections on the application
- Makes up the "passcode" for the application.

- Tells the other hunters in the "group" his/her WILD ID number and passcode.
- Is the only one in the group that can make changes to the application after it has been submitted.

**Once-In-A-Lifetime Hunts** - A hunter can only draw and accept one bighorn sheep, moose, or mountain goat permit in his/her lifetime. Those who have drawn permits for sheep and moose will be disqualified if they apply again. Those who drew mountain goat permits in 1999 and beyond will not be eligible to apply again. This lifetime permit holder restrictions does not apply to mountain goat permits acquired before 1999, raffle or auction hunt authorizations, or youth only moose hunts.

**Multiple Applications** - The new license system will only allow each hunter to purchase one application for each species.

#### Deer and Elk Transport Tags -

Applicants for deer or elk special hunting season permits must have a valid deer or elk transport tag as specified in the deer and elk special permit hunt tables. For example, to apply for an archery only elk hunt in the Colockum area, it is necessary to have an Eastern Washington Archery Elk transport tag. The WILD system will not allow you to apply for permits which are in conflict with the transport tag you have. No refunds or exchanges for deer or elk transport tags will be made for anyone applying for deer or elk special hunting permits.

Mountain Goat, Moose, or Bighorn Sheep Hunting Licenses and Transport Tags can only be purchased by hunters who successfully draw permits for those species. Hunters who successfully draw a mountain goat, moose, or bighorn sheep permit must send a check or money order, for the appropriate fee, to the WDFW Olympia office within 15 days of the notification mailing or the permit will become void and will be offered an alternate applicant. No refunds or exchanges will be made for those drawing a special hunting season permit and purchasing a mountain goat, moose, or bighorn sheep hunting license.

#### **Special Permit Hunting Activity**

**Reporting** - Those successfully drawing special hunting season permits are required to report their hunting activity by January 31, 2002.

Notification of Drawing Results - All hunters who submit an application for a special hunting season permit will receive notice of the results in the mail by August 4, 2001. After August 4, if you have not received a notice, you may check drawing results by calling the WDFW Olympia office or one of the WDFW regional offices. Starting August 4, permit applicants can also look up their own results by checking the WDFW internet website www.wa.gov/wdfw

#### **Special Hunting Season Permit Application Worksheet**

Fill in this form before submitting your application for special hunting season permits. Do not mail this form as a special hunting season permit application. It will not be accepted. Use it only for reference while submitting your application over the telephone or the Internet.

- The WILD Identification Number is found printed on your hunting license under your name. This is your personal and permanent Identification Number and identifies you in the WILD licensing system.
- The Group Leader Number is the WILD Identification number of the hunter you choose to make the hunt choices for your group. If you want to apply by yourself, the Group Leader Number is not needed.
- The Group Leader Number is a secret passcode known only by the group leader. The group leader chooses a passcode while submitting the first special hunting season permit application for a group. Other than the group leader, the only people who know the passcode are those informed by the group leader. The passcode is a four digit number, much like a PIN used for ATM cash machine withdrawals.
- Fill in the information only for the species for which you have purchased a special hunting season permit application.

#### **Special Permit Application Worksheet**

Do not mail this form as a special hunting season permit application. It will not be accepted.

Your WILD Identification Number				_		
Species	Group Leader WILD ID Number	Group Leader Passcode	Hunt Choice #1	Hunt Choice #2	Hunt Choice #3	Hunt Choice #4
Deer						
Elk						
Mountain Goat						
Moose						
Bighorn Sheep						
Fall Turkey						

# **Raffle Permit Hunts**

Raffles for special raffle permits will be offered for the 2001 hunting season. They include: One Deer Raffle Permit for an additional any buck deer.

One Elk Raffle Permit for an additional any buck deel. One Elk Raffle Permit for an additional any bull elk. One Bighorn Sheep Raffle Permit for one bighorn ram. One Moose Raffle Permit for any moose.

One Mountain Goat Raffle Permit for any legal mountain goat. Raffle ticket prices:

Proceeds from the sale of raffle tickets will be used for the management and benefit of these species.

There is no limit on the number of tickets a person may purchase. Residents and non-residents are eligible to purchase tickets. There will be no refunds for any raffle ticket purchases.

Raffle tickets may be purchased by internet, telephone or at Olympia WDFW and Regional offices. Raffle tickets must be purchased by August 12.

One winner and two alternates will be drawn for each hunt.

The winner of the deer, elk, bighorn sheep, moose or mountain goat raffle will be issued the appropriate license and tag at no cost. The winner of the deer and elk raffle may purchase an additional deer or elk license/tag for the 2001 season. The raffle will be held at 1:00 p.m., August 13 at the Natural Resources Building in Olympia.

#### **Deer Raffle Permit Hunt**

Number of permits: 1 Bag limit: One additional any buck deer.

Open area: Statewide in any area open to general or permit season, muzzleloader, archery, or modern firearm elk hunts during the 2001 season, except all Private Lands Wildlife Management Areas and GMUs 157, 418, 485, and 522 are closed.

### Open season: September 1-December 31, 2001.

Weapon: Any Legal weapon except archery equipment during archery seasons, muzzleloader equipment during muzzleloader seasons.

#### **Elk Raffle Permit Hunt**

Number of permits: 1 Bag limit: One additional (

Bag limit: One additional any bull elk. Open area and season: Statewide in any area open to general or permit season, muzzleloader, archery, or modern firearm elk hunts during the 2001 season, except all Private Lands Wildlife Management Areas and GMUs 157 and 485 are closed. Weapon: Any legal weapon except archery equipment during archery seasons, muzzleloader equipment during muzzleloader seasons.

#### **Bighorn Sheep Raffle Permit Hunt** Number of permits: 1

Bag limit: One bighorn ram.

- Open area: Sheep Unit 4 (Selah Butte), Sheep Unit 5 (Umtanum), Sheep Unit 7 (Cleman Mountain), or Sheep Unit 13 (Quilomene).
- Open season: September 1 October 31, 2001.
- Weapon: Hunter may use any legal weapon.

#### **Moose Raffle Permit Hunt**

Number of permits: 1

Bag limit: One moose of either sex.

Open area: Any moose unit open during the 2001 season.

- Open season: October 1 November 30, 2001.
- Weapon: Hunter may use any legal weapon.

#### Mountain Goat Raffle Permit Hunt: Number of Permits: 1

Bag limit: One mountain goat of either sex. Open area: Goat Unit 3-6 (Naches

- Pass), Goat Unit 3-9 (Tieton River), Goat Unit 3-10 (Blaze Ridge) or Goat Unit 5-4 (Goat Rocks).
- Open season: September 15-October 31, 2001
- Weapon: Hunters may use any legal weapon.

# Small Game Seasons

#### A small game license is required for all small game except forest grouse and coyotes which can be hunted if the hunter has a big game or small game license.

	Bag Limit	Season Dates	Notes/Exceptions		
Bobcat	none	Statewide: Sept. 4, 2001 - Mar. 15, 2002	Sealing of pelt require	d.	
Coyote	none	Statewide, open year round If hounds are used, season is: Sept. 4, 2001 - Mar. 15, 2002 (Except year round with hounds in Adams, Benton, Franklin, & Grant counties)	CLOSED from Sept. 15 - Nov. 30 in the Pasayten Wilderness, GMUs 426,450 and those portions of GMUs 218, 245, and 448 within external boundaries of the Mount Baker-Snoqualmie, Okanogan, and Wenatchee National Forests.		
Fox	none	Statewide: Sept. 4, 2001 - Mar. 15, 2002		cterior boundaries of the Okanogan, Wenatchee, ational Forests and	
Raccoon	none	Statewide: Sept. 4, 2001 - Mar. 15, 2002	CLOSED on Long Isla National Wildlife Refu		
Cottontail and Snowshoe Hare	5/day see note	Statewide Sept. 1, 2001 - Mar. 15, 2002	Cottontail and snowshoe hare. Note: pygmy rabbit and jackrabbit closed statewide.		
			Possession limit: 15	Straight or mixed bag	
Forest Grouse	3/day see note	Statewide: Sept. 1 - Dec. 31, 2001	Possession limit: 9	Straight or mixed bag	
Lynx Closed s	tatewide, ye	ear round		·	
Crow	none	Statewide: Oct. 1, 2001 - Jan. 31, 2002	Crows in the act of depredation may be taken at any time.		

#### Attention Migratory Game Bird Hunters:

All adult hunters (age 16 and over) of migratory game birds (duck, goose, coot, snipe, and mourning dove) are required to complete a Harvest Information Program (HIP) survey form at a license dealer and possess a Washington Migratory Bird Stamp as evidence of compliance with this requirement when hunting migratory game birds. Youth hunters (15 and under) are required to complete a HIP survey form available through WDFW offices and possess a free Washington Youth Migratory Bird Authorization as evidence of compliance with this requirement when hunting migratory game birds. A federal migratory bird stamp is required by hunters 16 years and older to hunt ducks and geese.

#### Night Hunting and Hound Hunting During Deer and Elk Hunting Seasons

Bobcat, raccoon, and coyote may be hunted at night during established bobcat and raccoon seasons, EXCEPT that: It is unlawful to hunt any wildlife at night or wild animals with dogs (hounds) during the months of September, October, or November in any area open to a centerfire rifle deer or elk season.

The use of hounds to hunt black bear, cougar, or bobcat is prohibited year round. There is no longer a hound license.

#### Wild Turkey Fall Permit Hunts

Who may apply:	Anyone who did not harvest two (2) turkeys in eastern Washing-
	ton during the 2001 spring season. A valid turkey transport tag
	is required to hunt turkey.
<b>B</b> 1 1 1/	

Bag Limit: One (1) turkey of either sex.

Permit Season: October 1-5, shotgun or archery equipment only.

Hunt Choice No.	Hunt Name	Permit Hunt Boundary Description	2001 Permits	Last Season's Applications
3001	Southeast	Asotin, Columbia, Garfield, and Walla Walla counties	50	513
3002	Southern	Klickitat and Skamania counties	75	413
3003	Stevens	Stevens County	300	887
3004	Roosevelt	GMU 133	75	526
3005	Ferry	Ferry County	50	0
3006	Pend Oreille	Pend Oreille County	25	0

#### You may purchase a Hunting License, Permit Application, or Raffle Tickets the following ways:

- At hunting and fishing license dealerships
- At WDFW Olympia and regional offices
- By using a toll free telephone number 1-866-246-9453
- Through the internet at www.fishhunt.dfw.wa.gov

#### You may submit a Permit Application or report Hunting Activity in the following wave:

#### the following ways:

- By using a toll free telephone number 1-877-945-3492
- Through the internet at
- www.fishhunt.dfw.wa.gov



# Black Bear

**License Required:** A valid big game hunting license which includes black bear as a species option is required to hunt black bear.

**Tag information:** One black bear transport tag/license is included with a

big game license that has black bear as a species option. A second black bear transport tag/license must be purchased to take a second bear.

Statewide Annual Bag Limit: Two (2) black bear during the 2001 hunting

General Season					
Hunt Name	2001 Season	Hunt Area			
General Eastern	Aug. 1-Nov. 4	GMUs 121-142, 203-382, 578, 588			
Northeastern	Sept. 4-Nov. 4	GMUs 101-117			
Blue Mt.	Sept. 4-Nov. 4	GMUs 145-154, 162-186			
General Western	Aug. 1-Nov. 11	GMUs 407, 410, 454, 466, 490-520, 524-574, 601-684			
North Cascades	Aug. 1-Nov. 30	GMUs 418-450, 460			
West Side PLWMAs	July 15-Nov. 11	PLWMAs 401, 600			
Long Island	Sept.1-Nov. 11	GMU 699			

season only one of which may be taken in Eastern Washington (hunters may purchase a maximum of two black bear transport tag/licenses.) For information on bear seasons in PLWMAs 401 and 600, hunters should

contact Rainier Timberlands Inc. (PLWMA 401) at 1-800-782-1493; Merrill and Ring (PLWMA 600) at 1-800-998-2382.

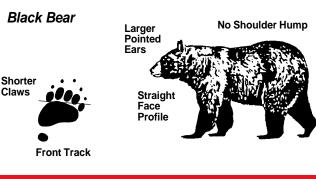
# Hunters are urged not to shoot a sow with cub(s)

Hunting Method: Hunters may use any lawful big game modern firearm, archery, or muzzleloader equipment for hunting black bear. The use of hounds and/or bait to hunt black bear is prohibited.

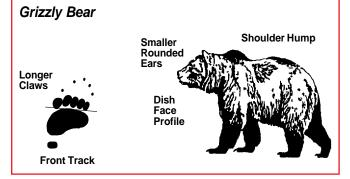
**Spring Bear Season:** The Fish and Wildlife Commission has authorized a permit only spring bear hunt in the Blue Mountains in 2002. The Spring Bear permit season below is for 2002.

### **Know Your Bears**

Grizzlies are Protected by State and Federal Law



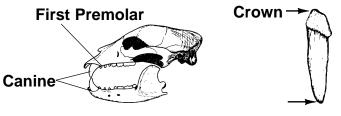
Note: Color and size can't be used for identification.



Spring Permit Season April 15 to May 31, 2002						
HuntHuntHunt2002Choice No.NameAreaPermits						
7001	Blue Creek	GMU 154	15			
7002	Dayton	GMU 162	15			
7003	Tucannon	GMU 166	10			
7004	Wenaha	GMU 169	30			
7005	Mountain View	GMU 172	15			
7006	Lick Creek	GMU 175	15			
7007	Grande Ronde	GMU 186	5			

### **Submitting Bear Teeth**

Successful black bear hunters must submit the black bear premolar tooth, which is located behind the canine tooth of the upper jaw.



Tooth envelopes are available at all regional offices and at the Olympia office.

# Cougar

General Season:

Statewide, Aug.1, 2001 - March 15, 2002.

**License Required:** A valid big game hunting license which includes cougar as a species option is required to hunt cougar.

**Bag Limit:** Two (2) cougar during the 2001-2002 hunting season. It is illegal to kill or possess spotted cougar kittens or an adult cougar accompanied by spotted kittens.

**Tag Information:** One cougar transport tag/license is included with a big game license that has cougar as a species option. A second cougar transport tag/license must be purchased to take a second cougar.

Hunting Method: Hunters may use any lawful big game modern firearm, archery, or muzzleloader equipment for hunting cougar. Cougar may also be

### **Hide Sealing Requirements**

Successful cougar hunters must:	Successful bobcat hunters must:					
Notify WDFW within 72 hours of kill (excluding legal state holidays). Present the cougar skull and pelt to WDFW within 5 days of notification of kill for sealing.	Present the raw bobcat pelt, within 20 days of the close of the hunting or trapping season in which it was killed, to WDFW for sealing.					
Present skull and hide so that teeth and biological samples can be taken. Placing a stick or wedge in the cougar's mouth after harvesting it, aids in the removal of teeth for biological sampling.						
No one may possess an open department seal for cougar or bobcat unless the seal has been cut by a licensed taxidermist or fur dealer who has received and invoiced the pelt for processing.						
Both must call regional office to make appointment for sealing.						
Both must submit skulls or	hides that are not frozen.					

hunted with a 22 caliber or larger centerfire rifle. Rimfire 22 caliber is not lawful. The use of hounds to hunt cougar is prohibited statewide except during public safety cougar removals. For information on possible public safety cougar removals, please contact the Olympia office or one of our regional offices, or check the WDFW website.

# **Deer General Information**

# Reminder: 3 pt. min. for all mule deer in eastern Washington.

**Description:** To hunt deer in Washington, you need to:

- 1. Purchase a big game hunting license with a deer option.
- 2. Choose the appropriate deer transport tag for one of the following hunting methods: modern firearm, muzzleloader, or archery.
- **3.** Hunt only the seasons outlined for the hunting method option.

**Bag Limit:** One deer per hunter during the 2001 hunting season. (Only one big game license with a deer tag option may be purchased per hunter per year, with the exception of raffle permittees.)

**General Season Listings:** The next few pages provide general deer seasons for each hunting method option.

**Special Deer Permit Hunts:** These are listed at the end of the Deer Section. Hunters may apply for these special deer permit-only hunts. Check the Deer Permit table for hunt dates and the deer tag needed to apply.

Permit Only Units: The following GMUs are closed during general seasons: 290 (Desert), 329 (Quilomene), 342 (Umtanum), 371 (Alkali), and 485 (Green River).


GMUs Closed to Deer Hunting: 157 (Mill Creek Watershed) and 522 (Loo-wit). Firearm Restriction Hunts: These are open to all deer hunters.

Antlerless: Deer without antlers. Doe or fawn deer are antlerless.

**Any Buck:** Any deer with visible antlers may be taken (fawns illegal).

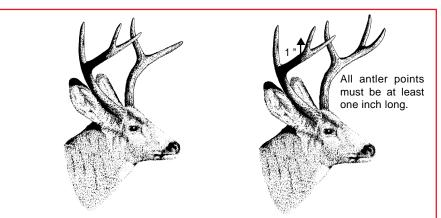
Black-tailed Deer: Any member of black-tailed/mule deer (species Odocoileus hemionus) found west of a line drawn from the Canadian border south on the Pacific Crest Trail and along the Yakama Indian Reservation boundary in Yakima County to Klickitat County, and in Klickitat County west of Hwy 97.

Mule Deer: Any member of blacktailed/mule deer (species Odocoileus hemionus) found east of a line drawn from the Canadian border south on the Pacific Crest Trail and along the Yakama Indian Reservation boundary in Yakima County to Klickitat County, and in Klickitat County east of Highway 97. White-tailed Deer: Means any whitetailed deer (member of the species Odocoileus virginianus) except the Columbian White-tailed Deer (species Odocoileus virginianus leucurus).



**2 Pt. Minimum:** A legal deer taken in these GMUs must have at least 2 antler points on one side. (A 2x2 or a 2x1 are legal in a 2 Pt. min. unit.) All antler points must be at least one inch long. Antler points include eyeguards -- if at least one inch long.

2 Pt. Minimum GMUs: 437, 558, 574, 578, 588, 636, 654 and 681.



**3 Pt. Minimum:** A legal deer taken in these GMUs must have at least 3 antler points on one side. (A 3x3, 3x2, or 3x1 are legal in a 3 Pt. min. unit.) All antler points must be at least one inch long. Antler points include eyeguards -- if at least one inch long.

**3 Pt. Minimum GMUs:** All mule deer in 100, 200, and 300 series GMUs. White-tailed deer in GMUs 127, 130, 133, 136, 139, 142, 145, 149, 154, 162, 163, 166, 169, 172, 175, 178, 181, and 186.

# A Modern Firearm General Deer Seasons

**License Required:** A valid big game hunting license which includes a deer species option.

**Tag Required:** Valid modern firearm deer tag on his/her person.

Hunting Method: Modern firearm deer tag hunters may use rifle, handgun, shotgun, archery, or muzzleloader, but only during modern firearm seasons. Modern firearm, archery, and muzzleloader equipment must meet equipment regulations.

**Hunter Orange:** Is required for anyone hunting in an area open to modern firearm deer or elk seasons.

#### **Firearm Restriction Areas:**

GMUs 334, 410, 454, 504, 554, 564, 624, 627, 633, 652, 658, 660, 666, and 684 have high-power rifle restrictions adopted by the Fish and Wildlife Commission. Be sure to read firearm restrictions.

**Season Overlap:** Early archery deer and early muzzleloader deer hunters hunt in common with modern firearm hunters in the high buck season in Wilderness Areas and Lake Chelan Recreation Area.

Hunt Area	Dates	Game Management Units (GMUs)/Areas	Legal Deer
High Buck	Sept. 15-25	Alpine Lakes, Glacier Peak,	3 pt. min.
Seasons		Pasayten, and Olympic Peninsula Wilderness Areas: Lake Chelan	
		Recreation Area; and that part of	
		Henry Jackson Wilderness Area	
		west of the Pacific Crest Trail.	
Early Season Western	Oct. 13-31	407, 418, 426, 448-466, 490,	Any buck
Washington	000. 10 01	501-520, 524-556, 560, 568, 572,	
Black-tailed		601-633, 638-673, 684	
Deer		410, 564	Any deer
		437, 558, 574, 578, 588, 636, 654, 681	2 pt. min.
Eastern	Oct. 13-26	101-124, 203-382, <b>except</b> closed	White-tailed, any buc
Washington White-tailed		in GMUs 290, 329, 342, 371, and PLWMA 201	
Deer	Oct. 13-21	127-154, 162-186	White-tailed, 3 pt. mir
Mule Deer	Oct. 13-21	All 100, 200, and 300 series	3 pt. min. except any
		GMUs except closed in GMUs 157,	deer in that part of GML
		290, 329, 342, and that part of 371	381 W of Hwy 395
Youth and Dis	sahlad Hunti	E of Hwy 82, and PLWMA 201	and SR 17
Eastern	Oct. 13-21	204, 209, 215	Any white-tailed deer
Washington			
White-tailed			
Deer	0+ 40.04	200.240.200.200	Anudaan
Eastern Washington	Oct. 13-21	209-248, 260, 269	Any deer
Deer			
Persons of D	-		
Eastern	Oct. 13-21	145-154, 162-186	White-tailed, 3 pt. min or antlerless
Washington White-tailed			or antieriess
Deer			
		abled, or Youth Seasons	
Eastern Washington	Oct. 13-26	101-124	Any white-tailed deer
White-tailed	Oct. 13-21	127-142	White-tailed 3 pt. min. or antlerless
Deer			or anneness
Eastern	Oct. 13-21	142	Mule Deer, 3 pt. min.
Washington			or antlerless
Mule Deer Late Buck Se	25005		
Western	Nov. 15-18	All 400, 500, and 600 series GMUs	Any buck, except 2 pt
Washington		except closed in GMUs 418, 426,	min. in GMUs 558, 63
Black-tailed		437, 448, 450, 460, 485, 522,	654, 681; and any de
Deer	N 5 40	574, 578, and 588	in GMUs 410 and 564
Eastern Washington	Nov. 5-19 Nov. 10-18	105 -124 127-142	White-tailed, any buck
White-tailed Deer	NOV. 10-18	127-142	White-tailed, 3 pt. min
	Inter Educat	ion (AHE) Graduates Seasons	
Eastern	Dec. 9-15	130-142	White-tailed,
Washington		-	Antlerless only
White-tailed			
Deer			

# Archery General Deer Seasons

License Required: A valid big game hunting license which includes a deer species option.

**Tag Required:** Valid archery deer tag on his/her person.

Hunting Method: Archery Only. Archery tag holders can only hunt during archery seasons and must hunt with archery equipment. Archery equipment must meet regulations on.

**Hunter Orange:** Is required for anyone hunting in an area open to modern firearm deer or elk seasons.

**Early Season Overlap:** Early archery deer seasons overlap the modern firearm high buck hunt in Alpine Lakes, Glacier Peak, and Olympic Peninsula Wilderness Areas, and Lake Chelan Recreation Area. Early archery deer seasons overlap damage control elk hunts (Muzzleloader Area 911-Fairview) (overlap Sept. 1-15) in portions of GMU 328 (Naneum) and GMUs 372, and 382. Early archery deer seasons also overlap modern firearm damage control hunts in the Malaga A (Elk Area 032) in GMU 251.

Late Season Overlap: Late archery deer seasons overlap late muzzleloader deer seasons in GMUs 410 (Islands); and 666 (Deschutes). Late archery deer seasons overlap late muzzleloader elk seasons in GMU 454 (Issaquah); 505 (Mossyrock); 601 (Hoko); and 652 (Puyallup).

Note: Grouse, bear, cougar, mountain goat, and bighorn sheep seasons may be open concurrent with archery seasons.

Weyerhaeuser St. Helens Tree Farm Access Hotline 1-866-636-6531.

		Game Management	
Hunt Area	Dates	Units (GMUs)/Areas	Legal Deer
Early Archer	y Deer Season	IS	
Western Washington Black-tailed	Sept. 1-30	407-426, 448-466, 490-520, 524-556, 560-572, 601-633, 638-673, 684 and Long Island.	Any deer, except buck only in GMUs 506, 530, 550, 568, 672, 673
Deer		437, 558, 574, 578, 588, 636, 654, 681	2 pt. min. or antlerless
		Alpine Lakes, Glacier Peak, and Olympic Peninsula Wilderness Areas	3 pt. min. or antlerless
Eastern Washington	Sept. 1-30	<b>101-127</b> , 204, 249-251, 260, 262, 328, 334-340, 346-368, 372	3 pt. min.
Mule Deer	Sept. 1-15	130-154, 162-178,181, 186,	3 pt. min., except any
		209-242, 248, 254, 266, 269, 272, 278, 284, 381, 382	deer in GMU 381
	Sept. 16-30	130-154, 162-178, 209-242, 248, 254, 266, 269, 272, 278, 284, 381, 382	3 pt. min. or antlerless except any deer in GMU 381
Eastern	Sept. 1-30	101-124, 204-284	Any white-tailed deer
Washington White-tailed Deer		127-154, 162-186	White-tailed, 3 pt. min. or antlerless
Late Archery	Deer Seasons	; ;	
Western	Nov. 21-Dec. 8	588	2 pt. min. or antlerless
Washington	Nov. 21-Dec. 15	558, 636, 681	2 pt. min. or antlerless
Black-tailed Deer		460, 466, 506-520, 524, 530, 556, 560, 572, 601, 607-618, 638, 648, 673, and Long Island	Any deer, except buck only in GMUs 506 ,530, and 673
	Nov. 21-Dec. 31	407, 410, 454, 505, 603, 624, 627, 642, 652, 660-672	Any deer, except buck only in GMU 672
		437	2 pt. min. or antlerless
Eastern	Nov. 21-Dec. 8	145, 178	3 pt. min. or antlerless
Washington Mule Deer	Nov. 21-Dec. 15	127	3 pt. min. or antlerless
wule Deer	Nov. 21-Dec. 8	209, 215, 233, 243, 250, 346, 352, 364, 368	3 pt. min.
		272	3 pt. min. or antlerless
Eastern	Nov. 10-Dec. 15	101	Any white-tailed deer
Washington	Nov. 21-Dec. 8	209, 215, 233, 272	Any white-tailed deer
White-tailed Deer		145, 178	White-tailed, 3 pt. min. or antlerless
	Nov. 21-Dec. 15	105, 117, 121, 124	Any white-tailed deer
		127	White-tailed, 3 pt. min. or antlerless

# Auzzleloader General Deer Seasons

License Required: A valid big game hunting license which includes a deer species option.

**Tag Required:** Valid muzzleloader deer tag on his/her person.

Hunting Method: Muzzleloader only. Muzzleloader tag holders can only hunt during muzzleloader seasons and must hunt with muzzleloader equipment. Muzzleloading equipment must meet regulations.

**Early Season Overlap:** Modern firearm deer hunters hunt in common with muzzleloader and archery deer hunters in the high buck hunts.

Late Season Overlap: Late muzzleloader deer seasons overlap late archery deer seasons in GMUs 410 (Islands); and 666 (Deschutes).

**Hunter Orange:** Is required for anyone hunting in an area open to modern firearm deer or elk seasons.

**Firearm Restriction Areas:** Modern firearm and other firearm restrictions may apply. See restrictions by county.

Hunt Area	Dates	Game Management Units (GMUs)/Areas	Legal Deer
High Buck Seasons	Sept. 15-25	Alpine Lakes, Glacier Peak, Pasayten and Olympic Peninsula Wilderness Areas, Lake Chelan Recreation Area and that part of the Henry Jackson Wilderness Area west of the Pacific Crest Trail	3 pt. min.
Early Muzzle	loader Deer Se	easons	
Western Washington Black-tailed Deer	Oct. 6-10	407, 418, 426, 448, 501, 504, 505, 513, 520, 530, 554, 568, 603, 612, 624, 627, 638, 642, 660, 663, 672 673, 684	Any buck
		410, 454, 564, 652, 666	Any deer
		437, 578	2 pt. min.
Eastern	Oct. 6-10	109, 117, 124	Any white-tailed deer
Washington		133, 142, 145, 149	White-tailed, 3 pt. min
White-tailed Deer		209, 239, 243, 244, 245, 246, 250, 251, 284, 381	Any white-tailed buck
Eastern Washington Mule Deer	Oct. 6-10	109, 117, 133, 142, 145, 149, 209, 239, 243, 244, 245, 246, 250, 251, 284, 336, 352, 360, <b>381</b> , 382	Mule deer, 3 pt. min.
Late Muzzlel	oader Deer Se	asons	
Western Washington	Nov. 21-Dec. 15	410, 501, 504, 564, 666, 684, and Muzzleloader Area 926	Any deer
Black-tailed		550, 602, 633, 651	Any buck
Deer		654	2 pt. min.
	Nov. 21-Dec. 8	578	2 pt. min.
Eastern	Nov. 21-Dec. 8	113	Any white-tailed deer
Washington White-tailed Deer		130, 139, 172, 181, 284	White-tailed, 3 pt. min. or antlerless
Eastern Washington	Nov. 21-Dec. 8	130, 284, <mark>38</mark> 1	Mule deer, 3 pt. min. or antlerless
Mule Deer		382	3 pt. min.

### **Firearm Restricted Hunts**

Hunt Area	Dates	Game Management Units (GMUs)/Areas	Legal Deer
Western Washington	Sept. 1-Dec. 31	Indian Island. Restricted Access *See Note*	Any deer
Black-tailed	Oct. 13-31	410, Vashon & Maury Islands	Any deer
Deer	Nov. 21-Dec. 31	564	Any deer

Hunting license and deer tag required. Archery and muzzleloader hunters must use hunting method in compliance with tag. Check firearm restrictions. Archery, Shotgun, Muzzleloader or revolver type handguns only. In firearm restriction areas, modern firearm hunters may hunt with a muzzleloader equipped with a scope. Hunter Orange required.

\***Note**\*Archery only except for one day persons of disability hunt. Archers must qualify during the June to August period to hunt. For information call Bill Kalina at (360) 396-5353.

# **Special Deer Permits**



### Hunts Open to Deer Permit Holders Only

#### Application deadline: June 10, 2001 – See application information and procedures.

You may submit only one Special Deer Permit Application. The application may contain 1-4 hunt choices. Use the 4-digit Hunt Choice Number on your application. Hunters may hunt only with hunting method in compliance with tag. (NOTE: Hunt Choice Numbers change every year.)

Hunt						Last
Choice		Permit	Special	Boundary		Season's
No.	Name	Season	Restrictions	Description	Permits	Apps.
Mode	rn Firearm Deer F	Permit Hun	ts (Only modern firearm and	d muzzleloader deer tag holder	s may ap	oply)
1001	Sherman	Oct. 13-26	White-tailed, Antlerless	GMU 101	200	838
1002	Kelly Hill	Oct. 13-26	White-tailed, Antlerless	GMU 105	200	584
1003	Threeforks	Oct. 13-26	White-tailed, Antlerless	GMU 109	400	1,174
1004	Selkirk	Oct. 13-26	White-tailed, Antlerless	GMU 113	50	508
1005	49 Degrees North	Oct. 13-26	White-tailed, Antlerless	GMU 117	200	1,226
1006	Huckleberry	Oct. 13-26	White-tailed, Antlerless	GMU 121	500	1,877
1007	Mt. Spokane	Oct. 13-26	White-tailed, Antlerless	GMU 124	1000	1,752
1008	Mica Peak	Oct. 13-21	White-tailed, Antlerless	GMU 127 <sup>a</sup>	160	420
1009 1010	Cheney Roosevelt	Oct. 13-21 Nov. 5-15	Antlerless Antlerless	GMU 130ª GMU 133ª	150 450	548 1,375
1011 1012	Harrington Steptoe	Nov. 5-15 Nov. 5-15	Antlerless Antlerless	GMU 136ª GMU 139ª	125 250	721 666
1012	Almota	Nov. 5-15	Antierless	GMU 142	250	1001
1013	Mayview	Nov. 5-15	Antieriess	GMU 145	700	1,233
1015	Prescott A	Nov. 5-15	Antlerless	GMU 149	400	1,495
1016	Prescott B	Nov. 5-15	Antlerless	That portion of GMU 149	175	717
1010		1101.0 10		north and east of Hwy 26		, , ,
1017	Blue Creek	Nov. 5-15	White-tailed, Antlerless	GMU 154	200	656
1018	Dayton	Nov. 5-15	White-tailed, Antlerless	GMU 162	250	893
1019	Marengo A	Nov. 5-15	White-tailed, Antlerless	GMU 163	200	535
1020	Marengo B	Nov. 5-15	Antlerless	GMU 163	75	707
1021	Peola	Nov. 5-15	Antlerless	GMU 178	150	504
1022	Blue Mtns.Foothills A	Nov. 5-20	Any White-tailed	GMUs 149, 154, 162-166		1,978
1023	Blue Mtns.Foothills B	Nov. 5-20	Any White-tailed	GMUs 145, 172-181	50	1,168
1024	East Okanogan	Nov. 1-15	Any White-tailed	GMU 204	100	1,136
1025	West Okanogan	Nov. 1-15	Any White-tailed	GMUs 209, 218-242	100	992
1026	Sinlahekin	Nov. 1-15	Any White-tailed	GMU 215	50	765
1027	Chewuch	Nov. 1-15	Any Buck	GMU 218	30	1,089
1028 1029	Pearrygin	Nov. 1-15	Any Buck	GMU 224	35 25	1,566
1029	Gardner Pogue	Nov. 1-15 Nov. 1-15	Any Buck Any Buck	GMU 231 GMU 233	25 15	1,183 629
1030	Chiliwist	Nov. 1-15	Any Buck	GMU 239	25	605
1031	Alta	Nov. 1-15	Any Buck	GMU 242	25 30	1,495
1032	Manson	Nov. 1-15	Any Buck	GMU 242 GMU 243	15	491
1034	Chiwawa	Nov. 1-15	Any Buck	GMU 245	15	553
1035	Slide Ridge	Nov. 1-15	Any Buck	GMU 246	15	000
1036	Entiat	Nov. 1-15	Any Buck	GMU 247	15	1,363
1037	Big Bend A	Oct. 13-21	Antlerless	GMU 248	50	382
1038	Big Bend C	Nov. 1-15	Antlerless	GMU 248	50	0
1039	Swakane	Nov. 1-15	Any Buck	GMU 250	15	1,065
1040	Mission	Nov. 1-15	Any Buck	GMU 251	15	605
1041	St. Andrews	Oct. 13-21	Antlerless	GMU 254	50	0
1042	Foster Creek	Oct. 13-21	Antlerless	GMU 260	100	0
1043	Withrow	Oct. 13-21	Antlerless	GMU 262	50	0
1044	Badger	Nov. 1-15	Antierless	GMU 266	75	436
1045	Beezley East	Oct. 13-21	Antlerless	That part of GMU 272	300	809
a <b>D</b>	- hour and a star and a second second	1		in Grant Co.		

<sup>a</sup> Damage hunt primarily on private property.

### 🔁 Use numbers in this column for the Hunt Choice Number!

# Special Deer Permits (continued)

	1.2

Hunt						Last
Choice		Permit	Special	Boundary	2001	Season's
<u>No.</u>	Name	Season	Restrictions	Description	Permits	Apps.
1046 1047	Kahlotus Desert A	Oct. 13-21 Nov. 1-15	Antlerless Any Deer	GMU 284 GMU 290	100 15	465 2,341
1047	Desert B	Nov. 19-25	Antlerless	GMU 290	50	477
1049	Quilomene A	Nov. 7-22	Any Buck	GMU 329	100	2,798
1050	Umtanum A	Nov. 7-22	Any Buck	GMU 342	90	3,772
1051	Alkali A	Nov. 7-22	Any Buck	GMU 371	85	2,111
1052	Alkali B	Nov. 7-22	Antlerless	GMU 371	75	469
1053	East Klickitat	Oct. 13-21	Any Deer	GMU 382	50	485
<mark>1054</mark> 1055	Snoqualmie Green River	Nov. 1-11 Oct. 6-10	Any Buck Any Buck	<mark>GMU 460</mark> GMU 485⁵	500 20	<mark>0</mark> 714
1056	Lincoln	Oct. 13-31	Any Deer	GMU 501	60	613
1050	Stella	Oct. 13-31	Any Deer	GMU 504°	55	335
1058	Mossyrock	Oct. 13-31	Any Deer	GMU 505	115	1,220
1059	Stormking	Oct. 13-31	Any Deer	GMU 510	55	636
1060	South Rainier	Oct. 13-31	Any Deer	GMU 513	55	487
1061	Packwood	Oct. 13-31	Any Deer	GMU 516	75	1,160
1062 1063	Winston Yale	Oct. 13-31 Oct. 13-31	Any Deer Any Deer	GMU 520 GMU 554°	75 35	1,447 306
1063	Marble	Oct. 13-31	2 Pt. Min. or Antlerless	GMU 558	55	756
1065	Lewis River	Oct. 13-31	Any Deer	GMU 560	75	909
1066	Siouxon	Oct. 13-31	Any Deer	GMU 572	75	700
1067	Wind River A	Oct. 13-31	2 Pt. Min. or Antlerless	GMU 574	40	500
1068	Wind River B	Nov. 15-18	2 Pt. Min.	GMU 574	25	665
1069	West Klickitat A	Oct. 13-31	2 Pt. Min. or Antlerless	GMU 578	50	638
1070	West Klickitat B	Nov. 15-18	2 Pt. Min.	GMU 578	35	1,046
1071 1072	Grayback A Grayback B	Oct. 13-31 Nov. 15-18	2 Pt. Min. or Antlerless 2 Pt. Min.	GMU 588 GMU 588	200 50	962 1,646
1072	Pysht	Oct. 13-31	Any Deer	GMU 603 <sup>d</sup>	40	279
1074	Olympic	Oct. 13-31	Any Deer	GMU 621	30	581
1075	Coyle	Oct. 13-31	Any Deer	GMU 624	30	387
1076	Kitsap	Oct. 13-31	Any Deer	GMU 627	20	235
1077	Mason Lake A	Oct. 13-31	Any Deer	GMU 633	5	461
1078 1079	Skokomish Wynoochee A	Oct. 13-31 Oct. 13-31	2 Pt. Min. or Antlerless Any Deer	GMU 636 GMU 648	80 110	543 975
1075	Wynoochee B	Nov. 1-11	Any Buck	GMU 648	10	975 0
1081	Satsop A	Oct. 13-31	Any Deer	GMU 651	150	1,082
1082	Satsop B	Nov. 1-11	Any Buck	GMU 651	10	0
1083	North River	Oct. 13-31	Any Deer	GMU 658	100	546
1084	Minot Peak	Oct. 13-31	Any Deer	GMU 660	100	767
1085	Capitol Peak A	Oct. 13-31	Any Deer	GMU 663	140	810
<mark>1086</mark> 1087	Capitol Peak B Deschutes	Nov. 1-11 Oct. 13-31	Any Buck	GMU 663 GMU 666	<mark>10</mark> 80	<mark>0</mark> 478
1087	Skookumchuck A	Oct. 13-31	Any Deer Any Deer	GMU 667	200	1,350
1089	Skookumchuck B	Nov. 1-11	Any Buck	GMU 667	10	0
	eloader Only De			eer tag holders may apply)		
1090	Green Bluff	Dec. 8-31	White-tailed, Antlerless	That portion of GMU 1 east of Hwy. 2	24 90	73
1091	Blue Mtns Foothills (	C Nov. 21-Dec. 8	3 Any White-tailed	GMUs 149, 154, 162-1	66 60	266
1092	Moses Coulee	Dec. 1-31	Antlerless	GMU 269	50	162
1093	Desert C	Oct. 22-28	Any Deer	GMU 290	4	149
1094	Quilomene B	Oct. 1-10	Any Buck	GMU 329	11	157
1095	Umtanum B	Oct. 1-10	Any Buck	GMU 342	9	284
1096	Alkali C	Sept. 30-Oct.6	Any Buck	GMU 371	12	168
1097 1098	Alkali D Mason Lake B	Sept. 30-Oct.6 Oct. 6-10	Antlerless Antlerless	GMU 371 GMU 633	8 30	52 87
1098	Satsop C	Oct. 6-10	Any Deer	GMU 651	50 50	141
		200.010		00 001		

<sup>b</sup> Green River deer permit hunters may hunt bear and cougar in GMU 485 with cougar and bear tags during permit season.
 <sup>c</sup> Firearm Restriction Areas - Muzzleloader, Revolver Type Handguns, Shotguns, or Archery Equipment Only.
 <sup>d</sup> Permit not valid on Merrill and Ring Tree Farm (PLWMA 600).

# Use numbers in this column for the Hunt Choice Number! All Hunters Report Hunting Activity by calling Toll Free 1-877-945-3492 or Reporting on the internet at www.fishhunt.dfw.wa.gov.

	S	pecial	Deer Permits	S (continued)		
Hunt Choice No.	Hunt Name	Permit Season	Special Restrictions	Boundary Description	2001 Permits	Last Season's Apps.
Arche	ry Only Deer Per	mit Hunts (Or	nly archery deer tag holders	may apply)		
1100	Desert D	Sept. 16-Oct. 5	Any Deer	GMU 290	62	341
1101	Quilomene C	Nov. 23-Dec. 8	Any Deer	GMU 329	126	363
1102	Umtanum C	Nov. 23-Dec. 8	Any Deer	GMU 342	45	414
1103	Alkali E	Nov. 23-Dec. 8	Any Deer	GMU 371	85	324
Specia	al Deer Permit Hu	Ints for Hunt	ers 65 or Older			
1104	Blue Mtn. Foothills D	Oct. 13-21	3 Pt. Min. or Antlerless	GMUs 145, 149, 181	150	204
	Special Deer Per	mit Hunts (N	lust be eligible for the yout	h hunting license and acco	ompanied k	oy an adult
1105	Blue Mtns. Foothills E	Oct. 13-21	Any Deer	GMUs 149, 154, 162-	166 100	326
1106	Blue Mtns. Foothills F	Oct. 13-21	Any Deer	GMUs 145, 172-181	75	224
1107	Mission B	Oct. 13-21	Any Deer	GMU 251	50	0
1108	Quilomene D	Oct. 13-21	Antlerless	GMU 329	75	0
1109	Umtanum D	Oct. 13-21	Antlerless	GMU 342	75	0

Umtanum D Oct. 13-21 Antlerless GMU 342 1109 75 1110 Toutle Oct. 13-31 Any Deer GMU 556 100 2 Pt. Min. or Antlerless 1111 Wind River C Oct. 13-31 GMU 574 75 1112 Satsop D Oct. 10-31 Any Deer GMU 651 10 Skookumchuck C Oct. 6-31 Any Deer GMU 667 1113 60

305

116

141

235

🔁 Use numbers in this column for the Hunt Choice Number!

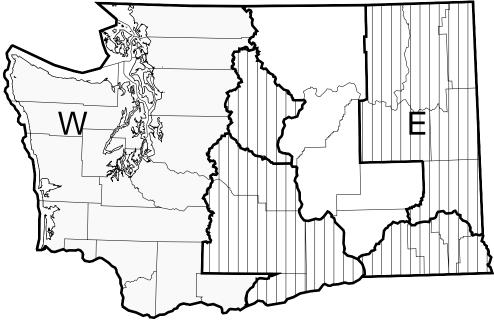
**Deer Identification** White-tailed Deer Mule Deer **Black-tailed Deer** Antlers fork evenly Antlers fork evenly Tines off a single beam • ۲ • Black Brown BlackTip 4" 3-4" 1" Scent or Metatarsal Gland

All Hunters Report Hunting Activity by calling Toll Free 1-877-945-3492 or Reporting on the internet at www.fishhunt.dfw.wa.gov.



# **Elk General Information**

W = Western Washington Area E = Eastern Washington Area



### **Elk Tag Areas and Hunting Methods**

#### E= Eastern Washington Area:

Open Area: All 100, 200, and 300 series GMUs except permit only for all hunters in GMUs 157 and 371. Modern firearm restrictions in GMU 334.

GMUs 101-142 are open to any bull. GMUs 145-186; 249-251, 328, 329 and 335-368 are spike bull only, except by permit.

- EA Eastern Washington
- Archery Tag EF - Eastern Washington
- Modern Firearm General Tag
- EM Eastern Washington Muzzleloader Tag

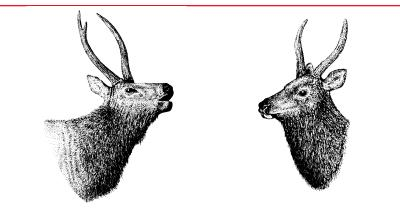
#### W = Western Washington Area:

Open Area: All 400, 500, and 600 series GMUs except closed in GMUs 418, 437 (except for Muzzleloader Area 941), 485, 490, 522, and 636, and modern firearm restrictions in a portion of GMU 660. GMU 554 (Yale) is open only for early archery and muzzleloader seasons. Permit only in GMUs 524, 556, 621, and PLWMA 600 (Pysht). Elk Area 064 in GMU 638 (Quinault) is open to AHE hunters only. See firearm restrictions. Most GMUs in western Washington are 3 Pt. Min.

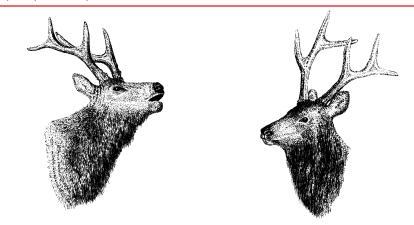
- WA Western Washington Archery Tag
- WF Western Washington Modern Firearm General Tag
- WM Western Washington Muzzleloader Tag

# **Elk General Information**





**Spike Bull Restrictions:** Elk taken in these units must have at least one antler that is a spike that does not branch above the ears. An animal with a spike on one side (1x2) is legal in spike only units. An animal with branched antlers on both sides (2x2) is illegal. Spike bull only GMUs: 145-154, 162-186, 302, 249-251, and 335-368.



**3 Point Minimum Elk**: A 3 Pt. Min. elk means that a legal elk in these GMUs must have at least 3 antler points on one side only. Antler points may include eye guards, but antler points on the lower half of either main beam must be at least four (4) inches long, measured from antler tip to nearest edge of beam. All other antler points must be at least one inch long. A 1x3 and a 2x3 are legal elk in a 3 Pt. Min. unit. 3-Point GMUs: All of western Washington, except for GMUs 454, 564, 568, 574, 578, 588, and Muzzleloader Elk Area 941.

**Any Elk:** Any elk may be taken. (Has been referred to as "Either Sex" in the past.)

Antler Points: Antler points must be at least one-inch in length measured from tip of point to nearest edge of beam. See 3 Point Minimum elk definition below.

**Visible Antler:** A horn-like growth projecting above the hairline.

Any Bull Elk Seasons: Open only to the taking of elk with visible antlers (bull calves are illegal).

**Spike Bull Restrictions:** Elk taken in these units must have at least one antler that is a spike that does not branch above the ears.

**3 Point Minimum Elk**: A 3 Pt. Min. elk means that a legal elk in these GMUs must have at least 3 antler points on one side only.

**Spring Closures:** Some WDFW lands adjacent to winter feeding sites are closed March 1-April 25 and others to May 15 to all public entry. During this period wildlife are recovering from winter stress and cannot tolerate disturbance in critical green up areas. Areas will be defined by posted notices and maps at all major entry points.

**Bag Limit:** One elk per hunter during the 2001 hunting season. (Only one elk tag may be purchased per hunter per year.)

**Description:** To hunt elk in Washington, you need to –

- **1.** Purchase a big game hunting license with an elk tag option.
- 2. Choose the elk tag that designates the area you will hunt in and the hunting method you will use.
  - a. Elk Tag Area: You must choose either eastern or western Washington to hunt and buy the tag for that area. Elk areas are shown on the map on the previous page.
  - **b. Hunting Method:** You must select one hunting method modern firearm, archery, or muzzleloader.

**GMUs Closed to Elk Hunting:** 418 (Nooksack), 485 (Green River), 490 (Cedar River), 522 (Loo-wit), 636 (Skokomish), and 437 (Sauk) except for Muzzleloader Area 941.

**General Elk Seasons:** After you have chosen the area you will hunt and the hunting method you will use, go to the corresponding page (modern firearm, archery, muzzleloader) for general season dates.

**Special Permit Hunts:** Tag holders may apply for hunts that are open to hunters by special permit only. See pgs. 37-40 for a list of permit hunts and the specific tag needed in order to apply for each hunt.

# A Modern Firearm General Elk Seasons

License Required: A valid big game hunting license with an elk tag option. Tag Required: Valid modern firearm elk tag on his/her person for the appropriate area.

**Elk Tag Area:** You must choose either eastern or western Washington to hunt elk. Elk tag areas are shown on the map.

Hunting Method: May use rifle, archery, or muzzleloader, but only during modern firearm seasons. Hunting equipment must meet regulations.

**Firearm Restrictions:** The GMU you hunt in may be affected by a firearm restriction that will not allow you to use a rifle. The following GMUs have Commission-designated firearm restrictions for high power rifles affecting all or portions of a unit: GMUs 334, 410, 504, 554, 564, 624, 627, 633, 652, 658, 660, 666, and 684.

Hunter Orange: 400 square inches of Hunter Orange is required for anyone hunting deer or elk in an area currently open to modern firearm deer or elk hunting.

**Permit Only Units:** The following Game Management Units are closed during general seasons: GMUs 157 (Mill Creek Watershed); 524 (Margaret); 556 (Toutle); 621 (Olympic); and PLWMAs 401 (IP Pacific aka Rainier) and 600 (Merrill and Ring).

Hunt Area	Elk Tag	Game Management Units (GMUs)/Areas	Dates	Legal Elk
Eastern Washington	EF	109 -117, 124 east of Hwy 395	Oct. 27-Nov. 4	Any bull
		101, 105, 121, 124 west of Hwy 395, 127-142	Oct. 27-Nov. 4	Any elk
		145-154, 162-186, 249, that part of GMU 250 S of Hwy 2, 251, 328, 329, 335-368	Oct. 27-Nov. 4	Spike bull
		372, 382	Sept. 1-15	Antlerless
			Oct. 1-5	Antlerless
			Oct. 6-15	Any elk
			Oct. 27-Nov. 4	Any elk
Western Washington	NF n	407, 448, 460, 466, 504-520, 530, 550, 558, 560, 572, 601-618, 624-633, 638-684 Except AHE hunters only in Elk Area 064 in GMU 638 and Elk Area 066 in GMU 660	Nov. 3-11	3 pt. min.
		454	Nov. 3-11	Any bull
		501	Nov. 3-11	3 pt. min. or antlerless
		564, 568, 574-588	Nov. 3-11	Any elk

# Archery General Elk Seasons

**License Required:** A valid big game hunting license with an elk tag option.

**Tag Required:** Valid archery elk tag on his/her person for the area hunted in both early and late seasons.

**Elk Tag Area:** You must choose one of two areas to hunt elk. Elk tag areas are shown on the map.

Hunting Method: Archery only. Archery tag holders can only hunt during archery elk seasons and must hunt with archery equipment. Hunting equipment must meet archery regulations.

**Special Permit Hunts**: Archery elk tag holders may apply for hunts in the Special Permit tables that list their corresponding tag. See permit table for tag eligibility.

**Hunter Orange:** Is required in overlaps with modern firearm deer or elk seasons.

Early Season Overlaps: Early archery elk season overlaps the damage control ML 911 (Fairview) hunt in portions of GMUs 328 (Naneum), 329 (Quilomene), and 334 (Ellensburg).

Late Season Overlaps: Late archery elk season overlaps late muzzleloader elk in GMUs 454 (Issaquah); 505 (Mossyrock); 564 (Battleground); and 652 (Puyallup).

Note: Grouse, bear, cougar, goat, and sheep seasons may be open concurrent with archery seasons.

Weyerhaeuser St. Helens Tree Farm Access Hotline 1-866-636-6531.

	Elk	Game Management				
Hunt Area	Tag	Units (GMUs)/Areas	Dates	Legal Elk		
Early Archery		· · · · · · · · · · · · · · · · · · ·				
Eastern Washington	EA	101-142, 243, 247, 249, 250, 334	Sept. 1-14	Any elk		
<b>J</b>		113-117	Sept. 1-14	Any <mark>elk</mark>		
		145-154, 162-186	Sept. 1-14	Spike bull		
		328, 329, <mark>330</mark> , 335, 336, 340, 352, 356, 364	Sept. 1-14	Spike bull or antlerless		
Western	WA	454, 564, 568, 574, 578, 588	Sept. 1-14	Any elk		
Washington		407, 448, 501 <mark>-505</mark> , 550, 554, 558, 560, 572, 654, 660, 663, 667-673, 684, and Long Island	Sept. 1-14	3 pt. min. or antlerless		
		460, 466, 506, 510, 513, 516, 520, 530, 601, 602, 603, 612-618, 624-633, 638-652, 653, 658, 666, 681. AHE hunt- ers only in Elk Area 064 in GMU 638 and Elk Area 066 in GMU 660. Permit Only in PLWMA 600 in GMU 603.	Sept. 1-14	3 pt. min.		
Late Archery Elk Seasons						
astern	EA	101, 105, <mark>117</mark> -127	Nov. 21-Dec. 8	Any elk		
Washington		178	Nov. 21-Dec. 8	Antlerless Only		
		328, 335, 336, 346, 352, <mark>364</mark> , 368	Nov. 21-Dec. 8	Spike bull or antlerless		
		372	Nov. 21-Dec. 8	Any elk		
		That part of GMUs 352 and 360 south of Upper Nile Loop Rd Bridge and north of Lower Nile Loop Rd Bridge (near Woodshed Restaurant) and north and east of Nile elk fence.	Nov. 22- Jan. 31, 2002	Antierless only		
Western Washington	WA	407, 505, 666, 667, 672, 681, and Long Island. In GMU 681 closed between US Highway 101 and the Columbia River from Astoria-Megler bridge to Wallacut River.	Nov. 21-Dec. 15	3 pt. min. or antlerless		
		454, 564, 588	Nov. 21-Dec. 15	Any elk		
		603, except closed in PLWMA 600, 612, 615, 638, 648 and 652. AHE hunters only in Elk Area 064 in GMU 638 and Elk Area 066 in GMU 660.	Nov. 21-Dec. 15	3 pt. min.		
		506, 520, 530	Nov. 21-Dec. 2	3 pt. min or antlerless		
		506, 520, 530	Dec. 3-15	3 pt. min.		

# Muzzleloader General Elk Seasons

**License Required:** A valid big game hunting license with an elk tag option.

**Tag Required:** Valid muzzleloader elk tag on his/her person for the hunt area in both early and late seasons.

**Elk Tag Area:** You must choose one of two areas to hunt elk. Elk tag areas are shown on the map.

Hunting Method: Muzzleloader only. Muzzleloader tag holders can hunt only during the muzzleloader seasons and must hunt with muzzleloader equipment. Muzzleloader equipment must meet muzzleloader regulations.

**Special Permit Hunts:** Muzzleloader elk tag holders may apply for hunts in the Special Permit tables where their corresponding tag is listed. See permit table for tag eligibility.

Late Season Overlap: Late muzzleloader elk seasons overlap late archery deer seasons in GMUs 454 (Issaquah); 505 (Mossyrock); 564 (Battleground); 601 (Hoko); and 652 (Puyallup). Late muzzleloader elk seasons overlap late archery elk seasons in GMUs 454 (Issaquah); 505 (Mossyrock); 564 (Battleground); and 652 (Puyallup).

Hunter Orange: Is required in overlaps with modern firearm deer or elk seasons.

	Elk	Game Management					
Hunt Area	Tag	Units (GMUs)/Areas	Dates	Legal Elk			
Early Muzzleloader Elk Seasons							
Eastern	EM	109, 247	Oct. 6-12	Any bull			
Washington		127-142	Oct. 6-12	Any elk			
		172, 245, 250, 251, 342, 356, 368	Oct. 6-12	Spike bull			
		ML Area 911 <sup>a</sup>	Aug. 15-Sept. 15	Spike bull or antlerless			
		That part of GMU 368 E of the following boundary: Jump Off Rd and powerlines to S Fork Cowiche Creek, W along S Fork Cowiche Creek to Rd A 5500, E on A 5500 Rd and S on A 5000 Rd to N Fork Ahtanum Creek Rd, S and W on N Fork Ahtanum Creek Rd to A 2000, A 2000 to A 2400 Rd, A 2400 Rd to A 1000 Rd and S Fork of Ahtanum Creek.	Oct. 6-12	Spike bull or antlerless			
Western	WM	454, 564, 568, 684	Oct. 6-12	Any elk			
Washington		460, 504, 513, 530, 554, 602, 603, 607, 652, 654, 660	Oct. 6-12	3 pt. min.			
		501	Oct. 6-12	3 pt. min. or antlerless			
Late Muzzlelo	ader El	k Seasons					
Eastern Washington	EM	101, 105, 121, 124 W of Hwy 395	Oct. 27-Nov. 4	Any elk			
		130-142	Nov. 21-Dec. 8	Any elk			
		346	Nov. 10-14	Spike bull or antlerless			
		ML Area 911	Dec. 1-31	Spike bull or antlerless			
		That part of GMU 368 E of the following boundary: Jump Off Rd and powerlines to S Fork Cowiche Creek, W along S Fork Cowiche Creek to Rd A 5500, E on A 5500 Rd and S on A 5000 Rd to N Fork Ahtanum Creek Rd, S and W on N Fork Ahtanum Creek Rd to A 2000, A 2000 to A 2400 Rd, A 2400 Rd to A 1000 Rd and S Fork of Ahtanum Creek.	Nov. 10-14	Spike bull or antlerless			
Western Washington	WM	501, 505	Nov. 21-Dec. 8	3 pt. min. or antlerless			
		454, 564, 568, 684	Nov. 21-Dec. 15	Any elk			
		574, 578	Nov. 21-Dec. 8	Any elk			
		504, 550, 601, 652	Nov. 21-Dec. 15	3 pt. min.			

<sup>a</sup> Damage hunt primarily on private property.

# **Special Elk Permits**



### Hunts Open to Elk Permit Holders Only

#### Application deadline: June 10, 2001 - See application information and procedures.

You may submit only one Special Elk Permit Application. The application may contain 1-4 hunt choices. Use the 4-digit Hunt Choice Number on your application. Hunters may hunt only with hunting method in compliance with tag. (NOTE: Hunt Choice Numbers change every year).

Hunt							Last
Choice	Hunt	Permit	Special		Boundary	2001	Season's
No.	Name	Season	Restrictions	Elk Tag	Description	Permits	Apps.
Moder	n Firearm Bull	Permit Hunts	(Only modern firearm e	elk tag holders	may apply.)		
2001	Blue Creek A	Oct. 22-Nov. 4	Any Bull	EF	GMU 154	3	1,037
2002	Watershed	Oct. 27-Nov. 4	3 Pt. Min. or Antlerless	EA, EF, EM	GMU 157 <sup>e</sup>	40	1,692
2003	Dayton A	Oct. 22-Nov. 4	Any Bull	EF	GMU 162	6	1,865
2004	Tucannon A	Oct. 22-Nov. 4	Any Bull	EF	Part of GMU 166		1,310
2005	Wenaha A	Oct. 22-Nov. 4	Any Bull	EF	GMU 169	5	1,248
2006	Mountain View A	Oct. 22-Nov. 4	Any Bull	EF	GMU 172	8	780
2007	Couse A	Oct. 22-Nov. 4	Any Bull	EF	GMU 181	1	176
2008	Grande Ronde A	Oct. 22-Nov. 4	Any Bull	EF	GMU 186	1	178
2009	Peaches Ridge A	Oct. 22-Nov. 4	Any Bull	EF	GMUs 336, 346	86	3,133
2010	Goose Prairie A	Oct. 22-Nov. 4	Any Bull	EF	GMUs 352, 356	176	2,710
2011	Bethel A	Oct. 22-Nov. 4	Any Bull	EF	GMU 360	120	2,556
2012	Rimrock A	Oct. 22-Nov. 4	Any Bull	EF	GMU 364	103	2,096
2013	Cowiche A	Oct. 22-Nov. 4	Any Bull	EF	GMU 368	26	1,349
2014	Margaret A	Nov. 3-11	3 Pt. Min.	WF	GMU 524°	18	3,926
2015	Toutle A	Nov. 3-11	3 Pt. Min.	WF	GMU 556°	90	4,181
2016	Olympic A	Nov. 3-11	3 Pt. Min.	WF	GMU 621 <sup>g</sup>	21	553

<sup>e</sup> Modern Firearm, Archery, and Muzzleloader tag holders may apply, but all hunters must wear hunter orange. Entry into the Watershed is by US Forest Service permit only. Under no circumstances will the US Forest Service issue an entry permit to anyone other than a controlled tag holder. The one exception to this rule is that once a tag holder kills an animal, one person may accompany the permit holder to help remove the carcass from the watershed. Persons unable to hunt alone should apply as a partnership or not apply for this hunt.

<sup>f</sup> That part of GMU 166 west of the Tucannon River.

<sup>g</sup> That part of GMU 621 south of BPA powerlines.

° Access may be restricted to weekends only on Weyerhaeuser's Mt. Saint Helens Tree Farm.

### 😉 Use numbers in this column for the Hunt Choice Number!

### Elk Hunts Open to Specified Tag Holders

**License Required:** A valid big game hunting license with an elk tag option.

Hunting Method: All hunters with elk tags identified for each hunt. Hunters must use method listed on their tag, except in Firearm Restriction Areas, where some types of firearms are banned from use.

In Firearm Restriction Areas, modern firearm hunters may hunt with a muzzleloader equipped with a scope.

Hunt Area	Elk Tag	Game Management Units (GMUs)/Areas	Dates	Legal Elk
Eastern	EA, EM	127-142, AHE Only	Dec. 9-31	Any elk
Washington	EF	Grant, Adams, Douglas, Franklin, Okanogan, Benton (S of the Yakima River), and Chelan Co. (N of Hwy 2, except closed with- in 1/2 mile of the Columbia R in Douglas and Grant Cos.	Oct. 27- Nov. 15	Any elk
	EM	ML Area 911 <sup>a</sup> , AHE Only	Nov. 24-30	Spike bull or antlerless
Western Washington	WF, WA, WM	564 (archery and muzzleloader methods only, modern firearm elk tag holders may hunt, but must use archery, muzzleloader or revolver type handgun equipment)	Nov. 3-11	Any elk
	WF	568, 574, 578, 588	Nov. 3-11	Any elk
	WA	ML Area 941 <sup>a</sup> (archery only)	Oct. 1-31	Any elk
	WM	ML Area 941 <sup>a</sup> (muzzleloader only)	Nov. 1, 2001- Jan. 31, 2002	Any elk

<sup>a</sup> Damage hunt primarily on private property.

All Hunters Report Hunting Activity by calling Toll Free 1-877-945-3492 or Reporting on the internet at www.fishhunt.dfw.wa.gov.

# Special Elk Permits (continued)

Hunt Choice No.	Hunt Name	Permit Season	Special Restrictions	Elk Tag	Boundary Description	2001 Permits	Last Season's Apps.
Moder	n Firearm Elk F	Permit Hunts (C		arm and muzzle	loader elk tag hol	ders may	apply)
2017 2018 2019 2020 2021	Three Forks 49 Degrees North Mount Spokane Blue Creek E Dayton D	Oct. 27-Nov. 4 Oct. 27-Nov. 4 Oct. 27-Nov. 4 Oct. 27-Nov. 4 Oct. 27-Nov. 4	Any Elk Any Elk Any Elk Antlerless Antlerless	EF or EM EF or EM EF or EM EF or EM EF or EM	GMU 109 GMU 117 GMU 124 (E of SR GMUs 149, 154 GMUs 162, 163 <sup>h</sup>	15 15 395) 50 50 100	751 0 792 0 0
2022 2023 2024 2025 2026	Shushuskin Malaga A Malaga B Peshastin A West Bar A	Dec. 1-31 Sept. 1-Oct. 1 Nov. 10-Dec. 31 Dec. 1-31 Oct. 22-31	Antlerless Antlerless Antlerless Any Elk Antlerless	EF or EM EF or EM EF or EM EF or EM EF or EM	Elk Area 031ª Elk Area 032ª Elk Area 032ª Elk Area 033 GMU 330	75 65 75 5 10	441 789 945 0 0
2027 2028 2029 2030 2031	West Bar B Taneum Observatory A Manastash Umtanum A	Nov. 1-4 Oct. 31-Nov. 4 Oct. 22-Nov. 4 Oct. 31-Nov. 4 Oct. 31-Nov. 4	Antlerless Antlerless Any Elk Antlerless Antlerless	EF or EM EF or EM EF EF or EM EF or EM	GMU 330 GMU 336 GMUs 340, 342, 3 GMU 340 GMU 342	<mark>10</mark> 200	0 2,053 2,950 3,141 3,001
2032 2033 2034 2035 2036	Cleman Little Naches A Little Naches B Nile Bumping	Dec. 9-31 Oct. 31-Nov. 4 Oct. 1-10 Oct. 31-Nov. 4 Oct. 31-Nov. 4	Antlerless Antlerless Any Bull Antlerless Antlerless	EF or EM EF or EM EF or EM EF or EM EF or EM	ML Area 944 GMU 346 GMU 346 GMU 352 GMU 356	75 250 25 300 530	0 2,756 2,689 1,683 2,571
2037 2038 2039 2040 <mark>2041</mark>	Bethel B Rimrock B Cowiche B Willapa Hills Raymond C	Oct. 31-Nov. 4 Oct. 31-Nov. 4 Oct. 31-Nov. 4 Nov. 7-11 Dec. 1-31	Antierless Antierless Antierless Antierless Antierless	EF or EM EF or EM EF or EM WF or WM WF or WM	GMU 360 GMU 364 GMU 368 GMU 506 Part of GMUs 506,	275 275 180 50 673 <sup>i</sup> 15	2,316 2,154 1,561 2,112 0
2042 2043 2044 2045 2046	Raymond D Raymond E Winston Margaret B Ryderwood	Jan. 1-31, 2002 Feb. 1-28, 2002 Nov. 7-11 Nov. 7-11 Nov. 7-11	Antlerless Antlerless Antlerless Antlerless Antlerless	WF or WM WF or WM WF or WM WF or WM WF or WM	Part of GMUs 506, Part of GMUs 506, GMU 520 GMU 524 GMU 530		0 1,199 1,588 1,888
2047 2048 2049 2050 2051 2052	Coweeman B Toutle B Marble Carlton West Goat Rocks Mt. Adams	Nov. 7-11 Nov. 7-11 Nov. 7-11 Oct. 1-10 Oct. 1-10 Oct. 1-10	Antlerless Antlerless Antlerless 3 Pt. Min. 3 Pt. Min. 3 Pt. Min.	WF or WM WF or WM WF or WM WF or WM WF or WM WF or WM	GMU 550 GMU 556 GMU 558 Elk Area 057 Elk Area 058 Elk Area 059	20 30 60 5 5 5	1,748 2,845 1,838 594 872 969
2053 2054 2055 2056 2057 2058	Lewis River Siouxon Dungeness A Dungeness B Dungeness C Satsop	Nov. 7-11 Nov. 7-11 Nov. 28-Dec. 2 Dec. 5-9 Dec. 12-16 Dec. 1-15	Antierless Antierless Antierless Antierless Antierless Antierless Antierless	WF or WM WF or WM WF or WM WF or WM WF or WM	GMU 560 GMU 572 Part of GMU 621 <sup>j</sup> Part of GMU 621 <sup>j</sup> Part of GMU 621 <sup>j</sup> GMU 651 <sup>f</sup>	75 50 6 6 6 15	1,923 1,340 211 0 0 3
2059 2060 2061 2062 2063	Puyallup A Mashel A North Minot A Deschutes A Williams Creek	Jan. 15-23, 2002 Dec. 15-23 Oct. 20-31 Jan. 15-23, 2002 Nov. 7-11	Antlerless Antlerless	WF or WM WF or WM WF or WM WF or WM WF or WM	GMU 652 Part of GMU 654 <sup>a</sup> Elk Area 067 GMU 666 GMU 673	25	379 394 263 1,154

<sup>a</sup> Damage hunt primarily on private property.
 <sup>h</sup> That part of GMU 162 and 163 excluding National Forest and Rainwater Wildlife Area.
 <sup>i</sup> That part of GMUs 506 and 673 within 1 mile of SR6 between east end of Prairie Rd and Mallis Landing Rd.
 <sup>j</sup> That part of GMU 621 north and west of Jimmy Come Lately Creek and Gray Wolf River.
 <sup>k</sup> That part of GMU 654 south of the Puyallup River.

# 🔁 Use numbers in this column for the Hunt Choice Number!

# Special Elk Permits (continued)

Hunt Choice No.	Hunt Name	Permit Season	Special Restrictions	Elk Tag	Boundary Description	2001 Permits	Last Season's Apps.
Muzzle	eloader Bull Pe	rmit Hunts (Onl	y muzzleloader elk	tag holders may a	oply)		
Early O	ctober hunts may	be subject to fire	closures and acces	s restrictions.			
2064	Blue Creek B	Oct. 1-12	Any Bull	EM	GMU 154	1	136
2065	Dayton B	Oct. 1-12	Any Bull	EM	GMU 162	1	164
2066	Tucannon B	Oct. 1-12	Any Bull	EM	GMU 166	1	83
2067 2068	Wenaha C Mountain View B	Oct. 1-12 Oct. 1-12	Any Bull	EM EM	GMU 169 GMU 172	1 1	71 126
2068	Couse B	Oct. 1-12 Oct. 1-12	Any Bull	EM	GMU 181	1	35
2009	Grande Ronde B		Any Bull Any Bull	EM	GMU 186	1	38
2070	Peaches Ridge B		Any Bull	EM	GMUs 336, 346	11	884
2072	Goose Prairie B	Oct. 1-12	Any Bull	EM	GMUs 352, 356	22	806
2073	Bethel C	Oct. 1-12	Any Bull	EM	GMU 360	17	581
2074	Rimrock C	Oct. 1-12	Any Bull	EM	GMU 364	13	612
2075	Cowiche C	Oct. 1-12	Any Bull	EM	GMU 368	6	571
2076	Margaret C	Oct. 1-12	3 Pt. Min.	WM	GMU 524°	3	746
2077	Toutle C	Oct. 1-12	3 Pt. Min.	WM	GMU 556°	15	912
2078	Olympic B	Oct. 1-12	3 Pt. Min.	WM	GMU 621	3	179
Muzzle	eloader Elk Per	mit Hunts (Only	muzzleloader elk t	ag holders may ap	ply)		
2079	Blue Creek C	Dec. 1-Jan. 31, 2002		EM	GMU 154 <sup>a</sup>	60	314
2080	Columbia A	Dec. 1-31	Antlerless	EM	Part of GMU 162 and GMU 163 <sup>a,I</sup>	,	193
2081	Columbia B	Jan. 1-31, 2002	Antlerless	EM	Part of GMU 162 and GMU 163 <sup>a,I</sup>	,	193
2082	Couse C	Dec. 1-31	Antlerless	EM	GMU 181 <sup>a</sup>	25	105
2083	Couse D	Jan. 1-31, 2002	Antlerless	EM	GMU 181 <sup>a</sup>	25	76
2084	West Bar C	Oct. 1-12	Antlerless	EM	GMU 330	10	0
2085 2086	Observatory B Umtanum B	Oct. 1-12 Oct. 6-12	Any Elk Antlerless	EM EM	GMUs 340, 342, GMU 342 <sup>a</sup>	371 9 350	650 616
2080	Stella A	Nov. 26-Dec. 15	Antierless	WM	GMU 504 <sup>a</sup>	100	351
2088	Stella B	Jan. 1-16, 2002	Antlerless	WM	GMU 504ª	25	360
2089	Yale	Nov. 26-Dec. 15	3 Pt. Min or Antlerless	WM	GMU 554 <sup>a</sup>	75	597
2090	Toledo A	Jan. 1-16, 2002	Antlerless	WM	Elk Area 029ª	30	417
2091	Malaga D	Oct. 6-25	Antlerless	EM	Elk Area 032ª	75	170
2092	Peshastin B <sup>i</sup>	Aug. 18-Sept. 23	Antlerless	EM	Elk Area 033	20	0
2093	Mossyrock A	Jan. 1-16, 2002	Antlerless	WM	Elk Area 052ª	10	325
2094	Randle A	Jan. 1-16, 2002	Antlerless	WM	Elk Area 053ª	15	254
2095 <mark>2096</mark>	Boisfort Raymond A	Jan. 1-16, 2002 Oct. 1-31	Antlerless Antlerless	WM WM	Elk Area 054 <sup>a</sup> Part of GMUs 506,	20 <mark>15</mark>	232 0
0007	0.1	0 1 0 1 1			and 673 <sup>1</sup>	40	0
2097	Satsop	Oct. 6-14	Antierless	WM	GMU 651	10	0
2098 2099	North River North Minot B	Nov. 26-Dec. 15 Oct. 6-14	Antlerless Antlerless	WM WM	GMU 658ª Elk Area 067	20 30	217 192
			raduate Special				
2100	Toledo B	Jan. 17-31, 2002		Any Elk tag	Elk Area 029 <sup>a</sup>	20	83
2101	Mossyrock B	Jan. 17-31, 2002	Antlerless	Any Elk tag	Elk Area 052ª	10	61 61
2102 2103	Randle B Quinault Ridge	Jan. 17-31, 2002 Oct. 1-10	Antlerless 3 Pt. Min. or Antlerless	Any Elk tag Any Elk Tag	Elk Area 053ª GMU 638	15 5	61 214
2103	Chehalis Valley A		Antlerless	Any Elk Tag	Elk Area 066	10	0
2104	Chehalis Valley B		Antierless	Any Elk Tag	Elk Area 066	10	0
2106	Chehalis Valley C		Antlerless	Any Elk Tag	Elk Area 066	10	ŏ
2107	Chehalis Valley E		Antlerless	Any Elk Tag	Elk Area 066	10	Ō
2108	Chehalis Valley F		Antlerless	Any Elk Tag	Elk Area 066	10	0

<sup>a</sup> Damage hunt primarily on private property.
 <sup>i</sup> That part of GMUs 506 and 673 within 1 mile of SR6 between east end of Prairie Rd and Mallis Landing Rd.
 <sup>i</sup> That part of GMU 162 east of North Touchet Rd, excluding National Forest. Mostly private land, winter closures in GMU 162.

° Access may be restricted to weekends only on Weyerhaeuser's Mt. Saint Helens Tree Farm.

# C Use numbers in this column for the Hunt Choice Number! All Hunters Report Hunting Activity by calling Toll Free 1-877-945-3492 or Reporting on the internet at www.fishhunt.dfw.wa.gov.

# Special Elk Permits (continued)

Hunt Choice No.	Hunt Name	Permit Season	Special Restrictions	Elk Tag	Boundary Description Pe	2001 rmits	Last Season's
					Description Pe	mits	Apps.
	ry Permit Hunts						
-	ber hunts may be				0.000		
2109	Blue Creek D	Sept. 1-14	Any Bull	EA	GMU 154	2	124
2110 2111	Dayton C	Sept. 1-14	Any Bull	EA EA	GMU 162 GMU 166	4	283 202
2111	Tucannon C Wenaha D	Sept. 1-14 Sept. 1-14	Any Bull Any Bull	EA	GMU 169	1 2	202
2112	Mountain View C	Sept. 1-14	Any Bull	EA	GMU 172	6	128
2113	Couse F	Sept. 1-14	Any Bull	EA	GMU 181	1	33
2114	Grande Ronde C		Any Bull	EA	GMU 186	1	29
2115	Peaches Ridge C		Any Bull	EA	GMUs 336, 346	88	29 946
2117	Observatory C	Sept. 1-14	Any Elk	EA	GMUs 340, 342, 371	40	578
2118	Goose Prairie C	Sept. 1-14	Any Bull	EA	GMUs 352, 356	267	1,070
2119	Bethel D	Sept. 1-14	Any Bull	EA	GMU 360	100	679
2120	Rimrock D	Sept. 1-14	Any Bull	EA	GMU 364	87	669
2121	Cowiche E	Sept. 1-14	Any Bull	EA	GMU 368	20	362
2122	Margaret D	Sept. 1-14	3 Pt. Min.	WA	GMU 524 <sup>o</sup>	8	1,181
2123	Toutle D	Sept. 1-14	3 Pt. Min.	WA	GMU 556°	55	1,091
2124	Olympic C	Sept. 1-14	3 Pt. Min.	WA	GMU 621	6	281
2125	Raymond B	Nov. 16-30	Antlerless	WA	Part of GMUs 506, 673 <sup>a,</sup>		332
2126	Quinault	Nov. 21-Dec. 15	Antlerless	WA	Part of GMU 638 in	20	0
					Quinault drainage		
2127	Satsop	Sept. 1-14	3 Pt. Min. or Antlerless	s WA	GMU 651	15	0
2128	Tanwax	Jan. 12-21, 2002	Antlerless	WA	GMU 652, excluding areas bounded by Hwy 167, 410, and 164	35 /s	0
2129	Mashel B	Jan 12-21, 2002	Antlerless	WA	Part of GMU 654 <sup>m</sup>	40	183
Perso	ns of Disability	- Special Elk P	ermit Hunts (o	only Persons with Di	sabled Hunter Permit may	apply - s	ee pg. 13)
2130	Observatory D	Oct. 24-Nov. 7	Any Elk	EF or EM	GMUs 340, 342	5	125
2131	Little Naches C	Oct. 1-10	Any Elk	EF, EM, or EA	GMU 346	5	132
2132	Little Naches D	Oct. 30-Nov. 7	Antlerless	EF, EM, or EA	GMU 346	10	87
2133	Centralia Mine A	Oct. 27-28	Antlerless	Any Elk Tag	Portion of GMU 667 within Centralia Mine	2	158
2134	Centralia Mine B	Nov. 3-4	Antlerless	Any Elk Tag	Portion of GMU 667 within Centrailia Mine	2	154
2135	North Shore A	Oct. 1-31	Antlerless	Any Elk Tag	Part of GMU 658 <sup>n</sup>	5	55
2136	North Shore B	Dec. 1-31	Antlerless	Any Elk Tag	Part of GMU 658 <sup>a,n</sup>	5	70
2137	North Shore C	Jan. 1-31, 2002	Antlerless	Any Elk Tag	Part of GMU 658 <sup>a,n</sup>	5	76
2138	Skookumchuck A		Antlerless	Any Elk Tag	GMU 667	4	0
2139	Skookumchuck B		Antlerless	Any Elk Tag	GMU 667	4	0
2140	Chehalis Valley D	Dec. 1-31	Antlerless	Any Elk Tag	Elk Area 066	15	0
	بمرجبة بالتجميلية فيتبطح						

<sup>a</sup> Damage hunt primarily on private property.

<sup>1</sup> That part of GMUs 506 and 673 within 1 mile of SR6 between the east end of Elk Prairie Road and Mallis Landing Rd. <sup>m</sup> That part of GMU 654 south of the Puyallup River.

<sup>n</sup> That part of GMU 658 south and west of SR105 between Raymond and North River Bridge. This is a firearm restriction area. <sup>o</sup> Access may be restricted to weekends only on Weyerhaeuser's Mt. Saint Helens Tree Farm.

🔁 Use numbers in this column for the Hunt Choice Number!





# 2001-2002 Official Big Game/Small Game Hunting Hours\*

Dates	Western WashingtonEastern WashingtonDates (Inclusive)A.M. to P.M.A.M. to P.M.										
	Daylight Savings Time										
Sat. Mon. Mon. Mon. Mon. Mon. Mon.	Sept. 1 Sept. 3 Sept. 10 Sept. 17 Sept. 24 Oct. 1 Oct. 8 Oct. 15 Oct. 22	-	Sun. Sun. Sun. Sun. Sun. Sun. Sun. Sun.	Sept. 2 Sept. 9 Sept. 16 Sept. 23 Sept. 30 Oct. 7 Oct. 14 Oct. 21 Oct. 27	6:00 6:05 6:15 6:20 6:30 6:40 6:50 7:00 7:10	8:20 8:10 7:55 7:40 7:25 7:15 7:00 6:45 6:35	5:45 5:50 6:00 6:10 6:20 6:30 6:40 6:50 7:00	8:10 8:00 7:45 7:30 7:15 7:00 6:45 6:35 6:20			
	Pacific Standard Time										
Mon. Mon. Mon. Mon. Mon. Mon. Mon. Mon.	Oct. 29 Nov. 5 Nov. 12 Nov. 26 Dec. 3 Dec. 10 Dec. 17 Dec. 24 Dec. 31 Jan. 7 Jan. 14 Jan. 21 Jan. 28	· · · · ·	Sun. Sun. Sun. Sun. Sun. Sun. Sun. Sun.	Oct. 28 Nov. 4 Nov. 11 Nov. 18 Nov. 25 Dec. 2 Dec. 9 Dec. 16 Dec. 23 Dec. 30 Jan. 6 Jan. 13 Jan. 20 Jan. 27 Jan. 31	6:15 6:20 6:35 6:45 6:55 7:05 7:10 7:20 7:25 7:25 7:25 7:25 7:25 7:25 7:25 7:25	5:30 5:20 5:10 5:05 4:55 4:50 4:50 4:50 4:50 4:55 5:00 5:10 5:15 5:25 5:35	6:05 6:10 6:20 6:30 6:45 6:50 7:00 7:05 7:10 7:15 7:15 7:15 7:15 7:10 7:05 7:00	5:15 5:10 5:00 4:50 4:45 4:40 4:35 4:35 4:35 4:35 4:40 4:50 4:55 5:05 5:15 5:25			

### **HUNTING SEASON DATES FOR 2002**

The Fish and Wildlife Commission adopted the following general hunting seasons for a three year period to enable hunters to plan vacation periods well in advance of hunting dates. Hunts may be limited to select GMUs. These seasons may be adjusted at any time.

DEER		<u>2002</u>
Modern Firearm	High Buck	Sept. 15-25
	General	Oct. 12*
	Late Buck (eastside)	Nov. 4-19*
	Late Buck (westside)	Nov. 14-17
Archery	Early Deer	Sept. 1-30
Muzzleloader	Late Deer	Nov. 20-Dec.8**
Muzzieloadel	High Buck Early Deer	Sept. 15-25 Oct. 5-9
	Late Deer	Nov. 20-Dec. 8**
	Late Deel	
ELK		<u>2002</u>
Modern Firearm	Western WA	Nov. 2-10
A	Eastern WA	Oct. 26-Nov. 3
Archery	Early Elk Late Elk	Sept. 1-14 Nov. 20-Dec. 8
Muzzleloader		Oct. 5-11
Muzzieloadel	Early Elk Late Elk	Nov. 20-Dec. 8
BLACK BEAR	Westside (except NC)	Aug. 1-Nov. 10
	N Cascades	Aug. 1-Nov. 30
	Eastside (except BM & NE) Blue Mtns & Northeast	Aug. 1-Nov. 3
		Sept. 3-Nov. 3
BOBCAT, RACCOON, FOX	Statewide	Sept. 3-Mar. 15
FOREST GROUSE	Statewide	Sept. 1-Dec. 31
* Ending dates vary	**Dates vary in some areas	

\* These are lawful hunting hours (one-half hour before sunrise to one-half hour after sunset) for all big game animals and small game (except waterfowl, upland birds, and wild turkey) during established seasons.

#### **Exceptions:**

- Bobcat, raccoon and coyote are exempt from hunting hour restrictions during established bobcat and raccoon seasons except when that area is open to modern firearm hunting of deer or elk, hunting hours shall be one-half hour before sunrise to one-half hour after sunset.
- Hunting hours for falconry seasons (except migratory game bird seasons) are exempt from these hunting hours, except on designated pheasant release sites.

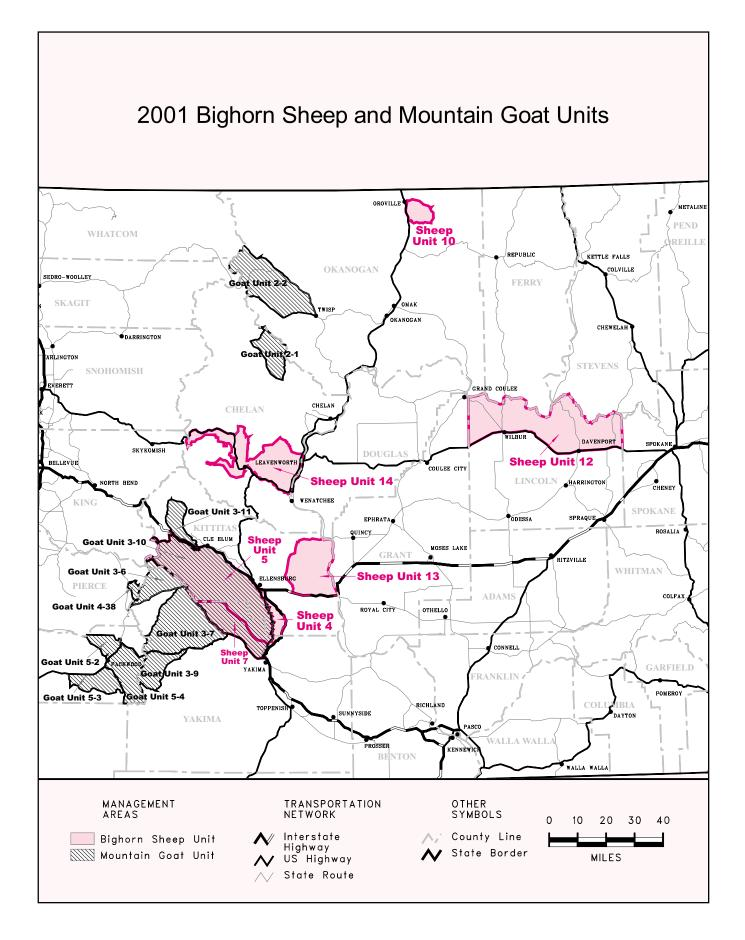
#### OUTDOOR GROUP, INC. PUBLICATIONS DISCLAIMER

The Washington Department of Fish and Wildlife allows appropriate advertising in its annual regulations to help offset increasing costs of printing. Many states have adopted a similar strategy. Promotional advertising does not constitute endorsement by the Department or Outdoor Group, Inc.

To inquire about regulation information, contact: Washington Department of Fish and Wildlife 360-902-2200

To inquire about placing an ad or information about other publications, contact:

Outdoor Group, Inc. • 1-800-564-6818





Lunt

. .

Who May Apply: Anyone with the EXCEPTION of those who drew a mountain goat permit in Washington State in 1999 or 2000. Beginning in 1999, only ONE mountain goat permit will be issued during an individual's lifetime (waived for raffle and auction hunts).

**Bag Limit:** One (1) adult goat of either sex with horns four (4) inches or longer. WDFW urges hunters to refrain from shooting nannies.

**Permit Season:** Permit hunters may start hunting Sept. 1 with archery equipment. The permit season for any legal weapon is Sept. 15-Oct. 31. During this season any legal hunting method is allowed.

Choice No.	Hunt Name	Permit Hunt Boundary Description	2001 Permits	Last Season's Applications
6201	Chelan North	Goat Unit 2-1	2	0
6202	Methow	Goat Unit 2-2	2	1,211
6306	Naches Pass	Goat Unit 3-6	3	1,386
6307	Bumping River	Goat Unit 3-7	2	1,136
6309	Tieton River	Goat Unit 3-9	3	869
6310	Blazed Ridge	Goat Unit 3-10	2	1,932
6311	Kachess Ridge	Goat Unit 3-11	1	644
6438	Corral Pass	Goat Unit 4-38	2	597
6502	Tatoosh	Goat Unit 5-2	3	1,127
6503	Smith Creek	Goat Unit 5-3	1	882
6504	Goat Rocks	Goat Unit 5-4	3	2,287



**Who May Apply:** Anyone with the EXCEPTION of those who have drawn a bighorn permit in Washington State. Only ONE bighorn sheep permit will be issued in a hunter's lifetime (waived for raffle and auction hunts).

Bag Limit: One (1) bighorn ram.

Permit Season: The permit season for any legal hunting method is Sept. 15-Oct. 10.

Hunt Choice No.	Hunt Name	Permit Hunt Boundary Description	2001 Permits	Last Season's Applications
5004	Selah Butte	Sheep Unit 4	4	2,572
5005	Umtanum	Sheep Unit 5	4	2,610
5007	Cleman Mountain	Sheep Unit 7	6	3,592
5012	Lincoln Cliffs	Sheep Unit 12	1	1,078
5013	Quilomene	Sheep Unit 13	6	3,277
5014	Swakane	Sheep Unit 14	1	1,251

#### **Horn Marking Requirements**

A hunter who kills or possesses a bighorn sheep taken in Washington must present the horns for inspection and marking within 10 days to a Department of Fish and Wildlife Regional Office. A Department employee will permanently mark an indentification number on one of the horns.



**Who May Apply:** Anyone with the EXCEPTION of those who have drawn a moose permit in Washington State. Only ONE moose permit will be issued during an individual's lifetime (waived for Mt. Spokane-Youth Hunt, raffle, and auction hunts). Applicants for Mt. Spokane Youth hunt must be eligible to purchase a youth moose permit application and must be accompanied by an adult during the hunt.

**Bag Limit:** One (1) moose of either sex, EXCEPT antlerless only for Mt. Spokane B and Mt. Spokane-Youth Only Hunts.

Permit Season: The permit season for any legal hunting method is Oct. 1-Nov. 30.

Hunt Choice No.	Hunt Name	Permit Hunt Boundary Description	Special Restrictions	2001 Permits	Last Season's Applications
8001	Kettle River	GMUs 101, 105	Any Moose	1	1,415
8002	Threeforks	GMU 109	Any Moose	6	3,964
8003	Selkirk Mountains	GMU 113	Any Moose	18	6,097
8004	49 Degrees North	GMU 117	Any Moose	22	6,686
8005	Mt. Spokane A	GMU 124	Any Moose	15	4,281
8006	Mt. Spokane B	GMU 124	Antlerless Only	15	2,077
8007	Mt. Spokane - Youth Only	GMU 124	Antlerless Only	10	595
8008	Hangman	GMUs 127, 130	Any Moose	5	682

All Hunters Report Hunting Activity by calling Toll Free 1-877-945-3492 or Reporting on the internet at www.fishhunt.dfw.wa.gov.

### General Seasons, Access Quotas, and Raffle Seasons

#### Buckrun Limited Area Fee Access Quotas and Seasons - Deer

Only hunters possessing a modern firearm deer tag are eligible for access authorizations on PLWMA 201. You may contact the PLWMA manager, Derek Stevens, at 509-345-2577 for information on raffle and access fee hunts.

Hunt Name	2001 Permits	Access Season	Special Restrictions	Boundary Description
Buckrun	150	Sept. 15-Dec. 31	Any Deer (Access Fee)	PLWMA 201

#### **Buckrun Limited Special Deer Permits**

Hunters apply to Washington Department of Fish and Wildlife using special permit application. Only hunters possessing a modern firearm deer tag are eligible for Buckrun special permit hunts. There are no access fees for these hunts. All hunters must have written authorization from the landowner to participate in these hunts. Hunters are limited to one day of hunting during the permit season to be determined by the PLWMA manager. Hunts are scheduled by the manager. All other hunting regulations apply.

Hunt Choice No.	Hunt Name	2001 Permits	One day hunt Permit Season	Special Restrictions	Boundary Description
1114	Buckrun A	10	Sept. 15-Dec. 31	3 pt., 2 pt., Spike or Antlerless	PLWMA 201
1115	Buckrun B	20	Sept. 15-Dec. 31	AHE Graduates Only, 3 pt., 2 pt., Spike, or Antlerless	PLWMA 201
1116	Buckrun C	20	Sept. 15-Dec. 31	Youth Hunters Only, 3 pt., 2 pt., Spike, or Antlerless <sup>a</sup>	PLWMA 201
1117	Buckrun D	20	Sept. 15-Dec. 31	Disabled Hunters Only, 3 pt., 2 pt., Spike, or Antlerless	PLWMA 201

<sup>a</sup> Applicants must be 12-15 years of age and must be accompanied by an adult during the hunt.

PLWMA 201 - Buckrun Limited (Grant County): Located in GMU 272 in Grant County within T23 and 24N and Range 27, 28, and 29E near the town of Wilson Creek as posted. A map of PLWMA 201 is available from WDFW's Region 2 Office in Ephrata, (509) 754-4624.

## Hunter's Code of Conduct

# Respect the Environment and Wildlife

Show respect for the wildlife you hunt by taking only clean, killing shots, then retrieving and properly handling your game. Take only what you will use, even if it is under the legal limit. Learn to tread lightly while afield. Use vehicles only on established roads and trails, practice low-impact camping and travel, and pack out your trash, including cigarette butts and spent shell casings. Report illegal activities immediately.

#### **Respect Property and Landowners**

Always get permission to hunt on private land.

Close any gates you open, and never damage crops or property, including fences, outbuildings or livestock. Alert landowners or land managers about any problems you find on their property. Share your game with the landowner, or say thank you in some other way.

#### Show Consideration of Non-Hunters

Remember that the future of hunting depends on hunters and non-hunters alike. Be considerate of non-hunters' sensibilities, and strive to leave them with positive images of hunting and hunters. Don't flaunt your kill. Treat game carcasses in an inoffensive manner particularly during transport. Be considerate of all outdoor users, including other hunters.

#### Hunt Safely

Exercise caution at all times. Fire your gun or bow only when you are absolutely sure of your target and its background. Use binoculars, not your rifle scope, to identify your target. Wear hunter orange whenever appropriate or required while afield. Remember that hunting and alcohol don't mix.

#### Know and Obey the Law

Obtain proper tags and licenses. Hunt only in allowed areas and during designated times and seasons. Obey bag and possession limits. Use only legal hunting methods and equipment.

# Support Wildlife and Habitat Conservation

Provide hands-on and financial support for conservation of game and nongame species and their habitats. Learn more about wildlife and habitat issues, and urge policymakers to support strong conservation initiatives. Become involved in wildlife conservation organizations and their programs. Purchase state and federal wildlife conservation stamps, even if such stamps are not required for hunting.

#### Pass on an Ethical Hunting Tradition

Invite a young person or a non-hunter next time you go afield to scout or hunt. Attend a hunter education course, and urge others to do the same. Set high ethical standards for future generations of hunters to help ensure hunting will continue.

# Strive to Improve Outdoor Skills and Understanding of Wildlife

Know the limitations of your skills and equipment, and hunt within those limits. Improve your outdoor skills to become more observant, a better hunter, and a better teacher.

Sight-in your firearm and bow, and practice shooting to ensure a clean kill in the field.

Learn more about the habits and habitats of game and non-game wildlife and their management needs.

#### **Hunt Only with Ethical Hunters**

Take pride in being an ethical hunter. Insist that your hunting partners behave in a responsible, ethical manner. Compete only with yourself.

# **PLWMA (continued)**

#### IP Pacific aka Rainier Timber Co. (PLWMA 401) Kapowsin Tree Farm - General Deer Seasons

Hunting Method	Hunting Dates	Special Restrictions
Archery	Aug. 27-Sept. 9	2 Pt. Min. or Antlerless
	Sept. 30-Oct.8	2 Pt. Min. or Antlerless
Modern Firearm	Oct. 9-23	2 Pt. Min.
Muzzleloader	Nov. 23-Dec. 4	2 Pt. Min. or Antlerless

#### IP Pacific aka Rainier Timber Co./Kapowsin Special Deer Permits

Hunters apply to Washington Department of Fish and Wildlife on special permit application.

Hunt Choice No.	Hunt Name	Permit Number	Permit Season	Special Restrictions	Boundary Description
1118	Kapowsin North	30	Dec. 8-10	Hunters age 65 and older, Antlerless Only	PLWMA 401 North
1119	Kapowsin North	20	Dec. 8-10	AHE Hunters Only, Antlerless Only	PLWMA 401 North
1120	Kapowsin Central	50	Dec. 8-10	Antlerless Only	PLWMA 401 Central
1121	Kapowsin South	50	Dec. 8-10	Youth Hunters Only, Antlerless Only	PLWMA 401 South
1122	Kapowsin South	50	Dec. 8-10	Disabled Hunters Only, Antlerless Only	PLWMA 401 South

#### IP Pacific aka Rainier Raffle Deer Permits

Hunter must contact Kapowsin for raffle permit opportunity. Only hunters possessing a valid deer tag (any 2001 deer tag) are eligible for Kapowsin buck permits. Hunters drawing a deer raffle permit may purchase a second deer license for the Kapowsin hunt. Persons interested in these deer permits should contact IP Pacific aka Rainier Timber Co., LLC., 31716 Camp 1 Road, Orting, WA 98360, 1-800-782-1493.

Hunt Name	Permit Number	Raffle Season	Special Restrictions	Boundary Description
Kapowsin North/Buck	8	Nov. 5-17	Buck Only (Raffle)	PLWMA 401 North
Kapowsin Central/Buck	29	Nov. 5-17	Buck Only (Raffle)	PLWMA 401 Central
Kapowsin Central	50	Dec. 8-10	Antlerless Only (Raffle)	PLWMA 401 Central
Kapowsin South/Buck	14	Nov. 5-17	Buck Only (Raffle)	PLWMA 401 South

# **State Lands**

The Washington Department of Natural Resources (DNR) manages 3 million acres of state trust land. These lands are managed to generate income to build public schools, universities, and provide other public benefits. They also provide habitat for fish and wildlife, and offer many opportunities for recreation, such as camping, hunting and fishing.

Each year, thousands of people recreate on public and private lands; most of them treat the land and its resources with respect. But a few do not, and they cause problems for many people who recreate responsibly. Increasingly, private landowners are closing their lands to protect them from vandalism and theft. DNR wants to continue to keep trust lands open for hunting and fishing, but we need your help.

With the listings of many species as threatened or endangered, DNR needs to work harder to protect habitat. Wildlife need snags, trees and brush; fish need streams with clean water and gravel. Healthy habitats help provide healthy fish and wildlife populations. You can help. When you're hunting or fishing, please remember the following:

- · Keep vehicles on roads and out of streams and wetlands.
- Get a permit before cutting large amounts of firewood.
- Snags and downed logs are best used for wildlife habitat, not for firewood.
- Leave your camp area as clean or cleaner than you found it.

For information, contact the nearest DNR region office, or call 1-800-527-3305. Report violators when you see abuse. Help keep public lands open to the public.

# **PLWMA (continued)**

#### IP Pacific aka Kapowsin Elk Raffle Quotas and Seasons

Only hunters possessing a valid elk tag (any 2001 elk tag) and meeting the special restrictions noted for each hunt are eligible for Kapowsin access permits on PLWMA 401. Hunter must contact Kapowsin for auction/raffle permit opportunity. IP Pacific aka Rainier Timber Co., 31716 Camp 1 Road, Orting, Washington 98360.

Hunters drawing a Kapowsin elk raffle permit are eligible to purchase a second elk license for the Kapowsin hunt.

For more information, please call Kapowsin at 1-800-782-1493.

Hunt Name	Quota	Raffle Season	Special Restrictions	Boundary Descriptions
Kapowsin Bull North	2	Sept. 14-29	Auction/Raffle Any Bull, Any Tag	PLWMA 401 North
Kapowsin Bull Central	2	Sept. 14-29	Auction/Raffle Any Bull, Any Tag	PLWMA 401 Central
Kapowsin Bull South	2	Sept. 14-29	Auction/Raffle Any Bull, Any Tag	PLWMA 401 South

**PLWMA 401 - Kapowsin (Pierce County):** Located in GMU 654 in Pierce County on the Kapowsin Tree Farm, Campbell Group as posted.

PLWMA 401 - Kapowsin North (Buckley): That portion of PLWMA 401 description which includes the Buckley block.

**PLWMA 401 - Kapowsin Central (King Creek):** That portion of PLWMA 401 description which lies to the north of the Puyallup River, excluding the Buckley block.

PLWMA 401 - Kapowsin South: That portion of PLWMA 401 description which lies to the south of the Puyallup River.

#### Merrill and Ring (PLWMA 600) Pysht Tree Farm - General Deer Seasons

Hunting Method	General Seasons	Special Restrictions
Archery	September 1-14 and Nov. 21-Dec. 31	Any Deer, South Unit (600B)
Modern Firearm	Oct. 13-31	Buck Only, South Unit (600B)
	Nov. 15-18	Buck Only, South Unit (600B)
Muzzleloader	Oct. 1-10	Buck Only, South Unit (600B)

# **2000 GAME STATUS AND TREND REPORT**

The 2000 Game Status and Trend Report describes the current status and assesses trends in populations for game species within the State of Washington. For major species, separate sections cover each region or other management unit. The 2000 report is 195 pages in length and is available by mail for \$5.00 (to cover reproduction and mail costs). Please complete and send us the form below.

2000 Status and Trend Report Order Form				
Name				
Address				
City State	Zip			
Number of Copies @ \$5.00 each =	,			
Please send this form with check or money order to:				
WDFW - Wildlife Program 600 Capitol Way North Olympia, WA 98501-1091	Make each check payable to: "Washington Department of Fish and Wildlife" WDFW phone: (360) 902-2515			

# **PLWMA** continued

#### Merrill and Ring Deer Raffle Quotas and Seasons

An access fee will be charged by the landowner for hunting on the Pysht Tree Farm. Pysht North A is archery only, all other hunts are open to any legal weapon hunters. The following hunts are raffle hunts offered by Merrill and Ring Tree Farm. Only hunters possessing a valid deer tag (any 2001 deer tag) are eligible for Merrill and Ring hunts. Persons interested in these hunts should contact Merrill and Ring, 11 Pysht River Road, Clallam Bay, WA 98326. For more information, please call Merrill and Ring at 1-800-998-2382. E-mail: pysht@olypen.com, www.merrillring.com

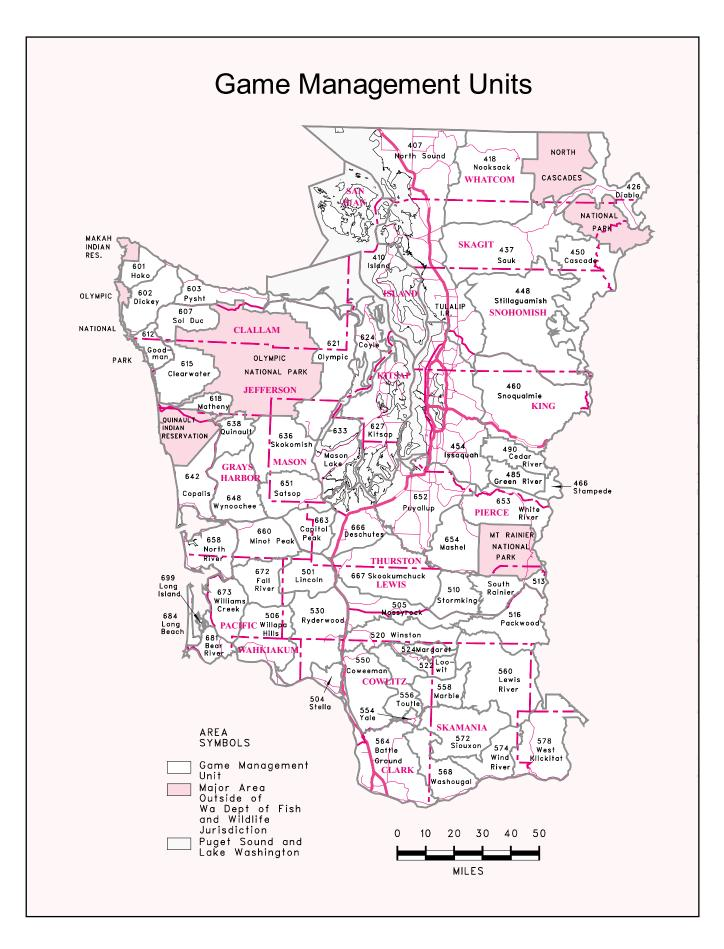
Hunt Name	Permit Quota	Raffle Season	Special Restrictions	Boundary Descriptions
Pysht North A	15	Sept. 1-14	Raffle, Archery, 3 Pt. Min. or Antlerless	PLWMA 600 North
Pysht North B	20	Oct. 1-10	Raffle, Muzzleloader, 3 Pt. Min. or Antlerless	PLWMA 600 North
Pysht North C	25	Nov. 10-24	Raffle, 3 Pt. Min. or Antlerless	PLWMA 600 North
Pysht North D	5	Nov. 10-24	Restricted, 3 Pt. Min. or Antlerless	PLWMA 600 North

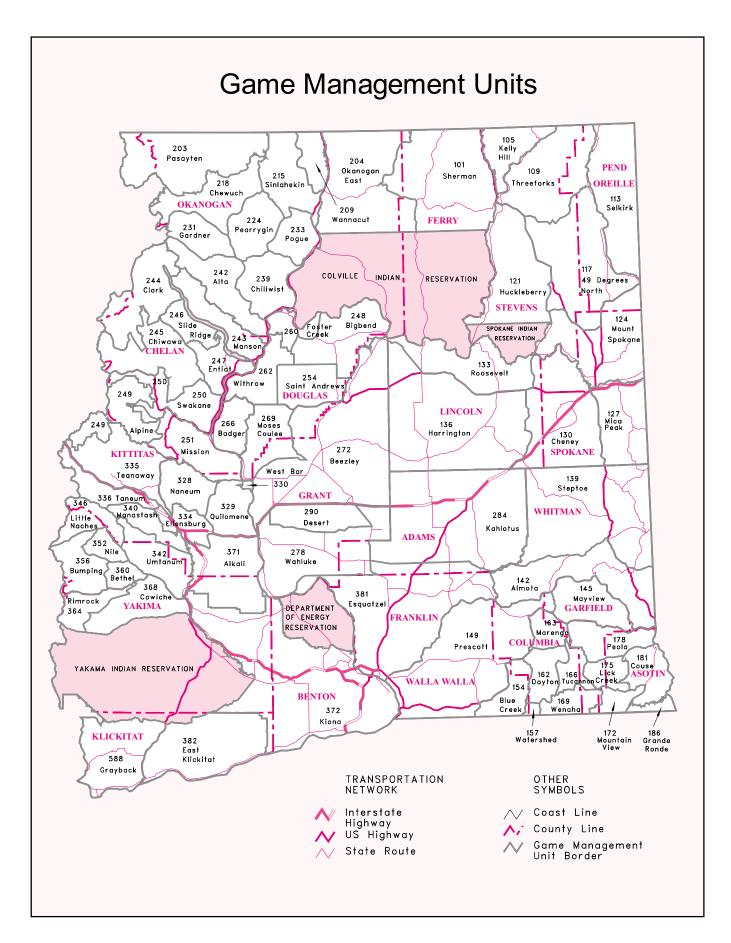
#### Merrill and Ring Elk Raffle Quota and Season

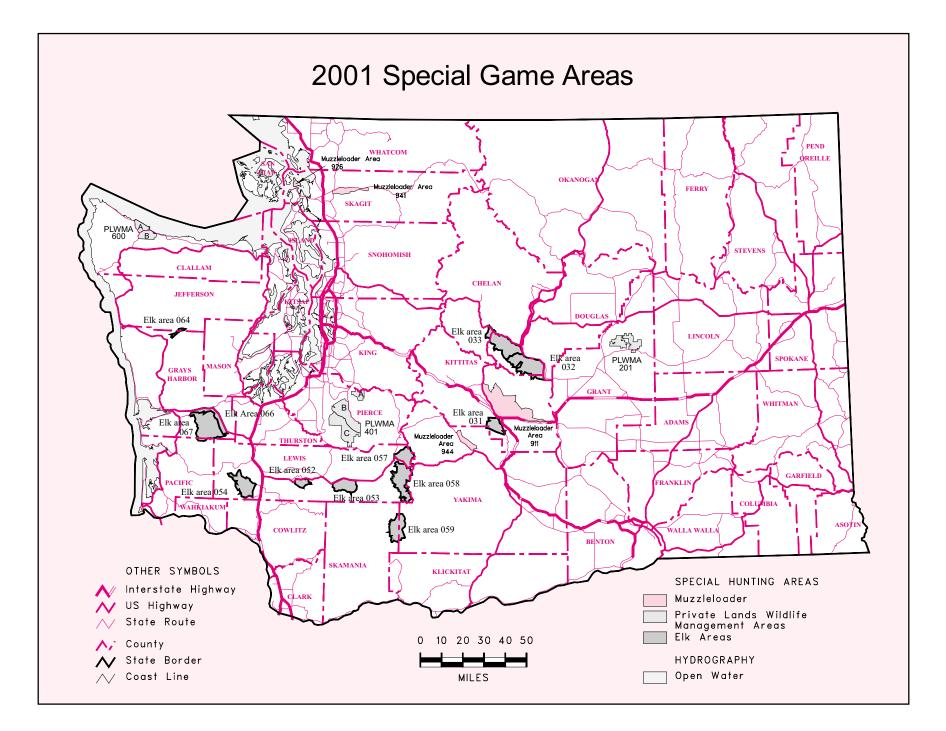
Hunters must contact Merrill and Ring for raffle hunt opportunity. For more information please call Merrill and Ring at 1-800-998-2382 or write to them at Merrill and Ring Tree Farm, 11 Pysht River Rd., Clallam Bay, WA 98326.

Hunt Name	Permit Quota	Raffle Season	Special Restrictions	Boundary Descriptions
Pysht	2	Sept. 15-30	Raffle, Any Bull Elk, Any Weapon	PLWMA 600

PLWMA 600 - Merrill and Ring (Clallam County): Located in GMU 603 in Clallam County east of State Highway 112 and 113; north of T30 and 31 N township line and west of Deep Creek on lands controlled and owned by Merrill and Ring Tree Farm as posted. PLWMA 600 North - Merrill and Ring North: That portion of PLWMA 600 north of Highway 112. PLWMA 600 South - Merrill and Ring South: That portion of PLWMA 600 south of Highway 112.







### Where to get maps.

Maps provided in this pamphlet are for general reference only. For specific boundaries, refer to the legal descriptions. Arnolds Maps, LC Sportmaps, Metsker Maps and Northwest Map and Travel all sell maps with Game Management Unit Boundaries:

#### **Arnolds Map Service**

119 W 24th Street Vancouver, WA 98660 (360) 695-7897 Maps with GMU boundaries on them. USGS Topographic Maps and other maps

#### Champion Timberlands Visitor Recreation Map

31716 Camp One Road Orting, WA 98360 (800) 782-1493

#### Department of Natural Resources D.N.R. Mt. Adams Quadrangle Map

Major Public Lands maps & aerial photos WDNR Photo & Map Sales 1111 Washington Street SE Olympia, WA 98504-7030 (360) 902-1234

#### L C Sportsmaps

20606 SE 240th Street Maple Valley, WA 98038 (425) 432-5508 Maps with GMU boundaries on them and USGS topographic maps.

#### Washington Atlas and Gazetteer Local bookstores

#### U.S. Geological Survey

Box 25046, MS 504 Denver Federal Center Denver, CO 80225

#### Bureau of Land Management Spokane District

1103 North Fancher Spokane, WA 99202 (509) 536-1200

#### Northwest Map and Travel 525 West Sprague Ave. Spokane, WA 99201 (509) 455-6981 nwmaps.com

Many national forest trailheads in Washington now charge an access fee. You may contact the Forest Service for access fees and maps at any of the following forest service offices:

#### Colville NF

765 S Main, Federal Bldg Colville, WA 99114 (509) 684-3711

#### **Gifford Pinchot NF**

100600 NE 51st Circle Vancouver, WA 98682 (360) 891-5000

#### WDFW Road Management Areas

Maps of most road management areas are available at WDFW Olympia office. Each WDFW regional office has maps of road management areas in that region. Idaho Panhandle, Okanogan and Umatilla National Forests each have maps of road closures in those forests.

**WDFW Game Management Unit Map.** Maps are available for a fee of \$3.00 from all WDFW offices. This map shows Game Management Unit boundaries on a Dept. of Transportation base map.

### U. S. Forest Service Maps:

#### Okanogan NF

1240 Second Avenue S Okanogan, WA 98840 (509) 826-3275

#### Olympic NF

1835 Black Lake Blvd SW Olympia, WA 98512 (360) 956-2300

Umatilla NF 2517 SW Hailey Avenue Pendleton, OR 97801 (541) 278-3716

#### Wenatchee NF

215 Melody Lane Wenatchee, WA 98801 (509) 662-4335

### **Area Descriptions**

Maps that provide more detail on roads and rivers of an area are listed after each description.

Bighorn Sheep Units Elk Areas Goat Units Muzzleloader Areas 100 series GMUs 200 series GMUs 300 series GMUs 400 series GMUs 500 series GMUs

### Bighorn Sheep Unit Descriptions

Sheep Unit 4 Selah Butte: Permit Area: That part of Yakima & Kittitas cos. between Ellensburg & Yakima E of the Yakima River & N of Selah Creek, W of I-82 and S of I-90.

**Sheep Unit 5 Umtanum:** Permit Area: Those portions of Yakima and Kittitas cos. W of the Yakima River, N of Wenas Creek, and E of USFS Rd 1701 to Manastash Lake and its drainage; S and E along the South Fork Manastash Creek to Manastash Creek and Yakima River.

Sheep Unit 7 Cleman Mountain: Permit Area: That part of Yakima County S of Wenas Creek and E of USFS Road 1701, N of Hwy 410 and Hwy 12 and W of Yakima River.

Sheep Unit 12 Lincoln Cliffs: Permit Area: That part of Lincoln Co. N of Hwy 2. Sheep Unit 13 Quilomene: Permit Area: GMU 329.

Sheep Unit 14 Swakane: Permit Area: GMU 250.

# Elk Area Descriptions

Elk Area No. 029 Toledo (Lewis & Cowlitz Cos.): Begin at the Cowlitz River & State Hwy 505 junction; E along State Hwy 505 to Eden Rd, E along Eden Rd to Evans Rd; E along the Evans Rd to the Weyerhaeuser 1800 Rd, S along the Weyerhaeuser 1800 Rd to the Weyerhaeuser 1900 Rd, S on the Weyerhaeuser 1900 Rd to the North Fork Toutle River to Alder Creek to the Weyerhaeuser 2400 Rd; W along the Weyerhaeuser 2400 Rd to the Weyerhaeuser 4400 Rd to Johnson Creek and the South Fork Toutle River to State Hwy 504; E on Hwy 504 to Hwy 505; N along Hwy 505 to the Weyerhaeuser 1500 Rd to Salmon Creek; W along Salmon Creek to the Cowlitz River; N along the Cowlitz River to the junction of State Hwy 505 and the point of beginning.

**Elk Area No. 031 Shushuskin (Kittitas Co.):** Beginning at Umtanum Rd and the Yakima River; W along Umtanum Rd to Manastash Rd; W on Manastash Rd to Cove Rd; S and W on Cove Rd to Hanson Rd and Umtanum Creek; E (downstream) along Umtanum Creek to the Yakima River; N (upstream) along the Yakima River to the point of beginning.

#### Elk Area No. 032 Malaga (Kittitas &

**Chelan Cos.):** Beginning at the mouth of Davies Canyon on the Columbia River; W along Davies Canyon to the cliffs above (north of) the North Fork Tarpiscan Creek; W and N along the cliffs to the Bonneville Powerline; SW along the powerline to the North Fork Tarpiscan Rd in Section 9, Township 20N, Range 21E; N and W along North Fork Tarpiscan Rd to Colockum Pass Rd (Section 9, Township 20N, Range 21E); S and W on Colockum Pass Rd to section line between Sections 8 & 9; N along the section line between Sections 8 & 9 as well as Sections 4 & 5 (T20N, R21E) & Sections 32 & 33 (T21N, R21E) to Moses Carr Rd; W and N on Moses Carr Rd to Jump Off Rd; S and W on Jump Off Rd to Shaller Rd; N and W on Shaller Rd to Upper Basin Loop Rd; N and W on Upper Basin Loop Rd to Wheeler Ridge Rd; N on Wheeler Ridge Rd to Basin Loop Rd (pavement) in Section 10 (T21N, R20E); N on Basin Loop Rd to Wenatchee Heights Rd; W on Wenatchee Heights Rd to Squilchuck Rd; S on Squilchuck Rd to Beehive Rd (USFS Rd 9712): NW on Beehive Rd to USFS Rd 7100 near Beehive Reservoir; N and W on USFS Rd 7100 to Peavine Canyon Rd (USFS Rd 7101); N and E on Peavine Canyon Rd to Number Two Canyon Rd; N on Number Two Canyon Rd to Crawford Street in Wenatchee; E on Crawford Street to the Columbia River; S and E along the Columbia River to Davies Canyon and point of beginning.

Elk Area No. 033 Pashastin (Chelan County): Beginning at Crawford Street and the Columbia River in Wenatchee; W on Crawford Street and Number Two Canyon Rd to USFS 7101 Rd (Peavine Canyon); W on USFS 7101 Rd to Mission Creek Rd; N on Mission Creek Rd to USFS 7104 Rd (Sand Creek Road); W on USFS 7104 Rd (Sand Creek Road) to Camas Creek; W up Camas Creek to where Camas Creek crosses USFS 7200 Rd, T22N, R18E, Section 4; N along USFS 7200 Rd to U.S. Hwy 97; N on U.S. Hwy 97 to USFS 7300 Rd (Mountain Home Rd); N on USFS 7300 Rd to Wenatchee River at Leavenworth; down the Wenatchee River and Columbia River to the point of beginning.

Elk Area No. 052 Mossyrock (Lewis Co.): Beginning at the intersection of Winston Creek Rd and State Hwy 12; E on State Hwy 12 to the Cowlitz River; E on Cowlitz River to Riffe Lake: SE along the south shore of Riffe Lake to Swofford Pond outlet creek; S on Swofford Pond outlet creek to Green Mountain Rd; W on Green Mountain Rd to Perkins Rd; W Perkins Rd to Longbell Rd; S on Longbell Rd to Winston Creek Rd; north on Winston Creek Rd to State Hwy 12 and point of beginning. (All lands owned and managed by the Cowlitz Wildlife Area are excluded from this Elk Area.)

Elk Area No. 053 Randle (Lewis Co.): Beginning at the town of Randle and the intersection of U.S. Hwy 12 and State Route 131 (Forest Service 23 and 25 Rds); S on State Route 131 to Forest Service 25 Rd; S on Forest Service 25 Rd to the Cispus River; W along the Cispus River to the Champion 300 line bridge; S and W on the Champion 300 line to the Champion Haul Rd; N along the Champion Haul Rd to Kosmos Rd; N on Kosmos Rd to U.S. Hwy 12; E on U.S. Hwy 12 to Randle and point of beginning. (All lands owned and managed by the Cowlitz Wildlife Area are excluded from this Elk Area.)

Elk Area No. 054 Boistfort (Lewis Co.): Begin at the Town of Vader; W along State Hwy 506 to the Wildwood Rd; N along the Wildwood Rd to the Abernathy 500 line gate (Section 20, T11N, R3W, Willamette Meridian); NW along the 500, 540, & 560 lines to the Weyerhaeuser 813 line; NW along the 813, 812, 5000J, 5000 & 4000 lines to the Pe Ell/McDonald Rd (Section 15, T12N, R4W); W along the Pe Ell/ McDonald Rd to the Lost Valley Rd; NE along the Lost Valley Rd to the Boistfort Rd; N along the Boistfort Rd to the King Rd; E along the King Rd to the town of Winlock & State Hwy 603; S along Hwy 603 to the Winlock/Vader Rd; S along Winlock/Vader Rd. to the Town of Vader & the point of beginning.

**Elk Area No. 057 Carlton (Lewis Co.):** That part of GMU 513 (South Rainier) lying E of Hwy 123 & N of Hwy 12.

**Elk Area No. 058 West Goat Rocks (Lewis Co.):** Goat Rocks Wilderness W of the Pacific Crest Trail.

Elk Area No. 059 Mt. Adams Wilderness (Skamania & Yakima Cos.): The Mt. Adams Wilderness.

Elk Area No. 062 South Bank (Grays Harbor Co.): That portion of GMU 660 (Minot Peak) described as follows: Begin at Hwy 12 & Wakefield Rd Junction (S. Elma); S on Wakefield Rd, across the Chehalis River to the S. Bank Rd; SE on the S. Bank Rd to Delezene Rd; S on the Delezene Rd to a point 1 mi. from the S. Bank Rd; SE along a line 1 mi. SW of the S. Bank Rd to the Oakville-Brooklyn Rd; E on the Oakville-Brooklyn Rd; E on the Oakville-Brooklyn Rd to Oakville & Hwy 12; NW on Hwy 12 to Wakefield Rd to Elma & the point of beginning. (Contact WDFW Region 6 office for map of the area.)

Elk Area No. 064 Quinault Valley (Grays Harbor and Jefferson Cos.): That portion of GMU 638 (Quinault) beginning at the junction of Wright Canyon Rd and South Shore Rd; N to the shoreline of Lake Quinault; N along Lake Quinault to Olympic National Park (ONP) boundary; E along ONP boundary to its intersection with South Shore Rd and U.S.F.S. boundary; W along U.S.F.S. boundary to Wright Canyon Rd Junction with the South Shore Rd & point of beginning.

Elk Area No. 066 Chehalis Valley (Grays Harbor Co.): That portion of GMU 660 (Minot Peak) beginning at Hwy 12 and Hwy 107 junction near Montesano; E and S on Hwy 12 to Oakville; S on Oakville-Brooklyn Rd to a point one mile W of South Bank Rd; NW along a line one mile SW of South Bank Rd to Delezene Rd; N along Delezene Rd to South Bank Rd; NW along south Bank Rd to Wakefield Rd; N on Wakefield Rd to Chehalis River; W on Chehalis River to Hwy 107 bridge; N on Hwy 107 to Hwy 12 and the point of beginning.

Elk Area No. 067 North Minot (Grays Harbor Co.): The portion of GMU 660 (Minot Peak) beginning at the junction of SR107 and the Melbourne A-line, on the Melbourne A-line to the Vesta F-line; S on Vesta F-line to Vesta H-line (Vesta Creek Rd); S on Vesta Creek Rd to the North River Rd; S and E on North River Rd to the Brooklyn Rd; E on Brooklyn Rd to the Garrard Creek Rd; E and N on Garrard Creek Rd to the South Bank Rd; E on South Bank Rd to S State St (Oakville); N on S State St to US 12; NW and W on US 12 to SR107; S and SW on SR107 to the Melbourne A-line and the point of beginning.

## Goat Unit Descriptions

Goat Unit 2-1 Chelan N. (Chelan Co.): Permit Area: Beginning at the mouth of Fish Creek on Lake Chelan (Moore Point): then NE up Fish Creek and USFS trail 1259 to the Sawtooth crest near Deephole Spring; then SE along the Sawtooth crest, which separates Chelan and Okanogan County, to Horsethief Basin and the headwaters of Safty Harbor Creek; S along Safety Harbor Creek to Lake Chelan, NW along the north shore of Lake Chelan to the mouth of Fish Creek at Moore Point and the point of beginning.

**Goat Unit 2-2 Methow Area:** Permit Area: Okanogan Co. within following described bndry: Begin at Twisp, W along Twisp River Rd (County Rd 4440) to Roads End; W up Twisp Pass Trail 432 to Twisp Pass & Okanogan Co. line; N on Okanogan Co. line through Washington Pass to Harts Pass; SE down Harts Pass (Rd 5400) to Lost River; along Lost River-Mazama Rd to Mazama; SW to State Hwy 20; SE on State Hwy 20 to Twisp & point of beginning.

**Goat Unit 3-6 Naches Pass:** Permit Area: Yakima & Kittitas Cos. within following described bndry: Begin at Chinook Pass; N along Pacific Crest Trail to Naches Pass; E to USFS Rd 19 & continuing to State Hwy 410; W along State Hwy 410 to Chinook Pass & point of beginning.

Goat Unit 3-7 Bumping River: Permit Area: Yakima Co. within following described bndry; Begin at White Pass & Pacific Crest Trail; N to Forest Trail 980; N to USFS Rd 18; N to State Hwy 410; E to State Hwy 12; W along State Hwy 12 & back to point of beginning; EXCEPT Timberwolf Mountain, which is closed.

Goat Unit 3-9 Tieton River: Permit Area: Yakima Co. within following described bndry: Begin at White Pass & Pacific Crest Trail; S to Yakama Indian Reservation Bndry; E to USFS Jeep Trail 1137; W to USFS Rd 1070-578 Spur; W to Rd 1000; N to USFS Rd 12; N to State Hwy 12; W on State Hwy 12 to point of beginning. Goat Unit 3-10 Blazed Ridge: Permit Area: Kittitas & Yakima Cos. within the following described bndry: Begin at mouth of Cabin Creek on Yakima River; W along Cabin Creek to headwaters near Snowshoe Butte; S along Cascade Crest separating the Green & Yakima river drainage to Pyramid Peak; SE along the N. Fork; Little Naches, & Naches River to Yakima River; N along Yakima River to mouth of Cabin Creek & point of beginning.

Goat Unit 3-11 Kachess Ridge: Permit Area: Kittitas Co. within following described bndry: Begin at mouth of Kachess River on the Yakima River; N along Kachess River & Kachess Lake to USFS Rd 4600; E on USFS Rd 4600 to Cle Elum River; S along Cle Elum River & Lake Cle Elum to Yakima River; NW along Yakima River to mouth of Kachess River & point of beginning.

**Goat Unit 4-38 Corral Pass:** Permit Area: Pierce Co. within the following described bndry: Beginning where Goat Crk intersects the Corral Pass Rd; SE up Goat Crk to Cascade Crest; N along the Crest to USFS Trail 1188; NW along said trail to USFS Trail 1176; N on said trail to Corral Pass; W on Corral Pass Rd to its intersection with Goat Crk and the point of beginning.

Goat Unit 5-2 Tatoosh: Permit Area: Lewis Co. within following described bndry: Begin at junction of southern Mt. Rainier Nat'l Park Bndry & State Hwy 123; S on State Hwy 123 to US Hwy 12; SW on Hwy 12 to Skate Creek Rd (USFS Rd 52); NW on USFS Rd 52 to the junction of Morse Creek Rd (old road to Longmire Campground); N on Morse Crk Rd to the Mt. Rainier Nat'l Park Boundary; E along the southern park boundary to point of beginning.

Goat Unit 5-3 Smith Creek: Permit Area: Lewis Co. within the following described bndry: Begin at Randle; E along US Hwy12 to USFS Rd 21; SE on USFS Rd 21 to USFS Rd 22; NE & NW on USFS Rd 22 to USFS Rd 23; E & NW on USFS Rd 23 to USFS Rd 25; N on USFS Rd 25 to Randle & point of beginning.

Goat Unit 5-4 Goat Rocks: Permit Area: Lewis Co. S of White Pass Hwy (US Hwy 12) & E of Johnson Creek Rd (USFS Rd 1302).

# Muzzleloader Area Descriptions

Muzzleloader Area No. 911 Fairview (Kittitas Co.): Begin at U.S. Hwy 97 and First Creek Rd; E on First Creek Rd to USFS 3507; S on USFS 3507 to USFS 35 Rd to USFS 3517 Rd; E on USFS 3517 Rd to Lillard Hill Rd and Wilson Creek Rd; S on Wilson Creek Rd to the BPA Powerlines (T19N; R19E; Section 19); E along the BPA powerlines to the Colockum Pass Rd (T19N; R20E; Section 16); S on Colockum Pass Rd to the BPA Powerlines (T18N; R20E; Section 6); E along the BPA Powerlines to the Parke Creek Rd; N on Parke Creek Rd to Whiskey Jim Rd; E on Whiskey Jim Rd to Beacon Ridge Rd; S on Beacon Ridge Rd to Vantage Hwy; E on Vantage Hwy to Interstate 90 (I-90); W on I-90 to Hwy 97 and point of beginning.

Muzzleloader Area No. 926 Guemes (Skagit Co.): That part of GMU 407 (North Sound) on Guemes Island.

Muzzleloader Area No. 941 Skagit River (Skagit Co.): Beginning at the intersection of SR 9 and SR 20, E on SR 20 to Grandy Crk; S down Grandy Crk to the Skagit River; S on a line to S Skagit Hwy; W on S Skagit Hwy to SR 9; N on SR 9 to the point of beginning.

Muzzleloader Area No. 944 Cleman (Yakima Co.): That portion of GMU 342 beginning at the junction of Hwy 410 & USFS Rd 1701 (Big Bald Mtn. Rd); N to USFS Rd 1712; E on USFS Rd 1712 (Cleman Ridge Rd) to the E edge of Meystre Canyon; along the E side of Meystre Canyon to the elk fence; W along the elk fence to Waterworks Canyon & Hwy 410 & to point of beginning.

# 100 Series: GMUs 101- 186

**GMU 101-SHERMAN (Ferry & Okanogan Cos.):** Begin at the Kettle River & the Canadian border near the Ferry Customs Office; E on the border to Kettle River near

Laurier; S along Kettle River & Ferry Co. line to mouth of Kettle River & Lake Roosevelt; S on Ferry Co. line in Lake Roosevelt to northern bndry. of Colville Indian Reservation; W on reservation bndry to State Hwy 21; N on Hwy 21 to Republic & Hwy 20; NW on Hwy 20 to Wauconda & Toroda Creek Rd; NE on Toroda Creek Rd to Toroda & mouth of Toroda Creek on Kettle River; N on Kettle River to Canadian border & point of beginning.

GMU 105-KELLYHILL (Stevens Co.): Begin at Kettle River & Canadian border near Laurier; E on the border to Lake Roosevelt (Columbia River); S along Lake Roosevelt to mouth of Kettle River; N along Kettle River & Ferry Co. line to Canadian border near Laurier & point of beginning.

GMU 109-THREEFORKS (Stevens & Pend Oreille Cos.): Begin at Colville, NW on Hwy 395 and State Hwy 20 to bridge over Lake Roosevelt; N up Lake Roosevelt & Columbia River to Canadian border; E along Canadian border to Pend Oreille River; S along Pend Oreille River near Tiger; W & S on State Hwy 20 to Colville & point of beginning.

**GMU 113-SELKIRK (Pend Oreille Co.):** Begin on Pend Oreille River at Canadian border; E on border to Idaho State line; S on the ID-WA state line to Pend Oreille River near Newport; NW along Pend Oreille River to Canadian border & point of beginning.

GMU 117-49 Degrees North (Stevens & Pend Oreille Cos.): Begin at Colville & State Hwy 20; E on State Hwy 20 to Pend Oreille River near Tiger; S along Pend Oreille River to Idaho State line; S along state line to US Hwy 2 in Newport; SW on US Hwy 2 to Deer Park-Milan Rd; W on Deer Park-Milan Rd to Deer Park & US Hwy 395; NW on US Hwy 395 to Loon Lake & State Hwy 292; W on State Hwy 292 to Springdale & State Hwy 231; N on State Hwy 231 through Valley to US Hwy 395; N on US Hwy 395 to Colville & point of beginning.

**GMU 121-HUCKLEBERRY (Stevens Co.):** Begin at bridge over Lake Roosevelt near Kettle Falls on US Hwy 395; S on US Hwy 395 through Colville & Chewelah to State Hwy 231; S on State Hwy 231 to NE corner of Spokane Indian Reservation; W on N boundary of reservation to Lake Roosevelt & Stevens Co. line; N along Lake Roosevelt (on Stevens Co. line) to bridge over Lake Roosevelt near Kettle Falls & point of beginning.

GMU 124-MOUNT SPOKANE (Spokane, Stevens & Pend Oreille Cos.): Begin at Springdale on State Hwy 292; E on State Hwy 292 to Loon Lake & US Hwy 395; S on US Hwy 395 to Deer Park; E on the Deer Park-Milan Rd to US Hwy 2; N on US Hwy 2 to Newport & the Idaho-Washington State line; S on the state line to the Spokane River; W along the Spokane River to the Spokane Indian Reservation; N on the E boundary of the Indian reservation (Chamokane Creek) to State Hwy 231; N on State Hwy 231 to Springdale & the point of beginning.

**GMU 127-MICA PEAK (Spokane Co.):** Begin at Spokane & following the Spokane River E to the Idaho-Washington border; S on the border to the Spokane-Whitman Co. line (Whitman Rd); W on the county line to US Hwy 195; N on US Hwy 195 to Spokane & the point of beginning.

GMU 130-CHENEY (Spokane & Lincoln Cos.): Begin on the Spokane-Lincoln Co. line at the Spokane River & State Hwy 231; E along the Spokane River to Spokane & US Hwy 195; S on US Hwy 195 to the Spokane-Whitman Co. line; W on the N boundary of Whitman & Adams Cos. to US Hwy 395; NE along US Hwy 395 to Sprague & State Hwy 231; N on State Hwy 231 to US Hwy 2; E on US Hwy 2 to Reardan & State Hwy 231; N along State Hwy 231 to the Spokane River & the point of beginning.

**GMU 133-ROOSEVELT (Lincoln Co.):** Begin at Coulee Dam; E along Lake Roosevelt & the Lincoln Co. line to State Hwy 231; S on State Hwy 231 to Reardan & US Hwy 2; W on US Hwy 2 to Wilbur & State Hwy 174; NW on State Hwy 174 to Coulee Dam & the point of beginning. **GMU 136-HARRINGTON (Lincoln Co.):** Begin at the town of Grand Coulee; SE on State Hwy 174 to US Hwy 2 at Wilbur; E on US Hwy 2 to US Hwy 231; S on Hwy 231 to US Hwy 395 at Sprague; SW on US Hwy 395 to the Adams Co. line at Sprague Lake; W on the Lincoln-Adams Co. line (Davis Rd) to the Grant Co. line; N on Lincoln-Grant Co. line (X NE,W.7 NE Roads) to the town of Grand Coulee & the point of beginning.

**GMU 139-STEPTOE (Whitman Co.):** Begin at NW corner of Whitman Co. near Fourth of July Lake; E on N Whitman Co. line to WA-ID border; S on WA-ID border to State Hwy 270 near Moscow, Idaho; W on State Hwy 270 through Pullman to US Hwy 195; NW on US Hwy 195 to Colfax; SW on State Hwy 26 to the Palouse River & the W Whitman Co. line; N on the Whitman-Adams Co. line to the N Whitman Co. line & the point of beginning.

GMU 142-ALMOTA (Whitman Co.): Begin at Colfax & US Hwy 195; SE on US Hwy 195 to State Hwy 270; E on State Hwy 270 through Pullman to the Washington-Idaho State border near Moscow, Idaho; S along the state line to the Snake River (Whitman Co. line) near Clarkston; W along the Snake River (Whitman Co. line) to the mouth of the Palouse River (Whitman Co. line); N on the Whitman Co. line to State Hwy 26 (Washtucna-LaCrosse Hwy); E on State Hwy 26 to Colfax & the point of beginning.

GMU 145-MAYVIEW (Garfield & Asotin Cos.): Begin at the mouth of Deadman Creek on the Snake River (Garfield Co. line) at Central Ferry; E along the Snake River to the mouth of Alpowa Creek & US Hwy 12; W on US Hwy 12 to State Hwy 127; N on State Hwy 127 (Central Ferry Hwy) to the Snake River & the point of beginning.

GMU 149-Prescott (Walla Walla, Columbia, & Garfield Cos.): Begin on the Columbia River at the mouth of the Snake River (Walla Walla Co. line); NE & E along the Snake River to Central Ferry; S on State Hwy 127 (Central Ferry Hwy) to Dodge Junction; SW on US Hwy 12 through Dayton & Waitsburg; SW on Hwy 12 to Walla Walla & State Hwy 125; S on State Hwy 125 to the Washington-Oregon State line; W on the state line to the Columbia River (Walla Walla Co. line); N along the Columbia River to the mouth of the Snake River & the point of beginning.

**GMU 154-BLUE CREEK (Walla Walla & Columbia Cos.):** Begin at Waitsburg on US Hwy 12; NE on US Hwy 12 to the Payne Hollow Rd at Long Station; S on the Payne Hollow Rd-Jasper Mountain-Mt. Pleasant Rd to the Lewis Peak Rd; S on the Lewis Peak Rd and Trail to the Mill Creek Watershed Intake Trail (3211); SW on the trail to the Washington-Oregon State line; W on the state line to State Hwy 125; N on State Hwy 125 to Hwy 12; NE on Hwy 12 to Waitsburg & the point of beginning.

GMU 157-MILL CREEK WATERSHED (Walla Walla & Columbia Cos.): Begin at the Mill Creek Watershed Intake Trail (3211) on the Washington-Oregon State line; NE on the Intake Trail (3211) to the Skyline Dr Rd (USFS Rd 64); S on the Skyline Dr Rd to the Washington-Oregon State line; W on the state line to the Mill Creek Watershed Intake Trail (3211) & the point of beginning.

GMU 162-DAYTON (Walla Walla &

**Columbia Cos.):** Begin at Dayton & the Patit Creek Rd; E on the Patit Creek Rd to the Hartsock-Maloney Mtn Rd; S & W on the Maloney Mtn Rd (USFS Rd 4625) to the Skyline Dr Rd (USFS Rd 46); S on the Skyline Dr Rd to the Mill Creek Watershed Intake Trail (3211); W on the Intake Trail to the Lewis Peak Trail and Rd; N on the Lewis Peak Road to the Mt. Pleasant Rd; N on the Mt. Pleasant Rd to the Jasper Mtn Rd; N on the Jasper Mtn-Payne Hollow Rd to US Hwy 12 at Long Station; NE on US Hwy 12 to Dayton & the point of beginning.

GMU 163-MARENGO (Columbia & Garfield Cos.): Begin at Dayton & US Hwy 12; N on US Hwy 12 to Linville Gulch Rd at Zumwalt; S on Linville Gulch Rd to Blind Grade Rd; SW on Blind Grade Rd to Tucannon Rd; N on Tucannon Rd to Hartsock Grade Rd; S on Hartsock Grade Rd to Patit Rd; W on main Patit Rd to Dayton & point of beginning.

GMU 166-TUCANNON (Columbia & Garfield Cos.): Begin at intersection of Hartsock Grade Rd & Tucannon River Rd; SE on Tucannon River Rd to elk drift fence; SE along elk drift fence & U.S. Forest Boundary to Mountain Rd (USFS Rd 40); S on Mountain Rd to Diamond Peak Rd (USFS Rd 4030); W on Diamond Peak Rd past Diamond Peak to Diamond Peak-Oregon Butte-Bullfrog Springs-Teepee Trail; W along trail to Teepee Camp & Teepee Rd (USFS Rd 4608); W on Teepee Rd to Skyline Dr Rd (USFS Rd 46); N on the Skyline Dr Rd to the Maloney Mtn Rd (USFS Rd 4625); N on Maloney Mtn Rd to Hartsock Grade Rd: N on Hartsock Grade Rd to point of beginning at Tucannon River Rd.

GMU 169-WENAHA (Columbia, Garfield & Asotin Cos.): Begin on WA-OR State line at Skyline Dr Rd; N on Skyline Dr Rd to Godman Springs & Teepee Rd (USFS Rd 4608); E on Teepee Rd to Teepee Camp; E on Teepee-Oregon Butte-Bullfrog Springs-Diamond Peak Trail to Diamond Peak; E on Diamond Peak Rd (USFS Rd 4030) to Mountain Rd (USFS Rd 40); S along Mountain Rd to S. Boundary Road (USFS Rd 4039); W along S. Boundary Road to Three Forks Trail (USFS Rd 3133); NW on trail to Crooked Creek; S along Crooked Creek to WA-OR State line; due W on state line to Skyline Rd & point of beginning. **GMU 172-MOUNTAIN VIEW (Garfield &** Asotin Cos.): Begin on WA-OR State line

at Crooked Creek; N along Crooked Creek to Three Forks Trail (3133); SE on the trail to S. Boundary Rd (USFS Rd 4039) NE on S. Boundary Rd to Mountain Rd (USFS Rd 40); N on Mountain Rd to Misery Springs & Mt. Misery-Big Butte Rd (USFS Rds 44, 43, 4304); E on Mt. Misery-Big Butte Rd to W. Mountain Rd (1290); NE on West Mountain Rd to Bennett Ridge Road-Mill Rd; N & E on Bennett Ridge Road-Mill Rd to Anatone & State Hwy 129; SW on State Hwy 129 to the Washington-Oregon State line; due W on the state line to Crooked Creek & the point of beginning.

#### GMU 175-LICK CREEK (Garfield &

Asotin Cos.): Begin at the intersection of the Mountain Rd (USFS 40) & the elk drift fence; E along the elk drift fence to its end at the E section line of Section 2, T9N, R43E; due S along said section line to Charley Creek, & E along Charley Creek to Asotin Creek; S along Asotin Creek to the S. Fork Asotin Creek Rd; S along S. Fork of Asotin Creek Rd to Campbell Grade Rd; E on the Campbell Grade Rd to the Cloverland Rd; S on Cloverland Rd to its junction with the U.S. Forest Boundary fence; E & S on the U.S. Forest Boundary fence past Big Butte to the Big Butte-Mt. Misery Rd (USFS 4304, 43, 44); W on the Big Butte-Mt. Misery Rd to the Mountain Rd (USFS 40); NW on the Mountain Rd to the Nat'l Forest Boundary, & the point of beginning.

GMU 178-PEOLA (Garfield & Asotin Cos.): Begin at Zumwalt on US Hwy 12; E on US Hwy 12 to the mouth of Alpowa Creek on the Snake River; E & S along the Snake River to the mouth of Asotin Creek; W along Asotin Creek to Charley Creek; W along Charley Creek to the unit boundary marker at the E section line of Section 2, T9N, R43E; N on said section line to the end of the elk drift fence; W along the elk drift fence to the Tucannon River Rd; N on the Tucannon River Rd to Blind Grade; up Blind Grade to the Linville Gulch Rd; N on the Linville Gulch Road to Hwy 12 at Zumwalt & the point of beginning.

GMU 181-COUSE (Asotin Co.): Begin at Asotin & the mouth of Asotin Creek on the Snake River; S along the Snake River (Washington-Idaho State line) to the Grande Ronde River; W along the Grande Ronde River to State Hwy 129; NW on State Hwy 129 to Anatone; W & S on the Mill Rd-Bennett Ridge Rd-West Mountain Rd (1290) to the Nat'l Forest Boundary at Big Butte; N along the U.S. Forest Boundary fence to the Cloverland Rd; NE on the Cloverland Rd to the Campbell Grade Rd; W on the Campbell Grade Rd to the S Fork Asotin Creek Rd; NE on the S Fork Asotin Creek Rd to Asotin Creek; NE along Asotin Creek to the Snake River at Asotin & the point of beginning.

**GMU 186-GRANDE RONDE (Asotin Co.):** Begin on the Washington-Oregon State line & State Hwy 129; N on State Hwy 129 to the Grande Ronde River; E along the Grande Ronde River to the Snake River (Washington-Idaho State line); S along the Snake River to the Washington-Oregon State line; W on the state line to Hwy 129 & the point of beginning.

## 200 Series: GMUs 203-290

GMU 203-PASAYTEN (Okanogan & Whatcom Cos.): The Pasayten Wilderness Area.

GMU 204-OKANOGAN EAST (Okanogan & Ferry Cos.): Begin on the eastern shore of Osoyoos Lake & the Washington-Canadian border; E on the border to the Kettle River near Ferry customs office; S along the Kettle River to the mouth of Toroda Creek at Toroda; W along Toroda Creek to the Toroda Creek Rd (County Rds 502 & 9495); W & S on the Toroda Creek Rd to State Hwy 20 at Wauconda; E on State Hwy 20 to Republic; S on State Route 21 to the N boundary of the Colville Indian Reservation; W on the reservation boundary to the Okanogan River; N along the Okanogan River & the eastern shore of

Osoyoos Lake to the point of beginning. GMU 209-WANNACUT (Okanogan Co.): Begin at the Canadian border station near Nighthawk on the Washington-Canadian border; E on the border to the west shore of Lake Osoyoos; S along the west shore of Lake Osoyoos & the Okanogan River to the bridge at Tonasket & County Rd 7 (9400); S on County Road 7 to the N. Pine Creek-Aeneas Lake Rd (9437); SW on the Pine Creek-Aeneas Lake Rd to the Horse Springs Coulee Rd (4371); N on the Horse Springs Coulee Rd to the Loomis-Oroville Hwy (9425) near Spectacle Lake; W on the Loomis-Oroville Hwy to Loomis; N on the Loomis-Oroville Hwy past Palmer Lake to Nighthawk & the Allemandi Rd; N on the Allemandi Rd to the Similkameen Rd; N on the Similkameen Rd to the border station on the Washington-Canadian border & the point of beginning.

GMU 215-SINLAHEKIN (Okanogan Co.): Begin at the eastern boundary of the Pasayten Wilderness & the Washington-Canadian border; E on the border to the border station near Nighthawk & the Similkameen Rd; SE on the Similkameen Rd to the Allemandi Rd; S on the Allemandi Rd to Nighthawk & the Loomis-Oroville Rd (USFS Rd 9425); S on the Loomis-Oroville Rd through Loomis to the Horse Springs Coulee Rd (USFS Rd 4371) near Spectacle Lake; S on the Horse Springs Coulee Rd to the Aeneas Lake-Pine Creek Rd (USFS Rd 9400); NE on the Aeneas Lake-Pine Creek Rd to the Okanogan River; S along the Okanogan River to the town of Riverside & US Hwy 97; N on US Hwy 97 to the S Pine Creek-Fish Lake Rd (USFS) Rd 9410); W on the S. Pine Creek-Fish Lake Rd along the south shore of Fish

Lake to the Conconully-Sinlahekin Rd (USFS Rd 4015); SW on the Conconully-Sinlahekin Rd along the N shore of Conconully Lake to Conconully & the Salmon Creek N. Fork Rd (USFS Rds 2361, 38, & 2820); N on the Salmon Creek N. Fork Rd over Lone Frank Pass to USFS Rd 39; N on USFS Rd 39 to Long Swamp & the Middle Fork Toats Coulee Rd; E on the Middle Fork Toats Coulee Rd (USFS Rd 39) to Iron Gate Rd (USFS Rd 500); NW on Iron Gate Rd to its end; N & E on Trails 533 & 341 to the eastern boundary of the Pasayten Wilderness; N on the wilderness boundary to the Washington-Canadian border & the point of beginning.

GMU 218-CHEWUCH (Okanogan Co.): Begin at Harts Pass on the Pacific Crest Trail; N on the Pacific Crest Trail approximately 1 mile to the boundary of the Pasayten Wilderness; E on Pasayten Wilderness Boundary to the Iron Gate Rd (USFS Rd 500); S on the Iron Gate Rd to the Middle Fork Toats Coulee Creek (USFS Rd 39); W & S on the Middle Fork Toats Coulee Creek Rd past Long Swamp to the Boulder Creek Rd (USFS Rd 37); SW on Boulder Creek Rd to the East Chewuch River Rd (USFS Rd 9137); S on the E. Chewuch River Rd to Winthrop & State Hwy 20; NW on State Hwy 20 to the Pacific Crest Trail crossing on Hwy 20; N on the Pacific Crest Trail to Harts Pass & the point of beginning.

GMU 224-PEARRYGIN (Okanogan Co.): Begin at the N. Fork Boulder Creek Rd (USFS Rd 39) & USFS Rd 3820; S on Rd 3820 through Lone Frank Pass to the N. Fork Salmon Creek Rd (USFS Rd 38); SE on the N. Fork Salmon Creek Rd to the County Rd 2361; SE on County Rd 2361 to County Rd 2017 at Conconully; SW on County Rd 2017 to the N. Summit Rd (USFS Rd 42); SW on the N. Summit Rd to State Hwy 20 at Loup Loup Summit; W on State Hwy 20 through Twisp to the E. Chewuch River Rd at Winthrop; N on the E. Chewuch River Rd to the Boulder Creek Rd (USFS Rd 37); NE on the Boulder Creek Rd to the Middle Fork Boulder Creek Rd (USFS Rd 39); NE on the Middle Fork Boulder Creek Rd to USFS Rd 3820 & the point of beginning.

**GMU 231-GARDNER (Okanogan Co.):** Begin where the Pacific Crest Trail crosses State Hwy 20; S & E on State Hwy 20; S through the Methow Valley, S through Winthrop to the Twisp River Rd at Twisp; W on the Twisp River Rd to N. Fork Twisp River Trail 432; N on Trail 432 to Trail 426; N & W on Trail 426 to the Pacific Crest Trail; N on the Pacific Crest Trail to State Hwy 20 & the point of beginning.

**GMU 233-POGUE (Okanogan Co.):** Begin at the town of Conconully; N on the Sinlahekin Rd (USFS Rd 4015) to the Fish Lake Rd; E on the Fish Lake Rd along the S end of Fish Lake to S. Pine Creek Rd (USFS Rd 9410); E on the S. Pine Creek Rd to US Hwy 97; S on US Hwy 97 to the town of Riverside & the Okanogan River; S along the Okanogan River through Omak to the town of Okanogan & State Hwy 20; W on State Hwy 20 near Loup Loup Summit & the N. Summit Rd (USFS Rd 42); N on the N. Summit Rd to County Rd 2017; N on County Rd 2017 to Conconully & the point of beginning.

GMU 239-CHILIWIST (Okanogan Co.): Begin at the intersection of State Hwy 153 & State Hwy 20 S of the town of Twisp; E on State Hwy 20 past Loup Loup Summit to the town of Okanogan & the Okanogan River; S along the Okanogan River to the Columbia River & the Okanogan Co. S boundary; W along the Columbia River to Pateros & State Hwy 153; N on State Hwy 153 to State Highway 20 & the point of beginning.

GMU 242-ALTA (Okanogan Co.): Begin at the junction of Twisp Pass & Trail 432; E on Trail 432 to Roads End Campground & the Twisp River Rd (Co. Rd 9114 & USFS Rd 4440); E on the Twisp River Rd to Twisp & State Hwy 153; S on State Hwy 153 to Pateros & the Columbia River; S along Lake Pateros to Wells Dam & US Hwy 97; S on US Hwy 97 to Apple Acres Rd (USFS Rd 8140); W on Apple Acres Rd to Antoine Creek Rd (USFS Rd 8140); NW on the Antoine Creek Rd to USFS Rd 8020; N on the USFS Rd 8020 to its junction with the S. Navarre Rd & the S. Fork Gold Creek Rd (USFS Rd 8200 & 4330); N on the S. Fork Gold Creek Rd to the Okanogan-Chelan Co. line; NW on the Okanogan-Chelan Co. line to the intersection of Trail 432 & the point of beginning.

GMU 243-MANSON (Chelan Co.): Begin at the town of Chelan to Lake Chelan; NW along the N shore of Lake Chelan to the Lake Chelan National Recreation Area boundary near Flick Creek campground; NE along the National Recreation Area boundary to Sawtooth Ridge; SE along the Sawtooth Ridge separating the Chelan & Methow-Twisp River drainages to Fox Peak & USFS Rd 8020; SE on USFS Rd 8020 to the Anatoine Creek Rd (USFS Rd 8140); SE on the Anatoine Creek Rd to Apple Acres Rd; NE on Apple Acres Rd to US Hwy 97; NE on US Hwy 97 to Wells Dam & the Columbia River; SE along the Columbia River (Chelan-Douglas Co. line) to the Chelan River; NW along the Chelan River to the town of Chelan & the point of beginning.

**GMU 244-CLARK (Chelan Co.):** Begin where the Stehekin River flows into Lake Chelan; SE along the S shore of Lake Chelan to the Glacier Peak Wilderness boundary at Bearcat Ridge; then S, W, & N on the wilderness boundary to the Pacific Crest Trail at Kodak Peak; N on the Pacific Crest Trail to North Cascades Nat'l Park; N & E on the N. Cascades Nat'l Park boundary to Hock Mtn.; S along the Lake Chelan National Recreation Area Boundary to Lake Chelan; NW along the N shore of Lake Chelan to the Stehekin River & the point of beginning.

GMU 245-CHIWAWA (Chelan Co.): Begin on the Pacific Crest Trail & the Glacier Peak Wilderness Boundary at Kodak Peak; SE & N on the wilderness boundary to the Entiat River; SE along the Entiat River to Ardenvoir & the Mad River Rd (USFS Rd 5700); NW on the Mad River Rd to the USFS Rd 5800; SW on USFS Rd 5800 at French Corral & Eagle Creek Rd (USFS Rd 7520); SW on the Eagle Creek Rd to State Hwy 209 N of Leavenworth; N on State Hwy 209 to State Hwy 207 near Lake Wenatchee; S on State Hwy 207 to US Hwy 2 at Coles Corner; W on US Hwy 2 to the Pacific Crest Trail at Stevens Pass; N on the Pacific Crest Trail to Kodak Peak & the point of beginning.

GMU 246-SLIDE RIDGE (Chelan Co.): Begin at the S shore of Lake Chelan at Bearcat Ridge; SE along the S shore of Lake Chelan to Twenty-five Mile Creek; SW along Twenty-five Mile Creek to the Slide Ridge Rd (USFS Rd 8410); S on Slide Ridge Rd to Stormy Mtn. & Trail 1448; then NW on Trail 1448 to Fourmile Ridge Trail 1445; W on the Fourmile Ridge Trail to Fox Creek; SW along Fox Creek to the Entiat River; NW along the Entiat River to the Glacier Peak Wilderness Boundary; N on the wilderness boundary to the point of beginning.

**GMU 247-ENTIAT (Chelan Co.):** Begin at Twenty-five Mile Creek on the S shore of Lake Chelan; SE along Lake Chelan & the Chelan River to the Columbia River; SW along the Columbia River to the mouth of the Entiat River; NW along the Entiat River to Fox Creek; NE along Fox Creek to the Fourmile Ridge Trail 1445; E on the Fourmile Ridge Trail 1445; SE on Trail 1448 to Stormy Mtn. & the Slide Ridge Rd (USFS Rd 8410); N on the Slide Ridge Rd to Twenty-five Mile Creek; N along Twenty-five Mile Creek to Lake Chelan & the point of beginning.

GMU 248-BIG BEND (Douglas & Grant **Co.):** Begin on State Hwy 17 at the Chalk Hills Rd (Rd K N.E.); N on the Chalk Hills Rd (K & L N.E.) for 4 mi. to the E line of Range 26 E; N on the E line of Range 26 to the Columbia River; E along the Columbia River to Grand Coulee Dam & the Feeder Canal; SW along the Feeder Canal to Banks Lake; S along the W shore of Banks Lake to a point due E from Mold Rd (Rd 9 N.E.); W from that point on Mold Rd through Mold to State Hwy 17; N along State Hwy 17 to Sim's Corner & State Hwy 172; W on State Hwy 172 through Mansfield to Mathieson Rd (Road B N.E.); N on the Mathieson Rd & the W. Foster Creek Rd (Bridgeport Hill Rd) to State Hwy 17; E on State Hwy 17 to the Chalk Hills Rd (Road K N.E.) & the point of beginning. GMU 249-ALPINE (Kittitas & Chelan

Cos.): Begin on the Pacific Crest Trail and

the Alpine Lakes Wilderness Boundary near Josephine Lake (S of Stevens Pass); E, S & W on the wilderness boundary to the Pacific Crest Trail near Kendall Peak; N on the Pacific Crest Trail to Josephine Lake & the point of beginning.

GMU 250-SWAKANE (Chelan Co.): Begin at Stevens Pass on US Hwy 2; E on US Hwy 2 to Coles Corner & State Hwy 207; N on State Hwy 207 to State Hwy 209 near Lake Wenatchee; SE on State Hwy 209 to the Eagle Creek Rd (USFS Rd 7520); NE on Eagle Creek Rd to French Corral & USFS Rd 5800; NE on USFS Rd 5800 to the Mad River Rd (USFS Rd 5700); SE on the Mad River Rd to Ardenvoir & the Entiat River; SE along the Entiat River to the Columbia River; S along the Columbia River to the Wenatchee River; NW along the Wenatchee River to Leavenworth & Icicle Creek; S & NW along Icicle Creek to the Alpine Lakes Wilderness Boundary; N on the Alpine Lakes Wilderness Boundary to the Pacific Crest Trail near Josephine Lake; N on the Pacific Crest Trail to Stevens Pass & the point of beginning.

GMU 251-MISSION (Kittitas & Chelan Cos.): Begin at the Black Pine Creek Horse Camp near the Alpine Lakes Wilderness Boundary & Icicle Creek; E along Icicle Creek to the Wenatchee River; S & E along the Wenatchee & Columbia Rivers to the mouth of Tarpiscan Creek; W along Tarpiscan Creek & North Fork Tarpiscan Creek and North Fork Rd (WDFW Rd 10.10) to the Colockum Pass Rd (WDFW Rd 10) to the Naneum Ridge Rd (WDFW Rd 9); NW on the Naneum Ridge Rd to Wenatchee Mtn; then NW along the ridge past Mission Peak to the Liberty-Beehive Rd (USFS Rd 9712); NW on the Liberty-Beehive Rd to USFS Rd 9716; N on USFS Rd 9716 to US Hwy 97 at Swauk Pass; NW on the Kittitas-Chelan Co. line & Trail 1226 to the Alpine Lakes Wilderness Boundary at Navaho Peak; N on the Alpine Lakes Wilderness Boundary to Icicle Creek & the point of beginning.

GMU 254-SAINT ANDREWS (Douglas & Grant Co.): Begin at Mansfield on State Hwy 172; E on State Hwy 172 to Sim's Corner & State Hwy 17; S on State Hwy 17 to Buckeye Rd (Road 9 N.E.); E on the Buckeye Rd to Mold & the Mold Rd; E on the Mold Rd & continuing due E to the W shore of Banks Lake; S along the W shore of Banks Lake to US Hwy 2; W on US Hwy 2 to Farmer & State Hwy 172; N & E on State Hwy 172 to Mansfield & the point of beginning.

**GMU 260-FOSTER CREEK (Douglas Co.):** Begin at Brewster & the Douglas-Okanogan Co. line; E on the co. line (Columbia River) past Bridgeport to the E line of Range 26 E; S on the E line of Range 26 E to Road L N.E.; S on Road L N.E. to the Chalk Hills Rd (K & L N.E.); SW on the Chalk Hills Rd to State Hwy 17; W on State Hwy 17 to the Bridgeport Hill Rd; S on the Bridgeport Hill Rd to Dyer Hill Rd; N on Dyer Hill Rd to Dyer & the Bonita Flat Rd; W on Bonita Flat Rd to the Columbia River (opposite the Okanogan-Chelan Co. line); N along the river to Brewster & the point of beginning.

GMU 262-WITHROW (Douglas Co.): Begin at Dyer & the Dyer Hill Rd; S on Dyer Hill Rd to Bridgeport Hill Rd; S 3/4 mi. on Bridgeport Hill Rd to Rd 18 N.E.; E on Road 18 N.E. to the Mathieson Rd (B N.E.); S on the Mathieson Rd to State Hwy 172; W & S on State Hwy 172 to Farmer & US Hwy 2; W on US Hwy 2 through Waterville to Orondo & the Douglas-Chelan Co. line; N on the co. line (Columbia River) past Wells Dam to Bonita Flat Rd (opposite the Okanogan-Chelan Co. line); E on Bonita Flat Rd to Dyer & the point of beginning.

**GMU 266-BADGER (Douglas Co.):** Begin at Orondo & US Hwy 2; E on US Hwy 2 through Waterville & Douglas to the Westerman Rd (K S.W.); S on the Westerman Rd to Alston & the Alston Rd; W on Alston Rd to Titchenal Canyon Rd; SW on the Titchenal Canyon Rd to the Sheehan Rd; S on the Sheehan Rd to Rock Island Grade Rd; SW on Rock Island Grade Rd to the Rock Island Dam & the Douglas-Chelan Co. line (Columbia River); N on the co. line through Wenatchee to Orondo & the point of beginning, (includes Turtle Rock Island).

GMU 269-MOSES COULEE (Douglas & Grant Cos.): Begin on US Hwy 2 & the Westerman Rd (K S.W.); E on US Hwy 2 to Moses Coulee Rd; S on Moses Coulee Rd to the Grant-Douglas Co. line & Sagebrush Flat Rd; S on the Sagebrush Flat Rd to J N.W. Rd; S on J N.W. to 20 N.W. Rd; W on 20 N.W. Rd to the Overen Rd; SW on Overen Rd to Baird Springs Rd; SW on Baird Springs Road across State Hwy 28 to Crescent Bar Rd; S along Crescent Bar Rd to the Douglas-Kittitas Co. line (Columbia River); N on the co. line to the Rock Island Dam & Rock Island Grade Rd; N on Rock Island Grade Rd to Sheehan Rd; N on Sheehan Rd to Titchenal Canyon Rd; N on Titchenal Canyon Rd to Alston Rd; E on Alston Rd through Alston to Westerman Rd (K S.W.); N on Westerman Rd to US Hwy 2 & the point of beginning.

GMU 272-BEEZLEY (Grant & Douglas Cos.): Begin at the junction of Grant, Lincoln & Okanogan Co. lines near the town of Grand Coulee; S on the Grant Co. line to Interstate 90; W on Interstate 90 to the Grant-Kittitas Co. line (Columbia River); N on the co. line to Crescent Bar Rd; NE on Crescent Bar Rd to Baird Springs Rd near Trinidad; NE on Baird Springs Rd across State Hwy 28 to the Overen Rd; NE on the Overen Rd to the 20 N.W. Rd; E on the 20 N.W. Road to Sagebrush Flats Rd; N on Sagebrush Flats Rd to the Grant-Douglas Co. line & Moses Coulee Rd; N on the Moses Coulee Rd to US Hwy 2; E on US Hwy 2 to the W shore of Banks Lake; N along the W shore of Banks Lake to the feeder canal & to Grand Coulee Dam; then up river to the Grant-Lincoln Co. line & the point of beginning, except Private Lands Wildlife Management Area 201 (Buckrun Limited).

#### GMU 278-WAHLUKE (Grant & Adams

Cos.): Begin at the Vantage Bridge on I-90 & the Grant-Kittitas Co. line (Columbia River); NE & E on Interstate 90 to Road R SW (Beverly-Burke Rd); S along Road R SW to Road 7 SW (Frenchman Hills Rd); E along Road 7 SW to State Hwy 262 (O'Sullivan Dam Rd); E along State Hwy 262 to State Hwy 17; N on State Hwy 17 to I-90; E on I-90 to Grant-Adams Co line; S on Rd X SE to Rd 12 SE; W on Rd 12 SE and W on Grant -Adams Co line to State Hwy 17; S on State Hwy 17 to Muse Rd; W on Muse Rd to State Hwy 24; W on State Hwy 24 to the Vernita Bridge & the Columbia River (Grant Co. line); W & N along the Columbia River to Vantage Bridge on I-90 & point of beginning.

GMU 284-KAHLOTUS (Adams Co.): Begin on State Hwy 17 & the Adams-Grant Co. line (12 S.E. Rd); E on the Adams-Grant co. line (12 S.E. Road) to Rd X.S.E; N on Rd X.S.E to the Adams Lincoln Co. line (Davis Rd); E on the Adams-Lincoln Co. line (Davis Rd) to the Whitman Co. line; S on the Adams-Whitman Co. line to the Palouse River; S & W n the Palouse River to State Hwy 26; W on State Hwy 26 to State Hwy 17; N on State Hwy 17 to the Adams-Grant Co. line (12 S.E. Road) & the point of beginning.

**GMU 290-Desert (Grant Co.):** Begin at the town of George on Interstate 90; E along Interstate 90 to State Hwy 17; S along State Hwy 17 to State Hwy 262 (O'Sullivan Dam Rd); W along State Hwy 262 to Road 7 SW (Frenchman Hills Rd); W along Road 7 SW to Road R SW (Beverly-Burke Rd); N along Road R SW to Interstate 90; E along Interstate 90 to the point of beginning.

### 300 Series: GMUs 328-382

GMU 328-NANEUM (Kittitas & Chelan Cos.): Begin at Swauk Pass on US Hwy 97 & USFS Rd 9716; E on USFS Rd 9716 to the Liberty-Beehive Rd (USFS 9712); E on the Liberty-Beehive Rd to the W boundary of Section 22 (T21N, R19E); SE along the ridge past Mission Peak to Wenatchee Mtn. and Naneum Ridge Rd (WDFW Road 9); SE on the Naneum Ridge Rd to the Colockum Pass Rd (WDFW Rd 10); S on the Colockum Pass Rd to the E. Highline Canal; NW along the E. Highline Canal to the Lower Green Canyon Rd; S on the Lower Green Canyon Rd to US Hwy 97; N on US Hwy 97 to Swauk Pass & the point of beginning.

GMU 329-QUILOMENE (Kittitas and

Chelan Cos.): Beginning on the Columbia River at the mouth of Tarpiscan Creek; S along the Columbia River to Cape Horn; S along the top of Cape Horn and West Bar Cliffs (cliffs overlooking West Bar) to WDFW Rd 14.14; E along WDFW Rd 14.14 to WDFW Rd 14.17; S along WDFW Rd 14.17 to WDFW Rd 14 rear gate; S on WDFW Rd 14 to Tekison Creek; SE along Tekison Creek to the Columbia River; S along Columbia River to Vantage and Interstate 90 (I-90); W along I-90 to East Highline Canal; N on East Highline Canal to the Colockum Pass Rd (Road 10); N on the Colockum Pass Rd to North Fork Tarpiscan Rd (Rd 10.10); E on North Fork Tarpiscan Rd to Tarpiscan Rd 14; S on Tarpiscan Rd approximately 100 feet to Tarpiscan Creek; E on Tarpiscan Creek to the Columbia River and the point of beginning.

**GMU 330-WEST BAR (Kittitas Co.):** Beginning on the Columbia River at Cape Horn; S along the top of Cape Horn and West Bar Cliffs (cliffs overlooking West Bar) to WDFW Rd 14.14; E along WDFW Rd 14.14 to WDFW Rd 14.17; S along WDFW Rd 14.17 to WDFW Rd 14 near the gate; S on WDFW Rd 14 to Tekison Creek; SE along Tekison Creek to the Columbia River; N and W along the Columbia River to Cape Horn and the point of beginning.

GMU 334-ELLENSBURG (Kittitas Co.): Begin on US Hwy 97 & the Lower Green Canyon Rd; N on the Lower Green Canyon Rd to the E. Highline Canal; E & S along the canal past Interstate 90 to the pump station; S & W along the N branch of the canal to State Hwy 821 & the Yakima River; N along the Yakima River to the Damon Rd; S on Damon Rd & Shushuskin Canyon to the S. Branch Extension Canal; W along the canal to the Bradshaw Rd; W along Bradshaw Rd to the elk fence; W & N along the elk fence to Taneum Creek; E along Taneum Creek to the Yakima River; SE along the Yakima River to the Thorp Highway; E on the Thorp Hwy & State Hwy 10 to US Hwy 97; N along US Hwy 97 to the Lower Green Canyon Rd & the point of beginning. (This is a firearm restriction area for highpower rifle hunting of both deer & elk. Contact Kittitas Co. for more details.)

**GMU 335-TEANAWAY (Kittitas Co.):** Begin at Snoqualmie Pass on the Pacific Crest Trail; N on the Pacific Crest Trail to the Alpine Lakes Wilderness Boundary; E on the Alpine Wilderness Boundary to the Chelan-Kittitas Co. line; SE on the county line & Trail 1226 to Swauk Pass & US Hwy 97; S on US Hwy 97 to State Hwy 10; NW on State Hwys 10, 970, 903 to Cle Elum & Interstate 90; W on Interstate 90 to Snoqualmie Pass & the Pacific Crest Trail & the point of beginning.

GMU 336-TANEUM (Kittitas Co.): Begin at the Pacific Crest Trail & Interstate 90 at Snoqualmie Pass; E on Interstate 90 to Cle Elum & State Hwy 903; E on State Hwys 903, 970 & 10 to the Thorp Hwy; SE on the Thorp Hwy to the Thorp Hwy Bridge & the Yakima River; SW along the Yakima River (upstream) to Taneum Creek; W along Taneum Creek to the S. Fork Taneum Creek; W along the S. Fork Taneum Creek to Trail 1367; W on Trail 1367 to Trail 1363; S on Trail 1363 & S along Peaches Ridge to Trail 1388; W on Trail 1388 to Blowout Mtn. on the Pacific Crest Trail; N on the Pacific Crest Trail to Snoqualmie Pass & the point of beginning.

#### GMU 340-MANASTASH (Kittitas Co.):

Begin at Quartz Mtn. & Peaches Ridge (Trail 1363); N & E on Trail 1363 to Trail 1367; SE on Trail 1367 to the S. Fork Taneum Creek; E along the S. Fork Taneum Creek to Taneum Creek; E along Taneum Creek to the elk fence; SE along the elk fence to Bradshaw Rd; E on Bradshaw Rd to the S. Branch Highline Canal; SE along the S. Branch Highline Canal to the Wenas-Ellensburg Rd (at Shushuskin Canyon); N on the Wenas-Ellensburg Rd to the Damon Rd; N on the Damon Rd to the Yakima River; S along the Yakima River to Umtanum Creek; W along Umtanum Creek to the Wenas-Ellensburg Rd; W on the Wenas-Ellensburg Rd to Ellensburg Pass & the Observatory Rd (Section 6, T16N, R17E); N on the Observatory Rd to Manastash Ridge (Section 20, T17N, R17E, W.M.); NW along the Manastash Ridge to USFS Trail 694 (T17N, R15E, NW 1/4 of Section 12) near the USFS fence; NW on ORV Trail 694 to ORV Trail 688 near Rocky Saddle; NW on ORV Trail 688 to USFS Trail 1388: NW on Trail 1388 to Quartz Mtn. & Peaches Ridge Trail & the point of beginning.

GMU 342-UMTANUM (Kittitas & Yakima Cos.): Begin at Manastash Ridge at the junction of Forest Rd 1701; E along the Manastash Ridge to the Observatory Rd in Section 20, T17N, R17E, W.M.; S on the Observatory Rd to the Wenas-Ellensburg Rd near Ellensburg Pass (Section 6, T16N, R17E, W.M.); E on the Wenas-Ellensburg Rd to Umtanum Creek; E along the Umtanum Creek; E along the Umtanum Creek to the Yakima River; S along the Yakima River to Yakima and US Hwy 12; NW on US Hwy 12 to State Hwy 410; NW on State Hwy 410 to USFS Rd 1701; N on USFS Rd 1701 to the point of beginning.

GMU 346-LITTLE NACHES (Yakima & Kittitas Cos.): Begin at Blowout Mtn, & the USFS Rd 1388; E on USFS Rd 1388 to USFS ORV Trail 688 to Rocky Saddle; E on USFS ORV Trail 694 to USFS Rd 1701 near the USFS fence (T17N, R15E, NW 1/4 of Section 12); S on USFS Rd 1701 to State Hwy 410; NW & SW on State Hwy 410 to the Pacific Crest Trail near Chinook Pass; N on the Pacific Crest Trail to Blowout Mtn. & the point of beginning.

**GMU 352-NILE (Yakima Co.):** Begin on the Bumping Lake Road & State Hwy 410; E & S on State Hwy 410 to Nile & USFS Rd 1500; W on USFS Rd 1500 to the McDaniel Lake Rd (USFS Rd 1502); W on the McDaniel Lake Rd to the N. Fork of Rattlesnake Creek; W along the N. Fork Rattlesnake Creek to the USFS Richmond Mine Trail 973; N on the Richmond Mine Trail 973 to the Bumping Lake Rd; N on the Bumping Lake Rd to State Hwy 410 & the point of beginning.

GMU 356-BUMPING (Yakima Co.): Begin on the Pacific Crest Trail & State Hwy 410 at Chinook Pass; NE on State Hwy 410 to the Bumping Lake Rd; SW on the Bumping Lake Rd to the USFS Richmond Mine Trail 973; SE on the Richmond Mine Trail 973 to the N. Fork Rattlesnake Creek; SE along the N. Fork Rattlesnake Creek to the McDaniel Lake Rd (USFS Rd 1502); SE on the McDaniel Lake Rd to USFS Rd 1500; S on USFS Rd 1500 to State Hwy 12; W on Hwy 12 to the Pacific Crest Trail at White Pass; N on the Pacific Crest Trail to Chinook Pass & the point of beginning. (Lands within the boundary of Mt. Rainier Nat'l Park along the Pacific Crest Trail are not open to hunting.)

**GMU 360-BETHEL (Yakima Co.):** Begin on USFS Rd 1500 & Hwy 410 at Nile; SE on Hwy 410 to Hwy 12; SW on Hwy 12 to USFS Rd 1500; N & E on USFS Rd 1500 to Nile & the point of beginning.

GMU 364-RIMROCK (Yakima Co.): Begin on the Pacific Crest Trail & Hwy 12 at White Pass; E on Hwy 12 to Windy Point & the Jump Off Rd (USFS 1302); SW on Jump Off Rd to Jump Off Lookout; S on Divide Ridge Crest to Darland Mtn. & to the Darland Mtn. Rd & the N boundary of the Yakama Indian Reservation; W on the Yakama Indian Reservation boundary to the Pacific Crest Trail; N on the Pacific Crest Trail to Hwy 12 at White Pass & the point of beginning.

**GMU 368-COWICHE (Yakima Co.):** Begin on Hwy 12 & Jump Off Rd near Windy Point; NE & SE on Hwy 12 to the Yakima River; S along the Yakima River to the Yakama Indian Reservation boundary S of Union Gap; W on the reservation boundary to Darland Mtn.; N on the crest of Divide Ridge to the Jump Off Lookout & the Jump Off Rd (USFS Rd 1302); NE on the Jump Off Rd to Hwy 12 & the point of beginning.

GMU 371-ALKALI (Kittitas & Yakima Cos.): Begin 1 mi. S of Thrall & Hwy 821 at the Yakima River & the E. High Canal; E & N along the E. High Canal to Interstate 90; E on Interstate 90 to Vantage & the Columbia River; S along the Columbia River to Priest Rapids Dam & the Yakima Training Center (YTC) boundary; S & W along the YTC boundary to the main gate at Firing Center Rd; W along Firing Center Rd & Harrison Rd to the Yakima River; N along the Yakima River to the E. High Canal & the point of beginning.

GMU 372-KIONA (Benton & Yakima Cos.): Begin at Priest Rapids Dam & the Columbia River; E & S along the Columbia River (Yakima, Grant, Benton, & Walla Walla Co. line) to the Alderdale Rd; N on the Alderdale Rd to the Klickitat-Yakima Co. line; W on the county line to the Yakama Indian Reservation boundary; NE on the reservation boundary to the Mabton-Sunnyside Rd; N on the Mabton-Sunnyside Rd to the Yakima River; NW along the Yakima River to Harrison Rd; E along Harrison Rd & Firing Center Rd to the main gate of the Yakima Training Center (YTC); S & E along the YTC boundary to Priest Rapids Dam & the Columbia River & the point of beginning. The Hanford Nuclear Reservation is closed to all unauthorized public entry.

GMU 381-ESQUATZEL (Franklin, Adams & Grant Cos.): Begin at Vernita Bridge on W shore of Columbia River & State Hwy 24; N & E on State Hwy 24 to Muse Rd, E on Muse Rd to State Hwy 17; N on State Hwy 17 to State Hwy 26; E on State Hwy 26 to Palouse River, S on Palouse River to Snake River; W and SW on Snake River to the Columbia River; N & W along Columbia River (including all islands) to Vernita Bridge & point of beginning. The Hanford Nuclear Site & Saddle Mountain Nat'l Wildlife Refuge are closed to unauthorized public entry.

**GMU 382-East Klickitat (Klickitat Co.):** Begin at US Hwy 97 bridge on Columbia River (Maryhill); N on US Hwy 97 to Satus Pass & Yakama Indian Reservation; E along S reservation bndry to Yakima Co. line; E on Yakima/Klickitat Co. line to Alderdale Rd; SE & S on Alderdale Rd to Alderdale & Columbia River; W down Columbia River to US Hwy 97 Bridge & point of beginning.

### 400 Series: GMUs 407- 490

GMU 407-North Sound (Whatcom, Skagit, Snohomish & King Cos).: Begin at the NW corner of Whatcom Co. & the Canadian border; E on the Canadian border to the Silver Lake Rd; S on the Silver Lake Rd to the Mt. Baker Hwy 542; SW on the Mt. Baker Hwy 542 to the Mosquito Lake Rd; S on the Mosquito Lake Rd to Valley Hwy 9; S on Valley Hwy 9 through Sedro Woolley to the town of Arlington; NE on State Hwy 530 to the Trafton School at Trafton; SE along the Jim Creek-Trafton Rd (242nd St. N.E.) to the City of Seattle power transmission line; SW on the transmission line to the Jordan Rd in Section 20, T31N, R6E; SE along the Jordan Rd to Granite Falls & the Menzel Lake Rd; S on the Menzel Lake Rd past Lake Roesiger to the Woods Creek Rd; S on the Woods Creek Rd to Monroe & Hwy 203; S on Hwy 203 to the Snoqualmie River at Duvall; N along the Snoqualmie River to the Snohomish River; W along the Snohomish River to Puget Sound; N along the Island/Snohomish County line in Possession Sound and Port Susan to

Juniper Beach & through W. Pass; W & N through Skagit Bay, Deception Pass, Rosario Strait & Bellingham Channel to Carter Point on Lummi Island, W along the Skagit-Whatcom county line to the Whatcom-San Juan County line; NW along the Whatcom-San Juan County line to the Canadian border & the point of beginning.

GMU 410-ISLANDS (San Juan & Island

Cos.): Begin at the N corner of San Juan-Whatcom Co. line; SE on the co. line to Carter Point on Lummi Island; SW down the middle of Bellingham Channel to the Skagit-San Juan Co. line; S through Rosario Strait on the San Juan-Skagit Co. line to the Island Co. line; E on the Skagit-Island Co. line through Deception Pass & S through Skagit Bay; SE on the Island-Snohomish Co. line through Juniper Beach, Port Susan, Possession Sound to the Island-Kitsap Co. line; NW on the Island-Kitsap-Jefferson Co. line through Puget Sound, Admiralty Inlet, & the Strait of Juan De Fuca; W on the San Juan-Jefferson-Clallam Co. lines to the Canadian border; N on the Canadian border through Middle Bank, Haro Strait, & Boundary Pass to the N corner of San Juan-Whatcom Co. line & the point of beginning.

GMU 418-NOOKSACK (Whatcom & Skagit Cos.): Begin at the Silver Lake Rd & the Canadian border; E on the Canadian border to the N. Cascades Nat'l Park Boundary; S on the N Cascades Nat'l Park Boundary to Noisy Diobsud Wilderness Boundary; W and S on Noisy Diobsud Wilderness Boundary to Watson Creek; down Watson Creek to Thunder Creek and Baker River Rd to Concrete and State Hwy 20; W along Hwy 20 to Hwy 9 (at Sedro Woolley); N along Hwy 9 to Mosquito Lake Rd; N on the Mosquito Lake Rd to Mt. Baker Hwy 542; N on Mt. Baker Hwy 542 to the Silver Lake Rd; N on the Silver Lake Rd to the Canadian border to the point of beginning.

GMU 426-DIABLO (Skagit & Whatcom Cos.): Beginning at the Canadian border and the W boundary of the Ross Lake National Recreation Area; S on the Ross Lake National Recreation Area Boundary across the North Cascades Hwy & Skagit River; N and E on the Ross Lake National Recreation Area Boundary to a point 2 miles E of Panther Creek; S on North Cascades National Park Boundary to Fisher Peak; E along the Skagit-Chelan County line, across State Hwy 20 to the Pacific Crest Trail; N on the Pacific Crest Trail to Jim Pass; W along the Pasayten Wilderness Boundary to the Ross Lake National Recreation Area Boundary; N along the Ross Lake National Recreation Area-Pasayten Wilderness Area boundary to the Canadian border; W along the Canadian border to the NW corner of the Ross Lake National Recreation Area and the point of beginning.

GMU 437-Sauk (Skagit & Snohomish Cos.): Begin at the intersection of State

Hwy 9 & Hwy 20; E along Hwy 20 to Baker River Rd at Concrete; N on Baker River Rd to Thunder Creek; E and N up Thunder Creek and Watson Creek to Noisy Diobsud Wilderness Boundary; N and E on Noisy Diobsud Wilderness Boundary to the N. Cascades Nat'l Park; N & E on the N. Cascades Nat'l Park Boundary to the Ross Lake Nat'l Recreation Area Boundary; S on the Ross Lake Nat'l Recreation Area Boundary across the N. Cascade Hwy 20 & the Skagit River & E along the Ross Lake Nat'l Recreation Area to the N. Cascades Nat'l Park Boundary near Big Devil Peak; SE on the N. Cascades Nat'l Park Boundary to the N boundary of Glacier Peak Wilderness Area; W & S on Glacier Peak Wilderness Area Boundary to the Suiattle River; W along the Suiattle River to State Hwy 530 (Sauk Valley Rd); S on State Hwy 530 to Darrington; W on State Hwy 530 to Hwy 9 at Arlington; N on State Hwy 9 to Hwy 20 & the point of beginning.

GMU 448-STILLAGUAMISH (Snohomish & Skagit Cos.): Begin at Trafton on Hwy 530 (Arlington-Darrington Hwy); NE on Hwy 530 to Darrington; N on Hwy 530 (Sauk Valley Rd - Bennets Store Rd) to the Suiattle River; E along the Suiattle River to the Glacier Peak Wilderness Area Boundary; S on the Glacier Peak Wilderness Area Boundary to June Mtn. & USFS Trail 650; W on the USFS Trail 650 on the crest between Sloan Creek & the N. Fork Skykomish River Drainages to Curry Gap & the Quartz Creek Trail 1050; S on the Quartz Creek Trail 1050 & 1054 to W. Cady Creek: S along West Cady Creek through Section 36, T28N, R12E to Meadow Creek; S along Meadow Creek to Rapid River; E along Rapid River to Lake Janus & the Pacific Crest Trail; S on the Pacific Crest Trail to Stevens Pass & Hwy 2; W on Hwy 2 to Monroe & the Woods Creek Rd; N on the Woods Creek Rd past Lake Roesiger to the Menzel Lake Rd; N on the Menzel Lake Rd to Granite Falls & the Jordan Rd; NW on the Jordan Rd through Jordan to the City of Seattle power transmission lines; NE on the transmission lines to the Jim Creek-Trafton Rd (242nd St. N.E.); W on the Jim Creek-Trafton Rd to Trafton & the point of beginning.

#### GMU 450-CASCADE (Skagit &

Snohomish Cos.): Begin on Glacier Peak Wilderness Boundary 1 mi. N of Jordan Lakes on township line between T34 & 35N; E on Wilderness Boundary to USFS Rd 1590; N on USFS Rd 1590 to the Cascade River Rd; N on Cascade River Rd to N. Cascades Nat'l Park Bndry.; E on the N. Cascades Nat'l Park Bndry. to the Pacific Crest Trail Boundary; S on the Pacific Crest Trail to Lake Janus & the Rapid River; NW along the Rapid River to Meadow Creek; N along Meadow Creek to W. Cady Creek; NW along W. Cady Creek near Excelsior Mtn. & USFS Trail 1054; N on USFS Trail 1054 & the Quartz Creek Trail (USFS 1050) to Curry Gap & USFS

Trail 650; E on USFS Trail 650 to June Mtn. & the Glacier Peak Wilderness Boundary; N on the Glacier Peak Wilderness Boundary across the Suiattle River to Jordan Lakes on township line between T34 & 35N & the point of beginning.

GMU 454-ISSAQUAH (King & Snohomish Cos.): Begin at the mouth of the Snohomish River near Everett; SE along the Snohomish River to the Snoqualmie River; SE along the Snoqualmie River to Duvall & State Hwy 203; S on State Hwy 203 to Fall City; then SW on Preston- Fall City Rd, to Preston & Interstate 90; E on Interstate 90 to State Hwy 18; S on State Hwy 18 to the Raging River; SE along the Raging River to Keriston Rd; S on Keriston Rd to the City of Seattle Cedar River Watershed; W, S & E on the Cedar River Watershed to the City of Tacoma Green River Watershed; S on the Green River Watershed to USFS Rd 7110 near Lynn Lake; SW on USFS Rd 7110 to US Hwy 410; W on US Hwy 410 to Enumclaw & State Hwy 164; W on State Hwy 164 to Auburn & State Hwy 18; W on State Hwy 18 to US Hwy 99; N on US Hwy 99 toBuenna & Redondo Beach; due W to Puget Sound; W along E. Passage & N along Colvos Passage (including Vashon & Maury Islands) to Puget Sound; N to the mouth of the Snohomish River & the point of beginning.

GMU 460-SNOQUALMIE (King & Snohomish Cos.): Begin at Monroe on State Hwy 203 & US Hwy 2; E on US Hwy 2 to Stevens Pass & the Pacific Crest Trail; S on the Pacific Crest Trail to the City of Seattle Cedar River Watershed; W on the Cedar River Watershed boundary to Keriston Rd; N on Keriston Rd to the Raging River; W and N along the Raging River to State Hwy 18; N on State Hwy 18 to Interstate 90; W on Interstate 90 to the Preston-Fall City Rd; N on the Preston-Fall City Rd to State Hwy 203; N on State Hwy 203 to Monroe & the point of beginning. GMU 466-STAMPEDE (King Co.): Begin on Pacific Crest Trail (USFS Trail 2000) & E boundary of City of Seattle Cedar River Watershed; S on Pacific Crest Trail past Blowout Mtn. to USFS Road 7038 at its closest point to the Pacific Crest Trail near Windy Gap N of Pyramid Peak; NW on USFS Roads 7038, 7036, 7030, and 7032 to USFS Trail 1172; W on USFS Trail 1172 to about 1/4 mile past Williams Hole to the posted boundary of the City of Tacoma Green River Watershed Boundary; N on the Green River Watershed Boundary to the City of Seattle Cedar River Watershed Boundary and along this boundary to Pacific Crest Trail and the point of beginning.

#### GMU 485-GREEN RIVER (King Co.):

Begin at NW corner of Green River Watershed; E on bndry between Green River Watershed & Cedar River Watershed to USFS Rd 5060; S on USFS Rd 5060 to posted bndry. of Green River Watershed; along southern bndry. of Green River Watershed over Huckleberry Mtn. & Grass Mtn. & across Green River to NW corner of Green River Watershed & point of beginning.

**GMU 490-CEDAR RIVER (King Co.):** The area within the posted boundary of the city of Seattle Cedar River Watershed.

### 500 Series: GMUs 501- 588

GMU 501-Lincoln (Lewis, Thurston, Pacific & Grays Harbor Cos.): Begin at intersection of I-5 & State Hwy 6; W on State Hwy 6 to Stevens Rd; NW on Stevens Rd to Elk Creek Rd (Doty); W on Elk Creek Rd to 7000 Rd; W on 7000 Rd to 7400 Rd; W on 7400 Rd, 7050 Rd, 7000 Rd and the 7800 Rd; N on 7800 Rd to 7800 F Rd; E on 7800 F Rd to the 720 Rd; NE on 720 Rd to Garrard Creek Rd; NE on Garrard Creek Rd to Oakville & US Hwy 12; E on US Hwy 12 to I-5; S on I-5 to State Hwy 6 & point of beginning.

GMU 504-Stella (Cowlitz Co.): Begin at mouth of Cowlitz River at Columbia River; W down Columbia to mouth of Germany Creek; N up Germany Creek to State Hwy 4; E on Hwy 4 to Germany Creek Rd; N on Germany Creek Rd to International Paper 1000 Rd; N on International Paper 1000 to International Paper 1050 Rd; E on International Paper 1050 Rd to 2200 Rd; E & S to 2000 Rd; S on 2000 Rd to Delameter Rd (Woodside Rd); E on Delameter Rd to State Hwy 411; N on Hwy 411 to PH10 Rd; E along the PH10 Rd to bridge over Cowlitz River; S down Cowlitz River to Columbia River & point of beginning.

GMU 505-Mossyrock (Lewis Co.): Begin on I-5 & Cowlitz River; NE up Cowlitz River to Mayfield Lake & US Hwy 12 bridge; E on US Hwy 12 to Winston Creek Rd; S & E to Longbell Rd & Perkins Rd; NE on Perkins Rd to Green Mtn Rd; E on Green Mtn Rd to the outlet of Swofford Pond; E along the outlet to Riffe Lake; E along S shore to Cowlitz River & up Cowlitz River to USFS 23 Rd (Cispus Rd) Bridge; S & E to Cline Rd; E on the Cline Rd to Bennet Rd; E to US Hwy 12; W on Hwy 12 to State Hwy 7 (Morton); N on State Hwy 7 to State Hwy 508; W on Hwy 508 to Centralia/Alpha Rd; W & N on Centralia/Alpha Rd to Salzer Valley Rd; W to Summa St. & Kresky Rd; N on Kresky Rd to Tower St.; Tower Street to State Hwy 507; W on Hwy 507 Cherry, Alder & Mellen Streets to I-5; S on I-5 to Cowlitz River & point of beginning.

GMU 506-Willapa Hills (Wahkiakum, Pacific & Lewis Cos.): Begin at Pe Ell & Muller Rd; S on Muller Rd to 1000 Rd; S on 1000 Rd to 1800 Rd; S on 1800 Rd to 500 Rd; SE on 500 Rd to State Hwy 407 (Elochoman Valley Rd); S on Elochoman Valley Rd (old SR 407) to Elochoman River; downstream along Elochoman River to Foster Rd; N on Foster Rd to Risk Rd; W & N along Risk Rd to SR 4; W on SR 4 to Skamokawa Creek; downstream along Skamokawa Creek to confluence with Columbia River; W along Columbia River to mouth of Deep River; N along Deep River to State Hwy 4; NW on State Hwy 4 to Salmon Creek Rd; N on Salmon Creek Rd to Bonneville Powerline Rd; N on Bonneville Powerline Rd to State Hwy 6; E on State Hwy 6 to Town of Pe Ell & point of beginning.

GMU 510-Stormking (Lewis County): Begin on U.S. Hwy 12 at Silver Creek Bridge; N up Silver Creek to Silverbrook Rd; E to USFS 47 Rd; N on USFS 47 Rd to USFS 85 Rd; W and N on USFS 85 Rd to the Nisqually River; W down Nisqually River to State Hwy 7; S on Hwy 7 to U.S. Hwy 12 (Morton); E on U.S. Hwy 12 to Silver Creek & point of beginning.

**GMU 513-South Rainier (Lewis Co.):** Begin on US Hwy 12 at Silver Creek bridge; N up Silver Creek to Silverbrook Rd; E to USFS 47 Rd; N on USFS 47 Rd to USFS 85 Rd; W and N on USFS 85 Rd to USFS 52 Rd; W and N on USFS 52 Rd to Nisqually River; E up Nisqually River to southern bndry of Mt. Rainier Nat'l Park; E along south park bndry to Pacific Crest Trail; S along Pacific Crest Trail to US Hwy 12; W on US Hwy 12 to Silver Creek bridge & point of beginning.

GMU 516-Packwood (Lewis & Skamania Cos.): Begin at mouth of Cispus River; E up Cispus River to USFS 56 Rd (Midway G.S. Rd); E on USFS 56 Rd to USFS 5603 Rd; E on USFS 5603 Rd to Yakama Indian Reservation Bndry.; N along reservation bndry. to Cispus Pass & Pacific Crest Trail; N along Pacific Crest Trail to US Hwy 12 (White Pass); NW & SW on US Hwy 12 to USFS 1270 Rd (Section 31, T14N, R10E); N on USFS 1270 Rd to Cowlitz River; SW down Cowlitz River to mouth of Smith Creek; S up Smith Creek to US Hwy 12; SW down US Hwy 12 to Bennet Rd; W on Bennet Rd to Cline Rd; W on Cline Rd to USFS 23 Rd (Cispus Rd); W & N to Cowlitz River; W down Cowlitz River to mouth of Cispus River & point of beginning.

GMU 520-Winston (Cowlitz, Lewis & Skamania Cos.): Begin at intersection of I-5 & Cowlitz River; S down Cowlitz River to Toutle River; E up Toutle River to N. Fork Toutle River; up N. Fork Toutle River to Green River; E up Green River to USFS 2612 Rd; E on USFS 2612 Rd to USFS 26 Rd (Ryan Lake Rd); N on USFS 26 Rd to Cispus River; W down Cispus to Cowlitz River; W down Cowlitz River to Riffe Lake; W along S shore to the Swofford Pond Outlet; W along the outlet to Green Mtn. Rd; W on Green Mtn. Rd. to Perkins Rd; SW & NW on Perkins Rd & Longbell Rd to Winston Creek Rd; NW on Winston Creek Rd to US Hwy 12; W on US Hwy 12 to the Mayfield Lake bridge; SW down Mayfield Lake & Cowlitz River to I-5 & point of beginning.

GMU 522-Loo-wit (Cowlitz & Skamania

Cos.): Begin on N. Fork Toutle River at mouth of Hoffstadt Creek; SE up N. Fork Toutle River to Deer Creek, up Deer Creek to Deer Creek Springs; up Deer Creek Springs to Weyerhaeuser 3001 Rd; SE along 3001, 3000, & 3090 Rds to headwaters of S. Fork Castle Creek; due S to S. Fork Toutle River; E along S. Fork Toutle to its headwaters & Mount St. Helens crater edge; E along crater edge to headwaters of Ape Canyon; down Ape Canyon Creek to USFS Smith Creek Trail; N up USFS Smith Creek Trail to USFS 99 Rd; N along USFS 99 Rd to USFS 26 Rd; N to Strawberry Lake Creek; W down Strawberry Lake Creek to Green River; across Green River to Grizzly Creek; up Grizzly Creek to Grizzly Lake; W up western inlet to its headwaters; W to headwaters of Coldwater Creek; W down Coldwater Creek to Coldwater Lake; SW along NW shore to the outlet of Coldwater Lake: downstream on the outlet from Coldwater Lake to SR 504 Bridge at mile post 45; W down SR 504 to Hoffstadt Creek bridge; down Hoffstadt Creek to N. Fork Toutle River & point of beginning. The Loo-wit Unit is closed to hunting and trapping.

GMU 524-Margaret (Cowlitz, Skamania & Lewis Cos.): Begin on N. Fork Toutle River at mouth of Green River; SE up N. Fork Toutle River to mouth of Hoffstadt Creek; up Hoffstadt Creek to the SR 504 Bridge over Hoffstadt Creek; E on SR 504 to mile post 45 (the bridge over the outlet to Coldwater Lake); up the outlet of Coldwater Lake to Coldwater Lake; NE along the shoreline of Coldwater Lake to Coldwater Creek; up Coldwater Creek to its headwaters & E to headwaters of Grizzly Lake; E down W inlet creek to Grizzly Lake; down Grizzly Creek to Green River & mouth of Strawberry Lake Creek; up Strawberry Lake Creek to USFS 26 Rd (Ryan Lake Rd); N on USFS 26 Rd to USFS 2612 Rd; W on USFS 2612 Rd to Green River; down Green River to its mouth & point of beginning.

GMU 530-Ryderwood (Cowlitz, Lewis & Wahkiakum Cos.): Begin S of Town of Doty on State Hwy 6; E on State Hwy 6 to Chehalis & I-5; S on I-5 to Cowlitz River; S along Cowlitz River to Castle Rock & PH 10 Rd (Four Corners); W on PH 10 Rd to State Hwy 411; S on State Hwy 411 to Delameter Rd (Woodside Dr.); SW on Delameter Rd to 2000 Rd; W on 2000 Rd to 2200 Rd; N & W on 2200 Rd to International Paper (IP) 1050 Rd; W on IP 1050 Rd to IP 1000 Rd; S on IP 1000 Rd to Germany Creek Rd; S on Germany Creek Rd to State Hwy 4; W on State Hwy 4 to Germany Creek; S along Germany Creek to its mouth at Columbia River; W along Columbia River & Cathlamet Channel to Puget Island Bridge on State Hwy 409; N on State Hwy 409 to State Hwy 4; W on State Hwy 4 to State Hwy 407 (Elochoman Valley Rd); NW on State Hwy 407 (Elochoman Valley Rd) to 500 Rd; W on

500 Rd to 1800 Rd; N on 1800 Rd to Weyerhaeuser 1000 Rd; N on Weyerhaeuser 1000 Rd to Muller Rd; N on Muller Rd to Pe Ell & State Hwy 6; N on State Hwy 6 to S of Doty & point of beginning.

GMU 550-Coweeman (Cowlitz Co.): Begin where the Toutle River flows into Cowlitz River; E along Toutle River to S. Fork Toutle River; up S. Fork Toutle to 4950 Rd; S & E on 4950 Rd to 235 Rd; S on 235, 200, 245, 134, 133, 130 & 1680 Rds to 1600 Rd; SE along 1600 & 1400 Rds to Kalama/Coweeman Summit; S along 1420 Rd to 1426 Rd; SW along 1426 Rd to 1428 Rd; SW along 1428 Rd to 1429 Rd; SW along 1429 Rd to 6400 Rd; SW down 6400 Rd to 6000 Rd; E to 6450 Rd; SE about 1 mi. on 6450 Rd to 6452 Rd; SE on 6452 Rd to Dubois Rd; to State Hwy 503; W on State Hwy 503 to Cape Horn Creek; down Cape Horn Creek to Merwin Reservoir & Lewis River; down the Lewis River to the Natural Gas Pipeline right of way; N up the Natural Gas Pipeline right of way to Ostrander Creek; W down Ostrander Creek to Cowlitz River; N on Cowitz River to Toutle River & point of beginning.

**GMU 554-Yale (Cowlitz Co.):** Begin on State Hwy 503 at its crossing of Cape Horn Creek; E on State Hwy 503 to 6690 Rd (Rock Creek Rd); NE on 6690 & 6696 Rds to W. Fork Speelyai Creek; down Speelyai Creek to State Hwy 503; NE on State Hwy 503 to Dog Creek; down Dog Creek to Yale Reservoir; S & W down Yale Reservoir, Lewis River, & Merwin Reservoir to Cape Horn Creek; up Cape Horn Creek to State Hwy 503 & point of beginning.

GMU 556-Toutle (Cowlitz Co.): Begin on State Hwy 503 (Lewis River Rd) & USFS 81 Rd (Merril Lake Rd) intersection; N on USFS 81 Rd to Weyerhaeuser 7200 Rd; NE on 7200 Rd to 7400 Rd; NW on 7400 Rd to 5500 Rd; E & N on 5500 & 5670 Rds to S. Fork Toutle River; E up S. Fork Toutle River to a point due S. of headwaters of S. Fork Castle Creek (Section 1, T8N, R4E); N along the posted Loo-wit bdry to the end of the Weyerhaeuser 3092 Rd; W on 3092 Rd to 3090 Rd; NW on 3090, 3000 & 3001 Rds; W on the 3001 Rd to Deer Crk Springs; down Deer Crk Springs to Deer Crk; downstream on Deer Crk to N. Fork Toutle River; down N. Fork Toutle River to S. Fork Toutle River; SE up S. Fork Toutle River to 4950 Rd; S on 4950, 235, 200, 245, 243A, 134, 133, 130, & 1680 Rds to 1600 Rd; SE on 1600 & 1400 Rds to Kalama/Coweeman Summit; S on 1420 Rd to 1426 Rd; SW along 1426 Rd to the 1428 Rd, SW along 1428 Rd to 1429 Rd to 6400 Rd; SW on 6400 Rd to 6000 Rd; E up 6000 Rd to 6450 Rd; SW on 6450 Rd about 1 mi. to 6452 Rd; SE on 6452 & Dubois Rds to State Hwy 503; E on State Hwy 503 to 6690 Rd (Rock Creek Rd); NE on 6690 & 6696 Rds to W. Fork Speelyai Creek; down Speelvai Creek to State Hwy 503; NE on State Hwy 503 to USFS 81 Rd & point of beginning.

#### GMU 558-Marble (Cowlitz & Skamania

Cos.): Begin on State Hwy 503 (Lewis River Rd) & USFS 81 Rd intersection; N on USFS 81 Rd to Weyerhaeuser 7200 Rd; NE on 7200 Rd to 7400 Rd; NW on 7400 Rd to 5500 Rd; E & N on 5500 & 5670 Rds to S. Fork Toutle River; E up S. Fork Toutle River to Mt. St. Helens crater & along crater to headwaters of Ape Canyon; E down Ape Canyon Creek to USFS Smith Creek Trail; N up USFS Smith Creek Trail to USFS 99 Rd; NE on USFS 99 Rd to USFS 25 Rd; S on USFS 25 Rd to Muddy River; S down Muddy River to N. Fork Lewis River; W down N. Fork Lewis River, Swift Reservoir to Yale Reservoir & Dog Creek; N up Dog Creek to State Hwy 503; SW to USFS 81 Rd & point of beginning.

GMU 560-Lewis River (Skamania, Klickitat, Yakima & Lewis Cos.): Begin at Trout Lake, N to USFS 80 Rd; N to USFS 17 Rd (Mt. Adams Recreational Rd); NE to USFS 82 Rd; NE on USFS 82 Rd to Yakama Indian Reservation Bndry (Section 16, T7N, R11E); N along reservation bndry. to USFS 5603 Rd; W to USFS 56 Rd; W to Cispus River; NW down Cispus River to USFS 26 Rd (Ryan Lake Rd); W & S on USFS 26 Rd to USFS 99 Rd; NE to USFS 25 Rd; S to Muddy River; S down Muddy River to N. Fork Lewis River; W to USFS 90 Rd bridge (Eagle Cliff); E on USFS 90 Rd to USFS 51 Rd; SE to USFS 30 Rd; NE on USFS 30 Rd to USFS 24 Rd; SE to State Hwy 141; NE on State Hwy 141 to Trout Lake & point of beginning.

GMU 564-Battle Ground (Clark & Skamania Cos.): Begin where Ostrander Creek flows into the Cowlitz River; E up Ostrander Creek approximately 1/2 mile to the NW Natural Gas Pipeline right of way to the Lewis River; NE along Lewis River (Cowlitz-Clark County line) to Merwin Dam; E along the S shoreline of Lake Merwin and Lewis River to SR 503; S & W on SR 503 to NE Amboy Rd; S on NE Amboy Rd to NE Yacolt Rd; E on Yacolt Rd to Railroad Ave; SE to Sunset Falls Rd; E to Dole Valley Rd; S on Dole Valley Rd to Rock Creek Rd; SE & S on DNR 1000 Rd to DNR 1500 Rd; E on DNR 1500 Rd to NE 412th Ave; S on NE 412th Ave to Skye Rd; E & S on Skye Rd to Washougal River Rd; S on Washougal River Rd to State Hwy 140; SE on State Hwy 140 to Cape Horn Rd; S on Cape Horn Rd to Columbia River; W down Columbia River (including islands in WA) to Cowlitz River; N along Cowlitz River to Ostrander Creek & point of beginning.

GMU 568-Washougal (Clark & Skamania Cos.): Begin on the Lewis River at SR 503; E on Lewis River; (Cowlitz-Clark Co. line) to Canyon Creek; SE along Canyon Creek to NE Healy Rd; E on NE Healy Rd to USFS Rd 54; E on USFS Rd 54 to USFS Rd 37; NW on USFS Rd 37 to USFS Rd 53; S on USFS Rd 53 to USFS Rd 4205 (Gumboat Rd); S on USFS Rd 4205 to USFS Rd 42 (Green Fork Rd); SW on USFS Rd 42 to USFS Rd 41 (Sunset Hemlock Rd) at Sunset Falls; E on USFS Rd 41 to USFS Rd 406 at Lookout Mtn.; SE on USFS Rd 406 to bndry of Gifford Pinchot Nat'l Forest; due E on Nat'l Forest Bndry to Rock Creek; SE along Rock Creek to Stevenson & Columbia River; W down Columbia River (including the islands in WA) to Cape Horn Rd; N on Cape Horn Rd to Canyon Creek Rd; W on Canyon Creek Rd to Washougal River Rd; E on Washougal River Rd to Skye Rd; NW on Skye Rd to NE 412th Ave; NW on DNR 1500 Rd to DNR 1000 Rd; N & W on DNR 1000 Rd to Dole Valley Rd; N on Dole Valley Rd to Sunset Falls Rd; NW to Railroad Ave through Yacolt; NW on NE Cedar Creek Rd to SR 503; NE along SR 503 to the Lewis River & point of beginning.

GMU 572-Siouxon (Skamania & Clark Cos.): Begin at Yale Dam & Yale Lake; N along Yale Lake (Cowlitz-Clark Co. line) to N. Fork Lewis River & Lewis River (old river bed); NE along Lewis River to Swift Creek Reservoir; E along Swift Creek Reservoir to Eagle Cliff Bridge & USFS Rd 90; E on USFS Rd 90 to USFS 51 Rd (Curly Creek Rd); SE on USFS Rd 51 to USFS Rd 30; N on USFS Rd 30 to USFS Rd 24 (Twin Butte Rd); S on USFS Rd 24 to USFS Rd 60 (Carson Guler Rd); SW on USFS Rd 60 to USFS Rd 65 (Panther Creek Rd); SW on USFS Rd 65 to Wind River Hwy; NW on Wind River Hwy to Stabler; W on Hemlock Rd to USFS Rd 41 (Sunset-Hemlock Rd); W on USFS Rd 41 to Sunset Falls & USFS Rd 42 (Green Fork Rd); NE on USFS Rd 42 to USFS Rd 4205 (Gunboat Rd); N on USFS Rd 4205 to USFS Rd 53; NW on USFS Rd 53 to USFS Rd 54 (NE Healy Rd); W on USFS Rd 54 to Canyon Creek; N along Canyon Creek to Lewis River; NE along Lewis River to Yale Dam & point of beginning.

GMU 574-Wind River (Skamania Co.): Begin at Little Lookout Mtn on USFS Rd 41 (Sunset-Mowich Butte); E on USFS Rd 41 to Stabler; E on Hemlock Rd to Wind River Rd; SE on Wind River Rd to Old State Rd; E on Old State Rd to USFS Rd 65 (Panther Creek Rd); N on USFS Rd 65 to USFS Rd 60; NE on USFS Rd 60 to State Hwy 141; E on State Hwy 141 to USFS Rd 86; S on USFS Rd 86 to USFS Rd 1840; S on USFS Rd 1840 to USFS Rd 18 (Oklahoma Rd); S on USFS Rd 18 to Willard & Little White Salmon River; S on Little White Salmon River to Columbia River; W along Columbia River to mouth of Rock Creek; NW along Rock Creek through Stevenson to S bndry of Gifford Pinchot Nat'l Forest; on south bndry of Gifford Pinchot Nat'l Forest due W to USFS Rd 4100-406; NW on USFS Rd 4100-406 to USFS Rd 41 & point of beginning.

GMU 578-West Klickitat (Klickitat, Yakima, & Skamania Cos.): Begin on Columbia River at mouth of Little White Salmon River; up Little White Salmon River to Willard; N on USFS 18 Rd (Oklahoma Rd) to USFS 1840 Rd; N on USFS 1840 Rd to USFS Rd 86; N on USFS Rd 86 to State Hwy 141; NE on State Hwy 141 to Trout Lake & Mt. Adams Recreational Area Rd; N on Mt. Adams Recreational Area Rd to USFS 82 Rd; NE on USFS 82 Rd to Yakama Indian Reservation Bndry (Section 16, T7N, R11E); S along the reservation bndry to King Mtn & SW corner of reservation (Section 27, T7N, R11E); E along reservation bndry (about 1 mi.) to end of King Mtn Rd; N along reservation bndry to Section 2 T7N, R11E; E along reservation bndry to northeastern corner of Section 4, T7N, R12E; SE along reservation bndry to Summit Creek Boundary Rd; S to Glenwood/Goldendale Rd; NW on Glenwood/Goldendale Rd to Lakeside Rd; S on Lakeside Rd to Fisher Hill Rd (P-2000); S on Fisher Hill Rd to Fisher Hill Bridge; S down Klickitat River to Columbia River: W down Columbia River to mouth of Little White Salmon River & point of beginning.

GMU 588-Grayback (Klickitat Co.): Begin at US Hwy 97 bridge across Columbia River (Maryhill); W down Columbia River to Lyle & mouth of Klickitat River; up Klickitat River to Fisher Hill Bridge; N along Fisher Hill Rd (P-2000) to Lakeside Rd; N and NW on Lakeside Rd to Glenwood/Goldendale Rd; E & SE on Glenwood/Goldendale Rd to Summit Creek Primary Rd; NE to Yakama Indian Reservation Bndry; E along southern bndry of the reservation to US Hwy 97 (Satus Pass Hwy); S on US Hwy 97 to Maryhill & point of beginning.

### 600 Series: GMUs 601-699

**GMU 601-HOKO (Clallam Co.):** Begin on the Makah Indian Reservation Boundary & the Strait of Juan de Fuca; SE along the shore of the Strait of Juan de Fuca to the mouth of the Hoko River; S along the Hoko River to State Hwy 112; SE on State Hwy 112 to the Hoko-Ozette Rd; SW on the Hoko-Ozette Rd to the Olympic Nat'l Park Boundary near Ozette; N on the Olympic Nat'l Park Boundary to the Makah Indian Reservation Boundary; E & N on the Makah Indian Reservation Boundary to the Strait of Juan de Fuca & the point of beginning.

**GMU 602-DICKEY (Clallam Co.):** Begin at the mouth of the Hoko River & the Strait of Juan de Fuca; SE along the shore of the Strait of Juan de Fuca to the mouth of the Clallam River; S along the Clallam River to State Hwy 112; S on State Hwy 112 to the Burnt Mt Rd; S on the Burnt Mtn Rd to Sappho & US Hwy 101; SW on US Hwy 101 to the LaPush Rd; SW on the LaPush Rd to the Olympic Nat'l Park Boundary; N on the Olympic Nat'l Park Boundary to the Hoko-Ozette Rd; NE on the Hoko-Ozette Rd to State Hwy 112; NW on State Hwy 112 to the Hoko River & the point of beginning. **GMU 603-PYSHT (Clallam Co.):** Begin at mouth of Clallam River & Strait of Juan de Fuca; E along shore of Strait of Juan de Fuca to mouth of Elwha River; S along Elwha River to Olympic Nat'l Park Bndry; W on Olympic Nat'l Park Bndry to 1 mi. W of Lake Crescent; S on Olympic Nat'l Park Bndry to US Hwy 101; W on US Hwy 101 to Burnt Mtn Rd; N on Burnt Mtn Rd to State Hwy 112; N on State Hwy 112 to Clallam River; N along Clallam River to its mouth & point of beginning, EXCEPT that part of lower Elwha Indian Reservation within this bndry. Except PLWMA 600, Merril & Ring.

**GMU 607-SOL DUC (Clallam Co.):** Begin at Sappho & US Hwy 101; E on US Hwy 101 to the Olympic Nat'l Park Boundary; S & W on the Olympic Nat'l Park Boundary to the Bogachiel River; W along the Bogachiel River to US Hwy 101; N on US Hwy 101 through Forks to Sappho & the point of beginning.

GMU 612-GOODMAN (Jefferson & Clallam Cos.): Begin 2 mi. E of LaPush on the Olympic Nat'l Park Boundary & the LaPush Rd; NE on the LaPush Rd to US Hwy 101 at Forks; S on US Hwy 101 across the Hoh River & W to Olympic Nat'l Park Boundary; N on the Olympic Nat'l Park Boundary to the LaPush Rd & the point of beginning.

GMU 615-CLEARWATER (Jefferson Co.): Begin on US Hwy 101 & the Bogachiel River; E along the Bogachiel River to the Olympic Nat'l Park Boundary; SE & W on the Olympic Nat'l Park Boundary to the Quinault Indian Reservation Boundary; W on the Quinault Indian Reservation Boundary to the Olympic Nat'l Park Boundary; N along the Olympic Nat'l Park Boundary to US Hwy 101; E, N & W on US Hwy 101 to the Bogachiel River & the point of beginning.

GMU 618-MATHENY (Jefferson & Grays Harbor Cos.): Begin at the boundary junction of Olympic Nat'l Park & the Quinault Indian Reservation near the Queets River Rd; N, E, S & W along the Olympic Nat'l Park Boundary to the Park & Reservation boundary junction just W of Lake Quinault; NW along the Quinault Indian Reservation boundary to its junction with the boundary of Olympic Nat'l Park near the Queets River Rd, & the point of beginning.

GMU 621-OLYMPIC (Jefferson, Clallam & Mason Cos.): Begin at the Olympic Nat'l Park Boundary & the Elwha River; N along the Elwha River to US Hwy 101; E on US Hwy 101 through Port Angeles & Sequim to Quilcene & the Chimacum Center Rd; N on the Chimacum Center Rd to the E. Quilcene Rd; E on the E. Quilcene Rd to Quilcene Bay; S along the shore of Quilcene Bay to Dabob Bay; S along the shore of Dabob Bay to Hood Canal; SW along the shore of Hood Canal to US Hwy 101 at Hoodsport; W across US Hwy 101 to the Lake Cushman Rd; NW on the Power Dam Rd; W on Power Dam Rd to Upper Cushman Dam & the shore of Lake Cushman; NW on the W shore of Lake Cushman to the N. Fork Skokomish River; N along the N. Fork Skokomish River to the Olympic Nat'l Park Boundary; N & W on the Olympic Nat'l Park Boundary to the Elwha River & the point of beginning.

GMU 624-COYLE (Clallam & Jefferson Cos.): Begin at the mouth of the Elwha River & the Strait of Juan de Fuca; E along the shore including islands & spits to Admirality Inlet & Puget Sound; S along the shore of Admirality Inlet & Puget Sound to Hood Canal; (including Marrowstone Island & Indian Island) SW along the shore of Hood Canal to Dabob Bay; N along the shore of Dabob Bay & Quilcene Bay to E. Quilcene Rd; W on the E. Quilcene Rd to the Chimacum Center Rd; S on the Chimacum Center Rd to US Hwy 101; N & W on US Hwy 101 through Sequim & Port Angeles to the Elwha River; N along the Elwha River to its mouth & the Strait of Juan de Fuca & the point of beginning.

GMU 627-KITSAP (Kitsap, Mason, Pierce Co.): Begin at the Hood Canal Bridge; N along the shore of Hood Canal to Admirality Inlet & Puget Sound; S along the shore of Puget Sound, including Bainbridge Island, Blake Island (State Park closed to hunting) through Colvos Passage to the Narrows; S along the shore of Carr Inlet; including Fox Island; through Pitt Passage & Drayton Passage to Nisqually Reach (Pierce-Thurston Co. line); NW along the Nisqually Reach & the Pierce Co. line to N. Bay; along the E shore of N. Bay to the town of Allyn & State Hwy 3; N on State Hwy 3 to Belfair; N on the Old Belfair Hwy to the Bear Creek-Dewatto Rd; W on the Bear Creek-Dewatto Rd to the Dewatto Rd W; N along the Dewatto Rd to its intersection with the Albert Pfundt Rd; N on the Albert Pfundt Rd to the easternmost point of Anderson Cove; N from Anderson Cove along the E shore of Hood Canal to the Hood Canal Bridge & the point of beginning.

#### GMU 633-MASON LAKE (Mason &

Kitsap Co.): Begin at the easternmost point of Anderson Cove & S on the Albert Pfundt Rd to the W. Dewatto Rd; S on the W. Dewatto Rd to the Bear Creek-Dewatto Rd; E along the Bear Creek-Dewatto Rd to the Old Belfair Hwy; S on the Old Belfair Hwy to Belfair; S on State Hwy 3 to Allyn & N. Bay; S along the W shore of N. Bay including Reach & Stretch Islands, to Case Inlet (includes Harstene Island) & the Mason-Pierce-Thurston Co. line intersection; W through Dana Passage to Squaxin Passage; NW through Squaxin Passage including Hope & Squaxin Islands following the Mason Co. line; SW through Totten Inlet to Oyster Bay & US Hwy 101; N on US Hwy 101 to Hoodsport; E across Hood Canal to Cougar Spit; N along the E shore of Hood Canal to the point of beginning.

GMU 636-SKOKOMISH (Grays Harbor &

Mason Cos.): Begin on the Olympic Park Boundary & N. Fork Skokomish River; S along the N. Fork Skokomish River to Lake Cushman; SE along the W shore of Lake Cushman to Cushman Upper Dam & the Power Dam Rd; E on the Power Dam Rd to Lake Cushman Rd; SE on Lake Cushman Rd to US Hwy 101 at Hoodsport; S on US Hwy 101 to Shelton & the Shelton-Matlock Rd (Co. Rd 9010); W on to the Shelton-Matlock Rd to Matlock & the Deckerville Rd; W on the Deckerville Rd to the Middle Satsop Rd; W & S on the Middle Satsop Rd to the Kelly Rd; N on the Kelly Rd to USFS Rd 2153 (old 600 line); W on USFS Rd 2153 to Wynoochee Rd (USFS 22 Rd); NW on USFS 22 Rd to USFS Rd 2294 near Big Creek; NW on USFS Road 2294 to junction with USFS Road 2281; W on USFS Road 2281 to the watershed divide between the Humptulips River Watershed and the Wynoochee River Watershed; N on the hydrologic boundary between the Humptulips and Wynoochee River drainages to Olympic Nat'l Park Boundary to the point of beginning.

**GMU 638-QUINAULT RIDGE (Grays** Harbor & Jefferson Co.): Begin on the Olympic Nat'l Park Boundary at the NW corner of Lake Quinault; NE on the Olympic Nat'l Park Boundary along the Quinault River; S & NE on the Olympic Nat'l Park Boundary to the hydrologic boundary between the Wynoochee and Humptulips Watershed drainages; S along the watershed divide between the Humptulips River Watershed and the Wynoochee River Watershed to its intersection with USFS Road 2281; E along USFS Road 2281 to USFS Road 2294: SE on USFS Road 2294 to USFS 22 Rd (Donkey Creek Rd); W on the Donkey Creek Rd to US Hwy 101; N on US Hwy 101 to the Quinault Indian Reservation Boundary; NE on the reservation boundary to Lake Quinault; NE along the south shore of Lake Quinault to the Olympic Nat'l Park Boundary & the point of beginning.

**GMU 642-COPALIS (Grays Harbor Co.):** Begin at the Quinault Indian Reservation & US Hwy 101; S on US Hwy 101 to the Hoquiam River; S along the Hoquiam River to the City of Hoquiam & Grays Harbor; W along the N shore of Grays Harbor to the Pacific Ocean; N along the shore of the Pacific Ocean to the Quinault Indian Reservation Boundary; E & NE along the Quinault Indian Reservation to US Hwy 101 & the point of beginning.

GMU 648-WYNOOCHEE (Grays Harbor Co.): Begin at the junction of US Hwy 101 & the Donkey Creek Rd; NE along the Donkey Creek Rd (USFS Rd 22) to its junction with the Donkey Creek-Grisdale Rd; E on this road (USFS Rd 22) to Camp Grisdale (S of Wynoochee Lake); S along the Grisdale-Montesano Rd (USFS Rd 22) to USFS Rd 2153 (old 600 line); E on USFS 2153 to Kelly Rd; S on Kelly Rd to Middle Satsop Rd; S on Middle Satsop Rd to Cougar Smith Rd; W on Cougar Smith Rd to the W. Fork of the Satsop River; S down the W. Fork & the main stream of the Satsop River to US Hwy 12; W along US Hwy 12 to its junction with US Hwy 101 in Aberdeen; W & N along US Hwy 101 to its junction with the Donkey Creek Rd (USFS Rd 22) & the point of beginning.

GMU 651-SATSOP (Grays Harbor, Mason & Thurston Cos.): Begin at the US Hwy 12 bridge on the Satsop River; upstream on the Satsop River to its junction with the W. Fork of the Satsop River to the Cougar Smith Rd; E on the Cougar Smith Rd to the Middle Satsop Rd; N & E on the Middle Satsop & Matlock-Deckerville Rds to the Town of Matlock; E on the Shelton-Matlock Rd (Co. Rd 9010) to its junction with US Hwy 101; S on US Hwy 101 to State Route 8; W on State Route 8 to US Hwy 12; W along US Hwy 12 to Satsop River & point of beginning.

GMU 652-PUYALLUP (Pierce & King Cos.): Begin at Redondo Junction on shore of Puget Sound & Redondo Wy S.; SE on Redondo Wy S. to Pacific Hwy S. (Old Hwy 99); S on Pacific Hwy S. to Auburn & State Hwy 18; E on State Hwy 18 to State Hwy 164; SE on State Hwy 164 to Enumclaw & State Hwy 410 (Chinook Pass Hwy); E on State Hwy 410 to the second set of Bonneville Power Transmission Lines near Mud Mtn. Dam Rd; SW on transmission lines to White River; NW along White River to Champion ownership line (along W line of Section 6, T19N, R7E); W & S along Champion ownership line to S. Prairie Creek (Section 14, T19N, R6E); S along S. Prairie Creek to intersection with Bonneville Power Line; SW on this transmission line to Puyallup River & Orville Rd E.; S on Orville Rd E. to State Hwy 161; down Mashel River to Nisqually River (Pierce-Thurston Co. line); NW along Nisqually River to Puget Sound; N along Nisqually Reach, Drayton Passage, Pitt Passage, including Anderson Island, McNeil Island & Ketron Island to Redondo & point of beginning, except PLWMA 401 (Champion).

GMU 653-WHITE RIVER (King & Pierce **Cos.):** Begin at the lookout at Grass Mtn. mainline (USFS Rd 7110) & the City of Tacoma Green River Watershed Bndry.; E on Green River Watershed Bndry. & USFS Trail 1172 to USFS Rd 7032; E along USFS Rd 7032 to USFS Rd 7030; SE along USFS Rd 7030 & USFS Rd 7036 and USFS Rd 7038; then on to Pacific Crest Trail (USFS 2000) at its closest point to Rd 7038 near Windy Gap N of Pyramid Peak; S on Pacific Crest Trail to Mt. Rainier Nat'l Park Bndry. at Chinook Pass; N & W on park bndry to the Carbon River; NW along the Carbon River to Bonneville Power Transmission Line; NE along transmission line to S. Prairie Creek; N along S. Prairie Creek to intersection with Champion

ownership line (Section 14, T19N, R6E); E & N along Champion ownership line to White River (along W line of Section 6, T19N, R7E); SE along White River to Bonneville Power Line on N. side of the river near Mud Mtn. Dam Rd; NE on transmission lines to State Hwy 410; E on State Hwy 410 to USFS Rd 7110; N on USFS Rd 7110 to City of Tacoma Green River Watershed & point of beginning, except PLWMA 401 (Champion).

**GMU 654-MASHEL (Pierce Co.):** Begin at the Bonneville Power Transmission Line at Puyallup River bridge on Orville Rd E.; NE on Bonneville Power Transmission Line to Carbon River; SE along Carbon River to W bndry of Mt. Rainier Nat'l Park; S on park bndry to Nisqually River; W on Nisqually River to mouth of Mashel River; up Mashel River to the Hwy 161 Bridge (Eatonville-LaGrande Rd); N on Hwy 161 through Eatonville to Orville Rd E (Kapowsin-Eatonville Rd); N on Orville Rd E. to Puyallup River bridge & point of beginning, except PLWMA 401 (Champion).

GMU 658-NORTH RIVER (Grays Harbor & Pacific Cos.): Begin at Pacific Ocean & S shore of Grays Harbor; E along S shore of Grays Harbor to Aberdeen & mouth of Chehalis River including Rennie Island; E along Chehalis River to US Hwy 101 bridge & US Hwy 101; S on US Hwy 101 to Raymond & Willapa River; W along Willapa River to Willapa Bay; W along Willapa Bay to Pacific Ocean; N along Pacific Ocean to S shore of Grays Harbor & pt. of beginning.

GMU 660-MINOT PEAK (Grays Harbor & Pacific Cos.): Begin at Aberdeen on US Hwy 12; E & S on US Hwy 12 to Oakville & Chehalis Indian Reservation Rd; S on Reservation Rd to S. Bank Rd; SE on S. Bank Rd to Garrard Creek Rd; SW on Garrard Creek Rd to Oakville Brook Rd; W on Oakville Brook Rd to N. River Valley Rd; W on Oakville Brook Rd to N. River Valley Rd; W on N. River Valley Rd to Smith Creek Rd; W on Smith Creek Rd to US Hwy 101; N on US Hwy 101 to Aberdeen & US Hwy 12 & point of beginning.

GMU 663-CAPITOL PEAK (Grays Harbor & Thurston Cos.): Begin at Elma on State Hwy 8; E on State Hwy 8 to US Hwy 101; E on US Hwy 101 to Delphi Rd SW; S on Delphi Rd SW to110th Ave; E on 110th Ave to Littlerock Rd; S on Littlerock Rd to US Hwy 12; NW on US Hwy 12 to Elma & State Hwy 8 & point of beginning.

**GMU 666-DESCHUTES (Thurston Co.):** Begin on US Hwy 101 at Mason-Thurston Co. line near Oyster Bay; along Thurston County line through Totten Inlet & Puget Sound to mouth of Nisqually River; SE on Nisqually River to Hwy 507; SW on Hwy 507 to Tenino; SW on Old Hwy 99 to I-5; W on Hwy 12 to Littlerock Rd; N on Littlerock Rd to 110th Ave; W on 110th Ave to Delphi Rd; N on Delphi Rd to US Hwy 101; NW on US Hwy 101 to Mason-Thurston Co. line at Oyster Bay & point of beginning. GMU 667-SKOOKUMCHUCK (Thurston & Lewis Cos.): Begin at Hwy 507 Bridge on Nisqually River; SE along Nisqually River to Alder Lake; SE along N shore of Alder Lake to Elbe & State Hwy 7; S on State Hwy 7 to Morton & State Hwy 508; W on State Hwy 508 to the Centralia Alpha Road; W and N on the Centralia-Alpha Road to Salzer Valley Road; W on Salzer Valley Road to Summa Street and Kresky Road; N on Kresky Road to Tower Street to State Highway 507; then W on State Highway 507, Cherry, Alder and Mellen Streets to Interstate 5; N on I-5 to Old Highway 99 (Pacific Highway Southwest); northeast on Old Highway 99 to Highway 507; NE on Highway 507; to the Nisqually River Bridge and the point of beginning.

GMU 672-FALL RIVER (Pacific, Lewis & Grays Harbor Cos.): Begin at Raymond & US Hwy 101; N on US Hwy 101 to Smith Creek Rd; NE on Smith Creek Rd to N. River Valley Rd; E on N. River Valley Rd to Oakville-Brook Rd; E on Oakville-Brook Rd to Garrard Creek Rd; S on Garrard Creek Rd to 720 Rd; SW on 720 Rd to 7800 Rd; W on 7800 Rd to the 7050 Rd and the 7040 Rd; E on the 7400 Rd to the 7000 Rd; S on 7000 Rd to Elk Creek Rd; E on Elk Creek Rd to Stevens Rd (Doty Rd); E on Stevens Rd to State Hwy 6; S, W & NW on State Hwy 6 to Raymond, US Hwy 101 & point of beginning.

GMU 673-WILLIAMS CREEK (Pacific Co.): Begin at Willapa Bay & mouth of Willapa River; SE along Willapa River to Raymond & State Hwy 6; SE on State Hwy 6 to Bonneville Powerline Rd; SW & S on Powerline Rd to Salmon Creek Rd; SW on Salmon Creek Rd to State Hwy 4; W on State Hwy 4 to US Hwy 101 at Johnson's Landing; W on US Hwy 101 at Johnson's Landing; W on US Hwy 101 to Naselle River Bridge & Naselle River; W along Naselle River to Willapa Bay; N along E shore of Willapa Bay to mouth of Willapa River & point of beginning.

GMU 681-BEAR RIVER (Pacific & Wahkiakum Cos.): Begin at Willapa Bay & mouth of Naselle River; SE along Naselle River to US Hwy 101 Bridge; E on US Hwy 101 to State Hwy 4; SE on State Hwy 4 to Deep River Bridge; S along Deep River to Columbia River; W along shore of Columbia River to mouth of Wallacut River; N along Wallacut River to US Hwy 101; NW on US Hwy 101 to alternative US Hwy 101; NW on US Hwy 101 to alternative US Hwy 101 to Bear River; W along Bear River to Willapa Bay; N along shore of Willapa Bay to mouth of Naselle River & point of beginning.

**GMU 684-LONG BEACH (Pacific Co.):** All of Long Beach Peninsula W of mouth of Bear River; S along Bear River to US Hwy 101; SW on US Hwy 101 to Alternate US Hwy 101; S & W on US Hwy 101 to Wallacut River; S along Wallacut River to Columbia River.

GMU 699-LONG ISLAND (Pacific Co.): All of Long Island.

# Access Stewardship Decal Posted Sites

An Access Stewardship Decal is required on sites where a "PARKING PERMIT Required Sign" has been posted. Vehicles parked at a signed-site must have an Access Stewardship Decal. A \$66 parking infraction will be given for parking at all signed sites without a decal.





# - Access Stewardship Decal -

The Department manages 800,000 acres of prime wildlife habitat and 600+ lake and river access sites across the state for your use and enjoyment. An **Access Stewardship Decal** from the Washington Department of Fish and Wildlife (\$10 or FREE with a hunting or fishing license) is required to park at our sites. Decal sales support upkeep of these areas, which are currently operating at 34% of the funding need. More information at www.wa.gov/wdfw/ or call a Fish and Wildlife office.

You can do more than hunt and fish on Department lands.

# Hunter Education Safety Classes - 2001

	пинен	Luu
Adams Count	t <b>y</b> (Area Code 509)	Aug 1
Feb TBA	Lind location TBA, call LeRoy	- 3
	Watson Jr. 677-3536	Aug <sup>2</sup>
Apr TBA	Othello location TBA, call	1.1.9
	Mike Mansfield 488-2562	Aug 2
May TBA	Othello location TBA, call	
	Mike Mansfield 488-2562	Clalla
Sep TBA	Lind location TBA, call LeRoy	Feb 1
	Watson Jr. 677-3536	гері
Sep TBA	Othello location TBA, call	
•	Mike Mansfield 488-2562	
Oct TBA	Othello location TBA, call	Mar 1
	Mike Mansfield 488-2562	
Asotin Count	<b>y</b> (Area Code 509)	
	Clarkston location TBA, call	Mar 1
	Dallas Hohnsbehn 758-7006	
Sep 4 (Start)	Clarkston location TBA, call	May <sup>-</sup>
	Dallas Hohnsbehn 758-7006	
Ponton Coun	ty (Area Code 509)	
Jon 22 (Stort)	Richland Community School,	Jun T
Jan 22 (Start)	call 942-7365	
Eab E (Start)		
Feb 5 (Start)	Kennewick VFW, register at	Aug T
	Hole In The Wall 783-1111	-
Feb 5 (Start)	Richland Community School,	
	call 942-7365	Clark
Mar TBA	Prosser High School, call	Winte
	Kitty Bridges 882-1455	vvinte
Mar 5 (Start)	Kennewick VFW, register at	
	Hole In The Wall 783-1111	<b>E</b> .1.4
Mar 12 (Start)	Richland Community School,	Feb 1
	call 942-7365	
Apr 21 (Start)	Kennewick PUD, register at	Mar 1
	Hole In The Wall 783-1111	
Apr 23 (Start)	Richland Community School,	Mar 1
	call 942-7365	
May 7 (Start)	Kennewick VFW, register at	
	Hole In The Wall 783-1111	Sprin
May 7 (Start)	Richland Community School,	
	call 942-7365	
Jul 9 (Start)	Kennewick VFW, register at	Jun 1
	Hole In The Wall 783-1111	
Jul 9 (Start)	Richland Community School,	
	call 942-7365	Aug 1
Aug 6 (Start)	Kennewick VFW, register at	
	Hole In The Wall 783-1111	
Aug 6 (Start)	Richland Community School,	Sep 6
	call 942-7365	
Sep TBA	Richland, Hanford Patrol	Fall
	Training Academy, call John	
	Gibbons 376-7092	Colu
Sep TBA	Prosser High School, call	No Cl
	Kitty Bridges 882-1455	
Sep 10 (Start)	Kennewick VFW, register at	Cowl
	Hole In The Wall 783-1111	Jan T
Sep 10 (Start)	Richland Community School,	
	call 942-7365	Feb T
Sep 22 (Start)	Kennewick PUD, register at	
	Hole In The Wall 783-1111	
Sep 24 (Start)	Richland Community School,	Mar T
	call 942-7365	
Chelan Count	ty (Area Code 509)	Mar T
	Leavenworth Fire Dept., call	
	Ray Boone 548-4206	
Mar 17 (Start)	Pioneer Middle School, call	Apr T
	Jim Bowen 662-1702	
Mar 26 (Start)	Chelan location TBA, call	
	Rick Hansen 682-5639	May 1
Jun 16 (Start)	Leavenworth Fire Dept., call	,
	Ray Boone 548-4206	May 1
Aug 4 (Start)	Leavenworth Fire Dept., call	
, lug + (Olari)	Ray Boone 548-4206	
		1

		~
Aug 13 (Start)	Cashmere location TBA, call Lawrence Rawls 782-4326	J
Aug 13 (Start)	Chelan location TBA, call Rick Hansen 682-5639	J
Aug 20 (Start)	Wenatchee location TBA, call Dave Bohr 662-3777	A
Clallam Coun	ty (Area Code 360)	
Feb TBA	Port Angeles location TBA,	A
	register at Pac-Nor Supplies 457-3215	
Mar TBA	Port Angeles location TBA,	C
	register at Pac- Nor Supplies 457-3215	N
Mar 12 (Start)	Forks location TBA, call	J
May TBA	Randy Mesenbrink 374-5718 Port Angeles location TBA,	J
Way TDA	register at Pac-Nor Supplies	
	457-3215	A
Jun TBA	Port Angeles location TBA, register at Pac-Nor Supplies	F
	457-3215	Ν
Aug TBA	Port Angeles location TBA,	J
	register at Pac-Nor Supplies 457-3215	J
Clark County	(Area Code 360)	J
Winter	Location TBA, call Evergreen	J
	Community Education	Ŭ
Feb 12 (Start)	604-4082 Camas Sports Center, call	F
1 00 12 (Otari)	Rodney Sanford 834-4462	J
Mar 1 (Start)	Vancouver/Salmon Creek	Ν
Mar 19 (Start)	American Legion call 573-2331 Vancouver location TBA, sign	
	up in person at Vancouver	A
Spring	WDFW office Location TBA, call Evergreen	J
Spring	Community Education	J
	604-4082	J
Jun 11 (Start)	Vancouver location TBA, sign up in person at Vancouver	J
	WDFW office	A
Aug 13 (Start)	Vancouver location TBA, sign	
	up in person at Vancouver WDFW office	S
Sep 6 (Start)	Vancouver/Salmon Creek	c
Fall	American Legion, call 573-2331 Location TBA, call Evergreen	
raii	Community Education 604-4082	Ν
Columbia Cou No Classes Sc	unty (Area Code 509)	A
	ty (Area Code 360)	Ģ
Jan TBA	Location TBA, call Carl Crab	Ν
Feb TBA	274-8613 Bob's Sporting Goods, call	
I CO I DA	Harold Costa 425-9648 or	G J
	Ron Pease 578-0841	
Mar TBA	Location TBA, call Carl Crab 274-8613	F
Mar TBA	Bob's Sporting Goods, call	
	Harold Costa 425-9648 or	F
Apr TBA	Ron Pease 578-0841 Bob's Sporting Goods, call	Ν
	Harold Costa 425-9648 or	
May TRA	Ron Pease 578-0841	٨
May TBA	Location TBA, call Carl Crab 274-8613	Ν
May TBA	Bob's Sporting Goods, call	
	Harold Costa 425-9648 or Ron Pease 578-0841	Ν
	1011 6056 570-0041	L

es - 200°	
Jun TBA	Location TBA, call Carl Crab 274-8613
Jun TBA	Bob's Sporting Goods, call Harold Costa 425-9648 or Ron Pease 578-0841
Aug TBA	Location TBA, call Carl Crab 274-8613
Aug TBA	Bob's Sporting Goods, call Harold Costa 425-9648 or Ron Pease 578-0841
Douglas Cour	nty (Area Code 509)
Mar 12 (Start)	Sterling Middle School, call Jeff Bull 884-1066
Jun 11 (Start)	Sterling Middle School, call Jeff Bull 884-1066
Jun 11 (Start)	Hwy 173, Bridgeport, call Earnest Winn 686-4181
Aug 6 (Start)	Sterling Middle School, call Jeff Bull 884-1066
Ferry County	(Area Code 509)
Mar 5 (Start)	Location TBA, call Anna Weaver 779-4390
Jun 11 (Start)	Location TBA, call Anna Weaver 779-4390
Jun 14 (Start)	Inchelium School, call Rick Desautel 634-2128
Jul 12-13	Keller location TBA, call Rick Desautel 634-2128
	nty (Area Code 509)
Jan 22 (Start)	
	Sporting Goods 547-9084
Mar 5 (Start)	Port of Pasco, call Phil's Sporting Goods 547-9084
Apr 16 (Start)	Port of Pasco, call Phil's Sporting Goods 547-9084
Jun TBA	Connell location TBA, call Chris Cerna 234-0408
Jun 18 (Start)	Port of Pasco, call Phil's Sporting Goods 547-9084
Jul 16 (Start)	Port of Pasco, call Phil's Sporting Goods 547-9084
Aug 13 (Start)	Port of Pasco, call Phil's Sporting Goods 547-9084
Sep 10 (Start) Oct 8 (Start)	Port of Pasco, call Phil's Sporting Goods 547-9084 Port of Pasco, call Phil's
. ,	Sporting Goods 547-9084 Port of Pasco, call Phil's
	Sporting Goods 547-9084
Aug TBA	Bailie Youth Ranch, call Craig Lewis 269-4211
Mid May (Start	ty (Area Code 509) )Pomeroy High School, call Jim Nelson 843-3921
Grant County Jan 15 (Start)	(Area Code 509) Moses Lake Fire Station, call Mat Morice 765-5105
Feb TBA	Location TBA, call Jim Krautscheid (785-4795) or
Feb 12 (Start)	
Mar TBA	Mat Morice 765-5105 Grand Coulee location TBA,
Mar TBA	call Paul Allinson 633-3159 Wilson Creek location TBA,
Mar 12 (Start)	call Chuck Ray 345-2550 Ephrata location TBA, call WDFW 754-4624
May TBA	Moses Lake location TBA, call Jerry Moncada 766-1505
l	

May 14 (Start)	Ephrata location TBA, call WDFW 754-4624	Sep TBA	Duckabush Fire Hall, call Donald Braley 796-4957	Aug 15 (Start)	Issaquah Sportsmen Club, register at Buffalo Bill's/
Aug TBA	Coulee city location TBA, call Paul Allinson 633-3159	King County Feb 7 (Start)	(Area Codes 206, 253, 425) Issaquah Sportsmen Club,	Aug 30 (Start)	Issaquah, (425) 392-0228 Interlake Sporting Association,
Aug 13 (Start)	Ephrata location TBA, call WDFW 754-4624		register at Buffalo Bill's/ Issaguah (425) 392-0228		contact Carnel Hagen, (425) 827-3563
,	Moses Lake Fire Station, call Mat Morice 765-5105	Feb 8 (Start)	Interlake Sporting Association, contact Carnel Hagen	Sep TBA	Renton Fish & Game Club, 17500 SE 144th, call (425) 226-1563
Sep TBA	Location TBA, call Jim Krautscheid 785-4795 or Steve Evens 785-4701	Feb 23 (Start)	(425) 827-3563 Seattle, Roger Dahl Rifle Training Range, call Fred Burr	Sep 4 (Start)	Seattle, Roger Dahl Rifle Training Range, call Fred Burr
Sep TBA	Ephrata location TBA, call W.D.F.W., 754-4624	Mar TBA	206-935-4883 Renton Fish & Game Club,	Sep 5 (Start)	206-935-4883 Issaquah Sportsmen Club,
Late Sep	Moses Lake location TBA, call Darwin Hendrickson		17500 SE 144th, call (425) 226-1563	Sep 17-22	register at Buffalo Bill's/ Issaquah, (425) 392-0228 Enumclaw, Flint Tip Archers,
For 2002	766-6345	Mar 7-9	Ravensdale, Cascade R & P, call Jeff Lafferty (425) 413-0722	•	call John Griffin, Jr., (360) 829-5307
	Moses Lake Fire Station, call	Mar 21-23	Ravensdale, Cascade R & P, call lke Keating (253) 631-0914	Oct 1-6	Enumclaw, Flint Tip Archers, call John Griffin, Jr.,
Feb 11 (Start)	Mat Morice 765-5105 Moses Lake Fire Station, call	Apr TBA	Snoqualmie Valley Rifle Club, call Charles Bond		(360) 829-5307
Aug 26 (Start)	Mat Morice 765-5105 Moses Lake Fire Station, call Mat Morice 765-5105	Apr 24-27	(425) 222-7872 Ravensdale, Cascade R & P,	Mar 19-24	(Area Codes 206, 360) Port Orchard location TBA, call Steve Dole 871-9651 or
<b>Grays Harbo</b> i Apr TBA	<b>County</b> (Area Code 360) Location TBA, call Jim Smith	May TBA	call Lyle Lewis (425) 432-0366 Renton Fish & Game Club, 17500 SE 144th, call	Apr 3 (Start)	Bob Gaston 871-7009 Port Orchard Eagles, call Bob Steinmetz (360) 874-9778
	249-5439 or Arnie Iverson 249-3218	May 2 (Start)	(425) 226-1563 Issaquah Sportsmen Club,	Apr 9-14	Bremerton Trap & Skeet Club,
May TBA	Location TBA, call Gary DeMoss 495-3763	,	register at Buffalo Bill's/ Issaquah (425) 392-0228	A	call Jim Goodman (360) 377-9595
Jun TBA	Location TBA, call Jim Smith 249-5439 or Arnie Iverson	May 9 (Start)	Vashon Island Sportsman's Club, call Robert Stougard	Apr 30 (Start)	Bainbridge Island Sportsman's Club, call Glenn Heisler (206) 842-0282
Jul TBA	249-3218 Location TBA, call Jim Smith	May14-17	463-2302 Ravensdale, Cascade R & P,	May14-19	Port Orchard location TBA, call Steve Dole 871-9651 or
	249-5439 or Arnie Iverson 249-3218	Jun TBA	call Jeff Lafferty (425) 413-0722 Snoqualmie Valley Rifle Club,	May 14 (Start)	Bob Gaston 871-7009 Bremerton Trap & Skeet Club,
Aug TBA	Location TBA, call Gary DeMoss 495-3763		call Charles Bond (425) 222-7872	Jun 4 (Start)	call Paul Sims, 275-5953 Bainbridge Island
Aug TBA	Location TBA, call Jim Smith 249-5439 or Arnie Iverson	Jun 5-8	Ravensdale, Cascade R & P, call lke Keating (253) 631-0914	()	Sportsman's Club, call Glenn Heisler (206) 842-0282
Aug 13 (Start)	249-3218 Westport VFW, call Shirley	Jun 13 (Start)	Issaquah Sportsmen Club, register at Buffalo Bill's/	Jun 11-16	Bremerton Trap & Skeet Club, call Jim Goodman
,	Wilbert 268-1325 Pacific Beach Fire Hall, call	Jun 19-23	Issaquah (425) 392-0228 Ravensdale, Cascade R & P,	Aug 6 (Start)	(360) 377-9595 Bainbridge Island
	Jared Eison 276-8117	Jul TBA	call Lyle Lewis (425) 432-0366 Renton Fish & Game Club,	Aug 0 (Start)	Sportsman's Club, call Glenn
Sep TBA	Location TBA, call Gary DeMoss 495-3763		17500 SE 144th, call (425) 226-1563	Aug 13-18	Heisler (206) 842-0282 Bremerton Trap & Skeet Club,
Sep 10 (Start)	Westport VFW, call Shirley Wilbert 268-1325	Jul 10 (Start)	Interlake Sporting Association,		call Jim Goodman (360) 377-9595
Sep 15 (Start)	Pacific Beach Fire Hall, call Jared Eison 276-8117		contact Carnel Hagen (425) 827-3563	Aug 20-25	Port Orchard location TBA, call Steve Dole 871-9651 or
Sep 30 (Start)	Pacific Beach Fire Hall, call Jared Eison 276-8117	Jul 10-13	Ravensdale, Cascade R & P, call Jeff Lafferty (425) 413-0722	Aug 20 (Start)	Bob Gaston 871-7009 Bremerton Trap & Skeet Club,
	y (Area Code 360)	Jul 11 (Start)	Issaquah Sportsmen Club, register at Buffalo Bill's/	Sep 4 (Start)	call Paul Sims, 275-5953 Port Orchard Eagles, call Bob
Apr TBA	N. Whidbey Sportsmen, call Ace Hardware to register	Jul 16-21	Issaquah (425) 392-0228 Enumclaw, Flint Tip Archers, call	,	Steinmetz (360) 874-9778 Bainbridge Island
Jul TBA	679-3533 N. Whidbey Sportsmen, call	Jul 24-27	John Griffin, Jr. (360) 829-5307 Ravensdale, Cascade R & P,		Sportsman's Club, call Glenn Heisler (206) 842-0282
	Ace Hardware to register 679-3533	Aug TBA	call Ike Keating (253) 631-0914 Snogualmie Valley Rifle Club,		y (Area Code 509)
Sep TBA	N. Whidbey Sportsmen, call Ace Hardware to register	Aug I DA	call Charles Bond	Apr TBA	Location TBA, register in person, Kittitas Trading
	679-3533	Aug TBA	(425) 222-7872 Renton Fish & Game Club,	Apr 2 (Start)	Company in Ellensburg Cle Elum Forest Service, call
Jefferson Co Feb 14-24	unty (Area Code 360) Location TBA, call Riley		17500 SE 144th, call (425) 226-1563	Jun TBA	Mark Bennett 674-7512 Location TBA, register in
Mar TBA	Brazil, 732-4003 Duckabush Fire Hall, call	Aug 6 (Start)	Interlake Sporting Association, contact Carnel Hagen (425)		person, Kittitas Trading Company in Ellensburg
May 2-12	Donald Braley 796-4957 Location TBA, call Riley Brazil	Aug 6-11	827-3563 Enumclaw, Flint Tip Archers, call	Jul TBA	Location TBA, register in person, Kittitas Trading
Aug 1-11	732-4003 Location TBA, call Riley Brazil 732-4003	Aug 7-10	John Griffin, Jr., (360) 829-5307 Ravensdale, Cascade R & P, call Lyle Lewis (425) 432-0366	Jul 23 (Start)	Company in Ellensburg Cle Elum Forest Service, call Mark Bennett 674-7512
		I	,		

Sep 10 (Start)	Cle Elum Forest Service, call	Fall TBA	Twisp location TBA, call Don
Klickitat Cour	Mark Bennett 674-7512 hty (Area Code 509)		Nightengale 997-3163 Tonasket Gun Club, call Lloyd
Mar TBA	Goldendale location TBA, call	FallTBA	Caton, 486-4154 or Rick Lind
	Jodery Goble, 773-6153		486-2052
Apr TBA	Bickleton location TBA, call	Pacific Count	v (Area Code 360)
	Jodery Goble, 773-6153	Jun 11-14	Long Beach Fire Hall, call
Jun 28-30	Goldendale High School, call	• • • • • •	Flint Wright 642-2911
	Terry Nickels 773-3350 or	Jun 19-21	Raymond VFW, call Rich
	Robert Wing 773-4674		Pearson, 875-6636 or Bill
Aug TBA	Glenwood School, call Harold Cole, Jr. 364-3489		Wilson 942-2950
Sep 6 (Start)	White Salmon location TBA,	Aug14-16	Raymond VFW, call Rich
	call Bill Clack 493-1782		Pearson 875-6636 or Bill
Lewis County	(Area Code 360)	-	Wilson 942-2950
Mar 6 (Start)	Winlock, St. Urban Grange,		County (Area Code 509)
. ,	call Cliff Allen 785-3515	Apr 9-14	Kalispel location TBA, call Tom Watson 447-3462 or C.
Mar 20-24	Morton location TBA, call Earl		Nenena 445-1147, ext 24
	Cooper 496-5698	Jul 9-14	Kalispel location TBA, call
Apr 2 (Start)	Centralia Rifle Club, Fort Borst Park, call Bob		Tom Watson 447-3462 or C.
	Fahnestock 736-9503		Nenena 445-1147, ext 24
Apr 10-14	Mossyrock location TBA, call	Aug 13-18	Kalispel location TBA, call
	Earl Cooper 496-5698		Tom Watson 447-3462 or C.
Apr 24-28	Morton location TBA, call Earl	_	Nenena 445-1147, ext 24
	Cooper 496-5698		(Area Code 253)
May15-19	Morton location TBA, call Earl	Jan ZT (Start) /	Alder Community Center, call Paul Rehse, (360) 569-2504
Aug 1 2	Cooper 496-5698	Feb 11 (Start)	Puyallup, Paul Bunyon Rifle &
Aug 1-3	Pe Ell location TBA, call Roger Currier 291-3907		Sportsmen's Club, call 847-7893
Aug 7-11	Onalaska School, call John	Mar TBA (Start)	Puyallup, Paul Bunyon Rifle &
7.0g 1 11	Jacoby 985-2951	, ,	Sportsmen's Club, call 847-7893
Aug 14 (Start)	Winlock, St. Urban Grange, call	Mar 18 (Start)	Alder Community Center, call
	Richard Anderson 785-3573		Paul Rehse (360) 569-2504
Aug 20 (Start)	Centralia Rifle Club, Fort	Apr TBA	Gig Harbor, Pt. Fosdick Fire
	Borst Park, call Bob Fahnestock 736-9503		Station, call Gary Horn 265-2423
Sep 4 (Start)	Centralia Rifle Club, Fort	Apr TBA	Gig Harbor Sportsmen's Club,
	Borst Park, call Bob	Apr 12/1	call Robert Elliott 857-5264
	Fahnestock 736-9503	Apr TBA (Start)	Puyallup, Paul Bunyon Rifle &
Lincoln Coun	ty (Area Code 509)		Sportsmen's Club, call 847-7893
Feb TBA	Davenport location TBA, call	Apr 23 (Start)	Tacoma Sportsmen's Club,
	Jack McCalmant 725-8308		call clubhouse 537-6151
Feb TBA	Odessa location TBA, call Tim	May IBA (Start)	Puyallup, Paul Bunyon Rifle &
Sont 10 (Start)	Iksic 982-2236 Sprague School, call Gale	May 14 (Start)	Sportsmen's Club, call 847-7893 Tacoma Sportsmen's Club,
Sept TO (Start)	Palmer 257-2634	May 14 (Start)	call clubhouse 537-6151
Mason County	y (Area Code 360)	Jun TBA	Gig Harbor Sportsmen's Club,
Mar 9 (Start)	Shelton Rifle & Pistol Club, call		call Robert Elliott
	Steve Mutoli (360) 426-6869		857-5264
May 4 (Start)	Shelton Rifle & Pistol Club, call	Jun TBA	Gig Harbor, Pt. Fosdick Fire
	Steve Mutoli (360) 426-6869		Station, call Gary Horn
Jul 9 (Start)	Shelton Rifle & Pistol Club, call	Ium TDA (Ctort)	265-2423
Aug 6 (Start)	Steve Mutoli (360) 426-6869 Shelton Rifle & Pistol Club, call	JUIT I DA (SIAIT)	Alder Community Center, call Paul Rehse (360) 569-2504
Aug 0 (Start)	Steve Mutoli (360) 426-6869	Jun TBA (Start)	Puyallup, Paul Bunyon Rifle &
Sep 21 (Start)	Shelton Rifle & Pistol Club, call	our i bi (our)	Sportsmen's Club, call 847-7893
	Steve Mutoli (360) 426-6869	Jun 18 (Start)	Tacoma Sportsmen's Club,
Okanogan Co	unty (Area Code 509)	. ,	call clubhouse 537-6151
	Riverside Sportsmen Assn, call	Jul TBA (Start)	Puyallup, Paul Bunyon Rifle &
	Dave's Gun & Pawn 826-0544		Sportsmen's Club, call
Spring	Twisp location TBA, call		847-7893 Cia Harbar Sportsmon's Club
	Roger Townsend 997-8140 Okanogan location TBA, call	Jul TBA	Gig Harbor Sportsmen's Club, call Robert Elliott 857-5264
May TBA	Loren or Norma Holthaus	Jul 16 (Start)	Tacoma Sportsmen's Club,
	422-0307		call clubhouse 537-6151
May 14 (Start)	Riverside Sportsmen Assn, call	Jul 16 (Start)	Ft. Lewis Adventure Center,
	Dave's Gun & Pawn 826-0544	. ,	call Dave Pedroza 967-5415
Jul 16 (Start)	Riverside Sportsmen Assn, call	Aug TBA	Gig Harbor, Pt. Fosdick Fire
	Dave's Gun & Pawn 826-0544		Station, call Gary Horn
Aug TBA	Okanogan location TBA, call Loren or Norma Holthaus	Aug 13 (Start)	265-2423 Tacoma Sportsmen's Club,
	422-0307	ruy 13 (Start)	call clubhouse 537-6151

location TBA, call Don	Aug 13 (Start)	Ft. Lewis Adventure Center,
engale 997-3163 ket Gun Club, call Lloyd	Sep 4 (Start)	call Dave Pedroza 967-5415 Ft. Lewis Adventure Center,
, 486-4154 or Rick Lind		call Dave Pedroza 967-5415
052	Sep 16 (Start)	Alder Community Center, call
a Code 360)		Paul Rehse (360) 569-2504
Beach Fire Hall, call Vright 642-2911		Inty (Area Code 360) Friday Harbor, location TBA,
ond VFW, call Rich	1 eb 20 (Start)	call Ken Keithcart 378-5597
on, 875-6636 or Bill	Aug TBA	Orcas Island Sportsmen's
n 942-2950		Club, call Roger Congdon
ond VFW, call Rich on 875-6636 or Bill	Aug13-18	376-2710 Lopez Village, call either Roy
n 942-2950	Aug 15-10	Moore 468-2718 or Rich King
(Area Code 509)		468-3479
el location TBA, call	Sep 24 (Start)	Friday Harbor location TBA,
Vatson 447-3462 or C. na 445-1147, ext 24	Skagit County	call Larry Hamilton 378-4588 (Area Code 360)
el location TBA, call	Jan TBA	Mount Vernon/Burlington area
Vatson 447-3462 or C.		locations TBA, call Bobby
na 445-1147, ext 24	lon 15	Beddome 336-5039
el location TBA, call Vatson 447-3462 or C.	Jan 15	Anacortes Parks & Recre- ation, call Al or Judy Littlefield
na 445-1147, ext 24		293-7356
Code 253)	Mar TBA	Mount Vernon/Burlington area
Community Center, call		locations TBA, call Bobby
Rehse, (360) 569-2504 up, Paul Bunyon Rifle &	Mar 19	Beddome 336-5039 Anacortes Parks & Recre-
men's Club, call 847-7893		ation, call Al or Judy Littlefield
up, Paul Bunyon Rifle &		293-7356
men's Club, call 847-7893	Apr TBA	Burlington, Moose Club, call Gary Falkner 293-2820
Community Center, call Rehse (360) 569-2504	May TBA	Mount Vernon/Burlington area
arbor, Pt. Fosdick Fire	,	locations TBA, call Bobby
n, call Gary Horn	May 10 (Start)	Beddome 336-5039
2423 arkan Crantoman'a Club	May TO (Start)	Location TBA, call Priceless Sporting Goods 855-1251
arbor Sportsmen's Club, obert Elliott 857-5264	Aug TBA	Mount Vernon/Burlington area
up, Paul Bunyon Rifle &	-	locations TBA, call Bobby
men's Club, call 847-7893	Aver 4C (Chart)	Beddome 336-5039
na Sportsmen's Club,	Aug 16 (Start)	Location TBA, call Priceless Sporting Goods 855-1251
ubhouse  537-6151 up, Paul Bunyon Rifle &	Sep TBA	Concrete High School, call
men's Club, call 847-7893		William Newby 873-2195
na Sportsmen's Club,	Sep TBA	Burlington, Moose Club, call Gary Falkner 293-2820
ubhouse 537-6151 arbor Sportemon's Club	Skamania Co	unty (Area Code 509)
arbor Sportsmen's Club, obert Elliott	No Classes Sc	•
264		ounty (Area Codes 206, 425)
arbor, Pt. Fosdick Fire	Jan 15 (Start)	Everett, call SAMS Gun Shop
n, call Gary Horn 423	lan 18 (Start)	(425) 348-3006 Granite Falls Sportsman's Club,
Community Center, call	Jan 18 (Start)	call Mike Elke (425) 355-2235
Rehse (360) 569-2504	Jan 22 (Start)	Marysville, call Liberty
up, Paul Bunyon Rifle &		Outfitters (425) 304-3449
men's Club, call 847-7893 na Sportsmen's Club,	Feb 5 (Start)	Marysville, call Liberty Outfitters (425) 304-3449
ubhouse 537-6151	Feb 13 (Start)	Machias Range, Seattle Rifle/
lup, Paul Bunyon Rifle &	(,	Pistol Assn, call Dick Abbey
smen's Club, call 893		(206) 542-2792
arbor Sportsmen's Club,	Mar 5 (Start)	Everett, call SAMS Gun Shop (425) 348-3006
obert Elliott 857-5264	Mar 13 (Start)	Lynnwood Recreation Center,
na Sportsmen's Club,		call (425) 771-4030
ubhouse 537-6151 wis Adventure Center,	Mar 15 (Start)	Granite Falls Sportsman's Club,
ave Pedroza 967-5415	Apr 10 (Start)	call Mike Elke (425) 355-2235 Lynnwood Recreation Center,
arbor, Pt. Fosdick Fire	F. 12 (0.0.1)	call (425) 771-4030
n, call Gary Horn	Apr 16 (Start)	Marysville, call Liberty
423 na Sportsmen's Club,	May 7 (Start)	Outfitters (425) 304-3449 Everett, call SAMS Gun Shop
ubhouse 537-6151	May / (Start)	(425) 348-3006
		· · ·

May 22 (Start)	) Machias Range, Seattle Rifle/ Pistol Assn, call Dick Abbey	Mar 20 (Start)	Sharp Shooting Range, call 535-4444
Jun 11 (Start)	(206) 542-2792 Granite Falls Sportsman's Club, call Mike Elke (425) 355-2235	Apr TBA	Greenacres, Spokane Gun Club, call Larry Stansbury 924-4726
Jun 18 (Start)		Apr 9-14	Spokane, Inland Northwest Wildlife Council, 487-8552
Jul 11 (Start)	(425) 348-3006 Kenmore Gun Range, Wildlife	May TBA	Greenacres, Spokane Gun Club, call Larry Stansbury
Jul 16 (Start)	Committee of WA, call (425) 481-8686 Marysville, call Liberty	May 7-12	924-4726 Spokane, Inland Northwest Wildlife Council, 487-8552
Jul 16 (Start)	Outfitters (425) 304-3449 Sultan, Fern Bluff Grange, call	May 22 (Start)	Sharp Shooting Range, call 535-4444
	Liberty Outfitters (425) 304-3449	Jun TBA	Riverside location TBA, call Ray Taylor 292-8171
Jul 18 (Start)	Kenmore Gun Range, Wildlife Committee of WA, call	Jun TBA	Deer Park location TBA, call Gary Dougherty 276-6752
Jul 25 (Start)	(425) 481-8686 Kenmore Gun Range, Wildlife	Jun TBA	Greenacres, Spokane Gun Club, call Larry Stansbury
	Committee of WA, call (425) 481-8686	Jun 11-16	924-4726 Spokane, Inland Northwest
Aug 1(Start)	Kenmore Gun Range, Wildlife		Wildlife Council 487-8552 Spangle Gun Club, call Tom
Aver Q (Ctart)	Committee of WA, call (425) 481-8686	Jun 18 (Start)	Higgins 327-7896
Aug 8 (Start)	Kenmore Gun Range, Wildlife Committee of WA, call	Jul TBA	Deer Park location TBA, call Gary Dougherty 276-6752
Aug 13 (Start)	(425) 481-8686 Sultan, Fern Bluff Grange, call	JulTBA	Spangle Fire Station, call Roger Horton 624-9946
	SAMS Gun Shop (425) 348-3006	JulTBA	Greenacres, Spokane Gun Club, call Larry Stansbury
Aug 15 (Start)	Kenmore Gun Range, Wildlife Committee of WA, call	Jul 9-14	924-4726 Spokane, Inland Northwest
Aug 20 (Start)	(425) 481-8686 Everett, call SAMS Gun Shop	Jul 10 (Start)	Wildlife Council 487-8552 Medical Lake, Lone Pine
Aug 22 (Start	(425) 348-3006 ) Kenmore Gun Range, Wildlife		Range, call Jack Dolan 299-5419
	Committee of WA, call (425) 481-8686	Jul 24 (Start)	Sharp Shooting Range, call 535-4444
Aug 25-26	Marysville Rifle Club, call Rodney Moore (360) 652-8321	Aug TBA	Greenacres, Spokane Gun Club, call Larry Stansbury
Sep 11 (Start)	Lynnwood Recreation Center, call (425) 771-4030	Aug13-14	924-4726 Spokane, Inland Northwest
Sep15-16	Stanwood, Twin City Sportsman's Club, call Rodney	Aug 14 (Start)	Wildlife Council 487-8552
Son 17 (Start)	Moore (360) 652-8321	Sep10-15	535-4444 Spokane, Inland Northwest
,	Marysville, call Liberty Outfitters (425) 304-3449		Wildlife Council 487-8552 Cheney, Spokane County
,	Sultan Fern Bluff Grange, call (425) 304-3449		Firehouse #3, call Harry Meverden 235-5212
NOV 21 (Start)	Kenmore Gun Range, Wildlife Committee of WA, call	Sep 17 (Start)	Spangle Gun Club, call Tom Higgins, 327-7896
Dec 3 (Start)	(425) 481-8686 Marysville, call Liberty	Oct 16 (Start)	
Spokane Cou	Outfitters (425) 304-3449 Inty (Area Code 509)	Stevens Cour	1535-4444 hty (Area Code 509)
Feb TBA	Greenacres, Spokane Gun Club, call LarryStansbury	Mar TBA	Kettle Falls location TBA, call Jerry Cline 684-4392
Feb TBA	924-4726 Spokane County Fire District	Mid-Mar	Addy, location TBA, call Marvin Sandow 935-4148
Feb 5 (Start)	#3, call 235-4061 Spokane, White's Outdoor,	Apr 16 (Start)	Colville VFW Building, register, Clark's All Sports in Colville
	call Sharp Shooter 535-4444	May 14 (Start)	Colville VFW Building, register Clark's All Sports in Colville
Mar TBA	Cheney location TBA, call Franklin Betz 235-5496 or	Mid-Aug	Addy, location TBA, call
Mar TBA	Chuck Kriegh 235-6943 Greenacres, Spokane Gun	Sep TBA	Marvin Sandow 935-4148 Kettle Falls location TBA, call
	Club, call Larry Stansbury 924-4726	Mid-Sep	Jerry Cline 684-4392 Addy, location TBA, call
Mar TBA	Spokane Falls Community College, call Dan Bivens	Sep 17 (Start)	Marvin Sandow 935-4148 Colville VFW Building, register
	533-3167		Clark's All Sports in Colville

<b>Thurston Cou</b> Feb TBA	Inty (Area Code 360) Evergreen Gun Club, call Tom			
Mar TBA	Brown 902-8115 Evergreen Gun Club, call Tom			
Mar 12 (Start)	Brown 902-8115 Olympia, register in person at Pop's Auto Body on Martin Way			
Apr 2 (Start)	Ron's Auto Body on Martin Way Littlerock location TBA, sign up at the Tumwater Sports			
Apr 16 (Start)	Olympia, register in person at Ron's Auto Body on Martin Way			
May TBA	Evergreen Gun Club, call Tom Brown 902-8115			
May 7 (Start)	Olympia, register in person at Ron's Auto Body on Martin Way			
May 14, 16, 18, 19, 21,	Tom Brown 360-902-8115			
23, 25 Jun 4 (Start)	Littlerock location TBA, sign			
Aug 6 (Start)	up at the Tumwater Sports Tenino location TBA, sign up			
Aug 13 (Start)	at theTumwater Sports Olympia, register in person at Ron's Auto Body on Martin Way			
Aug 20, 21, 22, 23, 24	Tom Brown 360-902-8115			
	Olympia, register in person at Ron's Auto Body on Martin Way			
Wahkiakum C Sep 20-22	<b>County</b> (Area Code 360) Puget Island, Norse Hall, call Olaf Thomason 849-4130			
Walla Walla C Mar 5 (Start)	<b>Sounty</b> (Area Code 509) Washington State Peniten- tiary, callRichard Mason			
Apr 2 (Start)	529-4075 Waitsburg Gun Club, call Dick Largent 337-6224			
Apr 10 (Start)	Walla Walla High School, call Gerald Taylor 525-0147			
Jul 16 (Start)	Washington State Peniten- tiary, call Richard Mason			
Sep 4 (Start)	529-4075 Walla Walla High School, call Gerald Taylor 525-0147			
Sep 25 (Start)				
Whatcom Cou Mar TBA	unty (Area Code 360) Sumas location TBA, call Ace			
Apr TBA	Hardware & Sports 354-2291 Bellingham Wal-Mart, call Carol Fletcher 647-1400			
Aug 18 (Start)				
Sep TBA	Sumas location TBA, call Ace Hardware & Sports 354-2291			
Sep TBA	Bellingham Wal-Mart, call Carol Fletcher 647-1400			
Oct TBA	Bellingham Wal-Mart, call Carol Fletcher 647-1400			
Whitman County (Area Code 509)				
Jan 22 (Start)	Colfax, Public Works Building, call Skip or Holly Tate			
Mar TBA	397-3993 Pullman location TBA, call			
Mar 12 (Start)	Joe Ford 334-7665 Colfax, Public Works Building, call County Extension Office			
Jul TBA	397-6290 Pullman location TBA, call			
	Joe Ford, 334-7665			
Jul 9 - 14	St John Gun Club, call John Blumenshein 648-3791			

Sep TBA	LaCrosse location TBA, call Dallas Filan 549-3303	
Sep TBA	Pullman location TBA, call Joe Ford 334-7665	
Sep TBA	Pullman, Moose Lodge, call Mark George 334-7959 or Sam Dietz 332-2134	E a A
Sept 10 (Start)	Colfax, WSU Co-Op Exten- sion, call 397-6290	ہ ۷ E
Sep 17 (Start)	Garfield Middle School, call Bruce Grass 635-1133	A   r
Nov 5 (Start)	Colfax, Public Works Building, call Skip or Holly Tate 397-3993	r s E
Yakima Count	t <b>y</b> (Area Code 509)	(
Winter	Ahtanum Fire Station, Yakima, call Jim Walkenhauer 966-7647	r r t
Mar TBA	Yakima location TBA, call Byron Kent 848-2537	<b>C</b>
Apr TBA	Yakima location TBA, call Byron Kent 848-2537	Ā
May TBA	Pomona Gun Club, register in person at Shooter Supply	
May TBA	Naches location TBA, call Chuck Ray 754-4624	1 /
May 15 (Start)	Sunnyside Law & Justice Center, call 837-2120	
May 15	Lewis & Clark Middle School, call Chuck Dunham 966-4298	Ν
Jun TBA	Yakima location TBA, call Byron Kent 848-2537	J
Jun TBA	Pomona Gun Club, register in person at Shooter Supply	
Aug TBA	Yakima location TBA, call Byron Kent 848-2537	J
Aug TBA	Selah, Pomona Gun Club, call Dr. Karl Markin 697-3913/ Rollie Taylor 697-8094	A
May TBA	Pomona Gun Club, register in person at Shooter Supply	ł
Sep TBA	Yakima location TBA, call Byron Kent 848-2537	5
Sep TBA	Yakima location TBA, call Byron Kent 848-2537	J
Sep 4 (Start)	Sunnyside Law & Justice Center, call 837-2120	
Sep 19	Lewis & Clark Middle School, call Chuck Dunham 966-4298	

### Bowhunter Education Courses-2001

Bowhunter education is a partnership agreement among the Department of Fish and Wildlife, Washington State Archery Association, the Traditional Bowhunters of Washington and the Washington State Bowhunters.

Although bowhunter education training is not required in Washington, it is increasingly required by other states. All courses meet standards of the International Bowhunter Education Program.

(Reminder: Bowhunter education classes do not meet the Washington training requirement to purchase a hunting license for firsttime hunters born after January 1, 1972.)

	<b>3</b> · · · · ·			
Clallam County (Area Code 360)				
Apr TBA	Location TBA, call Frank			
	Rohrer 681-4479			
Aug TBA	Location TBA, call Frank			
	Rohrer 681-4479			
King County				

#### King County Apr 11-14 Issaquah Sportsman's Club, call Alan Jones (425) 883-0405 May 8-10 Enumclaw, Flint Tip Archery Club, call Rick Reimann, (253) 862-9102 Issaquah Sportsman's Club, Jun 6 - 9 call Alan Jones (425) 883-0405 Jul 24-26 Enumclaw, Flint Tip Archery Club, call Butch Loney, (253) 862-9160 Aug 20-25 Issaquah Sportsman's Club, call Alan Jones (425) 883-0405 Kitsap County Aug 11 (Start) Kitsap Bow Hunters, call Charlie Gischer (360) 479-4046 Snohomish County Jun 11 (Start) Granite Falls Sportsman's

Club, call Mike Elke, (425) 355-2235 (NOTE: This is a combination class with the basic hunter education program.)

# **Duplicate Hunter Education Cards**

Duplicate hunter education training certificates are available only from the Olympia Department of Fish and Wildlife office. An original application form--available at regional offices and the Olympia hunter education office--along with an \$8 check made payable to WDFW/Hunter Education are required to process all duplicate requests. NO TELEPHONE, FAX, OR E-MAIL DUPLICATE RE-QUESTS CAN BE PROCESSED because an original application form is required for each request. Please allow a minimum of 10

working days to process requests for duplicate hunter education certificates. Due to the heavy volume of requests for duplicate hunter education certificates received during hunting season, expect delays longer than 10 days.

If you plan to hunt out of state, or if you want a permanent, plastic, credit-card size copy of your hunter education certificate, please pick up a copy of the application for duplicate hunter education certificates at your nearest WDFW office.

### Advanced Hunter Education Program Available

Hunters who successfully complete the Advanced Hunter Education (AHE) program are eligible to apply for AHE special permit hunts. The AHE program is a voluntary training program, and is designed to improve landowner-hunter relations, increase hunter knowledge and expand hunting opportunity and hunter access to private lands.

The AHE program combines home study, shooting proficiency, project work, video training and formal testing to help individual hunters improve their knowledge and skills. The program is open to all interested hunters who are willing to roll up their shirt sleeves and devote their time to each of these areas. Individuals who successfully complete the program and pass the examination will be issued a certification card and are then eligible to apply for AHE hunts. For more information on the AHE program, please contact the Hunter Education Program staff in the Olympia office at: (360) 902-8112.

#### Advanced Hunter Education Training

Hunting is a life-long pursuit and now the Department of Fish and Wildlife offers a voluntary program for individuals who wish to demonstrate their skills, their knowledge and their personal commitment to both fish and wildlife resources and landowner relations.

AHE applications and brochures are available at Fish and Wildlife offices throughout the state or by writing to the Department of Fish and Wildlife, Hunter Education Program, 600 Capitol Way N, Olympia, WA 98501-1091.

#### Quick Questions About The Hunter Education Training Program?

Please contact a member of the hunter education staff if you have questions about training requirements, class schedules, Advanced Hunter Education, etc. Our hunter education staff is here to help you! In eastern Washington, please contact our hunter education staff at the Department of Fish and Wildlife Ephrata office at (509) 754-4624. In western Washington, please contact our hunter education staff at the Olympia headquarters office at (360) 902-8111. You can also visit the hunter education web site at http://www.clearlight.com/hunting