# **Salmon Identification**

#### **OCEAN PHASE**



#### **Chinook Salmon**

Large black spots on back, dorsal fin, and both the upper and lower lobes of the tail. Dark mouth with a <u>black gum line</u>. Average size scales. Silver pigment on the tail. Prominent teeth.



#### **Coho Salmon**

<u>Black spots on back</u> with a few spots on the upper portion of the tail. White mouth with a <u>white gum line</u> and dark tongue. Average size scales. Silver pigment on the tail.



#### Chinook Salmon

Chinook salmon do not display the conspicuous morphological changes of pink, chum, and sockeye salmon during the spawning stage. Typically, Pacific salmon turn from the silvery bright ocean coloration to a darker bronze color as they approach spawning.



#### **Coho Salmon**

In mature male coho salmon, the upper jaw forms an elongated hooked snout and the teeth become greatly enlarged. The male is generally brighter than that of the female and is characterized by the dorsal surface and head turning bluish-green. The sides of the males develop a broad red streak. In females, the jaws also elongate but the development is much less extreme than that of the males.



#### **Chum Salmon**

<u>No prominent spots</u> on back or tail (small speckles may be present). White mouth with a <u>white gum line</u> and dark tongue. <u>Large</u> scales. Caudal peduncle (tail base) is <u>slender</u>. Silver pigment on the tail.



#### **Pink Salmon**

Generally large black spots on back and heavy <u>oval shaped black blotches</u> on the upper and lower lobes of the tail. White mouth with a black gum line and tongue. <u>Very small</u> scales. <u>No silver pigment</u> on the tail. Flexible (rubbery) lower jaw.



#### Sockeye Salmon

<u>No prominent spots</u> on back or tail (small speckles may be present). White mouth with a <u>white gum line</u> and dark tongue. Average size scales. Prominent gold-colored eyes. No silver pigment on the tail. Small teeth.

#### Chum Salmon

Chum salmon display characteristic olive-green and purple (calico) vertical bars on the sides of the body as they approach the spawning phase. Both males and females develop hooked noses and large canine-like teeth



#### Pink Salmon

As male pink salmon begin to enter the spawning phase, they develop a prominent hump in front of the dorsal fin, an elongated snout, and large teeth. Body color in both males and females darkens from a bright silvery appearance to a pale slate, brownish, or greenish-gray on the back and sides and a pale whitish color below. Small, oblong irregular black spots are present on the back and sides, and on the dorsal and tail fins.



#### Sockeye Salmon

Sockeye turn bright red on their body, and olive-green on the head. Males develop a prominent hump in front of the dorsal fin; the male's snout becomes elongated; and canine-like teeth grow out of the receding gums. Females undergo a distinct color change, but retain their body shape.

# **Rockfish Identification**

## Yelloweye Rockfish

Orange-red to yellow body color, bright yellow eye, and fins may be tinged with black. Raspy ridges above eye, rear of anal fin vertical. Also called rasphead rockfish and red snapper. A large rockfish.





#### **Brown Rockfish**

Black Rockfish

Body black or grey in

and black bass. Large mouth, rounded anal fin.

Body very mottled with dark brown, tan, and sometimes reddish hue. Fins tinged with pink. Noticeable dark spot on gill cover.

#### **China Rockfish**

Body blue or black spotted with yellow and white. Prominent yellow stripe extending from top of back to along lateral line to caudal fin.

## **Quillback Rockfish**

Body brown with yellow mottling. High fin on back with yellow mottling. May have freckles on head and throat. Two light saddle patches on top of back.

## Canary Rockfish

Bright orange or yellow body, mottled with grey. Fins are orange without black edge. Three orange stripes across the head. Chin smooth to the touch. Anal fin sharp and angular.









# Copper Rockfish

Body variable in color with light colored stripe along the rear of the lateral line. Two dark bars radiating from eye.



#### **Blue Rockfish** Body is blue or black. Forehead has several diagonal bars. Has a small mouth. The anal fin is vertical or slanted posteriorly.



## **Bocaccio Rockfish**

Body orange, olive, or brown. Large mouth extending past rear of eye, and projecting lower jaw.



Vermillion Rockfish Body dark red and mottled gray. Red mouth and underside of jaw is rough. Fins may be edged with black. Anal fin rounded.



Yellowtail Rockfish Olive green body with yellow-green fins. May have knob at tip of lower jaw. Rear edge of anal fin vertical.

# Rockfish Conservation Bow You Can Help

Rockfishes are an incredibly diverse and important group of marine fishes in our Pacific waters. They are one of the toughest fishes to manage because they:

- Grow slowly
- Mature late in life
- Can live for decades
- Infrequently have good survival of young
- Are homebodies, living most of their lives in their favorite habitats

A number of species are in low abundance in both Puget Sound and the Washington coast. Fisheries for rockfish have ended or been restricted. In Puget Sound, Marine Areas 6-13 are closed to fishing for rockfish and you cannot fish for bottomfish in waters deeper than 120 feet in all areas of the Sound. Working with citizens and fishers over a two-year period, the Department has adopted the Puget Sound Rockfish Conservation Plan. The plan identifies our approach to managing rockfish populations in Puget Sound and emphasizes:

- Using the natural capacity of the ecosystem to sustain rockfish populations.
- Conserve habitats and maintain ecosystem links.
- Manage fisheries based on healthy populations of rockfish.
- Rely upon scientists, anglers, and citizens to track, study, and evaluate rockfish stocks.
- Educate people about rockfish and ecotourism opportunities.
- May use hatchery production to recover depleted stocks and artificial habitats to restore degraded habitats.

# How to Release Rockfish

You can help conserve rockfish. If you catch rockfish, you can:

- Move to another location where the rockfish are not as abundant.
- Release blue rockfish in the Neah Bay and Sekiu Areas (MCAs 4B and 5).
- Release the fish to the water as quickly as possible and avoid touching the eyes or gills.
- Many fish may have trouble swimming back down to depth. Immediately submerge the fish by using a weighted crate with an attached line or a weighted, barbless hook to a depth of 40 feet (see http://wdfw.wa.gov/conservation/rockfish.html).

Venting - please do not puncture the side of a rockfish with a needle or similar sharp object. Venting can easily puncture an organ and cause serious injury or introduce infection.

<u>Black rockfish</u> - Body color is black to gray with light mottling on the side. The anal fin is rounded. Upper jaw extends past the rear of eye. Dorsal fin is mottled. Blue rockfish- Body color is blue or black. The gill cover has several vague diagonal stripes. The anal fin is vertical or slanted towards the tail. Upper jaw extends to middle or rear of eye.

# How to Tell a Black Rockfish From a Blue Rockfish

We encourage anglers to voluntarily release blue rockfish in areas where their retention is allowed.

# Marine Area Ru



#### **Season and Daily Hours:**

During an open season, marine waters are open 24 hours per day, except as noted for night closures.

#### Quota Management:

SALMON, HALIBUT, and some SHELLFISH are managed by guotas in many marine areas. These fisheries close when the quotas have been taken. Closures will be announced to local news media and will be included in the Fishing Hotline and Shellfish Rule Change Hotline messages.

NOTE: Emergency rules may occur throughout the year and will supersede the rules contained in this pamphlet. Changes can be found by calling the WDFW Fishing Hotline (360) 902-2500 or Shellfish Rule Change Hotline (866) 880-5431, contacting statewide customer service (360) 902-2700, or by visiting the WDFW website http://wdfw.wa.gov.

#### Rules listed below are General Rules. Specific Area Rules are listed by area.

# **Species Rules**

Hatchery STEELHEAD may be caught and released until the daily limit is retained. If a fish has swallowed the hook or is hooked in the gill, eye, or tongue, it should be kept if legal to do so. Wild STEELHEAD must be released

SALMON - Barbless hooks only. Only singlepoint hooks and a hand-held rod and line may be used in Areas 1-13. Minimum size for CHINOOK in Areas 1-4 is 24", in Areas 5-13, 22", except no minimum size in the Hoodsport Hatchery Zone. Minimum size for COHO in Areas 1-4 is 16"; except in Area 2-1 after July 31 and Area 2-2 after Sept. 15, the minimum size is 12" for all SALMON. Other Marine Areas and species tor all SALMON. Other Manne Areas and species - no minimum size. Handling Rule: in Areas 5-13, it is illegal to bring a wild SALMON or a species of SALMON aboard a vessel if it is unlawful to retain those SALMON. "Aboard a vessel" is defined as inside the gunwale. Also see special Handling Rule for Area 2-2 for Sept. 16-Nov. 30.

WHITE STURGEON - Only one single-point barbless hook and bait is allowed when fishing for STURGEON. Green STURGEON may not be retained.

**HALIBUT** - Hook and line angling and spearfishing only. A hand-held line is permitted. Only one line with up to two hooks may be used. HALIBUT may be shot or harpooned while landing. May not be landed in a port closed to HALIBUT fishing except HALIBUT lawfully caught in Canada; angler must have Canadian license. See page 20, Fish & Shellfich caught in Canada Shellfish caught in Canada.

BOTTOMFISH, TUNA, AND MACKEREL -Hook and line angling, spearfishing, and bow and arrow fishing only.

ROCKFISH - You may not land YELLOWEYE or CANARY rockfish into any port in Washington. Unlawful to fish for or retain rockfish in Areas 6-13.

#### **UNCLASSIFIED MARINE FISH - CLOSED**

OTHER FOOD FISH - These are species which occur in our waters irregularly, usually in coastal areas and include BARRACUDA, WHITE SEA BASS, BONITO, YELLOWTAIL, and POMFRET. Daily limit is two of each species.

SIXGILL SHARK - It is illegal to retain or remove SIXGILL SHARKS from the water in Areas 5-13.

# **Species** Rules

FORAGE FISH - Forage fish jig or forage fish dip net only. Only one dip net may be used at a time. Gear must be held by the rigid handle at all times and may not be used from a vessel while under power. Anglers with the reduced-fee license or a Designated Harvester Card may use a forage fish dip net with a hand-operated gate. Jig gear may have up to three treble hooks or nine single-point hooks, not to exceed %" between point and shank. While fishing in Areas 5-11 &13, a second line using forage fish jig gear may be used to fish for forage fish.

You may use forage fish jig gear in Columbia River waters from the Buoy 10 line to the Rocky Point/Tongue Point line.

# **Possession** Limits

VESSEL LIMITS MARINE AREAS 1-6: Anglers aboard a boat may only possess one daily limit of fish or SHELLFISH in fresh form.

SALMON - Two daily limits of fresh SALMON. An additional 40 pounds of salmon may be possessed in a frozen or processed form.

TROUT - Two daily limits of hatchery STEELHEAD.

STURGEON - Two daily limits in any form. Statewide annual limit 5.

BOTTOMFISH - Two daily limits in any form.

HALIBUT - Two daily limits in any form, except only one limit while aboard the fishing vessel. For HALIBUT caught in Canadian waters, contact Department of Fisheries and Oceans Canada (DFO) or visit their website at <u>http://www.pac.dfo-</u> mpo.gc.ca/recfish/Opportunities/finfish\_e.htm. for updated Canadian regulations.

TUNA - ALBACORE, YELLOWFIN, SKIPJACK, and NORTHERN BLUEFIN and MACKEREL -No possession limit or daily limit.

SHELLFISH - One daily limit of fresh SHELLFISH. Additional SHELLFISH may be possessed in a frozen or processed form. See page 128 for Shellfish/Seawed rules and page 131 for the shellfish health advisory.

FORAGE FISH (HERRING, ANCHOVIES, SARDINES, SAND LANCE, and SMELT) -Two daily limits in fresh form. Additional FORAGE FISH may be possessed in frozen or processed form. **CLOSED to fishing for Columbia River** SMELT (eulachon). See description on next page.

# Tackle/Gear Rules

ALL FISHING GEAR - Must be kept in immediate control, and gear may not be left unattended while fishing.

HOOK AND LINE ANGLING - Unless noted differently, only one line with up to 2 hooks is allowed.

Barbless hooks are required for all species in Marine Areas 5-13, except forage fish jig gear.

When fishing for SALMON in Marine Areas 1-13, only single-point barbless hooks may be used.

FORAGE FISH DIPNET - A section of netting (maximum mesh size is 5%" stretched mesh) distended by a rigid frame not exceeding 36" across and directly attached to a rigid handle. May only be used for forage fish or squid.

LANDING A FISH - A club or dipnet (landing net) may be used to assist landing a legal fish taken by legal gear. A gaff may only be used to land a legally hooked HALIBUT, TUNA, or DOGFISH SHARK that will be retained. HALIBUT may be shot or harpooned while landing.

DOWNRIGGERS - May be used with a line if the line releases from the downrigger while playing and landing the fish.

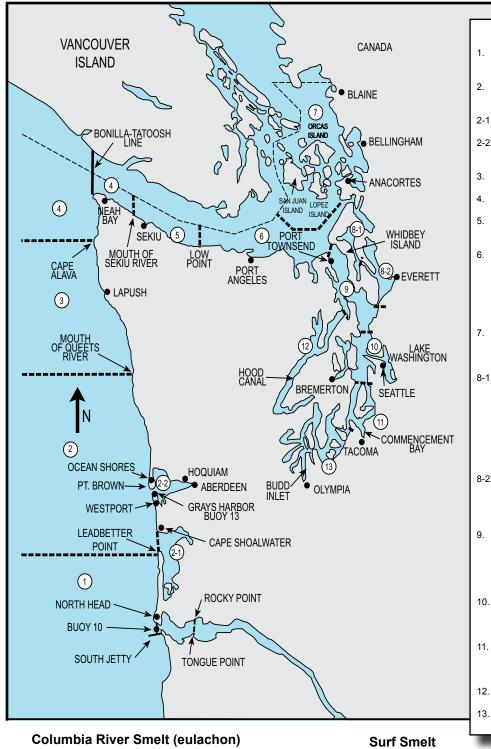
RODHOLDERS - May be used; the rod must be easily removed without delay; rod may be left in the holder while playing the fish.

ELECTRIC REELS - May be used if designed for sport fishing and attached to a fishing rod.

SPEARFISHING - The diver must be swimming or floating in the water while spearfishing. The use of explosives or bullets attached to the spear ("bang sticks") is prohibited.

In Washington waters where a saltwater license is valid, each angler aboard a vessel may continue to deploy angling gear or shellfish gear until the daily limit of fish and shellfish for all licensed and juvenile anglers aboard has been achiéved.

# Marine Area Definitions and Codes



Suri Sineit



Size: up to 13"

**Color:** bluish on upper half with silvery white sides and belly. **Look for:** grooves on gill cover, skinny head, speckeled tail. Size: up to 8" Color: silver with a stripe along the side. Look for: small adipose fin and stripe on the side.

#### AREA DEFINITIONS AND CODES

- 1. **ILWACO** west of the Buoy 10 line at the Columbia River mouth, north to Leadbetter Point.
- WESTPORT-OCEAN SHORES- from Leadbetter Point north to the Queets River, excluding Willapa Bay and Grays Harbor.
- 2-1. WILLAPA BAY east of a line from Leadbetter Point to Cape Shoalwater.
- 2-2. **GRAYS HARBOR** east of a line from the outermoust tip of the north jetty to outermost exposed end of the south jetty.
- LAPUSH from the Queets River north to Cape Alava.
- 4. **NEAH BAY** from Cape Alava north and inside Juan de Fuca Strait to the Sekiu River.
- SEKIU AND PILLAR POINT from mouth of the Sekiu River east to Low Point, mouth of the Lyre River.
- EAST JUAN DE FUCA STRAIT from Low Point east to the Partridge Point - Point Wilson line, north to the line from Trial Island (near Victoria B.C.) - Vessel Traffic Separation Buoy "R" - Smith Island to the Lawson Reef Buoy, to Northwest Island, to the Initiative 77 marker on Fidalgo Island.
- SAN JUAN ISLANDS all marine waters north of the Trial Island line (described under Area 6) to the United States-Canada boundary.
- 8-1. DECEPTION PASS, HOPE ISLAND, AND SKAGIT BAY - from West Point to Reservation Head eastward through Deception Pass, including all waters of Swinomish Slough and Skagit Bay, and the portion of Saratoga Passage north and west of a line from East Point Light to light on Camano Island (Saratoga Pass Light #4FI Red 4 Sec.).
- 8-2. PORTS SUSAN AND GARDNER east of East Point Light-Camano Island Light line (described in 8-1 above) and north of the Possession Point-Shipwreck line (described in 9 below).
- ADMIRALTY INLET all waters inside and south of the Partridge Point - Point Wilson line, south and west of a line from Possession Point 110° true to shipwreck, north of the Hood Canal Bridge, and north of the Apple Cove Point-Edwards Point line.
- SEATTLE-BREMERTON AREA south from the Apple Cove Point-Edwards Point line to a line projected true east- west through the north tip of Vashon Island.
- TACOMA-VASHON ISLAND south from a line projected true east west through the north tip of Vashon Island to the northernmost Tacoma Narrows Bridge.
- HOOD CANAL all waters south of the Hood Canal Bridge.
- 13. **SOUTH PUGET SOUND** all waters south of northernmost Tacoma Narrows Bridge.

# Marine Area 1 - Ilwaco

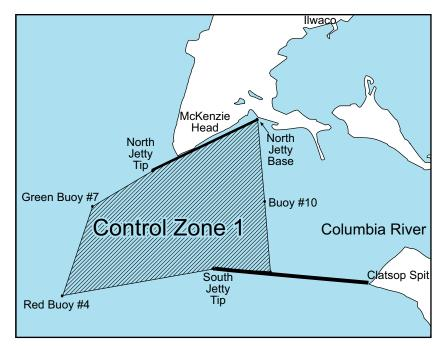
(West of the Buoy 10 line at the Columbia River mouth, north to Leadbetter Point)

SPECIES	SEASON	ADDITIONAL RULES
SALMON - ENTIRE AREA	June 18-June 25	CHINOOK - min. size 24". Other SALMON species - no min. size. Daily limit 2 (combined). Release COHO and wild CHINOOK. Season may close earlier if coastwide guideline of 4,800 CHINOOK is attained. See Control Zone 1 closure below.
	June 26-Sept. 30	CHINOOK - min. size 24". COHO - min. size 16". Other SALMON species - no min. size. Daily limit 2 (combined). Only 1 CHINOOK may be retained. Release wild COHO. Season may close earlier if quota of 33,600 hatchery COHO or 7,400 CHINOOK guideline is attained. See Control Zone 1 closure below.
TROUT	Year-round	Catch-and-release except up to 2 hatchery STEELHEAD may be retained.
STURGEON	Year-round	Min. size 38" fork length. Max. size 54" fork length. Daily limit 1. Release GREEN STURGEON.
TUNA and MACKEREL	Year-round	No min. size. No daily limit.
HERRING, SMELT, ANCHOVY, SARDINE, and SAND LANCE	Year-round	No min. size. Daily limit 10 lbs., all species combined. All SMELT caught must be kept and count toward the daily limit except <b>CLOSED</b> to Columbia River SMELT (eulachon).
PACIFIC HALIBUT	May 5-quota or July 17, whichever comes first	<b>Open Thursdays through Saturdays ONLY.</b> No min. size. Daily limit 1. Retention of BOTTOMFISH, except SABLEFISH and PACIFIC COD, is prohibited with a HALIBUT onboard. Season may close earlier if quota is attained. Season will re-open August 5 (Friday-Sunday) until remaining quota is taken.
BOTTOMFISH	individual limits and seas	/ limit is 12 BOTTOMFISH (see definition page 18) regardless of species, subject to ons shown below. No BOTTOMFISH (except SABLEFISH and PACIFIC COD) may be LIBUT is onboard from May 1 - Sept. 30.
LINGCOD	Mar. 12-Oct. 15, 2011 Reopens Mar. 17, 2012	Min. size 22". Daily limit 2.
SURFPERCH	Year-round	No min. size. Daily limit 12. Except SHINER PERCH daily limit 15: not included in BOTTOMFISH limit.
ROCKFISH	Year-round	No min. size. Daily limit 10. No CANARY or YELLOWEYE may be retained.
CABEZON	Year-round	No min. size. Daily limit 2.
OTHER FOOD FISH	Year-round	No min. size. Daily limit 2 of each species.
ALL OTHER FISH	Year-round	CLOSED

**Control Zone 1**: An area at the Columbia River mouth bounded on the west by a line running northeast/southwest between the red lighted Buoy #4 (46°13'35"N/124'06'50"W) and the green lighted Buoy #7 (46°15'09"N/124°06'16"W); on the east by the Buoy #10 line which bears north/south at 357° true from the south jetty at 46°14'00" N/124°03'07"W to its intersection with the north jetty; on the north by a line running northeast/ southwest between the green lighted Buoy #7 to the tip of the north jetty (46°14'48"N/124°05'20"W), and then along the north jetty to the point of intersection with the Buoy #10 line; and on the south by a line running northeast/southwest between the red lighted Buoy #4 and the tip of the south jetty (46°14'03"N/124°04'05"W), and then along the south jetty to the point of intersection with the Buoy #10 line, is CLOSED to fishing from the north jetty when adjacent waters north of the Control Zone are open to fishing for SALMON or the Buoy 10 fishery is open.

Buoy 10 season: See Columbia River listing in Eastside Rivers-Special Rules section.

Buoy 10 Line: Defined as a true north and south line projected through Buoy 10, which marks the channel leading into the Columbia River at its mouth (a line from the Lewis and Clark Interpretive Center atop Cape Disappointment Rock through Buoy 10 to the south jetty).



**Columbia River North Jetty**: The jetty is open to fishing for SALMON 7 days a week when the Buoy 10 or the Marine Area 1 SALMON fishery is open. Daily limit and minimum size restrictions follow the most liberal regulations of either area.

Reciprocity Rules: When angling from a boat in the concurrent waters of the Columbia River or the Pacific Ocean within 3 miles of shore between Cape Falcon, Oregon, and Leadbetter Point, Washington, either a Washington or an Oregon fishing license is valid.

# Atlantic Salmon



Male Atlantic salmon

Female Atlantic salmon

Atlantic salmon have large black spots on the gill covers and back, and rarely any spots on the tail fin. Their scales are large, there is no red stripe along the lateral line, and they have 8-10 anal fin rays. Atlantic salmon may be taken from marine waters during any open salmon season, and from anadromous (not landlocked) freshwater during any open salmon or trout season. Anglers may not, however, continue to fish for Atlantic salmon after a daily limit of another species of salmon has been retained. In landlocked lakes, Atlantic salmon may be taken as part of the trout daily limit. Seasons and size limits in place for trout apply to Atlantic salmon in landlocked lakes. Opportunities to harvest Atlantic salmon beyond those listed in the pamphlet will be announced to the news media and carried on WDFW's recreational fishing hotline. Please report sightings to (360) 902-2700.

# Chinook, Coho, and Pink Salmon Identification

#### Chinook

Jaw- has a dark mouth and black gums at the base of its teeth. Immature chinook are known as a "blackmouth."



Coho Jaw- mouth is white and the gum line is almost white, but the tongue may be black. The teeth are sharp and strong.



Pink Jaw- mouth of a pink is white, but the gums and tongue are black, as they are in a Chinook. It does not have "teeth" on its tongue.



Tail- both the upper and lower lobes of the tail are covered with spots and silver is prominent.



Tail- has just a few scattered spots, usually on the upper lobe, with silver streaks. It has a wide caudal peduncle.




Tail- is covered with large oval spots. It does not have silver on the tail. The scales are very small compared to other salmon of the same size.



# Wild/Hatchery Identification

In order to provide salmon & steelhead fishing opportunities, WDFW and the Tribes have marked salmon & steelhead by clipping the adipose fin (a small fatty fin directly behind the dorsal fin). In areas designated "release wild <insert fish name>", fin-clipped salmon and steelhead are the only fish that may be retained. The picture to the right shows a wild coho salmon and a fin-clipped or hatchery coho salmon. Please be careful in releasing wild fish- they are your fishing future! For tips on the best way to release fish, please see page 21. In Marine Areas 5-13, it is illegal to bring a wild salmon or a species of salmon aboard a vessel if it is unlawful to retain those salmon. "Aboard a vessel" is defined as inside the gunwale. In Marine Area 2-2, it is unlawful to totally remove salmon from the water if it is illegal to retain those fish, except anglers fishing from boats 30' or longer are exempt.



Hatchery coho Adipose fin has been clipped – leaving a healed scar in its place.

Wild coho Intact adipose fin.

# Marine Area 2 - Westport - Ocean Shores

# Marine Area 2-1 (Willapa Bay) and Marine Area 2-2 (Grays Harbor)

Marine Area 2 Definition: from Leadbetter Point north to the Queets River, excluding Willapa Bay and Grays Harbor Marine Area 2-1 (Willapa Bay) Definition: east of a line from Cape Shoalwater to Leadbetter Point Marine Area 2-2 (Grays Harbor) Definition: east of a line from the tip of the north jetty to exposed end of the south jetty

SPECIES	SEASON	ADDITIONAL RULES
SALMON - AREA 2	June 18-June 25	CHINOOK - min. size 24". Other SALMON species - no min. size. Daily limit 2 (combined) Release COHO and wild CHINOOK. Season may close earlier if coastwide guideline of 4,800 CHINOOK is attained.
	June 26-Sept. 18	Open Sundays through Thursdays ONLY. CHINOOK - min. size 24". COHO - min. size 16". Other SALMON species - no min. size. Daily limit 2 (combined). Only 1 CHINOOK may be retained. Release wild COHO. Season may close earlier if quota of 24,860 hatchery COHO or 16,900 CHINOOK guideline is attained. Grays Harbor Control Zone CLOSED beginning Aug. 1, see description below.
AREA 2-1 (east of a line from Cape	June 18-July 31	Open concurrent with the ocean (Area 2) for SALMON. Area 2 rules apply.
Shoalwater to Leadbetter Pt.)	Aug. 1-Jan. 31	Min. size 12". Daily limit 6. Up to 3 adults may be retained. Release wild CHINOOK and CHUM.
AREA 2-2 (west of Buoy 13 line)	CLOSED	
AREA 2-2 (east of the Buoy 13 line)	or longer as listed on eithe	be released may not be totally removed from the water, except anglers fishing from boats 30' r their state or Coast Guard registration are exempt.
	Sept. 16-Nov. 30	Min. size 12". Daily limit 2. Release CHINOOK and CHUM.
Westport Boat Basin and Ocean Shores Boat Basin	Aug. 16-Jan. 31	Min. size 12". Daily limit 6. No more than 4 adults may be retained. Release wild CHINOOK. Night closure and anti-snagging rule. Only single-point barbless hooks may be used.
TROUT	Year-round	Catch-and-release except up to 2 hatchery STEELHEAD may be retained.
STURGEON	Year-round	Min. size 38" fork length. Max. size 54" fork length. Daily limit 1. Release GREEN STURGEON.
TUNA and MACKEREL	Year-round	No min. size. No daily limit.
HERRING, SMELT, ANCHOVY, SARDINE, and SAND LANCE	Year-round	No min. size. Daily limit 10 lbs., all species combined. All SMELT caught must be kept and count toward the daily limit except <b>CLOSED</b> to Columbia River SMELT (eulachon).
PACIFIC HALIBUT	May 1-quota or Sept. 30, whichever comes first	Open Sunday May 1, <b>Sundays and Tuesdays ONLY, except CLOSED May 24.</b> No min. size. Daily limit 1. Season may close earlier if quota is attained. See Northern Nearshore HALIBUT Fishery and HALIBUT and BOTTOMFISH closure areas below.
BOTTOMFISH	Year-round season. Daily subject to individual limits fathom restriction below.	limit is a total of 12 BOTTOMFISH (see definition page 18) regardless of species, and seasons shown below. See HALIBUT and BOTTOMFISH closure areas and 30
LINGCOD	Mar. 12-Oct. 15, 2011 Reopens Mar. 17, 2012	Min. size 22". Daily limit 2. No retention or possession of LINGCOD seaward of a line approximating 30 fathoms March 15-June 15 (except when the primary HALIBUT season is open). See 30 fathom restriction below. No retention or possession of LINGCOD south of 46°58' N. and seaward of 30 fathoms on Fridays and Saturdays July 1-Aug. 31.
SURFPERCH	Year-round	No min. size. Daily limit 12. Except SHINER PERCH daily limit 15: not included in BOTTOMFISH limit.
ROCKFISH	Year-round	No min. size. Daily limit 10. No CANARY or YELLOWEYE may be retained. No retention or possession of rockfish seaward of a line approximating 30 fathoms March 15-June 15.
CABEZON	Year-round	No min. size. Daily limit 2.
OTHER FOOD FISH	Year-round	No min. size. Daily limit 2 of each species.
ALL OTHER FISH	Year-round	CLOSED

**Buoy 13 Line**: A line drawn true north-south through Buoy 13 near the entrance of Grays Harbor.

Grays Harbor Control Zone: An area at the entrance to Grays Harbor bounded by a line from the lighthouse 1 mile south of the south jetty to buoy #2 to buoy #3 to the tip of the north jetty to the tip of the exposed end of the south jetty.

Westport Boat Basin: A portion of Grays Harbor lying inside the boat basin breakwater and inside lines drawn from lighted day markers 10 to 11 and 1 to 2.

Northern Nearshore HALIBUT Fishery: Open to HALIBUT fishing beginning May 1, seven days per week until the sub-quota is reached or Sept. 30 for those waters from 47°31.70' N. latitude south to 46°58.00'N. latitude and east of a line approximating 30 fathoms as defined by the following coordinates: 47°31.70'N, 124°37.03'W, 47°25.67'N, 124°34.79'W, 47°12.82'N, 124°29.12'W, 46°58.00'N, 124°24.24'W HALIBUT and BOTTOMFISH Closure Areas Fishing for HALIBUT and BOTTOMFISH is closed and anglers may not fish for SALMON with BOTTOMFISH aboard in these areas: South Coast YRCA described beginning at: 46°55.00'N, 124°48.00'W, and continuing to 46°55.00'N, 124°49.00'W, then to 46°55.00'N, 124°49.00'W, then to and back to the point of origin. Westport Offshore YRCA beginning at: 46°54.30'N, 124°51.00'W, then to 46°55.30'N, 124°51.00'W, then to 46°53.30'N, 124°51.00'W, then to 46°53.30'N, 124°51.00'W, then to

#### 30 fathom restriction

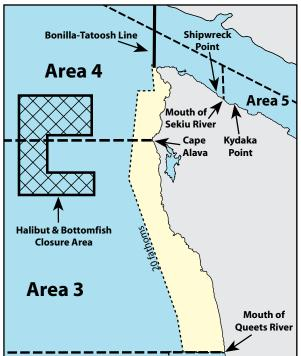
Mar. 15-June 15: fishing for or possession of BOTTOM FISH is prohibited seaward of a line approximating 30 fathoms, except LINGCOD retention permitted on days primary HALIBUT season is open. SABLEFISH, and PACIFIC COD permitted May 1-June 15 from Queets River south to Leadbetter Pt., as described by the following coordinates: 47°31.70'N, 124°37.03'W, 47°25.67'N, 124°37.03'W, 47°12.82'N, 124°22.58'W, 46°54.94'N, 124°12.58'W, 46°38.17'N, 124°15.88'W.

NOTE: In Areas 2-1 and 2-2, anglers may use either a freshwater, saltwater, or combination license.

# Marine Area 3 - LaPush

(From the Queets River north to Cape Alava)

SPECIES	SEASON	ADDITIONAL RULES
SALMON - ENTIRE AREA	June 18-June 25	CHINOOK - min. size 24". Other SALMON species - no min. size. Daily limit 2 (combined). Release COHO and wild CHINOOK. Season may close earlier if coastwide guideline of 4,800 CHINOOK is attained.
	June 26-Sept. 18	CHINOOK - min. size 24". COHO - min. size 16". Other SALMON species - no min. size. Daily limit 2 (combined) <b>plus</b> 1 additional PINK. Only 1 CHINOOK may be retained. Release wild COHO. <b>Season may close earlier if sub-quota of 1,700</b> <b>hatchery COHO or 1,350 CHINOOK guideline is attained.</b> Note: season may go to TuesSat. after July 26 depending on inseason catch projections. See <u>wdfw.wa.gov</u> .
LaPush Late Season Area (see below for boundaries)	Sept. 24-Oct. 9	CHINOOK - min. size 24". COHO - min. size 16". Other SALMON species - no min. size. Daily limit 2 (combined) <b>plus</b> 1 additional PINK. Only 1 CHINOOK may be retained. Release wild COHO. <b>Season may close earlier if sub-quota of 50 hatchery</b> <b>COHO or 50 CHINOOK quota is attained.</b>
TROUT	Year-round	Catch-and-release except up to 2 hatchery STEELHEAD may be retained.
STURGEON	Year-round	Min. size 38" fork length. Max. size 54" fork length. Daily limit 1. Release GREEN STURGEON.
TUNA and MACKEREL	Year-round	No min. size. No daily limit.
HERRING, SMELT, ANCHOVY, SARDINE, and SAND LANCE	Year-round	No min. size. Daily limit 10 lbs., all species combined. All SMELT caught must be kept and count toward the daily limit except <b>CLOSED</b> to Columbia River SMELT (eulachon).
PACIFIC HALIBUT	May 12-quota	<b>Open Thursdays and Saturdays ONLY through May 21.</b> HALIBUT fishery <b>CLOSED</b> May 26-28. If sufficient quota remains, the fishery will re-open June 2 and or June 4. Additional openings may occur with sufficient quota see <u>wdfw.wa.gov</u> . No min. size. Daily limit 1. See HALIBUT and BOTTOMFISH closure area below.
BOTTOMFISH	subject to individual limits	r limit is a total of 12 BOTTOMFISH (see definition page 18) regardless of species, s and seasons shown below. No retention or possession of BOTTOMFISH seaward of line s June 1-Sept. 30 (except when HALIBUT is open). See 20 fathom restriction below. Note FISH Closure Area below.
LINGCOD	Mar. 12-Oct. 15, 2011 Reopens Mar. 17, 2012	Min. size 22". Daily limit 2.
SURFPERCH	Year-round	No min. size. Daily limit 12. Except SHINER PERCH daily limit 15: not included in BOTTOMFISH limit.
ROCKFISH	Year-round	No min. size. Daily limit 10. No CANARY or YELLOWEYE may be retained.
CABEZON	Year-round	No min. size. Daily limit 2.
OTHER FOOD FISH	Year-round	No min. size. Daily limit 2 of each species.
ALL OTHER FISH	Year-round	CLOSED



HALIBUT and BOTTOMFISH Closure Area ("C"-shaped YRCA) Fishing for HALIBUT and BOTTOMFISH is closed, and anglers may not fish for SALMON with BOTTOMFISH aboard in the area described as an eastward facing "C" SALMON with BOTTOMFISH aboard beginning at: 48°18'N, 125°18'W and continuing to 48°18'N, 124°59'W, then to 48°11'N, 124°59'W, then to 48°04'N, 125°11'W, then to 48°04'N, 125°11'W, then to 48°00'N, 124°59'W, then to 48°00'N, 124°59'W, then to 48°00'N, 125°18'W, and back to the point of origin

back to the point of origin.

20 fathom restriction (BOTTOMFISH) June 1-Sept. 30: fishing for or possession of BOTTOM FISH is prohibited (except when HALIBUT is open) seaward of a line approximating 20 fathoms from the Bonilla-Tatoosh line south to the Queets River, (Marine Area 3 and 4) as described by the Area 3 and 4) as described following coordinates: 48°23.90' N, 124°44.20' W, 48°23.60' N, 124°44.90' W, 48°18.60' N, 124°43.60' W, 48°18.60' N, 124°48.20' W, 48°10.00' N, 124°48.80' W, 48°02.40' N, 124°49.30' W, 47°37.60' N, 124°32.40' W.

LaPush Late Season Area - Fishery restricted to the area north of 47°50'N. latitude and south of 48°00'N. latitude. Same season and rules as Marine Area 3 - ENTIRE AREA except Sept. 25-Oct. 10. See above for rules.

# Marine Area 4 - Neah Bay

SPECIES	SEASON	ADDITIONAL RULES
SALMON West of the Bonilla-Tatoosh Line	June 18-June 25	CHINOOK - min. size 24". Other SALMON species - no min. size. Daily limit 2 (combined). Release COHO and wild CHINOOK. Season may close earlier if coastwide guideline of 4,800 CHINOOK is attained.
	June 26-Sept. 18	CHINOOK - min. size 24". COHO - min. size. 16". Other SALMON species - no min. size. Daily limit 2 (combined) <b>plus</b> 1 additional PINK. Only 1 CHINOOK may be retained. Release wild COHO. Beginning Aug. 1 release CHUM. Note: season may go to TuesSat. after July 26 depending on inseason catch projections. See <u>wdfw.wa.gov</u> .
East of the Bonilla-Tatoosh Line	June 18-June 25	CHINOOK - min. size 24". Other SALMON species - no min. size. Daily limit 2 (combined). Release COHO and wild CHINOOK. Season may close earlier if coastwide quota of 4,800 CHINOOK is attained. East of a true north-south line through Sail Rock CLOSED to SALMON fishing. See Kydaka Point Closure below
	June 26-July 31	CHINOOK - min. size 24". COHO - min. size. 16". Other SALMON species - no min. size. Daily limit 2 (combined) plus 1 additional PINK. Only 1 CHINOOK may be retained. Release wild COHO. East of a true north-south line through Sail Rock CLOSED to SALMON fishing. See Kydaka Point Closure below. Note: season may go to Tues Sat. after July 26 depending on inseason catch projections. See wdfw.wa.gov.
	Aug. 1-Sept. 18	COHO - min. size. 16". Other SALMON species - no min. size. Daily limit 2 (combined) plus 1 additional PINK. Release CHINOOK, wild COHO and CHUM. See Kydaka Point Closure below. Note: season may go to TuesSat. after July 26 depending on inseason catch projections. See <u>wdfw.wa.gov</u> .
	July-Sept. seasons mag attained.	y close earlier if quota of 6,990 hatchery COHO or 3,200 CHINOOK guideline is
TROUT	Year-round	Catch-and-release except up to 2 hatchery STEELHEAD may be retained.
STURGEON	Year-round	Min. size 38" fork length. Max. size 54" fork length. Daily limit 1. Release GREEN STURGEON.
TUNA and MACKEREL	Year-round	No min. size. No daily limit.
HERRING, SMELT, ANCHOVY, SARDINE, and SAND LANCE	Year-round	No min. size. Daily limit 10 lbs., all species combined. All SMELT caught must be kept and count toward the daily limit except <b>CLOSED</b> to Columbia River SMELT (eulachon). <b>For SMELT</b> : East of the Bonilla-Tatoosh line - jig gear may be used 7 days a week. Dipnets may be used 8:00 a.m. Fridays through 8:00 a.m. Wednesdays. West of the Bonilla-Tatoosh line - dipnets and jigs may be used 7 days a week.
PACIFIC HALIBUT	May 12-quota	<b>Open Thursdays and Saturdays ONLY through May 21.</b> HALIBUT fishery <b>CLOSED</b> May 26-28. If sufficient quota remains, the fishery will re-open June 2 and or June 4. Additional openings may occur with sufficient quota see <u>wdfw.wa.gov</u> . No min. size. Daily limit 1. See HALIBUT and BOTTOMFISH closure on previous page.
BOTTOMFISH West of Bonilla-Tatoosh Line	Year-round	Daily limit is a total of 12 BOTTOMFISH (see definition page 18), regardless of species, subject to individual limits and seasons shown below. See HALIBUT and BOTTOMFISH Closure Area and 20 fathom restriction on previous page.
East of Bonilla-Tatoosh Line	Year-round	Daily limit is a total of 10 BOTTOMFISH (see definition page 18), regardless of species, subject to individual limits and seasons shown below. Fishing for BOTTOMFISH prohibited in waters deeper than 120'. See BOTTOMFISH Closure next page.
LINGCOD	Apr. 16-Oct. 15, 2011 Re-opens Apr. 16, 2012	Min. size 24". Daily limit 2. West of the Bonilla-Tatoosh Line: no retention or possession of LINGCOD seaward of line approximating 20 fathoms June 1-Sept. 30 (except when HALIBUT is open). See 20 fathom restriction on previous page. East of Bonilla-Tatoosh line: See BOTTOMFISH closure next page.
SURFPERCH	Year-round	No min. size. Daily limit 12. Except SHINER PERCH daily limit 15: not included in BOTTOMFISH limit.
ROCKFISH West of Bonilla-Tatoosh Line	Year-round	No min. size. Daily limit 10. No CANARY or YELLOWEYE may be retained. No retention or possession of rockfish seaward of a line approximating 20 fathoms June 1-Sept. 30 (except when HALIBUT is open). See 20 fathom restriction on previous page.
East of Bonilla-Tatoosh Line	Year-round	No min. size. Daily limit 6. Only BLUE and BLACK may be retained. See BOTTOMFISH Closure next page.
CABEZON	Year-round	No min. size. Daily limit 2.
WOLF-EEL	CLOSED	
OTHER FOOD FISH	Year-round	No min. size. Daily limit 2 of each species.
ALL OTHER FISH	Year-round	CLOSED

(From Cape Alava north and inside Juan de Fuca Strait to the Sekiu River)

Bonilla-Tatoosh Line: A line running from the western end of Cape Flattery 48°22.863'N, 124°43.907'W. to Tatoosh Island Lighthouse 48°23.493'N, 124°44.207W', then in a straight line to Bonilla Point on Vancouver Island 48°35.73'N, 124°43.00'W. See map on previous page.

Kydaka Point Closure: June 18-Sept. 18: waters south of a line from Kydaka Point westerly approximately 4 miles to Shipwreck Point CLOSED to fishing for SALMON. See map on page 110.

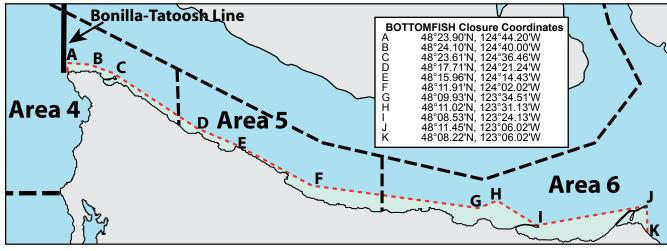
# Marine Area 5 - Sekiu and Pillar Point

SPECIES	SEASON	ADDITIONAL RULES
SALMON - ENTIRE AREA	July 1-Aug. 15	CHINOOK - min. size 22". Other SALMON species - no min. size. Daily limit 2 (combined) <b>plus</b> 2 additional PINK. Release wild CHINOOK, wild COHO, and CHUM. <b>See Kydaka Point Closure below.</b>
	Aug. 16-Sept. 18	No min. size. Daily limit 2 (combined) <b>plus</b> 2 additional PINK. Release CHINOOK, wild COHO, and CHUM. <b>See Kydaka Point Closure below.</b>
	Sept. 19-Sept. 30	No min. size. Daily limit 2 (combined). Release CHINOOK and CHUM. See Kydaka Point Closure below.
	Nov. 1-Nov. 30	CHINOOK - min. size 22". Other SALMON species - no min. size. Daily limit 2 (combined). Only 1 CHINOOK may be retained.
	Feb. 16-Apr. 10	CHINOOK - min. size 22". Other SALMON species - no min. size. Daily limit 1.
TROUT	Year-round	Catch-and-release except up to 2 hatchery STEELHEAD may be retained.
STURGEON	Year-round	Min. size 38" fork length. Max. size 54" fork length. Daily limit 1. Release GREEN STURGEON.
TUNA and MACKEREL	Year-round	No min. size. No daily limit.
HERRING, SMELT, ANCHOVY, SARDINE, and SAND LANCE	Year-round	No min. size. Daily limit 10 lbs., all species combined. All SMELT caught must be kept and count toward the daily limit except <b>CLOSED</b> to Columbia River SMELT (eulachon). <b>For SMELT:</b> Jig gear may be used 7 days a week. Dipnets may be used 8:00 a.m. Fridays through 8:00 a.m. Wednesdays.
PACIFIC HALIBUT	May 26-June 18	May 26-May 29: Thursday through Sunday ONLY. June 2-June 18: Open Thursdays through Saturdays ONLY. No min. size. Daily limit 1.
BOTTOMFISH	Daily limit is a total of 15 and seasons shown belo <b>Closure below.</b>	BOTTOMFISH (see definition page 18) regardless of species, subject to individual limits w. Fishing for BOTTOMFISH prohibited in waters deeper than 120'. See BOTTOMFISH
LINGCOD	May 1-June 15 May 21-June 15	Hook and line season only. Min. size 26". Max. size 36". Daily limit 1. Spearfishing season only. Min. size 26". Max. size 36". Daily limit 1.
SURFPERCH	Year-round	No min. size. Daily limit 10. Except SHINER PERCH daily limit 15: not included in BOTTOMFISH limit.
ROCKFISH West of Slip Point	May 1-Sept. 30	No min. size. Daily limit is the first 3 BLACK or BLUE rockfish caught. May 1-June 15 spearfishing allowed.
East of Slip Point	May 1-Sept. 30	No min. size. Daily limit is the first BLACK or BLUE rockfish caught. May 1-June 15 spearfishing allowed.
PACIFIC COD, POLLOCK, HAKE	Year-round	No min. size. Daily limit 2 of each species.
CABEZON	May 1-Nov. 30	No min. size. Daily limit 2.
WOLF-EEL, SIXGILL SHARK	CLOSED	SIXGILL SHARK may not be removed from the water.
OTHER FOOD FISH	Year-round	No min. size. Daily limit 2 of each species.
ALL OTHER FISH	Year-round	CLOSED

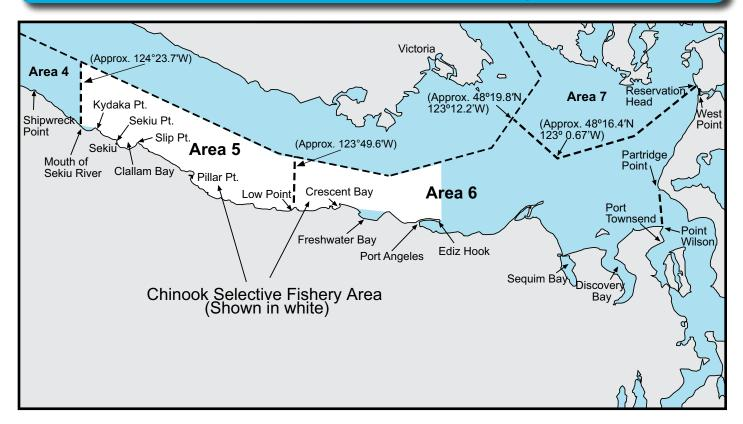
(From mouth of the Sekiu River east to Low Point, mouth of the Lyre River) See map on following page.

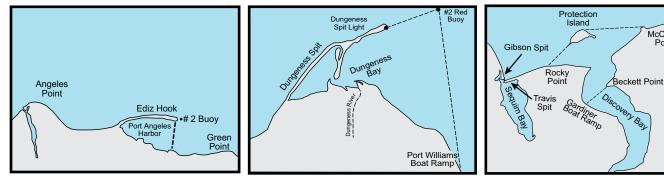
**Kydaka Point Closure:** July 1-Sept. 30: waters south of a line from Kydaka Point westerly approximately 4 miles to Shipwreck Point CLOSED to fishing for SALMON. See map on next page.

BOTTOMFISH Closure: Fishing for BOTTOMFISH prohibited in waters deeper than 120' as defined by the coordinates listed below shown by the dashed red line.



# Marine Area 5 and 6 Map





**Port Angeles Harbor Closure:** Waters of Port Angeles Harbor west of a line from the tip of Ediz Hook to the ITT Rayonier Dock. **Dungeness Bay Fishery and Closure:** Waters of Dungeness Bay inside of a line from Dungeness Spit Lighthouse to the #2 Red Buoy, then to the Port Williams boat ramp. Oct. 1-Oct. 31: open to fishing for COHO SALMON. See rules next page. CLOSED to fishing for SALMON at all other times. **Discovery Bay Shrimp District:** Waters south of a line from McCurdy Point on the Quimper Peninsula to the northern tip of Protection Island then from the western end of Protection Island to Rocky Point on the Miller Peninsula and all waters of Discovery Bay.

McCurdy Point

Port

Bay

Townsend



The department is tagging sixgill sharks to learn more about their behavior and abundance. The tags are colored disks about the size of a quarter.

If you see or catch a tagged SIXGILL shark in Washington waters, do not remove the tag, but please report the color and tag number by calling (360) 902-2700.

# Marine Area 6 - East Juan de Fuea Strait

(From Low Point east to the Partridge Point – Point Wilson line north to the line from Trial Island (near Victoria B.C.) – Vessel Traffic Separation Buoy "R" – Smith Island to the Lawson Reef Buoy to Northwest Island to the Initiative 77 marker on Fidalgo Island and west of the line from Reservation Head to West Point)

SPECIES	SEASON	ADDITIONAL RULES
SALMON (CHINOOK Selective Fishery) West of a true north/south line through the #2 Buoy immediately east of Ediz Hook	July 1-Aug. 15	CHINOOK - min. size 22". Other SALMON species - no min. size. Daily limit 2 (combined) <b>plus</b> 2 additional PINK. Release wild CHINOOK, wild COHO, and CHUM. <b>See closures below.</b>
(CHINOOK Release Area) East of a true north/south line through the #2 Buoy immediately east of Ediz Hook	July 1-Aug. 15	No min. size. Daily limit 2 (combined) <b>plus</b> 2 additional PINK. Release CHINOOK, wild COHO, and CHUM. <b>See closures below.</b>
ENTIRE AREA	Aug. 16-Sept. 30	No min. size. Daily limit 2 (combined) <b>plus</b> 2 additional PINK. Release CHINOOK, wild COHO, and CHUM. <b>See closures below.</b>
	Oct. 1-Oct. 31	CHINOOK - min. size 22". Other SALMON species - no min. size. Daily limit 2 (combined). Only 1 CHINOOK may be retained. See closures below. See Dungeness Bay Fishery and Closure below.
	Feb. 16-Apr. 10	CHINOOK - min. size 22". Other SALMON species - no min. size. Daily limit 1. See Dungeness Bay Fishery and Closure below.
Dungeness Bay Fishery (see below for boundaries)	Oct. 1-Oct. 31	No min. size. Daily limit 2 COHO only.
TROUT	Year-round	Catch-and-release except up to 2 hatchery STEELHEAD may be retained. See Freshwater Bay Closure below.
STURGEON	Year-round	Min. size 38" fork length. Max. size 54" fork length. Daily limit 1. Release GREEN STURGEON.
MACKEREL	Year-round	No min. size. No daily limit.
HERRING, SMELT, ANCHOVY, SARDINE, and SAND LANCE	Year-round	No min. size. Daily limit 10 lbs., all species combined. All SMELT caught must be kept and count toward the daily limit except <b>CLOSED</b> to Columbia River SMELT (eulachon). HERRING - CLOSED Jan. 16-Apr. 15 south of a line from Ediz Hook to Partridge Point. <b>For SMELT:</b> Jig gear may be used 7 days a week. Dipnets may be used 8:00 a.m. Fridays through 8:00 a.m. Wednesdays.
PACIFIC HALIBUT	May 5May 29	May 5-May 21: Open Thursdays through Saturdays ONLY. May 26-May 29: Thursday through Sunday ONLY. No min. size. Daily limit 1.
	*Check the WDFW website PACIFIC HALIBUT.	e at wdfw.wa.gov or call (360) 902-2700 in March 2012 for updates on the 2012 opening for
BOTTOMFISH	subject to individual limits	Imit is a total of 15 BOTTOMFISH (see definition page 18) regardless of species, and seasons shown below. <b>See Freshwater Bay Closure below.</b> Fishing for in waters deeper than 120'.
LINGCOD	May 1-June 15 May 21-June 15	Hook and line season only. Min. size 26". Max. size 36". Daily limit 1. Spearfishing season only. Min. size 26". Max. size 36". Daily limit 1.
SURFPERCH	Year-round	No min. size. Daily limit 10. Except SHINER PERCH daily limit 15: not included in BOTTOMFISH limit.
ROCKFISH	CLOSED	
PACIFIC COD, POLLOCK, HAKE	Year-round	No min. size. Daily limit 2 of each species.
CABEZON	May 1-Nov. 30	No min. size. Daily limit 2.
WOLF-EEL, SIXGILL SHARK	CLOSED	SIXGILL SHARK may not be removed from the water.
OTHER FOOD FISH	Year-round	No min. size. Daily limit 2 of each species.
ALL OTHER FISH	Year-round	CLOSED

#### CLOSURES:

Dungeness Bay Fishery and Closure: Waters of Dungeness Bay inside of a line from Dungeness Spit Lighthouse to the #2 Red Buoy, then to the Port Williams boat ramp. Oct. 1-Oct. 31: OPEN to fishing for COHO SALMON. CLOSED to fishing for SALMON at all other times. See Dungeness Bay Fishery above for rules.

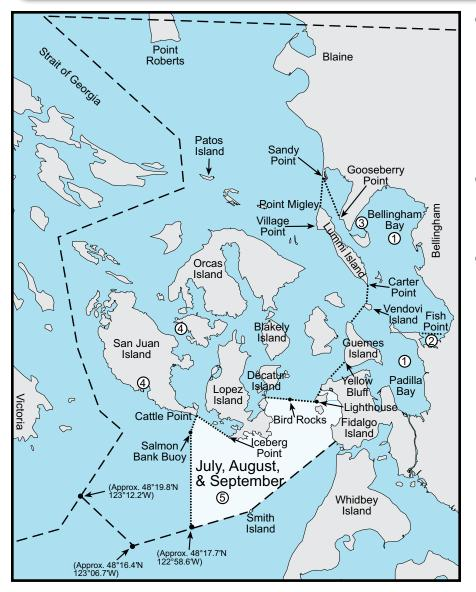
Freshwater Bay Closure: July 1-Oct. 31: waters of Freshwater Bay south of a line from Angeles Point westerly approximately 4 miles to Observatory Point (Bachelor Rock) closed to fishing for ALL finfish.

Port Angeles Harbor Closure: July 1-Oct. 31: waters of Port Angeles Harbor west of a line from the tip of Ediz Hook to the ITT Rayonier Dock closed to fishing for SALMON.

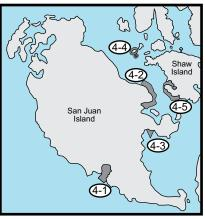
Sequim Bay Closure: Oct. 1-Oct. 31: waters of Sequim Bay south of a line from the southern end of Gibson Spit to the west end of Travis Spit CLOSED to fishing for SALMON.

**Discovery Bay Closure:** Oct. 1-Oct. 31: waters of Discovery Bay south of a line from the Gardiner boat ramp to Beckett Point CLOSED to fishing for SALMON.

# Marine Area 7 Map



- Bellingham Bay Closure and Fishery: Waters of Bellingham and Padilla bays south and east of a line from Gooseberry Pt. to Sandy Pt. to Pt. Migley, from Carter Pt. to north tip of Vendovi Island to Clark Pt., and true west from Yellow Bluff (southwest corner of Guemes Island) to Yellow Bluff Reef Range Marker to Washington State Dept. of Transportation ferry terminal dock east of Shannon Pt. and north of the railroad bridges at Swinomish Slough same rules as Marine Area 7 - ENTIRE AREA, except Apr. 1-Apr. 30 and July 1-Aug. 15: CLOSED to fishing for SALMON. Aug. 16-Oct. 31: OPEN to fishing for SALMON. (see rules for Bellingham Bay Fishery on next page).
- Samish Bay Closure: Waters of Samish Bay lying south of a line running true east from Fish Point - same rules as Marine Area 7 - ENTIRE AREA, except Apr. 1-Apr. 30 and July 1-Oct. 15: CLOSED to fishing for SALMON and Oct. 16-Oct. 31: same rules as Bellingham Bay Fishery.
- 3 Lummi Indian Reservation: Some Indian reservations or portions thereof may be closed to non-Indian fishing and/or access. Be sure to contact the tribal office at (360) 384-1489 for necessary permits and rules.



San Juan Islands Marine Preserve Closed to all shellfish and bottomfish activities (except crabbing in Parks Bay on Shaw Island).

- (4) San Juan Islands Marine Preserve (False Bay, Friday Harbor, Argyle Lagoon, Yellow and Low Islands, and Shaw Island): Closed to all SHELLFISH and BOTTOMFISH activity (except crabbing in Parks Bay on Shaw Island). Yellow and Low Islands also closed to SALMON fishing.
- (4-1) False Bay: The tidelands and bedlands of False Bay on San Juan Island, including all University of Washington (UW)-owned tidelands beginning at a marker 400' east of the east entrance of False Bay and extending to the entrance of False Bay, all UW-owned tidelands and bedlands within a line beginning at the UW marker on the shore at the east entrance of False Bay, projected 500 yards offshore, then northwest to a point 500 yards offshore along a line projected from a UW marker on the shore at the west side of a small peninsula at the west entrance of False Bay, then to shore along the line to the marker, and all UW-owned tidelands west of the marker to a UW marker 600' west of the small peninsula.
- 4.2 **Friday Harbor**: Those tidelands and bedlands adjacent to San Juan Island within a line beginning on the shore 500 yards west of Point Caution, then 500 yards offshore, then south and east following the shoreline to the intersection with a line projected from a UW marker located 100' north of the north entrance of the floating breakwater of the Port of Friday Harbor and projected toward Reid Rock Buoy, then along the line to shore on San Juan Island.
  - 3) Argyle Lagoon: Those UW-owned tidelands and all bedlands enclosed by the inner spit of Argyle Lagoon on San Juan Island.
- Yellow and Low Islands Preserve: All tidelands and bedlands within 300 yards of Yellow Island and 300 yards of Low Island. Also closed to SALMON fishing.
- (4-5) Shaw Island: Those tidelands and bedlands within a line beginning at a UW marker on the shore at Hicks Bay 122°58'15"W longitude, then due south 500 yards, then north and west at a distance of 500 yards from shore to the intersection with a line projected 261° true from a UW marker on the shore of Parks Bay, which passes just south of the unnamed island at the north end of Parks Bay, then along the line to the shore of Shaw Island, including all tidelands and bedlands of Parks Bay south of the line.

# Marine Area 7 - San Juan Islands

(All marine waters north of the Trial Island line described under Area 6 to the United States-Canada boundary)

SALMON - ENTIRE AREA      July 1-July 31      CHINOOK - min size 22: Other SALMON species - no min. size. Daily limit 2: (combined) plus 2 additional PINK. Only 1 CHINOOK may be retained. See South Rosario Strait/Eastern Strait of Juan de Fuca Closure balow. See Bellingham O previous page.        Aug. 1-Sept. 30      CHINOOK - min. size 22: Other SALMON species - no min. size. Daily limit 2: (combined) plus 2 additional PINK. Only 1 CHINOOK may be retained. Release with COHO and CHINA See Southerm Rosario Strait/Bestern Strait of Juan de Fuca Closure and Foldman and Low Islands Preservo and Yollow and Low Islands Preservo and Yollow and Low Islands Preservo and Yollow and Low Islands Preservo previous page.        Det. 1-Apr. 30      CHINOOK - min. size 22: Other SALMON species - no min. size. Daily limit 2: (combined) plus 2: additional PINK. Only 1 CHINOOK See Bellingham Bay Closure and Yollow and Low Islands Preservo on previous page.        Bellingham Bay Fishery (see Qon previous page for boundaries)      Dec. 1-Apr. 30      CHINOOK - min. size 22: Other SALMON species - no min. size. Daily limit 4: (combined). Up to 2 CHINOOK may be retained. Reserve on previous page.        TROUT      Year-round      Catch-and-release except up to 2 hatchery STEELHEAD may be retained.        STURGEON      Year-round      No min. size. No daily limit.        HERRING, SMELT, ANCHOW SARDINE, and SAND LANCE      Year-round      No min. size. No daily limit.        HERRING, SMELT, ANCHOW SARDINE, and SAND LANCE      Year-round      No min. size. Daily limit 1.        Year-round      No min. size. Jo	SPECIES	SEASON	ADDITIONAL RULES
Bellingtam Bay Closure and Fishery, Samish Bay Closure, and Yellow and Low Islands Preserve on previous page.        Dec. 1-Oct. 31      CHINOOK - min. size, 22". Other SALMON species - no min. size. Daily limit 2 (combined). Only 1 CHINOOK may be relamed. Release wild COHO. See Bellingth Bay Closure, and Yellow and Low Islands Preserve on previous page.        Dec. 1-Apr. 30      CHINOOK - min. size, 22". Other SALMON species - no min. size. Daily limit 2 (combined). Release wild CHINOOK may be relamed. Release wild CHINOOK may be relamed. Release wild CHINOOK may be relamed. See Samish Bay Closure on previous page.        Bellingtam Bay Fishery (see Ø on previous page for boundaries)      Aug. 16-Oct. 31      CHINOOK - min. size 22". Other SALMON species - no min. size. Daily limit 4 (combined). Up to 2 CHINOOK may be relamed. See Samish Bay Closure on previous page.        TROUT      Year-round      Catch-and-release except up to 2 hatchery STEELHEAD may be retained.        STURGEON      Year-round      Min. size 38" fork length. Max. size 54" fork length. Daily limit 1. Release GREEN STURGEON.        MACKEREL      Year-round      No min. size. Daily limit 10 bs., all species combined. All SMELT caught must be her danied. ClosED to columbia River SMELT (eulach Her Canadian boundary. For SMELT eulach must be her Canadian boundary. For SMELT (aught point be Telase GREEN STURGEON).        PACIFIC HALIBUT      May 5-May 29      May 5-May 21: Open Thursday through Sturdays ONLY. May 26-May 28. Thursday through Sturdays ONLY. May 26-May 28. Thursday through			CHINOOK - min. size 22". Other SALMON species - no min. size. Daily limit 2 (combined) plus 2 additional PINK. Only 1 CHINOOK may be retained. See Southern Rosario Strait/Eastern Strait of Juan de Fuca Closure below. See Bellingham Bay Closure and Fishery, Samish Bay Closure, and Yellow and Low Islands Preserve
Bay Closure and Fishery, Samish Bay Closure, and Yellow and Low Islands Preserve on previous page.        Dec. 1-Apr. 30      CHINOOK - min. size 22". Other SALMON species - no min. size. Daily limit 2. Combined). Release wild CHINOOK see Bellingham Bay Closure and Fishery and Yellow and Low Islands Preserve on previous page.        Bellingham Bay Fishery (see © on previous page for boundaries)      Aug. 16-Oct. 31      CHINOOK - min. size 22". Other SALMON species - no min. size. Daily limit 4 (combined). Up to 2 CHINOOK may be retained. See Samish Bay Closure and Fishery Samish Bay Closure and Fishery and Yellow and Low Islands Preserve on previous page.        TROUT      Year-round      Catch-and-release except up to 2 hatchery STEELHEAD may be retained.        STURGEON      Year-round      Mo min. size. 28" fork length. Max. size 54" fork length. Daily limit 1. Release GREEN STURGEON.        MACKEREL      Year-round      No min. size. Daily limit.        HERRING, SMELT, ANCHOVY, SARDINE, and SAND LANCE      Year-round      No min. size. Daily limit 10 lbs., all species combined. All SMELT caught must be and count toward the daily limit except CLOSED to Columbia River SMELT (eulach the Canadian boundary, For SMELT, all gear may be used 7 days a week. Dipton may be used 8:00 a.m. Endays through Saturdays ONLY. May 26-May 29: Thursday through Sunday ONLY. No min. size. Daily limit 1.        PACIFIC HALIBUT      May 5-May 29      May 5-May 21-Open Thursdays through Saturdays ONLY. May 26-May 29: Thursday through Sunday ONLY. No min. size. Daily limit 1.        BOTTOMFISH      Year-round season. D		Aug. 1-Sept. 30	CHINOOK - min. size 22". Other SALMON species - no min. size. Daily limit 2 (combined) plus 2 additional PINK. Only 1 CHINOOK may be retained. Release wild COHO, and CHUM. See Southern Rosario Strait/ Eastern Strait of Juan de Fuca Closure below. See Bellingham Bay Closure and Fishery, Samish Bay Closure, and Yellow and Low Islands Preserve on previous page.
and Yellow and Low Islands Preserve on previous page.Bellingham Bay Fishery (see Ø on previous page for boundaries)Aug. 16-Oct. 31CHINOOK - min. size 22". Other SALMON species - no min. size. Daily limit 4 (combined). Up to 2 CHINOOK may be retained. See Samish Bay Closure on previous page.TROUTYear-roundCatch-and-release except up to 2 hatchery STEELHEAD may be retained.STURGEONYear-roundNin. size. 38" fork length. Max. size 54" fork length. Daily limit 1. Release GREEN STURGEON.MACKERELYear-roundNo min. size. No daily limit.HERRING, SMELT, ANCHOVY, SARDINE, and SAND LANCEYear-roundNo min. size. Daily limit 70 lbs., all species combined. All SMELT caught must be et anadian do count toward the daily limit except CLOSED to Columbia River SMELT (eulach HERRING CLOSED year-round north of a line from Sandy Point to Patos Island may be used 8:00 a.m. Fridays through 8:00 a.m. Wednesdays.PACIFIC HALIBUTMay 5-May 29May 5-May 21: Open Thursdays through Baturdays ONLY. May 26-May 29: Thursday through Sunday ONLY. No min. size. Daily limit 1. "Check the WDFW website at wdiw.wa gov or call (360) 902-2700 in March 2012 for updates on the 2012 opening for PACIFIC HALIBUT.BOTTOMFISHYear-round season Daily limit 1 is a total of 15 BOTTOMFISH (see definition page 18) regardless of species, subject to individual limits and seasons shown below. See Closures on previous page. Fishing for BOTTOM prohibited in waters deeper than 120.LINGCODMay 1-June 15Spearfishing season only. Min. size 26". Max. size 36". Daily limit 1. Spearfishing season only. Min. size 26". Max. size 36". Daily limit 1. Spearfishing season only. Min. size 26". Max. size 36". Daily limit 1. Spearfishin		Oct. 1-Oct. 31	CHINOOK - min. size 22". Other SALMON species - no min. size. Daily limit 2 (combined). Only 1 CHINOOK may be retained. Release wild COHO. See Bellingham Bay Closure and Fishery, Samish Bay Closure, and Yellow and Low Islands Preserve on previous page.
(see Ø on previous page for boundaries)    (combined). Up to 2 CHINOOK may be retained. See Samish Bay Clósure on previous page.      TROUT    Year-round    Catch-and-release except up to 2 hatchery STEELHEAD may be retained.      STURGEON    Year-round    Min. size 38" fork length. Max. size 54" fork length. Daily limit 1. Release GREEN STURGEON.      MACKEREL    Year-round    No min. size. No daily limit.      HERRING, SMELT, ANCHOVY, SARDINE, and SAND LANCE    Year-round    No min. size. Daily limit 10 lbs., all species combined. All SMELT caught must be retained.      PACIFIC HALIBUT    Year-round    No min. size. Daily limit to lbs., all species combined. All SMELT caught must be retained.      PACIFIC HALIBUT    May 5-May 29    May 5-May 21: Open Thursdays through 8:00 a.m. Wednesdays.      PACIFIC HALIBUT    May 5-May 29    May 5-May 20 or call (360) 902-2700 in March 2012 for updates on the 2012 opening for PACIFIC HALIBUT.      BOTTOMFISH    Year-round season. Daily limit is a total of 15 BOTTOMFISH (see definition page 18) regardless of species, subject to individual limits and season only. Min. size 26". Max. size 36". Daily limit 1.      SURFPERCH    Year-round    No min. size. Daily limit 10. Except SHINER PERCH daily limit 1.      SURFPERCH    Year-round    No min. size. Daily limit 10. Except SHINER PERCH daily limit 1.      SURFPERCH    Year-round    No min. size. Daily limit 2 of each species		Dec. 1-Apr. 30	CHINOOK - min. size 22". Other SALMON species - no min. size. Daily limit 2 (combined). Release wild CHINOOK. See Bellingham Bay Closure and Fishery, and Yellow and Low Islands Preserve on previous page.
STURGEON    Year-round    Min. size 38" fork length. Max. size 54" fork length. Daily limit 1. Release GREEN      MACKEREL    Year-round    No min. size. No daily limit.      HERRING, SMELT, ANCHOVY, SARDINE, and SAND LANCE    Year-round    No min. size. Daily limit 10 bs., all species combined. All SMELT caught must be and count toward the daily limit except CLOSED to Columbia River SMELT (eulach HERRING - CLOSED year-round north of a line from Sandy Point to Patos Island the Canadian boundary. For SMELT. Jig gear may be used 7 days a week. Dipne may be used 8:00 a.m. Fridays through 8:00 a.m. Wednesdays.      PACIFIC HALIBUT    May 5-May 29    May 5-May 21: Open Thursdays through Saturdays ONLY. May 26-May 29: Thursday through Sunday ONLY. No min. size. Daily limit 1.      *Check the WDFW website at wdfiwwa.gov or call (360) 902-2700 in March 2012 for updates on the 2012 opening for PACIFIC HALIBUT.    Year-round season. Daily limit is a total of 15 BOTTOMFISH (see definition page 18) regardless of species. Subject to individual limits and season shown below. See closures on previous page. Fishing for BOTTOM May 1-June 15      BOTTOMFISH    Year-round    No min. size. Daily limit 10. Except SHINER PERCH daily limit 1.      SURFPERCH    Year-round    No min. size. Daily limit 2 of each species.      CADSED    PACIFIC COD, POLLOCK, HAKE    Year-round      PACIFIC COD, POLLOCK, HAKE    Year-round    No min. size. Daily limit 2.      WOLF-EEL, SIXGILL SHARK    CLOSED    SIXGILL SHARK may not be removed	(see 🛈 on previous page for	Aug. 16-Oct. 31	(combined). Up to 2 CHINOOK may be retained. See Samish Bay Closure on
MACKERELYear-roundNo min. size. No daily limit.HERRING, SMELT, ANCHOVY, SARDINE, and SAND LANCEYear-roundNo min. size. Daily limit 10 lbs., all species combined. All SMELT caught must be and count toward the daily limit except CLOSED to Columbia River SMELT (eulach HERRING CLOSED year-round north of a line from Sandy Point to Patols Island the Canadian boundary. For SMELT: Jig gear may be used 7 days a week. Dipne may be used 8:00 a.m. Vednesdays.PACIFIC HALIBUTMay 5-May 29May 5-May 21: Open Thursdays through Saturdays ONLY. May 26-May 29: Thursday through Sundary ONLY. No min. size. Daily limit 1. "Check the WDFW website at wdfw.wa.gov or call (360) 902-2700 in March 2012 for updates on the 2012 opening for PACIFIC HALIBUTBOTTOMFISHYear-round season. Daily limit is a total of 15 BOTTOMFISH (see definition page 18) regardless of species, subject to individual limits and season shown below. See closures on previous page. Fishing for BOTTOM prohibited in waters deeper than 120'.LINGCODMay 1-June 15Hook and line season only. Min. size 26". Max. size 36". Daily limit 1. Spearfishing season only. Min. size 26". Max. size 36". Daily limit 1. Spearfishing season only. Min. size 26". Max. size 36". Daily limit 1. Spearfishing season only. Min. size 26". Max. size 36". Daily limit 1. Spearfishing season only. Min. size 26". Max. size 36". Daily limit 1. Spearfishing season only. Min. size 26". Max. size 36". Daily limit 1. Spearfishing season only. Min. size 26". Max. size 36". Daily limit 1. Spearfishing season only. Min. size 26". Max. size 36". Daily limit 1. Spearfishing season only. Min. size 26". Max. size 36". Daily limit 1. Spearfishing season only. Min. size 26". Max. size 36". Daily limit 1. Spearfishing season only. Min. size 26". Max. size 36". Daily limit 2. <b< td=""><td>TROUT</td><td>Year-round</td><td>Catch-and-release except up to 2 hatchery STEELHEAD may be retained.</td></b<>	TROUT	Year-round	Catch-and-release except up to 2 hatchery STEELHEAD may be retained.
HERRING, SMELT, ANCHOVY, SARDINE, and SAND LANCEYear-roundNo min. size. Daily limit 10 lbs., all species combined. All SMELT caught must be and count toward the daily limit except CLOSED to Columbia River SMELT (eulach HERRING CLOSED year-round north of a line from Sandy Point to Patos Island 	STURGEON	Year-round	Min. size 38" fork length. Max. size 54" fork length. Daily limit 1. Release GREEN STURGEON.
SARDINE, and SAND LANCEand count toward the daily limit except CLOSED to Columbia River SMELT (eulach HERRING - CLOSED year-round north of a line from Sandy Point to Patos Island the Canadian boundary. For SMELT: Jig gear may be used 7 days a week. Dipter may be used 8:00 a.m. Fridays through 8:00 a.m. Wednesdays.PACIFIC HALIBUTMay 5-May 29May 5-May 21: Open Thursdays through Saturdays ONLY. May 26-May 29: Thursday through Sunday ONLY. No min. size. Daily limit 1. *Check the WDFW website at wdfwwa.gov or call (360) 902-2700 in March 2012 for updates on the 2012 opening for PACIFIC HALIBUT.BOTTOMFISHYear-round season. Daily limit is a total of 15 BOTTOMFISH (see definition page 18) regardless of species, subject to individual limits and seasons shown below. See closures on previous page. Fishing for BOTTOM prohibited in waters deeper than 120'.LINGCODMay 1-June 15 May 21-June 15Hook and line season only. Min. size 26". Max. size 36". Daily limit 1. Spearfishing season only. Min. size 26". Max. size 36". Daily limit 1.SURFPERCHYear-roundNo min. size. Daily limit 10. Except SHINER PERCH daily limit 15: not included in BOTTOMFISH limit.ROCKFISHCLOSEDNo min. size. Daily limit 2 of each species.PACIFIC COD, POLLOCK, HAKEYear-roundNo min. size. Daily limit 2.WOLF-EEL, SIXGILL SHARKCLOSEDSIXGILL SHARK may not be removed from the water.OTHER FOOD FISHYear-roundNo min. size. Daily limit 2.	MACKEREL	Year-round	No min. size. No daily limit.
through Sunday ONLY. No min. size. Daily limit 1.*Check the WDFW website at wdfw.wa.gov or call (360) 902-2700 in March 2012 for updates on the 2012 opening for PACIFIC HALIBUT.BOTTOMFISHYear-round season. Daily limit is a total of 15 BOTTOMFISH (see definition page 18) regardless of species, subject to individual limits and seasons shown below. See closures on previous page. Fishing for BOTTOMI Spearfishing season only. Min. size 26". Max. size 36". Daily limit 1.LINGCODMay 1-June 15Hook and line season only. Min. size 26". Max. size 36". Daily limit 1.SURFPERCHYear-roundNo min. size. Daily limit 10. Except SHINER PERCH daily limit 15: not included in BOTTOMFISH limit.ROCKFISHCLOSEDPACIFIC COD, POLLOCK, HAKEYear-roundPACIFIC COD, POLLOCK, HAKEYear-roundNo min. size. Daily limit 2 of each species.WOLF-EEL, SIXGILL SHARKCLOSEDSIXGILL SHARK may not be removed from the water.OTHER FOOD FISHYear-roundNo min. size. Daily limit 2.		Year-round	No min. size. Daily limit 10 lbs., all species combined. All SMELT caught must be kept and count toward the daily limit except <b>CLOSED</b> to Columbia River SMELT (eulachon). HERRING - CLOSED year-round north of a line from Sandy Point to Patos Island to the Canadian boundary. <b>For SMELT:</b> Jig gear may be used 7 days a week. Dipnets may be used 8:00 a.m. Fridays through 8:00 a.m. Wednesdays.
PACIFIC HALIBUT.BOTTOMFISHYear-round season. Daily limit is a total of 15 BOTTOMFISH (see definition page 18) regardless of species, subject to individual limits and seasons shown below. See closures on previous page. Fishing for BOTTOMLINGCODMay 1-June 15 May 21-June 15Hook and line season only. Min. size 26". Max. size 36". Daily limit 1. Spearfishing season only. Min. size 26". Max. size 36". Daily limit 1.SURFPERCHYear-roundNo min. size. Daily limit 10. Except SHINER PERCH daily limit 15: not included in BOTTOMFISH limit.ROCKFISHCLOSEDNo min. size. Daily limit 2 of each species.PACIFIC COD, POLLOCK, HAKEYear-roundNo min. size. Daily limit 2.WOLF-EEL, SIXGILL SHARKCLOSEDSIXGILL SHARK may not be removed from the water.OTHER FOOD FISHYear-roundNo min. size. Daily limit 2.	PACIFIC HALIBUT	May 5-May 29	May 5-May 21: Open Thursdays through Saturdays ONLY. May 26-May 29: Thursday through Sunday ONLY. No min. size. Daily limit 1.
Subject to individual limits and seasons shown below. See closures on previous page. Fishing for BOTTOMI prohibited in waters deeper than 120'.LINGCODMay 1-June 15 May 21-June 15Hook and line season only. Min. size 26". Max. size 36". Daily limit 1. Spearfishing season only. Min. size 26". Max. size 36". Daily limit 1.SURFPERCHYear-roundNo min. size. Daily limit 10. Except SHINER PERCH daily limit 15: not included in BOTTOMFISH limit.ROCKFISHCLOSEDPACIFIC COD, POLLOCK, HAKEYear-roundNo min. size. Daily limit 2 of each species.CABEZONMay 1-Nov. 30No min. size. Daily limit 2.WOLF-EEL, SIXGILL SHARKCLOSEDSIXGILL SHARK may not be removed from the water.OTHER FOOD FISHYear-roundNo min. size. Daily limit 2 of each species.			e at wdfw.wa.gov or call (360) 902-2700 in March 2012 for updates on the 2012 opening for
May 21-June 15Spearfishing season only. Min. size 26". Max. size 36". Daily limit 1.SURFPERCHYear-roundNo min. size. Daily limit 10. Except SHINER PERCH daily limit 15: not included in BOTTOMFISH limit.ROCKFISHCLOSEDPACIFIC COD, POLLOCK, HAKEYear-roundNo min. size. Daily limit 2 of each species.PACIFIC COD, POLLOCK, HAKEYear-roundNo min. size. Daily limit 2.No min. size. Daily limit 2.WOLF-EEL, SIXGILL SHARKCLOSEDSIXGILL SHARK may not be removed from the water.OTHER FOOD FISHYear-roundNo min. size. Daily limit 2 of each species.	BOTTOMFISH	subject to individual limits	and seasons shown below. See closures on previous page. Fishing for BOTTOMFISH
BOTTOMFISH limit.ROCKFISHCLOSEDPACIFIC COD, POLLOCK, HAKEYear-roundNo min. size. Daily limit 2 of each species.CABEZONMay 1-Nov. 30No min. size. Daily limit 2.WOLF-EEL, SIXGILL SHARKCLOSEDSIXGILL SHARK may not be removed from the water.OTHER FOOD FISHYear-roundNo min. size. Daily limit 2 of each species.	LINGCOD		Hook and line season only. Min. size 26". Max. size 36". Daily limit 1. Spearfishing season only. Min. size 26". Max. size 36". Daily limit 1.
PACIFIC COD, POLLOCK, HAKEYear-roundNo min. size. Daily limit 2 of each species.CABEZONMay 1-Nov. 30No min. size. Daily limit 2.WOLF-EEL, SIXGILL SHARKCLOSEDSIXGILL SHARK may not be removed from the water.OTHER FOOD FISHYear-roundNo min. size. Daily limit 2 of each species.	SURFPERCH	Year-round	
CABEZONMay 1-Nov. 30No min. size. Daily limit 2.WOLF-EEL, SIXGILL SHARKCLOSEDSIXGILL SHARK may not be removed from the water.OTHER FOOD FISHYear-roundNo min. size. Daily limit 2 of each species.	ROCKFISH	CLOSED	
WOLF-EEL, SIXGILL SHARK    CLOSED    SIXGILL SHARK may not be removed from the water.      OTHER FOOD FISH    Year-round    No min. size. Daily limit 2 of each species.	PACIFIC COD, POLLOCK, HAKE	Year-round	No min. size. Daily limit 2 of each species.
OTHER FOOD FISH      Year-round      No min. size. Daily limit 2 of each species.	CABEZON	May 1-Nov. 30	No min. size. Daily limit 2.
	WOLF-EEL, SIXGILL SHARK	CLOSED	SIXGILL SHARK may not be removed from the water.
	OTHER FOOD FISH	Year-round	No min. size. Daily limit 2 of each species.
	ALL OTHER FISH	Year-round	CLOSED

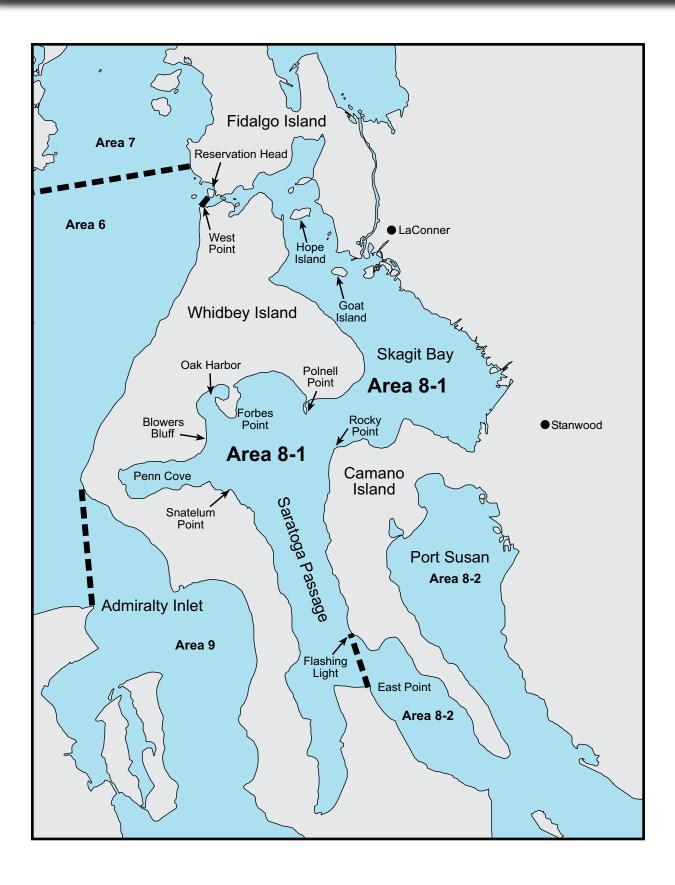
Southern Rosario Strait/Eastern Strait of Juan de Fuca Closure: Waters of Area 7 in Rosario Strait and the eastern portion of the Strait of Juan de Fuca southerly of a line running true south from the westernmost point on Fidalgo Head to Burrows Island, then westerly and southerly along the shore of Burrows Island to the Burrows Island Lighthouse, then westerly to Bird Rocks, then westerly from Bird Rocks to the southernmost point on Decatur Island, then southerly across Lopez Pass to Lopez Island and following the shore of Lopez Island southerly and westerly to Iceberg Point, then from Iceberg Point to Cattle Point, then south southwest to the Salmon Bank Buoy, and then true south from the Salmon Bank Buoy to the Area 7 boundary - July 1-Sept. 30: CLOSED to fishing for SALMON. Oct. 1-June 30: same rules as Marine Area 7 - ENTIRE AREA.



Recreational anglers and boaters are not exempt from laws protecting killer whales and other marine mammals. Know the laws.

Learn more at <u>www.nwr.noaa.gov/marine-mammals</u> or <u>wdfw.wa.gov/conservation/orca</u>

# Marine Area 8-1 Map



# Marine Area 8-1 - Deception Pass, Hope Island, and Skagit Bay

(From West Point to Reservation Head eastward through Deception Pass, including all waters of Swinomish Slough and Skagit Bay, and the portion of Saratoga Passage north and west of a line from East Point Light to light on Camano Island (Saratoga Pass light #4 FI Red 4 Sec))

SPECIES	SEASON	ADDITIONAL RULES
SALMON - ENTIRE AREA	Aug. 1-Sept. 30	No min. size. Daily limit 2 (combined) plus 2 additional PINK. Release CHINOOK.
	Oct. 1-Oct. 31	No min. size. Daily limit 2 (combined). Release CHINOOK.
	Nov. 1-Apr. 30	CHINOOK - min. size 22". Other SALMON species - no min. size. Daily limit 2 (combined). Release wild CHINOOK.
TROUT	Year-round	Catch-and-release except up to 2 hatchery STEELHEAD may be retained.
STURGEON	Year-round	Min. size 38" fork length. Max. size 54" fork length. Daily limit 1. Release GREEN STURGEON.
MACKEREL	Year-round	No min. size. No daily limit.
HERRING, SMELT, ANCHOVY, SARDINE, and SAND LANCE	Year-round	No min. size. Daily limit 10 lbs., all species combined. All SMELT caught must be kept and count toward the daily limit except <b>CLOSED</b> to Columbia River SMELT (eulachon). <b>For SMELT:</b> Jig gear may be used 7 days a week. Dipnets may be used 8:00 a.m. Fridays through 8:00 a.m. Wednesdays.
PACIFIC HALIBUT	May 5-May 29	May 5-May 21: Open Thursdays through Saturdays ONLY. May 26-May 29: Thursday through Sunday ONLY. No min. size. Daily limit 1.
	*Check the WDFW website PACIFIC HALIBUT.	e at <u>wdfw.wa.gov</u> or call (360) 902-2700 in March 2012 for updates on the 2012 opening for
BOTTOMFISH	Year-round season. Daily limit is a total of 15 BOTTOMFISH (see definition page 18) regardless of species, subject to individual limits and seasons shown below. Fishing for BOTTOMFISH prohibited in waters deeper than 120'.	
LINGCOD	May 1-June 15 May 21-June 15	Hook and line season only. Min. size 26". Max. size 36". Daily limit 1. Spearfishing season only. Min. size 26". Max. size 36". Daily limit 1.
SURFPERCH	Year-round	No min. size. Daily limit 10. Except SHINER PERCH daily limit 15: not included in BOTTOMFISH limit.
ROCKFISH	CLOSED	
PACIFIC COD, POLLOCK, HAKE, WOLF-EEL, SIXGILL SHARK	CLOSED	SIXGILL SHARK may not be removed from the water.
CABEZON	May 1-Nov. 30	No min. size. Daily limit 2.
OTHER FOOD FISH	Year-round	No min. size. Daily limit 2 of each species.
ALL OTHER FISH	Year-round	CLOSED



#### **Pacific Cod**

Brown to grey body with lighter mottling. Three fins on back and a large "whisker" under lower jaw. Also called true cod and grey cod.



#### Cabezon

Body olive green to grey with lighter mottling. Two fins on back. Skin flap between nostrils. Small teeth.



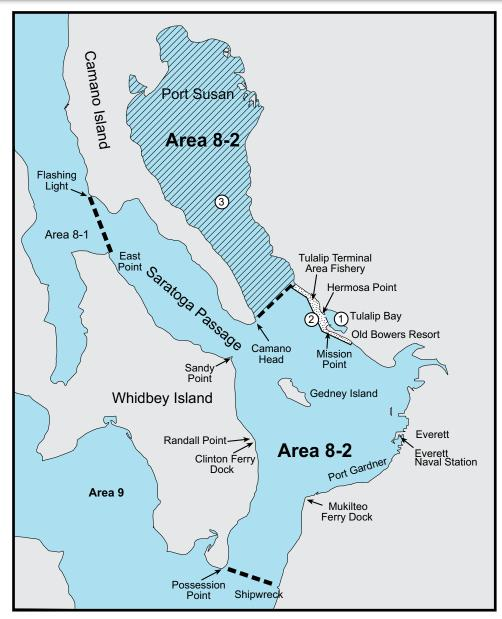
#### **Pacific Hake**

Body dark or silver grey becoming silvery below. Two fins on back, the second being deeply notched. Black inside mouth. Large mouth with sharp teeth. Also called whiting.



#### Walleye Pollock Body brown with mottling, usually with several stripes along the body. Three fins on back. The "whisker" under lower jaw is absent or very small. Large eye with small pupil.

# Marine Area 8-2 Map



Tulalip Bay Closure: Closed to all fishing east of a line from Mission Point to Hermosa Point.

**Tulalip Terminal Area Fishery:** Waters adjacent to Tulalip Bay west of a line from Mission Point to Hermosa Point, and within 2,000' from shore between the pilings at Old Bower's Resort (on the south) to the fishing boundary marker located approximately 1.4 miles northwest of Hermosa Point (on the north). Same rules as Marine Area 8-2 - ENTIRE AREA, except June 4-Sept. 26. See Tulalip Terminal Area Fishery on next page for rules from June 4-Sept. 26.

Port Susan Closure: Oct. 1-Oct. 31: Waters of Marine Area 8-2 north of line from Camano Head to the fishing boundary marker located approximately 1.4 miles north of Hermosa Point CLOSED to fishing for SALMON.



Body dark brown, grey or green with mottling on sides. A single long fin on back with only one notch. Large mouth with large teeth. Can reach five feet in length.

#### **Dogfish Shark**

Dark brown upper body with white belly, white spots sometimes on upper body. Single prominent spines in front of each dorsal fin. Lacks an anal fin.

(1)

(2)

# Marine Area 8-2 - Port Susan and Port Gardner

(East of East Point Light-Camano Island Light line (described in Area 8-1) and north of the Possession Point-Shipwreck line)

SPECIES	SEASON	ADDITIONAL RULES
SALMON - ENTIRE AREA	Aug. 1-Sept. 30	No min. size. Daily limit 2 (combined) <b>plus</b> 2 additional PINK. Release CHINOOK. See Tulalip Terminal Area Fishery and Tulalip Bay Closure on previous page.
	Oct. 1-Oct. 31	No min. size. Daily limit 2 (combined). Release CHINOOK. See Port Susan and Tulalip Bay closures on previous page.
	Nov. 1-Apr. 30	CHINOOK - min. size 22". Other SALMON species - no min. size. Daily limit 2 (combined). Release wild CHINOOK. See Tulalip Bay Closure on previous page.
Tulalip Terminal Area Fishery (see ② on previous page for boundaries)	June 3-June 18 June 20-Sept. 5	<b>Open Fridays through Noon Mondays ONLY. CLOSED JUNE 19.</b> CHINOOK - min. size 22". Other SALMON species - no min. size. Daily limit 2 (combined) <b>plus</b> 2 additional PINK. <b>See Tulalip Bay Closure on previous page.</b>
	Sept. 10-Sept. 25	Open Saturdays and Sundays ONLY. CHINOOK - min. size 22". Other SALMON species - no min. size. Daily limit 2 (combined) plus 2 additional PINK. See Tulalip Bay Closure on previous page.
TROUT	Year-round	Catch-and-release except up to 2 hatchery STEELHEAD may be retained.
STURGEON	Year-round	Min. size 38" fork length. Max. size 54" fork length. Daily limit 1. Release GREEN STURGEON.
MACKEREL	Year-round	No min. size. No daily limit.
HERRING, SMELT, ANCHOVY, SARDINE, and SAND LANCE	Year-round	No min. size. Daily limit 10 lbs., all species combined. All SMELT caught must be kept and count toward the daily limit except <b>CLOSED</b> to Columbia River SMELT (eulachon). <b>For SMELT:</b> Jig gear may be used 7 days a week. Dipnets may be used 8:00 a.m. Fridays through 8:00 a.m. Wednesdays.
PACIFIC HALIBUT	May 5-May 29	May 5-May 21: Open Thursdays through Saturdays ONLY. May 26-May 29: Thursday through Sunday ONLY. No min. size. Daily limit 1.
	*Check the WDFW website PACIFIC HALIBUT.	e at wdfw.wa.gov or call (360) 902-2700 in March 2012 for updates on the 2012 opening for
BOTTOMFISH	subject to individual limits	Imit is a total of 15 BOTTOMFISH (see definition page 18) regardless of species, and seasons shown below. <b>See Tulalip Bay closure on previous page</b> . Fishing for in waters deeper than 120'.
LINGCOD	May 1-June 15 May 21-June 15	Hook and line season only. Min. size 26". Max. size 36". Daily limit 1. Spearfishing season only. Min. size 26". Max. size 36". Daily limit 1.
SURFPERCH	Year-round	No min. size. Daily limit 10. Except SHINER PERCH daily limit 15: not included in BOTTOMFISH limit.
ROCKFISH	CLOSED	
PACIFIC COD, POLLOCK, HAKE, WOLF-EEL, SIXGILL SHARK	CLOSED	SIXGILL SHARK may not be removed from the water.
CABEZON	May 1-Nov. 30	No min. size. Daily limit 2.
OTHER FOOD FISH	Year-round	No min. size. Daily limit 2 of each species.
ALL OTHER FISH	Year-round	CLOSED

**Pile Perch** 



Size: up to 17" Color: dusky to silvery gray, with dark bar in middle of body.

Look for: deeply forked tail and dark spot on gill cover.



**Striped Perch** 

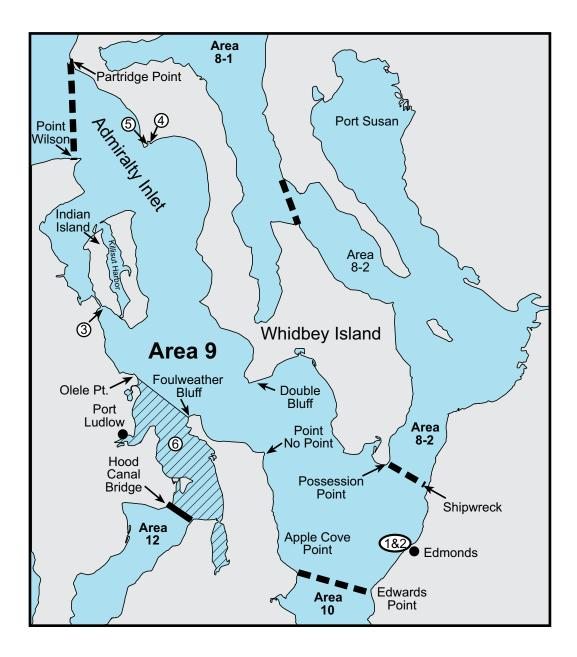
Size: up to 15" Color: blue and yellow stripes on side of body. Look for: bright color pattern.

Sanddab



Size: up to 16" Color: one side is off-white; other side is brown with mottling. Look for: left-eyed fish, squared caudal fin.

# Marine Area 9 Map



- Edmonds Public Fishing Pier: Waters inside a line from the boundary marker on the north breakwater to the southernmost marker buoy; then to the north end of the city of Edmonds public beach, CLOSED to fishing for food fish and to the harvest of SHELLFISH except when fishing from the pier.
- (2) Brackett's Landing Shoreline Sanctuary: Bedlands and tidelands owned by the city of Edmonds at Brackett's Landing Shoreline Sanctuary and the water column above them, including all of the area known as Edmonds Underwater Park, CLOSED to all harvest.
- (3) Port Townsend Ship Canal/Portage Canal: Tidelands on the eastern shore of the canal between Port Townsend Bay and Oak Bay.
- (4) Keystone Conservation Area: All waters, bedlands, and tidelands from Extreme High Water (EHW) out to 600' offshore of EHW that are located between the jetty at Keystone Harbor and the eastern side of the old military wharf (located east of the jetty), CLOSED to all harvest.
- 6 Admiralty Head Marine Preserve: All waters and bedlands below the Extreme Low Water starting at the extreme low tide line at 48°9.46'N, 122°40.88'W at the sign (in Fort Casey State Park), extending 400 yards offshore and northward parallel to the beach for 0.6 nautical miles. CLOSED to all harvest except sea urchins and sea cucumbers.
- 6 **Hood Canal Closure:** Waters of Area 9 south of a line from Foulweather Bluff to Olele Point, July 16-Aug. 31: CLOSED to fishing for SALMON except lawful to fish from shore between the Hood Canal Bridge and the northern boundary of Salsbury Point Park.

# Marine Area 9 - Admiralty Inlet

(All waters inside and south of the Partridge Point – Point Wilson line, south and west of a line from Possession Point 110° true to shipwreck, north of the Hood Canal Bridge, and north of the Apple Cove Point-Edwards Point line.)

SPECIES	SEASON	ADDITIONAL RULES
SALMON - ENTIRE AREA	July 16-Aug. 31	CHINOOK - min. size 22". Other SALMON species - no min. size. Daily limit 2 (combined) plus 2 additional PINK. Release wild CHINOOK and CHUM. CLOSED south of a line from Foulweather Bluff to Olele Point, except lawful to fish from shore between the Hood Canal Bridge and the northern boundary of Salsbury Point Park; daily limit 2 (combined), plus 2 additional PINK. Release CHINOOK and CHUM
	Sept. 1-Sept. 30	No min. size. Daily limit 2 (combined) $\textbf{plus}$ 2 additional PINK. Release CHINOOK and CHUM.
	Oct. 1-Oct. 31	No min. size. Daily limit 2 (combined). Release CHINOOK.
	Nov. 1-Nov. 30	CHINOOK - min. size 22". Other SALMON species - no min. size. Daily limit 2 (combined). Release wild CHINOOK.
	Jan. 16-Apr. 15	CHINOOK - min. size 22". Other SALMON species - no min. size. Daily limit 2 (combined). Release wild CHINOOK.
Edmonds Public Fishing Pier	Year-round	CHINOOK - min. size 22". Other SALMON species - no min. size. Daily limit 2 (combined). Only 1 CHINOOK may be retained. July 1-Sept. 30: daily limit may include 2 additional PINK. Aug. 1-Sept. 30: release CHUM.
TROUT	Year-round	Catch-and-release except up to 2 hatchery STEELHEAD may be retained.
STURGEON	Year-round	Min. size 38" fork length. Max. size 54" fork length. Daily limit 1. Release GREEN STURGEON.
MACKEREL	Year-round	No min. size. No daily limit.
HERRING, SMELT, ANCHOVY, SARDINE, and SAND LANCE	Year-round	No min. size. Daily limit 10 lbs., all species combined. All SMELT caught must be kept and count toward the daily limit except <b>CLOSED</b> to Columbia River SMELT (eulachon). <b>For SMELT:</b> Jig gear may be used 7 days a week. Dipnets may be used 8:00 a.m. Fridays through 8:00 a.m. Wednesdays.
PACIFIC HALIBUT	May 5-May 29	May 5-May 21: Open Thursdays through Saturdays ONLY. May 26-May 29: Thursday through Sunday ONLY. No min. size. Daily limit 1.
	*Check the WDFW website PACIFIC HALIBUT.	e at wdfw.wa.gov or call (360) 902-2700 in March 2012 for updates on the 2012 opening for
BOTTOMFISH	Year-round season. Daily subject to individual limits 120'.	limit is a total of 15 BOTTOMFISH (see definition page 18) regardless of species, and seasons shown below. Fishing for BOTTOMFISH prohibited in waters deeper than
LINGCOD	May 1-June 15 May 21-June 15	Hook and line season only. Min. size 26". Max. size 36". Daily limit 1. Spearfishing season only. Min. size 26". Max. size 36". Daily limit 1.
SURFPERCH	Year-round	No min. size. Daily limit 10. Except SHINER PERCH daily limit 15: not included in BOTTOMFISH limit.
ROCKFISH	CLOSED	
PACIFIC COD, POLLOCK, HAKE, WOLF-EEL, SIXGILL SHARK	CLOSED	SIXGILL SHARK may not be removed from the water.
CABEZON	May 1-Nov. 30	No min. size. Daily limit 2.
OTHER FOOD FISH	Year-round	No min. size. Daily limit 2 of each species.
ALL OTHER FISH	Year-round	CLOSED

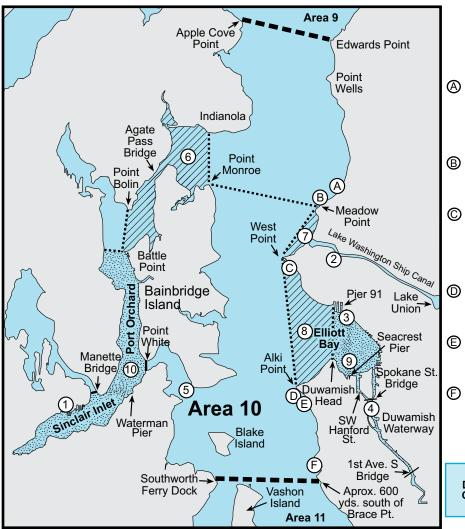


# ABALONE CAN NOT BE LEGALLY HARVESTED

The fishery for pinto (aka northern) abalone has been closed since 1994 in order to reverse population declines. Even with the closure, populations have continued to collapse. Between 1992 and early 2009, abalone populations have fallen by as much as 83%. Efforts are underway to restore this important species and in order for restoration to succeed, we must protect all remaining wild abalone. A suite of partners has created a hatchery program to raise and outplant juvenile abalone, but this program relies on wild abalone as parents for hatchery production. Wild abalone, particularly those found in small groups or aggregations, are critical for natural spawning and recovery. Abalone are sensitive to any physical disturbance. If you see one, please do not disturb it. Pinto abalone are listed as a State Candidate Species, a State Species of Greatest Conservation Need and a federal Species of Concern.

**EVERY INDIVIDUAL IS NEEDED FOR THE FUTURE OF THIS SPECIES HELP US TO RESTORE ABALONE FOR GENERATIONS TO COME!** Learn more: HTTP://PINTOABALONE.ORG Anonymously report poaching: 1-877-933-9847 (Washington); 1-800-465-4336 (B.C.) 119

# Marine Area 10 Map



 Puget Sound Naval Shipyard at Bremerton: All waters within 150' of the pier head line CLOSED to fishing for food fish at all times.

- (2) Chittenden Locks Closure: Waters between Chittenden Locks and the Burlington-Northern Railroad bridge CLOSED to fishing. It is illegal to fish for food fish east of a line which is parallel to the Burlington-Northern Railroad bridge and approximately 175' west of the bridge, and which runs through the wooden piling tower structure near the south shore (west of the Chittenden Locks).
- Elliott Bay Public Fishing Pier: Waters within 100 yards of the Elliott Bay Public Fishing Pier CLOSED to fishing for food fish and the harvest of SHELLFISH except when fishing from the pier.
- Ouwarnish Waterways Special Rules: a) Downstream of 1st Ave. South Bridge is part of Marine Area 10. Record SALMON caught here as Marine Area 10 on your catch record card. b) July 1-Aug. 18: CLOSED to fishing for SALMON. c) Aug. 19-Aug. 28: same rules as Elliott Bay Fishery plus the additional restrictions listed in this section. d) Aug. 29-Aug. 31: CLOSED to fishing for SALMON. e) Sept. 1-Oct. 31: same rules as Area 10 Entire Area plus the additional restrictions listed in this section. f) Nov. 1-June 30: same rules as Area 10 Entire Area. g) Additional restrictions Aug. 19-Oct. 31: from the 1st Ave. South Bridge downstream to an eastwest line through SW Hanford St. on Harbor Island (including waters at the Spokane St. Bridge) - night closure, unlawful to use forage fish jig gear, anti-snagging rule, and only salmon hooked inside the mouth may be retained.
- (5) Orchard Rocks Conservation Area: Waters and bedlands of Rich Passage within a 400 yard radius of Orchard Rocks CLOSED to all harvest. Closure does not affect privately owned fish in net pens and the harvest of clams, oysters, and mussels by tideland owners and their families.

Seattle Marine Preserves: Note signs at beach entrances. The area from high tide to minus 4.5' (extreme low water) between the coordinates listed below is closed to harvest except for finfish by hook and line.

 Carkeek Park Marine Preserve 122°22'49.0"W, 47°42'31.7"N to a sign at 122°22'47.41"W, 47°42'43.51"N
 <u>AND</u> 200 yards of beach starting 300 yards north of 122°22'47.41"W, 47°42'43.51"N

 Golden Gardens Marine Preserve
 122°24'07.2"W, 47°41'51.8"N south to the walkway sign

 Discovery Park Marine Preserve 122°25'31.7"W, 47°39'26.8"N northeast to the sign at sidewalk
 <u>AND</u> 122°25'20.7"W, 47°40'3.3"N to a sign posted at 122°25'4.2"W, 47°40'11.1"N

Richey Viewpoint Marine Preserve From the north edge of the park at 122°25'8.8"W, 47°34'30.0"N to 122°24'49.0"W, 47°34'20.2"N

Emma Schmitz Memorial Marine Preserve The residential property fence at 122°24'26.5"W, 47°33'53.5"N south to SW Oregon St.

Eincoln Park Marine Preserve The flagpole at 122°24'05.0"W, 47°31'49.8"N to the sign posted at 122°23'40.4"W, 47°31'33.1"N

See DOH Fish Consumption advisories for Dyes Inlet (Ostrich Bay), Eagle Harbor, King County, Manchester State Park, and Sinclair Inlet, page 30.

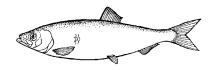
- 6 Agate Pass Area: Jan. 1-Mar. 31: catch-and-release and fly fishing only in waters west of a line from Point Monroe to Indianola and east of a line from Point Bolin to Battle Point. Lead-core line prohibited.
- Shilshole Bay Closure: July 1-Aug. 31: waters of Shilshole Bay southeast of a line from Meadow Point to West Point CLOSED to fishing for SALMON.
- Elliott Bay Closure: Waters of Elliott Bay east of a line from West Point to Alki Point: a) July 1-Aug. 18: CLOSED to fishing for SALMON.
  b) Aug. 19-Aug. 28: CLOSED to fishing for SALMON, except Elliott Bay fishery. See Elliott Bay fishery on next page for rules and limits from Aug. 19-Aug. 28. See Elliott Bay Fishery Area below for a description of the open area. c) Aug. 29-Aug. 31: CLOSED to fishing for SALMON. d) Sept. 1-June 30: same rules as Marine Area 10 Entire Area.
- Elliott Bay Fishery: Waters east of a line from West Point to Alki Point including the Duwamish Waterways upstream to the Spokane St. Bridge:
   a) July 1-Aug. 18: CLOSED to fishing for SALMON.
   b) Aug. 19-Aug. 28: CLOSED to fishing for SALMON, except open to fishing for SALMON Friday through Sunday each week. See Elliott Bay fishery on next page for rules and limits from Aug. 19-Aug. 28. c) Aug. 29-Aug. 31: CLOSED to fishing for SALMON.
   d) Sept. 1-June 30: same rules as Marine Area 10 - Entire Area.
   e) See special rules for the Duwamish Waterways on this page.
- Sinclair Inlet Fishery: Waters of Sinclair Inlet and Port Orchard south of the Manette Bridge in Bremerton, south of a line drawn true west from Battle Point, and west of a line drawn true south from Point White - same rules as Marine Area 10 - ENTIRE AREA, except July 1-Sept. 30.

# Marine Area 10 - Seattle/Bremerton Area

#### (From the Apple Cove Point-Edwards Point to a line projected true east-west through the north tip of Vashon Island)

SPECIES	SEASON	ADDITIONAL RULES
SALMON - ENTIRE AREA	June 1-June 30	Catch-and-release. Open only north of a line from Point Monroe to Meadow Point.
	July 1-July 15	No min. size. Daily limit 2 (combined) <b>plus</b> 2 additional PINK. Release CHINOOK. See Shilshole Bay Closure and Elliott Bay Closure on previous page. See Sinclair Inlet Fishery on previous page.
	July 16-Aug. 31	CHINOOK - min. size 22". Other SALMON - no min. size. Daily limit 2 (combined) plus 2 additional PINK. Release wild CHINOOK. Beginning Aug. 1 release CHUM. See Duwamish Waterways Special Rules on previous page. See Shilshole Bay and Elliott Bay Closures on previous page. See Elliott Bay Fishery and Sinclair Inlet Fishery on previous page.
	Sept. 1-Sept. 30	No min. size. Daily limit 2 (combined) <b>plus</b> 2 additional PINK. Release CHINOOK. Release CHUM through Sept. 15. <b>See Duwamish Waterways Special Rules on</b> <b>previous page. See Sinclair Inlet Fishery on previous page.</b>
	Oct. 1-Jan. 31	CHINOOK - min. size 22". Other SALMON species - no min. size. Daily limit 2 (combined). Release wild CHINOOK. See Agate Pass Area on previous page. See Duwamish Waterways Special Rules on previous page.
Elliott Bay Fishery (see ⑧ and ⑨ on previous page for boundaries)	Aug. 19-Aug. 28	Open Fridays through Sundays ONLY. No min. size. Daily limit 2 (combined) plus 2 additional PINK. Release CHINOOK and CHUM. Bait prohibited. Hooks must measure ½" or less from point to shank. See Elliott Bay Closure on previous page. See Duwamish Waterways Special Rules on previous page.
Sinclair Inlet Fishery (see 🛈 on previous page for boundaries)	July 1-Sept. 30	CHINOOK - min. size 22". Other SALMON species - no min. size. Daily limit 2 (combined) <b>plus</b> 2 additional PINK. Release wild CHINOOK. Aug. 1-Sept. 15: release CHUM.
Elliott Bay Fishing Pier at Terminal 86, Seacrest Pier, Waterman Pier, Bremerton Boardwalk, Illahee State Park Pier	Year-round	CHINOOK - min. size 22". Other SALMON species - no min. size. Daily limit 2 (combined). Only 1 CHINOOK may be retained. July 1-Sept. 30: daily limit may include 2 additional PINK. Aug. 1-Sept. 15: release CHUM.
TROUT	Year-round	Catch-and-release except up to 2 hatchery STEELHEAD may be retained.
STURGEON	Year-round	Min. size 38" fork length. Max. size 54" fork length. Daily limit 1. Release GREEN STURGEON.
MACKEREL	Year-round	No min. size. No daily limit.
HERRING, SMELT, ANCHOVY, SARDINE, and SAND LANCE	Year-round	No min. size. Daily limit 10 lbs., all species combined. All SMELT caught must be kep and count toward the daily limit except <b>CLOSED</b> to Columbia River SMELT (eulachon). <b>For SMELT:</b> Jig gear may be used 7 days a week. Dipnets may be used 8:00 a.m. Fridays through 8:00 a.m. Wednesdays.
PACIFIC HALIBUT	May 5-May 29	May 5-May 21: Open Thursdays through Saturdays ONLY. May 26-May 29: Thursday through Sunday ONLY. No min. size. Daily limit 1.
	*Check the WDFW website PACIFIC HALIBUT.	e at wdfw.wa.gov or call (360) 902-2700 in March 2012 for updates on the 2012 opening for
BOTTOMFISH	subject to individual limits	limit is a total of 15 BOTTOMFISH (see definition page 18) regardless of species, and seasons as shown on previous page. See Agate Pass Area on previous page. I prohibited in waters deeper than 120'.
LINGCOD	May 1-June 15 May 21-June 15	Hook and line season only. Min. size 26". Max. size 36". Daily limit 1. Spearfishing season only. Min. size 26". Max. size 36". Daily limit 1.
SURFPERCH	Year-round	No min. size. Daily limit 10. Except SHINER PERCH daily limit 15: not included in BOTTOMFISH limit.
ROCKFISH	CLOSED	
PACIFIC COD, POLLOCK, HAKE, WOLF-EEL, SIXGILL SHARK	CLOSED	SIXGILL SHARK may not be removed from the water.
CABEZON	May 1-Nov. 30	No min. size. Daily limit 2.
OTHER FOOD FISH	Year-round	No min. size. Daily limit 2 of each species.
ALL OTHER FISH	Year-round	CLOSED

#### **Pacific Herring**

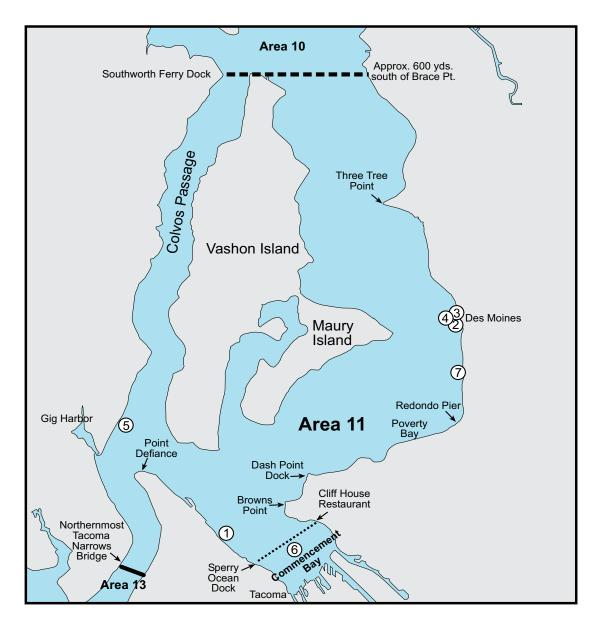


Size: up to 10" Color: silver with dark blue-green back. Look for: deeply forked tail and lack of adipose fin.

Albacore

Size: up to 50" Color: steel-blue on back; silver below. Look for: long sabre-like pectoral fin.

# Marine Area 11 Map



- (1) Les Davis Fishing Pier: Waters within 100 yards of the Les Davis Fishing Pier, CLOSED to fishing for food fish and to the harvest of SHELLFISH except when fishing from the pier.
- Des Moines Fishing Pier: Waters within 100 yards of the Des Moines Public Fishing Pier, CLOSED to fishing for food fish and to the harvest of SHELLFISH except when fishing from the pier.
- 3 City of Des Moines Park Conservation Area: CLOSED to all harvest.
- (4) South 239th Street Park Conservation Area: CLOSED to all harvest.
- Colvos Passage Marine Preserve: Area enclosed by a line starting at extreme low water 300' SW of the southern boundary of Sunrise County Park, Pierce Co. (latitude 47°20.9'N) due east 300', then southwesterly paralleling the shoreline for 500', then west to the extreme low water line, then northeasterly along extreme low water line to point of origin, CLOSED to all harvest, except SALMON trolling allowed.
- 6 Commencement Bay Closure: Waters east of a line bearing 215° true (195°30' magnetic) from the Cliff House Restaurant on north shore (approximate position 47°17'51"N, 122°25'54"W) through Sperry Ocean Dock (approximate position 47°16'26"N, 122°27'22"W) Apr. 1- Apr. 30, and June 1-July 31: CLOSED to fishing for SALMON. Aug. 1-Mar. 31 and May 1-May 31: same rules as Marine Area 11 ENTIRE AREA. See Department of Health (DOH) Fish Consumption Advisory on page 30.
- Saltwater State Park Marine Preserve: Those waters, bedlands, and tidelands of Saltwater State Park within a line projected from the northernmost marker at the DNR high tide line through 122°19'39.02"W, 47°22'25.14"N; then to 122°19'44.14"W, 47°22'26.11"N; then to 122°19'45.91"W, 47°22'21.54"N; then to 122°19'40.86"W, 47°22'20.60"N; then to the southernmost marker on the shoreline and back along the high tide line to the northermost marker, CLOSED to all harvest.

# Marine Area 11 - Tacoma-Vashon Island

(From the north tip of Vashon Island to the Northernmost Tacoma Narrows Bridge)

SPECIES	SEASON	ADDITIONAL RULES
SALMON - ENTIRE AREA	June 1-June 30	CHINOOK - min. size 22". Other SALMON species - no min. size. Daily limit 2 (combined). Release wild CHINOOK. See Commencement Bay Closure on previous page.
	July 1-Sept. 30	CHINOOK - min. size 22". Other SALMON species - no min. size. Daily limit 2 (combined) <b>plus</b> 2 additional PINK. Release wild CHINOOK. <b>See Commencement Bay Closure on previous page.</b>
	Oct. 1-Oct. 31	CHINOOK - min. size 22". Other SALMON species - no min. size. Daily limit 2 (combined).
	Nov. 1-Dec. 31	CHINOOK - min. size 22". Other SALMON species - no min. size. Daily limit 2 (combined). Only 1 CHINOOK may be retained.
	Feb. 1-Apr. 30	CHINOOK - min. size 22". Other SALMON species - no min. size. Daily limit 2. Release wild CHINOOK. See Commencement Bay closure on previous page.
Dash Point Dock, Les Davis Pier, Des Moines Pier, Redondo Pier, Point Defiance Boathouse Dock	Year-round	CHINOOK - min. size 22". Other SALMON species - no min. size. Daily limit 2 (combined). Only 1 CHINOOK may be retained. July 1-Sept. 30: daily limit may include 2 additional PINK.
TROUT	Year-round	Catch-and-release except up to 2 hatchery STEELHEAD may be retained.
STURGEON	Year-round	Min. size 38" fork length. Max. size 54" fork length. Daily limit 1. Release GREEN STURGEON.
MACKEREL	Year-round	No min. size. No daily limit.
HERRING, SMELT, ANCHOVY, SARDINE, and SAND LANCE	Year-round	No min. size. Daily limit 10 lbs., all species combined. All SMELT caught must be kept and count toward the daily limit except <b>CLOSED</b> to Columbia River SMELT (eulachon). <b>For SMELT:</b> Jig gear may be used 7 days a week. Dipnets may be used 8:00 a.m. Fridays through 8:00 a.m. Wednesdays.
PACIFIC HALIBUT	CLOSED	
BOTTOMFISH	Year-round season. Daily subject to individual limits 120'.	limit is a total of 15 BOTTOMFISH (see definition page 18) regardless of species, and seasons shown below. Fishing for BOTTOMFISH prohibited in waters deeper than
LINGCOD	May 1-June 15 May 21-June 15	Hook and line season only. Min. size 26". Max. size 36". Daily limit 1. Spearfishing season only. Min. size 26". Max. size 36". Daily limit 1.
SURFPERCH	Year-round	No min. size. Daily limit 10. Except SHINER PERCH daily limit 15: not included in BOTTOMFISH limit.
ROCKFISH	CLOSED	
PACIFIC COD, POLLOCK, HAKE, WOLF-EEL, SIXGILL SHARK	CLOSED	SIXGILL SHARK may not be removed from the water.
CABEZON	May 1-Nov. 30	No min. size. Daily limit 2.
OTHER FOOD FISH	Year-round	No min. size. Daily limit 2 of each species.
ALL OTHER FISH	Year-round	CLOSED

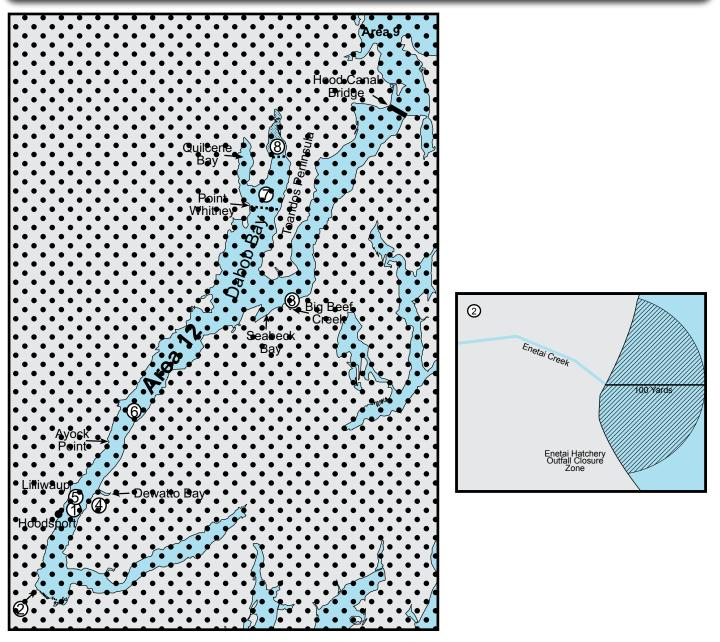


Size: up to 23" Color: white on one side; top of body brown to green, small mouth.. Look for: lateral line arches above the pectoral fin.



Size: up to 6' Color: white on one side; brown-gray on the other. Look for: large mouth and eyes on right side of body. Three points on tail.

# Marine Area 12 Map

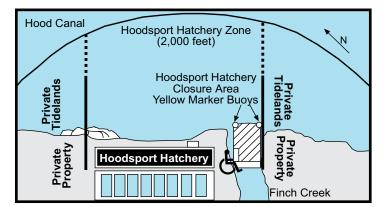


- ① Sund Rock Conservation Area: Waters, tidelands, and bedlands enclosed by a line originating at the shore of Hood Canal, at the mouth of Sund Creek (47°26.4'N, 123°7.1'W), then due east to 123°6.9'W, then due south to 47°26'N, then due west until it intersects the beach, then north along the ordinary high water line to the point of origin, including all of the underwater feature known as Sund Rock, CLOSED to all harvest, except tideland owners and their families may still harvest CLAMS, OYSTERS, and MUSSELS from their property.
- (2) Enetai Hatchery Outfall Closure: Waters within 100 yards of the Enetai Hatchery outfall CLOSED year-round to fishing for food fish.
- (3) Big Beef Closure: Aug. 1-Nov. 30: waters within 100' of the Seabeck Hwy. NW Big Beef Creek Bridge CLOSED to fishing for food fish.
- West Dewatto (DNR Beach 44A): On the southwest entrance to Dewatto Bay on the east shore of Hood Canal.
- Octopus Hole Conservation Area: Waters, tidelands, and bedlands of Hood Canal from ordinary highwater to 200 yards due east in an area starting at latitude 47°26'40"N (the first bulkhead south of the sign for Octopus Hole) and extending north ¼ of a mile to 47°27'01"N are CLOSED to harvest, except tideland owners and their families may still harvest CLAMS, OYSTERS, and MUSSELS from their property.
- Waketickeh Creek Conservation Area: Waters and bedlands from Waketickeh Creek (located 1,000 yards NE of Cummings Pt.) out perpendicular to shore 500 yards, then parallel to shore northeast 1,700 yards, then back to shore along a line perpendicular to shore, excluding the area within 100' of ordinary high water CLOSED to all harvest.
- Quilcene/Dabob Bay Salmon Fishery Area: Waters north of a true east line from Point Whitney to the Toandos Peninsula. Same rules as Marine Area 12 - ENTIRE AREA, except Aug. 16-Oct. 15. See <sup>®</sup> below and Quilcene/Dabob Bay Fishery on next page for rules.
- (8) Tarboo Bay Closure: Waters north of Broad Spit (northern Dabob Bay) CLOSED to SALMON fishing Aug. 16-Dec. 31.

# Marine Area 12 - Hood Canal

(All waters south of the Hood Canal Bridge)

· · · · ·			
SPECIES	SEASON	ADDITIONAL RULES	
SALMON South of Ayock Point	July 1-Oct. 15	CHINOOK - min. size 22". Other SALMON species - no min. size. Daily limit 4 (combined). Up to 2 CHINOOK may be retained. Release CHUM.	
North of Ayock Point	Sept. 1-Oct. 15	No min. size. Daily limit 4 COHO only. See Quilcene/Dabob Bay Fishery Area on previous page and Fishery below. See Tarboo Bay Closure on previous page.	
ENTIRE AREA	Oct. 16-Dec. 31	CHINOOK - min. size 22". Other SALMON species - no min. size. Daily limit 4 (combined). Only 1 CHINOOK may be retained. See Tarboo Bay Closure on previous page.	
	Feb. 1-Apr. 30	CHINOOK - min. size 22". Other SALMON species - no min. size. Daily limit 2. Release wild CHINOOK.	
Hoodsport Hatchery Zone (see below for boundaries)	July 1-Dec. 31	No min. size. Daily limit 4 (combined). Up to 2 CHINOOK 24" or longer may be retained. Night closure, July 1-Oct. 15: release CHUM. <b>Please respect private property adjacent to hatchery (see map and description below).</b>	
Quilcene/Dabob Bay Fishery (see ⑦ and ⑧ on previous page for boundaries)	Aug. 16-Oct. 15	No min. size. Daily limit 4 COHO only. See Tarboo Bay Closure on previous page.	
TROUT	Year-round	Catch-and-release except up to 2 hatchery STEELHEAD may be retained.	
STURGEON	Year-round	Min. size 38" fork length. Max. size 54" fork length. Daily limit 1. Release GREEN STURGEON.	
MACKEREL	Year-round	No min. size. No daily limit.	
HERRING, SMELT, ANCHOVY, SARDINE, and SAND LANCE	CLOSED		
PACIFIC HALIBUT	CLOSED		
BOTTOMFISH	CLOSED		
LINGCOD	CLOSED		
SURFPERCH	CLOSED		
ROCKFISH	CLOSED		
PACIFIC COD, POLLOCK, HAKE, WOLF-EEL, SIXGILL SHARK	CLOSED	SIXGILL SHARK may not be removed from the water.	
CABEZON	CLOSED		
OTHER FOOD FISH	Year-round	No min. size. Daily limit 2 of each species.	
ALL OTHER FISH	Year-round	CLOSED	

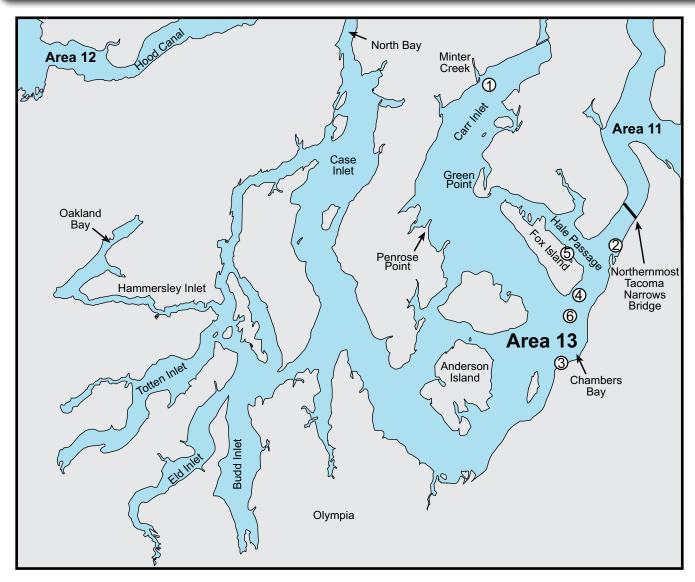


Hoodsport Hatchery Zone: Waters within a 2,000' arc seaward of the yellow marker buoys at the mouth of Finch Creek, Jan. 1-June 30: same rules as Area 12 - ENTIRE AREA; July 1-Dec. 31: see Hoodsport Hatchery Zone above for rules. Visitors, please be aware that walking or wading onto private property or tidelands adjacent to the hatchery without permission is considered felony trespassing and will be enforced. Please stay within the state-owned tidelands in front of the hatchery complex. The north and south boundaries are clearly marked by signs and floating buoys for your benefit. Closure of these waters may occur if trespassing continues.

**Hoodsport Hatchery Closure:** All waters between 2 yellow buoys at the mouth of Finch Creek and the hatchery weir (walkway); and all waters within the channel created by Finch Creek on exposed tidelands, and fishing from any part of the Hoodsport Hatchery structure, CLOSED to fishing year-round, except persons with disabilities who permanently use a wheelchair and/or who have a designated harvester card under WAC 220-55-065 may fish from the ADA-accessible site at the Hoodsport Salmon Hatchery, provided such persons follow all applicable rules and regulations of the adjoining waters of Marine Area 12.

**Hood Canal Shrimp District**: All waters of Hood Canal south of the Hood Canal floating bridge.

# Marine Area 13 Map



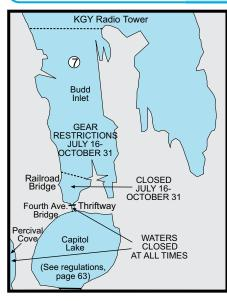
(1) Minter Creek Closure: Apr. 16-Sept. 30: waters at Minter Creek mouth within 1,000' of outer oyster stakes CLOSED to fishing for SALMON.

- (2) Titlow Beach Marine Preserve: All waters due west from the southern end of the Tacoma Outboard Association building near the boat launch ramp to the outer harbor line, then south following the outer harbor line to a line due west from the old ferry landing dock at the 6th Ave. Extension, then following the line to the high water line, then to the point of origin, CLOSED to the harvesting of FISH, SHELLFISH, and WILDLIFE, except SALMON fishing, using lures only, is permitted from shore or non-motorized craft.
- (3) Saltar's Point Conservation Area: Tidelands owned by the town of Steilacoom at Saltar's Point Beach located between Montgomery Street and Martin Street, and the water column above these tidelands, CLOSED to all harvest.
- 4 Fox Island Public Fishing Pier
- (5) Z's Reef Marine Preserve: Waters and bedlands beginning at the extreme low water line on the northeast side of Fox Island at 47°14.56'N, 122°35.98'N, then 0.5 nautical mile northwesterly along the extreme low water line to 47°14.96'N, 122°36.37'W, then northeast to the 85' contour line, southeast along 85' contour, then southeast along the 85' depth contour to a point on a due northeast-southwest line through the point of origin, then southwest to the point of origin, CLOSED to all harvest, except for fly fishing for SALMON allowed.
- (6) Toliva Shoal Closure: June 16-Apr. 30: closed to fishing for fin fish in waters within 500 yards of the buoy on Toliva Shoal. May 1-June 15: same rules as Marine 13 ENTIRE AREA, except all rockfish caught must be released.

# Marine Area 13 - South Puget Sound

(All waters south of northernmost Tacoma Narrows Bridge)

SPECIES	SEASON	ADDITIONAL RULES
SALMON - ENTIRE AREA	May 1-June 30	CHINOOK - min. size 22". Other SALMON species - no min. size. Daily limit 2 (combined). Release wild CHINOOK. See closures and marine preserves on previous page.
	July 1-Sept. 30	CHINOOK - min. size 22". Other SALMON species - no min. size. Daily limit 2 (combined). Release wild CHINOOK and wild COHO. See closures and marine preserves on previous page and below.
	Oct. 1-Oct. 31	CHINOOK - min. size 22". Other SALMON species - no min. size. Daily limit 2 (combined). Release wild COHO. See closures and marine preserves on previous page and below.
	Nov. 1-Dec. 31	CHINOOK - min. size 22". Other SALMON species - no min. size. Daily limit 2 (combined). Only 1 CHINOOK may be retained. See closures and marine preserves on previous page.
	Jan. 1-Apr. 30	CHINOOK - min. size 22". Other SALMON species - no min. size. Daily limit 1. See closures and marine preserves on previous page.
Fox Island Public Fishing Pier	Year-round	CHINOOK - min. size 22". Other SALMON species - no min. size. Daily limit 2 (combined). Only 1 CHINOOK may be retained. July 1-Oct. 31: release wild COHO.
TROUT	Year-round	Catch-and-release except up to 2 hatchery STEELHEAD may be retained.
STURGEON	Year-round	Min. size 38" fork length. Max. size 54" fork length. Daily limit 1. Release GREEN STURGEON.
MACKEREL	Year-round	No min. size. No daily limit.
HERRING, SMELT, ANCHOVY, SARDINE, and SAND LANCE	Year-round	No min. size. Daily limit 10 lbs., all species combined. All SMELT caught must be kept and count toward the daily limit except <b>CLOSED</b> to Columbia River SMELT (eulachon). <b>For SMELT:</b> Jig gear may be used 7 days a week. Dipnets may be used 8:00 a.m. Fridays through 8:00 a.m. Wednesdays.
PACIFIC HALIBUT	CLOSED	
BOTTOMFISH	subject to individual limits	limit is a total of 15 BOTTOMFISH (see definition page 18) regardless of species, and seasons shown below. <b>See closures and marine preserves on previous page</b> DTTOMFISH prohibited in waters deeper than 120'.
LINGCOD	May 1-June 15 May 21-June 15	Hook and line season only. Min. size 26". Max. size 36". Daily limit 1. Spearfishing season only. Min. size 26". Max. size 36". Daily limit 1.
SURFPERCH	Year-round	No min. size. Daily limit 10. Except SHINER PERCH daily limit 15: not included in BOTTOMFISH limit.
ROCKFISH	CLOSED	
PACIFIC COD, POLLOCK, HAKE, WOLF-EEL, SIXGILL SHARK	CLOSED	SIXGILL SHARK may not be removed from the water.
CABEZON	May 1-Nov. 30	No min. size. Daily limit 2.
OTHER FOOD FISH	Year-round	No min. size. Daily limit 2 of each species.
ALL OTHER FISH	Year-round	CLOSED



Budd Inlet Closure: waters of Budd Inlet at Olympia south of the Fourth Ave. Bridge are CLOSED to fishing year-round; July 16-Oct. 31: all contiguous waters between the Fourth Ave. Bridge and a line from the northwest corner of the Thriftway Market building to a point 100 yards north of the railroad bridge located on the western side of the inlet CLOSED to fishing for SALMON and BOTTOMFISH.

**July 16-Oct. 31:** night closure and anti-snagging rule in effect in waters of Budd Inlet south of a line projected true west from the KGY Radio Station Tower to the western shore of the inlet and north of a line from the northwest corner of the Thriftway Market building to a point 100 yards north of the railroad bridge located on the western side of the inlet.

See Department of Health (DOH) Fish Consumption Advisories on page 30.

#### TAGGED LINGCOD IN PUGET SOUND

As part of a collaborative study to determine the costs and benefits of lincod stock enhancement, a small number of hatchery-reared lingcod were released in South Puget Sound. A small or large acoustic telemetry tag (see picture) was implanted internally near the stomach. If you encounter one of these lingcod, please save the tag and contact Jon Lee at 360-871-8321, or email him at Jon.Lee@noaa.gov.

