

# WILDLIFE AREA PLANNING OVERVIEW

By Lauri Vigue, Wildlife Area Planner



Washington Department of FISH and WILDLIFE

to changes and amendments over time.

February 26, 2021 WDFW Commission Meeting Presentation

2

### NEW WILDLIFE AREA PLANS COMPETED

- Swanson Lakes and Revere
- Scotch Creek & Sinlahekin
- Klickitat
- Oak Creek
- Snoqualmie
- Chelan
- Mount St Helens
- Blue Mountains
- Sunnyside/Snake River
- Scatter Creek

### PURPOSE

- Sets vision (10 years)
- Considers public and stakeholder input
- Ensures lands are managed consistent with mission and funding obligations
- Identifies priority actions and plans for implementation
- Integrates fish, habitat and wildlife programs

### WHAT'S NEW?

- Landscape approach
- Forest Management
- Ecological integrity
- Climate change
- Expanded public outreach
- Cross-program/division collaboration



February 26, 2021 WDFW Commission Meeting Presentation

SCATTER CREEK WILDLIFE AREA ADVISORY COMMITTEE

Name	Representing	
Bill Brookreson	Washington Native Plant Society	
Sharron Coontz	Friends of West Rocky Prairie	
Vacant	Center for Natural Lands Management	
Joan Fleming	Back Country Horseman	
Diane Holbrook	Neighbor	
Jim Knowles	Pheasants Forever	
Jackie Lovette	Neighbor/dog trainer	
Mara Healey	Thurston Conservation District	
Cal Palmer	Northwest Field Trial Council	
Elizabeth Rodrick	Black Hills Audubon	
Robert Scott	West Thurston County Regional Fire Authority	
Diane Snyder	Scatter Creek Stables	
Kurt Snyder	Washington Waterfowl Association	
Bill Wamsley	Local citizen	
Tim Wilson	Thurston County Weed Board	
Thom Woodruff	Capitol Land Trust	





Scatter Creek Wildlife Area



# WILDLIFE AREA MANAGEMENT PLAN OVERVIEW

Darric Lowery, Wildlife Area Manager

Information is subject to changes and amendments over time.

February 26, 2021 WDFW Commission Meeting Presentation



The Scatter Creek Wildlife Area consists of 3,596 acres on six units in Thurston and Grays Harbor counties.



## VISION

We envision resilient prairie, oak woodlands, and wetland habitats that support diverse native flora and fauna unique to the Chehalis Basin and South Puget Sound, while providing quality recreation, education, and research opportunities.

#### OVERVIEW OF THE WILDLIFE AREA

The primary focus on these units is prairie conservation and restoration, elk habitat enhancement, floodplain conservation, and recovery of federal and state listed species.

Units are managed for outdoor recreation and protection of specific species and their habitats. The wildlife area supports recreational activities such as wildlife viewing, hiking, walking, photography, horseback riding, dog training and trials, hunting, and fishing.

Unit	Grant source	Purpose
Black River	U. S. Fish and Wildlife Service– Pittman Robertson	Fishing & hunting access
Davis Creek	USFWS – NAWCA, Duck Stamp	Fishing & hunting access
Glacial Heritage	Recreation Conservation Office –WWRP	Threatened and endangered species and protection of South Puget Sound prairies
Scatter Creek	Land and Water Conservation Fund/Wildlife Funds	Small game hunting
Skookumchuck	Agreement with TransAlta	Mitigation lands, fishing & hunting
West Rocky Prairie	USFWS – Section 6, NAWCA; RCO WWRP	Threatened and endangered species



#### SUCCESS STORIES

#### Prairie Oak Restoration

Oregon spotted frog recovery and partnerships Hunt dog field trials

Fire recovery

# FOCAL SPECIES

- Taylor's checkerspot butterfly
- Pollinators
- Mazama pocket gopher
- Oregon spotted frog
- Olympic mudminnow
- Black-tailed deer/Roosevelt elk
- Waterfowl

# SOUTH PUGET SOUND PRAIRIES

Information is subject to changes and amendments over time. Presentation 15



- Improve ecological integrity
- Achieve species diversity at levels consistent with healthy ecosystems.
- Protect and restore Species of Greatest Conservation Need (SGCN) butterfly habitat and species populations.




### IMPROVE ECOLOGICAL INTEGRITY

- Monitor habitat condition
- Restore prairie and oak woodlands
- Increase weed management
- Improve riparian and forest health
- Reduce fuels and wildfire risk
- Secure additional funding

### ACHIEVE SPECIES DIVERSITY

Mazama pocket gopher Oregon spotted frog Oregon vesper sparrow Olympic mudminnow Western gray squirrel Water howellia 9 butterfly species



### ACQUISITION OF HIGH-QUALITY OAK-PRAIRIE AND RIPARIAN HABITAT





- Maintain and enhance waterfowl and game bird habitat.
- Maintain and enhance elk habitat and provide recreation opportunities.
- Maintain and restore riparian and wetland habitat.



### MAINTAIN AND ENHANCE GAME HABITAT


Elk

Waterfowl

Pheasants

Band-tailed pigeons

Morning doves



### MAINTAIN AND RESTORE RIPARIAN HABITAT

- Correct Fish passage barriers
- Stream restoration
- Improve instream habitat complexity
- Install and enhance Oregon spotted frog breeding ponds
- Encourage beaver dam creation




• Support and maintain appropriate recreation opportunities

• Offer multiple and varied opportunities for stakeholder participation and engagement.

• Maintain productive and positive working relationships with neighbors, partners, and permittees.


### RECREATION OPPORTUNITIES

- Develop and distribute information for hunters
- Improve recreational infrastructure
- Resolve user group conflicts
- Improve field trial opportunities
- Construct duck blinds and improve ADA accessibility



# TRAIL IMPROVEMENTS

- Inventory, assess, and maintain existing trails
- Develop new recreational trails
- Enhance horseback riding resources
- Improve fishing access
- Develop wildlife viewing guide and story map





### HUNTING OPPORTUNITIES

• Continue the pheasant release program

 Conduct turkey surveys and promote turkey hunting opportunities accordingly

• Provide, maintain, and improve upon existing hunting opportunities



OFFER MULTIPLE AND VARIED OPPORTUNITIES FOR STAKEHOLDER PARTICIPATION AND ENGAGEMENT

- Coordinate and maintain the WAAC
- Coordinate communication with community members, groups, and neighbors about wildlife area management activities
- Develop a volunteer program
- Work with local community business and tourism associations





MAINTAIN POSITIVE WORKING RELATIONSHIPS WITH NEIGHBORS, PARTNERS AND PERMITEES

- Develop a Wildfire Management Plan
- Maintain agricultural lease on Davis Creek
- Collaborate with partners on future management of Glacial Heritage Unit
- Work with TransAlta on future management for the Skookumchuck Unit

of the WLA. PLAN GOALS equipment.

• Properly train, equip, and license WLA staff to meet operational and management needs of the WLA.

• Maintain safe, highly functional, and costeffective administrative facilities and equipment.

 Investigate and improve the cultural ecosystems represented by prairies and oak woodlands and savannahs.



PROPERLY TRAIN, EQUIP, AND LICENSE STAFF TO MEET OPERATIONAL AND MANAGEMENT NEEDS OF THE WILDLIFE AREA

Increase staff capacity – to meet current and future needs.
Identify resources for additional O&M funding – investigate sources of funding.





MAINTAIN SAFE, HIGHLY FUNCTIONAL, AND COST-EFFECTIVE ADMINISTRATIVE FACILITIES AND EQUIPMENT

- Reduce illegal dumping, trespass, theft, and vandalism
- Provide education and outreach material to the public to reduce pets off leash conflicts
- Develop a strategy and implement the removal and/or preservation of buildings



INVESTIGATE AND IMPROVE THE CULTURAL ECOSYSTEMS REPRESENTED BY PRAIRIES AND OAK WOODLANDS AND SAVANNAHS

- Develop an awareness of cultural ecosystems
- Monitor traditional management technique test plots
- Implement traditional tending and harvest activities
- Facilitate tribal access for cultural practices

# **QUESTIONS?**