
Lands 20/20 Briefing

Cynthia Wilkerson Lands Division Manager, Wildlife Program Lisa Coffman, Lands 20/20 Coordinator, Wildlife Program





LANDS 20/20 - A CLEAR VISION FOR THE FUTURE

WDFW Lands

Protecting Land and Water for Wildlife and People







Our vision is a Washington where fish and wildlife thrive in healthy habitats, and where people experience and enjoy our state's natural gifts for generations to come.

WDFW Lands

Protecting Land and Water for Wildlife and People







- Provide access for fishing, hunting, and other wildlife related recreation
- Foster experiences and exploration
- Preserve natural and cultural heritage

Why Does WDFW Buy Land?

Protecting Land and Water for Wildlife and People

- Conserve and restore the diversity of Washington's fish and wildlife species and habitats
- Enhance sustainable fishing, hunting and other wildlife-related outdoor opportunities
- Improve management of current WDFW Lands
- Preserve working lands for agriculture, forestry, and other sectors of the outdoor economy, particularly in rural areas

Questions WDFW Asks

Protecting Land and Water for Wildlife and People

- Willing seller
- Partnerships
- Best Conservation Alternatives?
- Conservation easements?
- Long-term opportunities and ecological values
- Larger, contiguous habitats
- Ecological and social importance

Acquisition Steps:

Scoping and Need

Lands 20/20

Funding

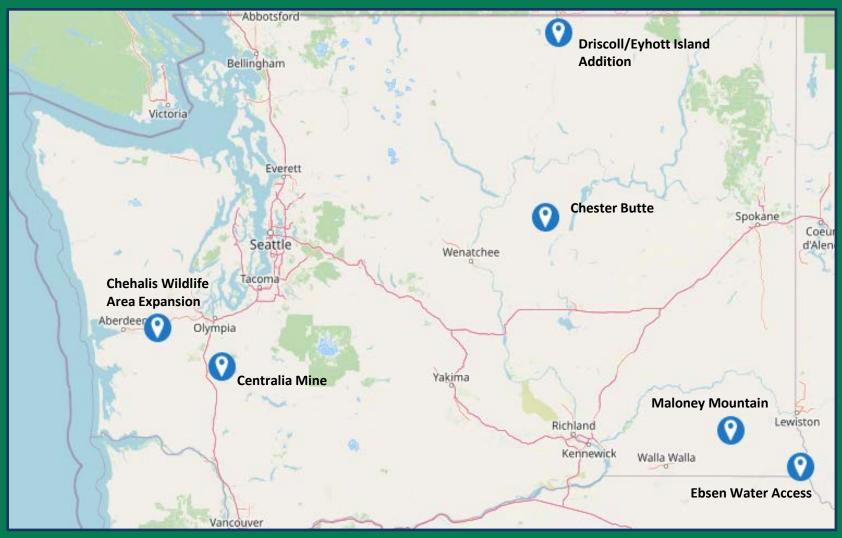


Land Transaction

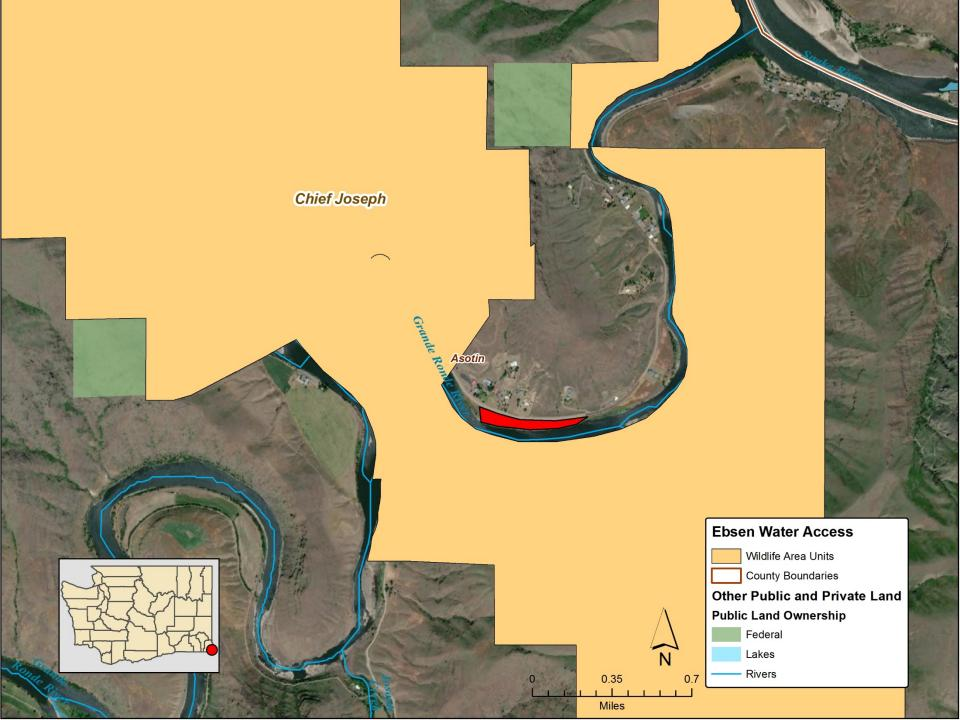
Integrating Ownership



WDFW Lands Acquisition Proposals







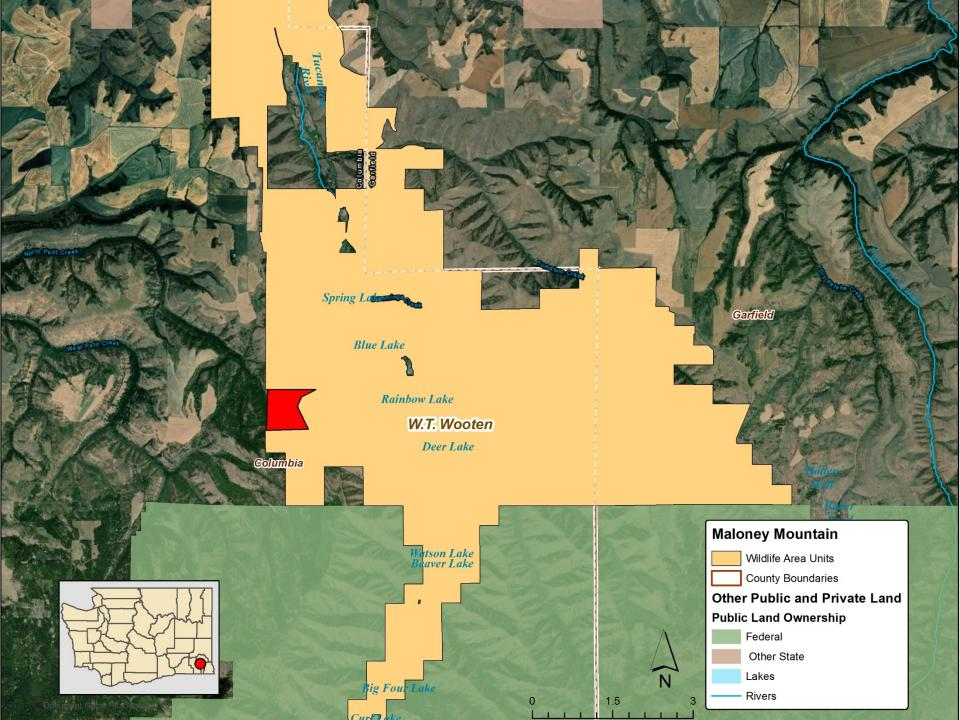
Asotin County

Ebsen Water Access




Project Highlights

- 7.3 acres
- Ensures public boating and fishing access to this portion of the Grande Ronde River
- Operated and maintained by Washington Department of Fish and Wildlife through an agreement from the property owner
- Property will be donated by the current owner
- Provides public access to the Grande Ronde River for fishing and wildlife viewing.
- Currently 5 designated camping sites on the property (3 with gravel parking pads), 2 ADA-accessible concrete vault toilets with blacktop parking spaces, and a gravel boat launch
- Supported by Wild Steelhead Coalition



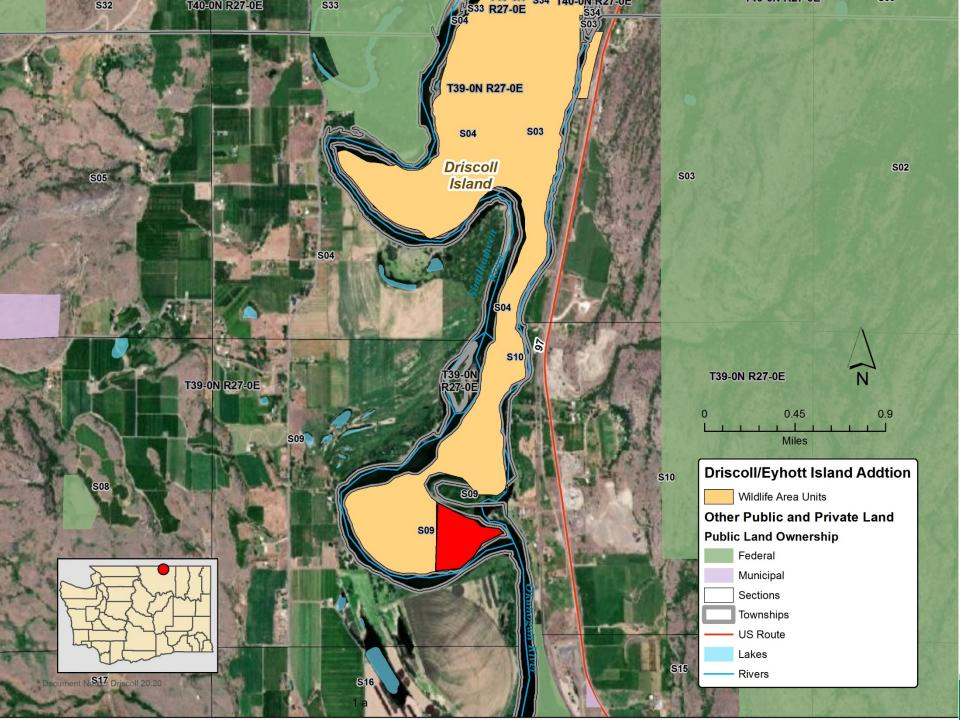
Columbia County

Maloney Mountain



Project Highlights

- 145 acres
- Inholding in the W.T. Wooten Wildlife Area along the North Patit Creek
- Protects intact riparian habitat and associated wetland area
- Recreational opportunities would include hunting, wildlife viewing, birdwatching, hiking and outdoor activities
- Incorporation of the property into the wildlife area would ensure long-term protection and enhanced management efficiencies for current WDFW lands



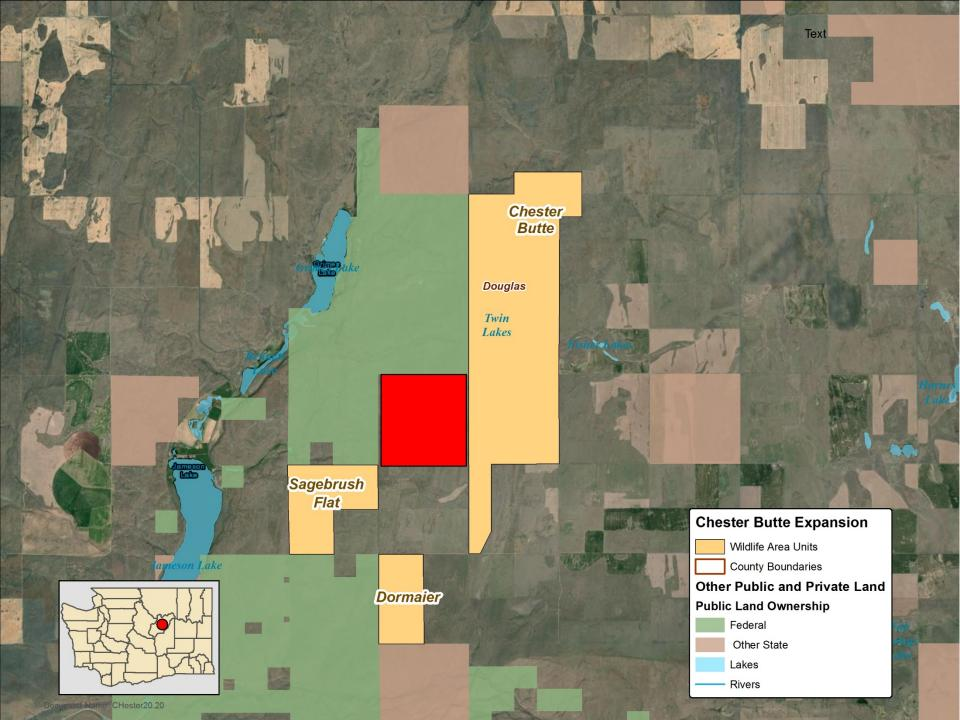
Okanogan County

Driscoll/Eyhott Island Addition



Project Highlights

- 16.5 acres
- · Acquisition would protect last remaining parcel on Eyhott Island
- Critical riparian habitat with a diverse array of species including the Columbia River Steelhead and Pacific Lamprey.
- Provides an expanded opportunity for wildlife viewing, outdoor exploration, photography, and upland bird hunting.
- Supported by Okanogan County Commissioners



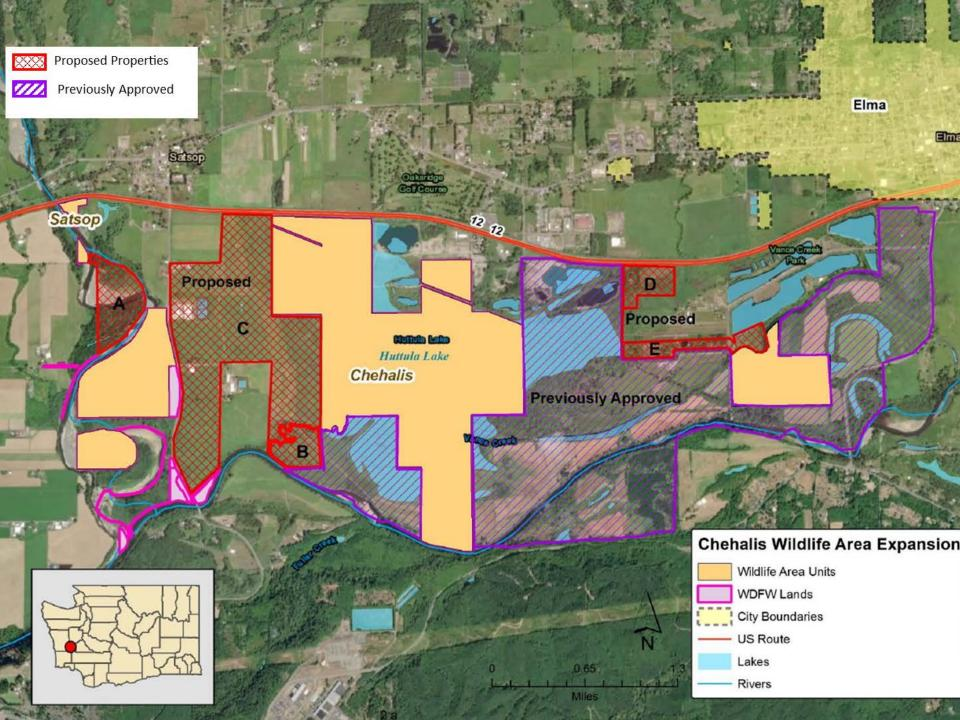
Douglas County

Chester Butte Expansion



Project Highlights

- 640 acres
- Property is immediately adjacent to the Chester Butte and Sagebrush Flat Wildlife area units
- This property was burned in the 2020 Pearl Hill fire
- Supports sage grouse, Washington ground squirrel, and pygmy rabbit management
- Connectivity would provide additional access to public land and benefit habitat value and protections in the region
- Property provides opportunities for viewing shrub-steppe species as well as quality hunting for mule deer, Hungarian partridge and other game animals
- Support from: Conservation Northwest



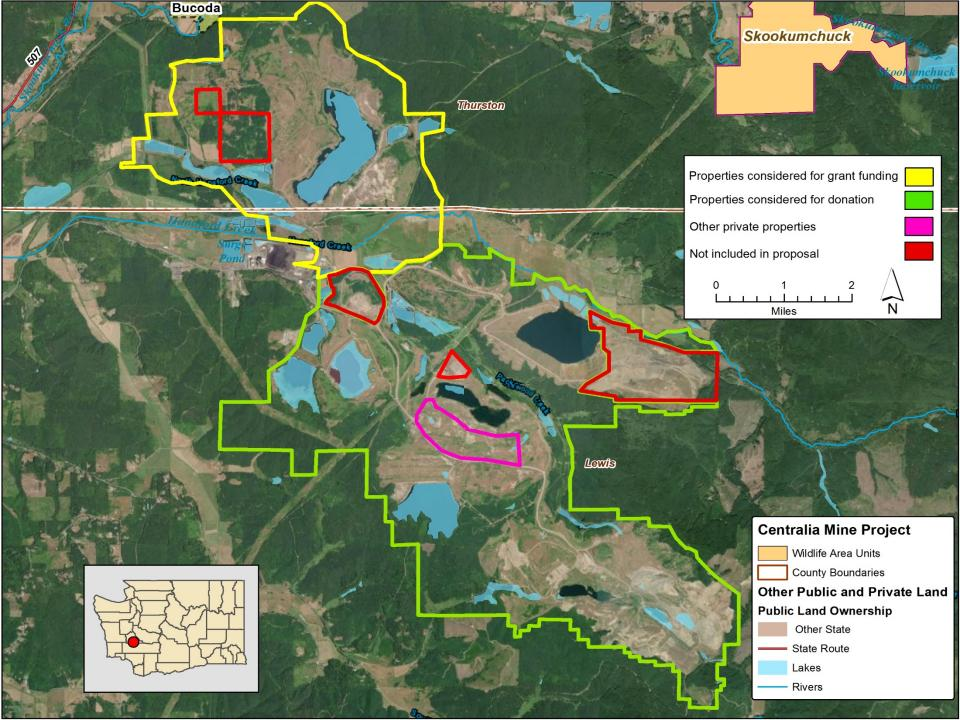
Grays Harbor County

Chehalis Wildlife Area Expansion



Project Highlights

- Up to 1,504 acres
- Protects floodplain, riparian and wetland habitats
- Expands the current Chehalis Wildlife Area incorporating a greater proportion of the river shorelines and wetlands
- Approximately 2/3 of this proposed project was previously approved in the 2016 Lands 20/20 cycle and is being added here to extend its approval timeline
- Various fish and waterfowl species protected including the endemic Olympic Mudminnow, Coho salmon and other salmonids
- Recreation opportunities for hunting, hiking, and wildlife viewing
- Supported by Ducks Unlimited, Grays Harbor Audubon Society, Conservation Northwest, Migratory Bird Stamp and Art Program



Thurston & Lewis Counties

Centralia Mine Project



Project Highlights

- Up to 9,800 acres
- Multi Phased project of donation and acquisition of the Centralia Mine
- Diverse array of habitats that already exist at the site
- Property will form a new wildlife area close to urban centers allowing users to connect with diverse nature
- Current habitat supports a variety of fish and wildlife including elk, deer, salmon, warmwater fish, and many others
- Rare opportunity to manage a landscape that allows room for creation or restoration of high-quality wildlife habitats such as wetlands and grasslands to benefit waterfowl, amphibians, mammals, reptiles, and fish.
- Potential to provide habitat for threatened or endangered species, including the western pond turtle, Oregon spotted frog, and streaked horned lark
- Adding public lands to the region would benefit the local economy as well as public access
- Supported by TransAlta USA, Rocky Mountain Elk Foundation, Conservation Northwest, Blackhills Audubon Society, Friends of Grays Harbor, Grays Harbor Audubon Society President, South Sound Chapter of Puget Sound Anglers,

Public Comment Highlights

SUPPORT (~88%)

- Enhanced open space/outdoor recreation
- Connectivity for wildlife
- Enhanced wildlife habitat and species protection
- Public access

Public Comment Highlights

CONCERNS (~10%)

- Being sure land accessibility stays intact
- Taking land off tax rolls in Lewis County
- Local economy, Lewis County
- Operating budget
- Local governments/industry: Lewis County Commissioners, Lewis County Prosecuting Attorneys Office, Mayors of the Cities of Morton, Mossyrock, Napavine, Pe Ell, Toledo, Vader, Winlock; 2 Rivers Cattle Company LLC; Olympic View Dairy, LLC;
- Questions from City of Centralia, City of Chehalis, Grays Harbor County Commissioners
- * 2% of our comments asking for more information



Next Steps

- Director's Approval to pursue project
- Explore funding opportunities
- Continued discussion/ outreach
- Transaction processing
- FWC Approval of final land acquisition
- Land management

