## 2023 Lake and Stream Rehab Program Treatment Locations

## **Stevens County:**

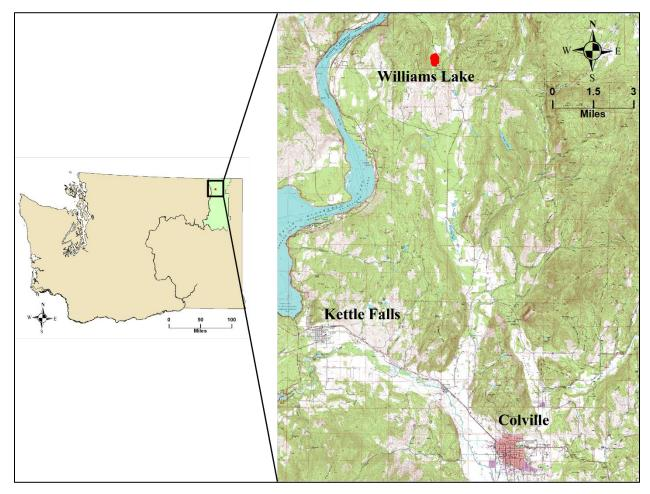


Figure 1. Williams Lake (red) area map, location in Stevens County (green), and Washington State.

**Williams Lake –** Located approximately 10.5 miles northeast of Kettle Falls, WA in Section 36, Township 38 North, Range 38 East, WM.

## Spokane County:

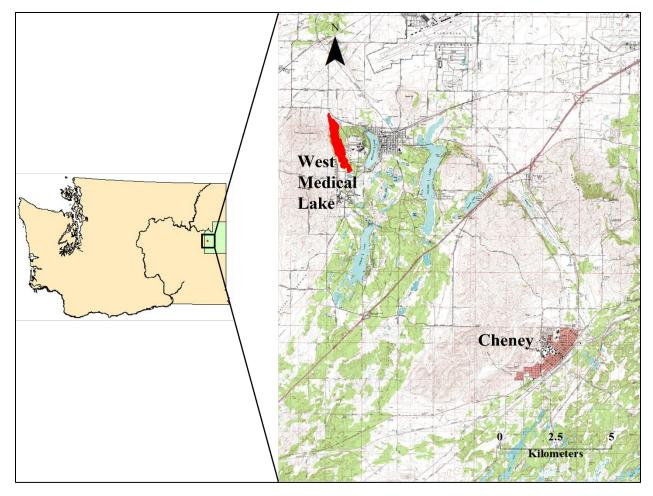


Figure 2. West Medical Lake (red) area map, location in Spokane County (green), and Washington State.

**West Medical Ponds** – Section 12 and 24, Township 24 North, Range 40E, WM. Pond 1 (47.58329N, -117.71100W), pond 2 (47.56172N, -117.70128W), pond 3 (47.56159N, -117.70031W), and pond 4 (47.56198N, -117.70003W).

## **Grant County:**

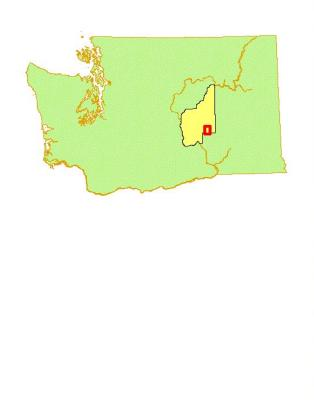




Figure 3. Map of June, North-North Windmill, and North Windmill lakes located in southern Grant County, WA.

The proposed waters in Grant County are a chain of lakes:

**June Lake** – Located approximately 5 miles southeast of O'Sullivan Dam and Potholes Reservoir in sections 21 and 22, Township 17 North, Range 29 East, WM.

**North-North Windmill Lake** – Located approximately 5 miles southeast of O'Sullivan Dam and Potholes Reservoir in section 22, Township 17 North, Range 29 East, WM.

**North Windmill Lake** – Located approximately 5 miles southeast of O'Sullivan Dam and Potholes Reservoir in section 27, Township 17 North, Range 29 East, WM.

**Windmill Lake** – Located approximately 5 miles southeast of O'Sullivan Dam and Potholes Reservoir in section 27, Township 17 north, Range 29 East, WM.

**Canal Lake** – Located approximately 5 miles southeast of O'Sullivan Dam and Potholes Reservoir in section 33, Township 17 North, Range 29 East, WM.