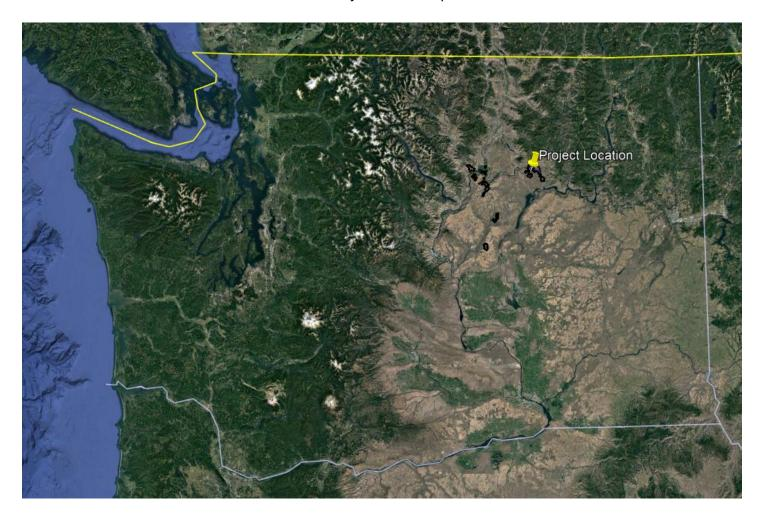
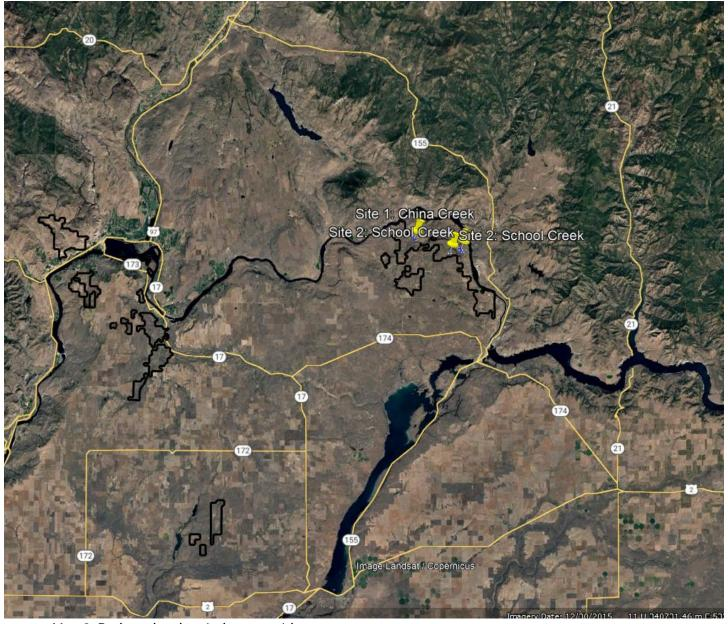
SEPA ENVIRONMENTAL CHECKLIST

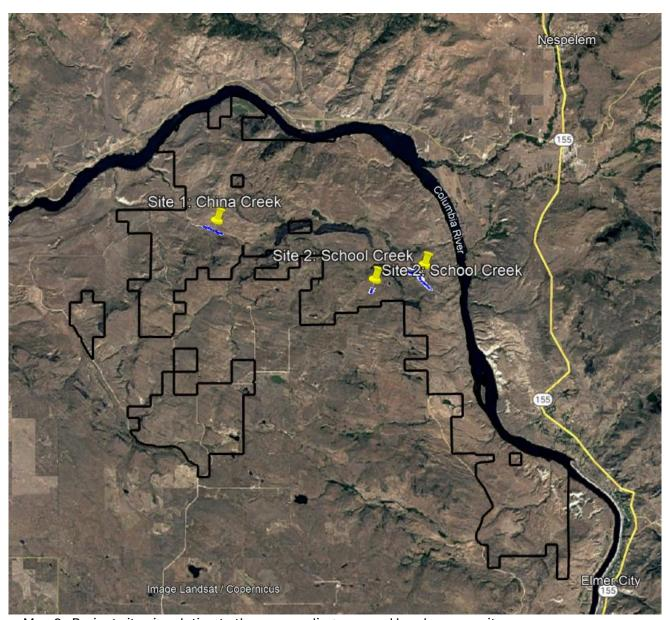
Vicinity and site maps



Map 1. Project location



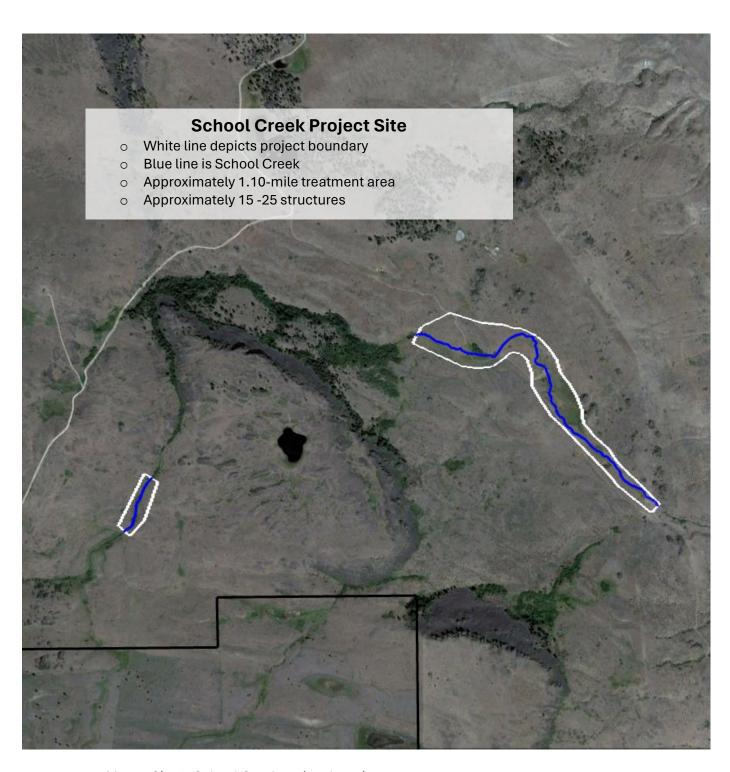
Map 2. Project sites in relation to multi-county area.



Map 3. Project sites in relation to the surrounding area and local community.



Map 4: Site 1, China Creek project location.



Map 5: Site 2, School Creek project location.