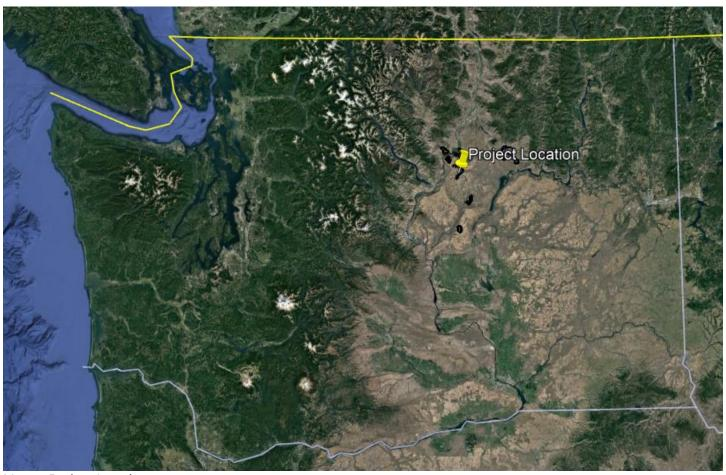
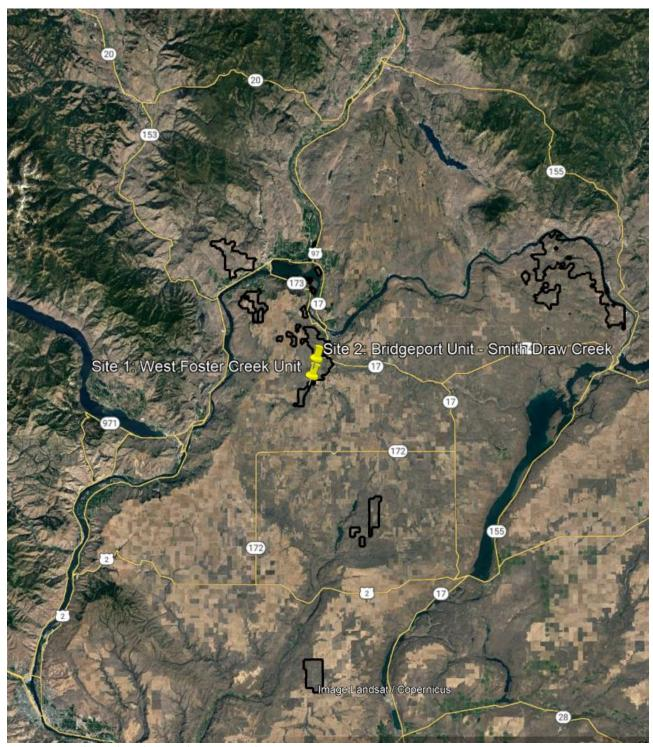
SEPA ENVIRONMENTAL CHECKLIST

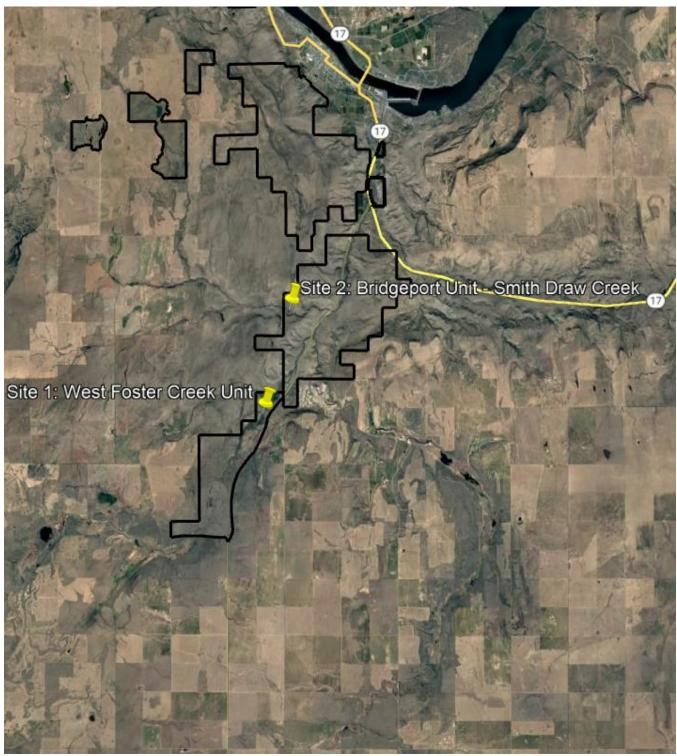
Vicinity and site maps



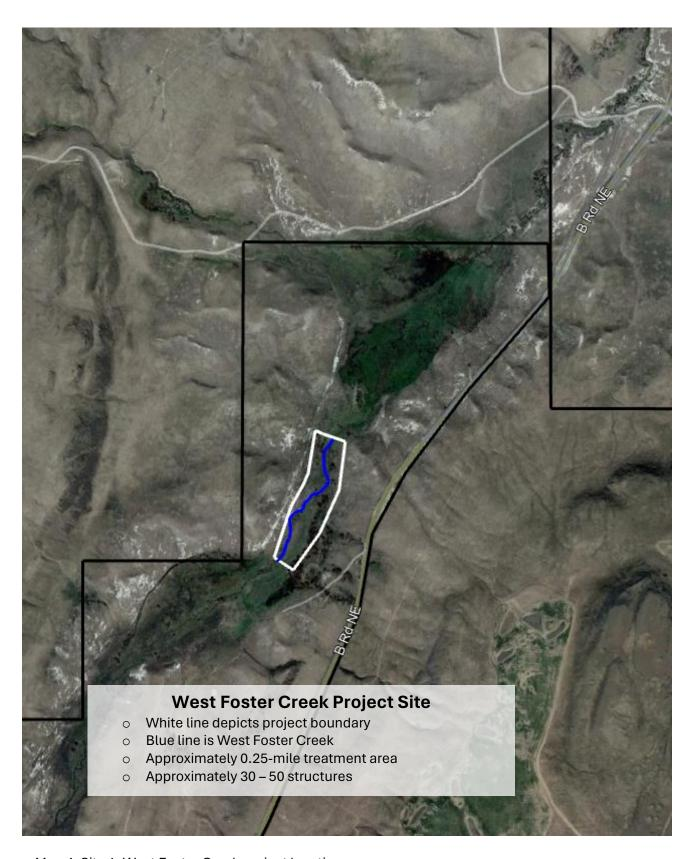
Map 1. Project location.



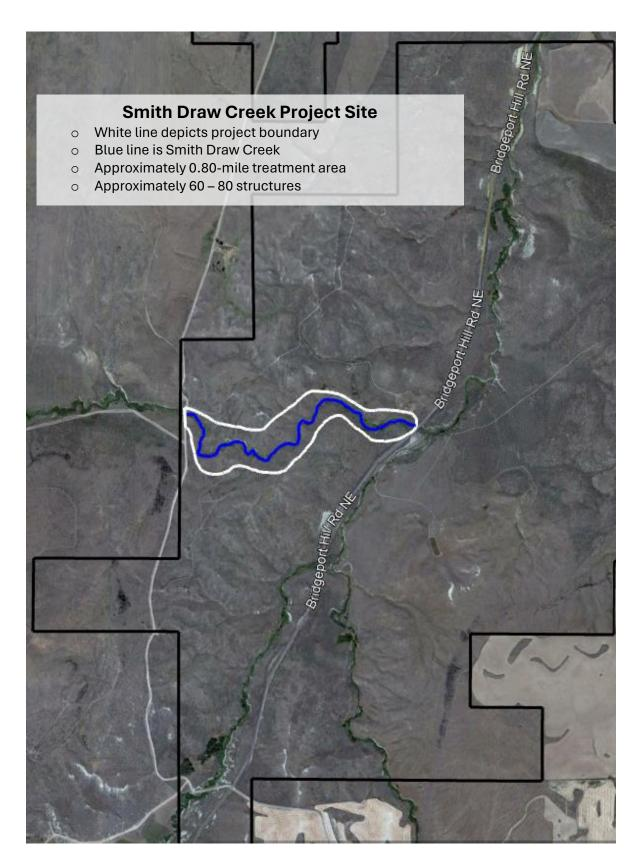
Map 2. Project sites in relation to multi-county area.



Map 3. Project sites in relation to the surrounding area and local community.



Map 4: Site 1, West Foster Creek project location.



Map 5: Site 2, Smith Draw Creek project location.