

FISH BARRIER REMOVAL BOARD

FISH PASSAGE PROJECTS

Contact Brian Abbott Fish Barrier Removal Board:

Tom Jameson, FBRB Chair

Fish Passage Division Manager Washington Department of Fish and Wildlife 360-902-2612 / Thomas.Jameson@dfw.wa.gov

Justin Zweifel, FBRB Program Manager

Fish Passage Scoping Section Manager Washington Department of Fish and Wildlife 360-902-2608 / Justin.Zweifel@dfw.wa.gov

https://wdfw.wa.gov/about/advisory/fbrb/





Project Rank	Stream Name	Project Sponsor	Requested Amount	Scope	Page #s
1	Johnson Cr	Clallam County	\$199,060	Planning	3
2	MF Newaukum R	Lewis County	\$97,730	Planning	4
3	NF Ostrander Cr	Cowlitz Indian Tribe	\$530,893	Restoration	5
4	Johnson Cr (2 barriers)	Trout Unlimited	\$1,294,908	Restoration	6,7
5	Coleman Cr	Kittitas Co CD	\$1,306,080	Restoration	8
6	Cottonwood Cr	Asotin Co CD	\$445,300	Restoration	9
7	Dayton Cr	Mason County	\$420,304	Restoration	10
8	Catherine Cr	Wild Fish Conservancy	\$89,611	Planning	11
9	Chumstick Cr (2 barriers)	Chelan County	\$488,286	Restoration	12,13
10	Little Pilchuck Cr	Tulalip Tribe	\$197,633	Planning	14
11	Uncle Johns Cr	Mason County	\$339,788	Planning	15
12	Mill Cr	Tri-State Steelheaders	\$1,667,912	Restoration	16
13	Cooke Cr (2 barriers)	Kittitas Co CD	\$688,543	Restoration	17,18
14	Johnson Cr	Trout Unlimited	\$489,673	Restoration	19
15	NF Ostrander Cr	Cowlitz County	\$322,150	Planning	20
16	Trib to MF Newaukum R	Lewis County	\$68,200	Planning	21
17	Railroad Cr	North Olympic Salmon Coal	\$103,779	Restoration	22
18	Thorndyke Cr	Jefferson County	\$198,313	Planning	23
19	Low. Hoko Wetland Complex	Clallam County	\$199,960	Planning	24
20	Delameter Cr	Cowlitz County	\$242,250	Planning	25
21	Johnson Cr	Trout Unlimited	\$480,670	Restoration	26
22	Caribou Cr (2 barriers)	Kittitas Co CD	\$355,334	Restoration	27,28
23	Mill Cr (2 barriers)	Snake R Salmon Rec Board	\$117,729	Planning	29,30
24	Uncle Johns Cr	Mason County	\$420,304	Restoration	31
25	Trib to Little Pilchuck Cr	Snohomish Co CD	\$224,459	Restoration	32
26	Mill Cr	Chelan County Nat Res	\$494,599	Restoration	33
27	Parke Cr (2 barriers)	Kittitas Co CD	\$302,953	Restoration	34,35
28	Talbot Cr	Clallam County	\$197,060	Planning	36
29	Mason Cr	Clark County	\$155,200	Planning	37
30	Seabeck Cr	Kitsap County	\$2,066,837	Restoration	38
31	Kenney Cr	Whatcom County	\$442,500	Planning	39
32	Squalicum Cr	City of Bellingham	\$447,268	Restoration	40
33	Fisher Cr (2 barriers)	Skagit County	\$332,000	Planning	41,42
34	Spurgeon Cr (2 barriers)	Thurston County	\$1,700,000	Restoration	43,44
35	Naylors Cr (2 barriers)	Jefferson County	\$198,850	Planning	45,46
36	Geissler Cr (3 barriers)	Chehalis Basin Task Force	\$590,408	Restoration	47,48,49
37	Scammon Cr	Lewis Co CD	\$147,227	Restoration	50
38	Scammon Cr			Restoration	50 51
		Lewis County	\$561,560 \$404,500		
39 40	Dickerson Cr	Kitsap Co CD Pierce County	\$494,500	Restoration	52 53
40	Minter Cr George Davis Cr (3 barriers)	•	\$90,000 \$722,350	Planning	
41	` ,	City of Sammamish		Planning	54,55,56
42	Langlois Cr	Snoq Vall Water Impr Dist	\$65,200	Planning	57 50
43	Ebright Cr	City of Sammamish	\$352,100 \$544,748	Planning	58 50
44	Kristoferson Cr	Island Co DNR	\$544,718	Restoration	59 60
45	Starbird Cr	Skagit County	\$46,500	Planning	60
46	Scammon Cr (2 barriers)	Lewis County	\$160,100	Planning	61,62
47	Sexton Cr	Snohomish County	\$141,780	Planning	63
48	King Cr	Lewis Co CD	\$200,076	Restoration	64
49	King Cr	Lewis County	\$371,678	Restoration	65
50	Willows Cr	City of Redmond	\$400,000	Restoration	66
51	Ravensdale Cr (2 barriers)	King Co Parks and Rec	\$2,513,614	Restoration	67,68
52	Trib to MF Quilceda Cr	City of Marysville	\$162,740	Restoration	69

Project Rank	Stream Name	Project Sponsor	Requested Amount	Scope	Page #s
53	Secret Cr	Snohomish County	\$122,230	Planning	70
54	Trib to Grader Cr	Pacific Coast Salmon Coal	\$68,931	Restoration	71
55	Trib to Starbird Cr	Skagit County	\$64,000	Planning	72
56	Williams Cr	Snohomish County	\$63,750	Planning	73
57	Lyon Cr	City of Lake Forest Park	\$200,000	Planning	74
58	Secret Cr	Snohomish County	\$144,755	Planning	75
59	Secret Cr	Snohomish County	\$694,025	Restoration	76
60	Trib to Silver Lk	City of Everett	\$188,000	Planning	77
61	Ennis Cr (2 barriers)	City of Port Angeles	\$200,000	Planning	78,79
62	Panther Cr	City of Renton	\$424,150	Planning	80
63	Erick Cr	Cowlitz County	\$1,099,050	Restoration	81
64	Trib to Little Pilchuck Cr	Snohomish County	\$200,000	Planning	82
65	Trib to Little Pilchuck Cr	Snohomish County	\$200,000	Planning	83
66	Trib to Little Pilchuck Cr	Sound Salmon Solutions	\$190,000	Restoration	84

PROJECT SUMMARY		
OVERALL RANK	1	
STREAM NAME / TRIB TO	Johnson Cr / Hoko R	
WRIA NUMBER - NAME	19 - Lyre / Hoko	
SPECIES AFFECTED	COHO, STHD, SRCT, RT	
SCOPE	Planning	
SPONSOR	Clallam Co	
PATHWAY	Watershed: Pysht-Hoko	
# OF BARRIERS: SITE IDs	1: 80001261	
TOTAL LINEAR GAIN	2.40 Miles	
TOTAL REQUESTED AMOUNT	\$199,060	

BARRIER SUMMARY		
SITE ID	80001261	
FEATURE TYPE	Culvert	
% PASSABILITY	33	
OWNERSHIP	County - Clallam	
ROAD NAME	Ozette Lake Rd	



PROJECT SUMMARY		
OVERALL RANK	2	
STREAM NAME / TRIB TO	MF Newaukum R / NF Newaukum R	
WRIA NUMBER - NAME	23 - Upper Chehalis	
SPECIES AFFECTED	COHO, STHD, SRCT, RT	
SCOPE	Planning	
SPONSOR	Lewis Co	
PATHWAY	Watershed: Newaukum	
# OF BARRIERS: SITE IDs	1: 021(94001)(15790)	
TOTAL LINEAR GAIN	1.30 Miles	
TOTAL REQUESTED AMOUNT	\$97,730	

BARRIER SUMMARY	
SITE ID	021(94001)(15790)
FEATURE TYPE	Culvert
% PASSABILITY	33
OWNERSHIP	County - Lewis
ROAD NAME	Centralia Alpha Rd



PROJECT SUMMARY		
OVERALL RANK	3	
STREAM NAME / TRIB TO	NF Ostrander Cr / Cowlitz R	
WRIA NUMBER - NAME	26 - Cowlitz	
SPECIES AFFECTED	CHNK, COHO, STHD, SRCT, RT	
SCOPE	Restoration	
SPONSOR	Cowlitz Indian Tribe	
PATHWAY	Watershed: Lower Cowlitz	
# OF BARRIERS: SITE IDs	1: 601773	
TOTAL LINEAR GAIN	18.05 Miles	
TOTAL REQUESTED AMOUNT	\$530,893	

BARRIER SUMMARY		
SITE ID	601773	
FEATURE TYPE	Culvert	
% PASSABILITY	0	
OWNERSHIP	Private	
ROAD NAME	None - Railroad Xing	




PROJECT SUMMARY		
OVERALL RANK	4	
STREAM NAME / TRIB TO	Johnson Cr / Okanogan R	
WRIA NUMBER - NAME	49 - Okanogan	
SPECIES AFFECTED	CHNK, STHD, RT	
SCOPE	Restoration	
SPONSOR	Trout Unlimited	
PATHWAY	Watershed: Omak Cr-Okanogan	
# OF BARRIERS: SITE IDs	2: 990217, 960240	
TOTAL LINEAR GAIN	1.01 Miles	
TOTAL REQUESTED AMOUNT	\$1,294,908	

BARRIER SUMMARY		
SITE ID	990217	
FEATURE TYPE	Culvert	
% PASSABILITY	0	
OWNERSHIP	State - WSDOT	
ROAD NAME	US 97	



BARRIER SUMMARY		
SITE ID	960240	
FEATURE TYPE	Dam	
% PASSABILITY	33	
OWNERSHIP	State - WSDOT	
ROAD NAME	US 97 ROW	



PROJECT SUMMARY		
OVERALL RANK	5	
STREAM NAME / TRIB TO	Coleman Cr / Wilson Cr	
WRIA NUMBER - NAME	39 - Upper Yakima	
SPECIES AFFECTED	CHNK, COHO, STHD, RT	
SCOPE	Restoration	
SPONSOR	Kittitas Co CD	
PATHWAY	Watershed: Wilson-Cherry	
# OF BARRIERS: SITE IDs	1: Col05.09	
TOTAL LINEAR GAIN	0.35 Miles	
TOTAL REQUESTED AMOUNT	\$1,306,080	

BARRIER SUMMARY	
SITE ID	Col05.09
FEATURE TYPE	Culvert
% PASSABILITY	33
OWNERSHIP	County - Kittitas
ROAD NAME	Vantage Hwy



PROJECT SUMMARY	
OVERALL RANK	6
STREAM NAME / TRIB TO	Cottonwood Cr / Grande Ronde R
WRIA NUMBER - NAME	35 – Middle Snake
SPECIES AFFECTED	CHNK, STHD, BT, RT
SCOPE	Restoration
SPONSOR	Asotin Co CD
PATHWAY	Watershed: Tribs to Grande Ronde
# OF BARRIERS: SITE IDs	1: 602004
TOTAL LINEAR GAIN	2.54 Miles
TOTAL REQUESTED AMOUNT	\$445,300

BARRIER SUMMARY	
SITE ID	602004
FEATURE TYPE	Culvert
% PASSABILITY	0
OWNERSHIP	County - Asotin
ROAD NAME	Cottonwood Rd



PROJECT SUMMARY	
OVERALL RANK	7
STREAM NAME / TRIB TO	Dayton Cr / Goldsborough Cr
WRIA NUMBER - NAME	14 – Kennedy/Goldsborough
SPECIES AFFECTED	CHUM, COHO, SRCT, RT
SCOPE	Restoration
SPONSOR	Mason County
PATHWAY	Watershed: Goldsborough
# OF BARRIERS: SITE IDs	1: 115 MC209
TOTAL LINEAR GAIN	0.80 Miles
TOTAL REQUESTED AMOUNT	\$420,304

BARRIER SUMMARY	
SITE ID	115 MC209
FEATURE TYPE	Culvert
% PASSABILITY	67
OWNERSHIP	County - Mason
ROAD NAME	Highland Rd



PROJECT SUMMARY	
OVERALL RANK	8
STREAM NAME / TRIB TO	Catherine Cr / Stevens Cr
WRIA NUMBER - NAME	7 - Snohomish
SPECIES AFFECTED	STHD, COHO, RT
SCOPE	Planning
SPONSOR	Wild Fish Conservancy
PATHWAY	Watershed: Pilchuck
# OF BARRIERS: SITE IDs	1: 993474
TOTAL LINEAR GAIN	3.90 Miles
TOTAL REQUESTED AMOUNT	\$89,611

BARRIER SUMMARY	
SITE ID	993474
FEATURE TYPE	Culvert
% PASSABILITY	67
OWNERSHIP	Private
ROAD NAME	Private



PROJECT SUMMARY	
OVERALL RANK	9
STREAM NAME / TRIB TO	Chumstick Cr / Wenatchee R
WRIA NUMBER - NAME	45 – Wenatchee
SPECIES AFFECTED	CHNK, COHO, STHD, RT
SCOPE	Restoration
SPONSOR	Chelan County
PATHWAY	Coordinated
# OF BARRIERS: SITE IDs	2: 603526, 603531
TOTAL LINEAR GAIN	14.29 Miles
TOTAL REQUESTED AMOUNT	\$488,286

BARRIER SUMMARY	
SITE ID	603526
FEATURE TYPE	Culvert
% PASSABILITY	67
OWNERSHIP	County - Chelan
ROAD NAME	Motteler Rd




BARRIER SUMMARY	
SITE ID	603531
FEATURE TYPE	Culvert
% PASSABILITY	67
OWNERSHIP	County – Chelan
ROAD NAME	Alpenview Rd



PROJECT SUMMARY	
OVERALL RANK	10
STREAM NAME / TRIB TO	Little Pilchuck Cr / Pilchuck R
WRIA NUMBER - NAME	7 - Snohomish
SPECIES AFFECTED	COHO, STHD, SRCT, RT
SCOPE	Planning
SPONSOR	Tulalip Tribe
PATHWAY	Watershed: Pilchuck
# OF BARRIERS: SITE IDs	1: 07.0146 5.70
TOTAL LINEAR GAIN	11.20 Miles
TOTAL REQUESTED AMOUNT	\$197,633

BARRIER SUMMARY	
SITE ID	07.0146 5.70
FEATURE TYPE	Dam
% PASSABILITY	33
OWNERSHIP	Private
ROAD NAME	Little Pilchuck Rd



PROJECT SUMMARY	
OVERALL RANK	11
STREAM NAME / TRIB TO	Uncle Johns Cr / Oakland Bay
WRIA NUMBER - NAME	14 – Kennedy/Goldsborough
SPECIES AFFECTED	COHO, STHD, SRCT, RT
SCOPE	Planning
SPONSOR	Mason County
PATHWAY	Watershed: Goldsborough
# OF BARRIERS: SITE IDs	1: 115 MC018
TOTAL LINEAR GAIN	0.40 Miles
TOTAL REQUESTED AMOUNT	\$339,788

BARRIER SUMMARY	
SITE ID	115 MC018
FEATURE TYPE	Culvert
% PASSABILITY	Unknown
OWNERSHIP	County - Mason
ROAD NAME	Agate Loop Rd



PROJECT SUMMARY	
OVERALL RANK	12
STREAM NAME / TRIB TO	Mill Cr / Walla Walla R
WRIA NUMBER - NAME	32 – Walla Walla
SPECIES AFFECTED	CHNK, STHD, BT, RT
SCOPE	Restoration
SPONSOR	Tri-State Steelheaders
PATHWAY	Watershed: Mill Cr
# OF BARRIERS: SITE IDs	1: 602305
TOTAL LINEAR GAIN	0.38 Miles
TOTAL REQUESTED AMOUNT	\$1,667,912

BARRIER SUMMARY	
SITE ID	602305
FEATURE TYPE	Flume
% PASSABILITY	33
OWNERSHIP	City - Walla Walla
ROAD NAME	N/A



PROJECT SUMMARY	
OVERALL RANK	13
STREAM NAME / TRIB TO	Cooke Cr / Wilson Cr
WRIA NUMBER - NAME	39 – Upper Yakima
SPECIES AFFECTED	CHNK, COHO, STHD, BT
SCOPE	Restoration
SPONSOR	Kittitas Co CD
PATHWAY	Watershed: Wilson-Cherry
# OF BARRIERS: SITE IDs	2: Coo0.94, Coo01.28
TOTAL LINEAR GAIN	1.34 Miles
TOTAL REQUESTED AMOUNT	\$688,543

BARRIER SUMMARY	
SITE ID	Coo0.94
FEATURE TYPE	Dam
% PASSABILITY	33
OWNERSHIP	Private
ROAD NAME	N/A



BARRIER SUMMARY	
SITE ID	Coo1.28
FEATURE TYPE	Dam
% PASSABILITY	0
OWNERSHIP	Private
ROAD NAME	N/A



PROJECT SUMMARY	
OVERALL RANK	14
STREAM NAME / TRIB TO	Johnson Cr / Okanogan R
WRIA NUMBER - NAME	49 – Okanogan
SPECIES AFFECTED	CHNK, STHD, RT
SCOPE	Restoration
SPONSOR	Trout Unlimited
PATHWAY	WP: Omak Cr-Okanogan
# OF BARRIERS: SITE IDs	1: 992055
TOTAL LINEAR GAIN	0.07 Miles
TOTAL REQUESTED AMOUNT	\$489,673

BARRIER SUMMARY	
SITE ID	992055
FEATURE TYPE	Culvert
% PASSABILITY	67
OWNERSHIP	City - Riverside
ROAD NAME	State St



PROJECT SUMMARY	
OVERALL RANK	15
STREAM NAME / TRIB TO	NF Ostrander Cr / Ostrander Cr
WRIA NUMBER - NAME	26 – Cowlitz
SPECIES AFFECTED	CHNK, COHO, STHD, SRCT, RT
SCOPE	Planning
SPONSOR	Cowlitz County
PATHWAY	Watershed: Lower Cowlitz
# OF BARRIERS: SITE IDs	1: 106c0159
TOTAL LINEAR GAIN	1.12 Miles
TOTAL REQUESTED AMOUNT	\$322,150

BARRIER SUMMARY	
SITE ID	106c0159
FEATURE TYPE	Culvert
% PASSABILITY	67
OWNERSHIP	County – Cowlitz
ROAD NAME	Ostrander Rd



PROJECT SUMMARY	
OVERALL RANK	16
STREAM NAME / TRIB TO	Unnamed / MF Newaukum R
WRIA NUMBER - NAME	23 – Upper Chehalis
SPECIES AFFECTED	COHO, STHD, SRCT, RT
SCOPE	Planning
SPONSOR	Lewis County
PATHWAY	WP: Newaukum
# OF BARRIERS: SITE IDs	1: 125 1301E18A
TOTAL LINEAR GAIN	2.20 Miles
TOTAL REQUESTED AMOUNT	\$68,200

BARRIER SUMMARY	
SITE ID	125 1301E18A
FEATURE TYPE	Culvert
% PASSABILITY	67
OWNERSHIP	County - Lewis
ROAD NAME	Kruger Rd



PROJECT SUMMARY	
OVERALL RANK	17
STREAM NAME / TRIB TO	Lower Hoko Wetland Complex / Hoko R Trib
WRIA NUMBER - NAME	19 – Lyre/Hoko
SPECIES AFFECTED	COHO, STHD, SRCT, RT
SCOPE	Planning
SPONSOR	Clallam County
PATHWAY	Watershed: Pysht-Hoko
# OF BARRIERS: SITE IDs	1: 80001305
TOTAL LINEAR GAIN	2.40 Miles
TOTAL REQUESTED AMOUNT	\$199,960

BARRIER SUMMARY	
SITE ID	80001305
FEATURE TYPE	Culvert
% PASSABILITY	0
OWNERSHIP	County - Clallam
ROAD NAME	Hoko Ozette Rd



PROJECT SUMMARY	
OVERALL RANK	18
STREAM NAME / TRIB TO	Thorndyke Cr / Hood Canal
WRIA NUMBER - NAME	17 – Quilcene/Snow
SPECIES AFFECTED	CHUM, STHD, SRCT, RT
SCOPE	Planning
SPONSOR	Jefferson County
PATHWAY	Coordinated
# OF BARRIERS: SITE IDs	1: 160508
TOTAL LINEAR GAIN	10.04
TOTAL REQUESTED AMOUNT	\$198,313

BARRIER SUMMARY	
SITE ID	160508
FEATURE TYPE	Culvert
% PASSABILITY	33
OWNERSHIP	County - Jefferson
ROAD NAME	Thorndyke Rd



PROJECT SUMMARY	
OVERALL RANK	19
STREAM NAME / TRIB TO	Railroad Cr / Hoko R
WRIA NUMBER - NAME	19 – Lyre/Hoko
SPECIES AFFECTED	COHO, STHD, SRCT, RT
SCOPE	Restoration
SPONSOR	North Olympic Salmon Coalition
PATHWAY	Watershed: Pysht-Hoko
# OF BARRIERS: SITE IDs	1: 601572
TOTAL LINEAR GAIN	0.15 Miles
TOTAL REQUESTED AMOUNT	\$103,779

BARRIER SUMMARY	
SITE ID	601572
FEATURE TYPE	Culvert
% PASSABILITY	67
OWNERSHIP	Private
ROAD NAME	Abandoned Railroad Grade



PROJECT SUMMARY	
OVERALL RANK	20
STREAM NAME / TRIB TO	Delameter Cr / Arkansas Cr
WRIA NUMBER - NAME	26 – Cowlitz
SPECIES AFFECTED	CHNK, COHO, STHD, RT
SCOPE	Planning
SPONSOR	Cowlitz County
PATHWAY	Watershed: Lower Cowlitz
# OF BARRIERS: SITE IDs	1: 106c0057
TOTAL LINEAR GAIN	2.10 Miles
TOTAL REQUESTED AMOUNT	\$242,250

BARRIER SUMMARY	
SITE ID	106c0057
FEATURE TYPE	Culvert
% PASSABILITY	33
OWNERSHIP	County – Cowlitz
ROAD NAME	Garlock Rd



PROJECT SUMMARY	
OVERALL RANK	21
STREAM NAME / TRIB TO	Johnson Cr / Okanogan R
WRIA NUMBER - NAME	49 – Okanogan
SPECIES AFFECTED	CHNK, STHD, RT
SCOPE	Restoration
SPONSOR	Trout Unlimited
PATHWAY	Watershed: Omak Cr-Okanogan
# OF BARRIERS: SITE IDs	1: 114JC005
TOTAL LINEAR GAIN	0.34 Miles
TOTAL REQUESTED AMOUNT	\$480,670

BARRIER SUMMARY	
SITE ID	114JC005
FEATURE TYPE	Culvert
% PASSABILITY	0
OWNERSHIP	County – Okanogan
ROAD NAME	Greenacres Rd



PROJECT SUMMARY	
OVERALL RANK	22
STREAM NAME / TRIB TO	Caribou Cr / Wilson Cr
WRIA NUMBER - NAME	39 – Upper Yakima
SPECIES AFFECTED	CHNK, COHO, STHD, RT
SCOPE	Restoration
SPONSOR	Kittitas Co CD
PATHWAY	Watershed: Wilson-Cherry
# OF BARRIERS: SITE IDs	2: Car3.95, Car4.16
TOTAL LINEAR GAIN	0.86 Miles
TOTAL REQUESTED AMOUNT	\$355,334

BARRIER SUMMARY	
SITE ID	Car3.95
FEATURE TYPE	Dam
% PASSABILITY	33
OWNERSHIP	Private
ROAD NAME	N/A



BARRIER SUMMARY	
SITE ID	Car4.16
FEATURE TYPE	Dam
% PASSABILITY	33
OWNERSHIP	Private
ROAD NAME	N/A



PROJECT SUMMARY	
OVERALL RANK	23
STREAM NAME / TRIB TO	Mill Cr / Walla Walla R
WRIA NUMBER - NAME	32 – Walla Walla
SPECIES AFFECTED	CHNK, STHD, BT, RT
SCOPE	Planning
SPONSOR	Snake R Salmon Rec Board
PATHWAY	Watershed: Mill Cr
# OF BARRIERS: SITE IDs	2: 602299, 602300
TOTAL LINEAR GAIN	0.24 Miles
TOTAL REQUESTED AMOUNT	\$117,729

BARRIER SUMMARY	
SITE ID	602299
FEATURE TYPE	Flume
% PASSABILITY	33
OWNERSHIP	City - Walla Walla
ROAD NAME	N/A



BARRIER SUMMARY	
SITE ID	602300
FEATURE TYPE	Flume
% PASSABILITY	33
OWNERSHIP	City - Walla Walla
ROAD NAME	N/A



PROJECT SUMMARY	
OVERALL RANK	24
STREAM NAME / TRIB TO	Uncle John Cr / Oakland Bay
WRIA NUMBER - NAME	14 – Kennedy/Goldsborough
SPECIES AFFECTED	COHO, STHD, SRCT, RT
SCOPE	Restoration
SPONSOR	Mason County
PATHWAY	Watershed: Goldsborough
# OF BARRIERS: SITE IDs	1: 115 MC027
TOTAL LINEAR GAIN	1.00 Mile
TOTAL REQUESTED AMOUNT	\$420,304

BARRIER SUMMARY	
SITE ID	115 MC027
FEATURE TYPE	Culvert
% PASSABILITY	33
OWNERSHIP	County – Mason
ROAD NAME	Agate Loop Rd



PROJECT SUMMARY	
OVERALL RANK	25
STREAM NAME / TRIB TO	Unnamed / Little Pilchuck Cr
WRIA NUMBER - NAME	7 – Snohomish
SPECIES AFFECTED	COHO, STHD, SRCT, RT
SCOPE	Restoration
SPONSOR	Snohomish Co CD
PATHWAY	Watershed: Pilchuck
# OF BARRIERS: SITE IDs	1: 930001
TOTAL LINEAR GAIN	1.00 Mile
TOTAL REQUESTED AMOUNT	\$224,459

BARRIER SUMMARY	
SITE ID	930001
FEATURE TYPE	Culvert
% PASSABILITY	33
OWNERSHIP	Private
ROAD NAME	None



PROJECT SUMMARY	
OVERALL RANK	26
STREAM NAME / TRIB TO	Mill Cr / Peshastin Cr
WRIA NUMBER - NAME	45 – Wenatchee
SPECIES AFFECTED	STHD, BT, RT
SCOPE	Restoration
SPONSOR	Chelan County Nat Res
PATHWAY	Coordinated
# OF BARRIERS: SITE IDs	1: 040089
TOTAL LINEAR GAIN	4.35 Miles
TOTAL REQUESTED AMOUNT	\$494,599

BARRIER SUMMARY	
SITE ID	040089
FEATURE TYPE	Culvert
% PASSABILITY	33
OWNERSHIP	County - Chelan
ROAD NAME	Mountain Home Ranch Rd



PROJECT SUMMARY	
OVERALL RANK	27
STREAM NAME / TRIB TO	Parke Cr / Wilson Cr
WRIA NUMBER - NAME	39 – Upper Yakima
SPECIES AFFECTED	CHNK, COHO, STHD, RT
SCOPE	Restoration
SPONSOR	Kittitas Co CD
PATHWAY	Watershed: Wilson-Cherry
# OF BARRIERS: SITE IDs	2: Par1.01, Par1.37
TOTAL LINEAR GAIN	2.30
TOTAL REQUESTED AMOUNT	\$302,953

BARRIER SUMMARY	
SITE ID	Par1.01
FEATURE TYPE	Dam
% PASSABILITY	0
OWNERSHIP	Private
ROAD NAME	N/A



BARRIER SUMMARY	
SITE ID	Par1.37
FEATURE TYPE	Dam
% PASSABILITY	33
OWNERSHIP	Private
ROAD NAME	N/A



PROJECT SUMMARY	
OVERALL RANK	28
STREAM NAME / TRIB TO	Talbot Cr / Hoko R
WRIA NUMBER - NAME	19 – Lyre/Hoko
SPECIES AFFECTED	COHO, STHD, SRCT, RT
SCOPE	Planning
SPONSOR	Clallam County
PATHWAY	Watershed: Pysht-Hoko
# OF BARRIERS: SITE IDs	1: 80001307
TOTAL LINEAR GAIN	0.40 Miles
TOTAL REQUESTED AMOUNT	\$197,060

BARRIER SUMMARY	
SITE ID	80001307
FEATURE TYPE	Culvert
% PASSABILITY	67
OWNERSHIP	County – Clallam
ROAD NAME	Hoko Ozette Rd



PROJECT SUMMARY	
OVERALL RANK	29
STREAM NAME / TRIB TO	Mason Cr / EF Lexis R
WRIA NUMBER - NAME	27 – Lewis
SPECIES AFFECTED	COHO, STHD, SRCT, RT
SCOPE	Planning
SPONSOR	Clark County
PATHWAY	Coordinated
# OF BARRIERS: SITE IDs	1: 1350003
TOTAL LINEAR GAIN	3.15 Miles
TOTAL REQUESTED AMOUNT	\$155,200

BARRIER SUMMARY	
SITE ID	1350003
FEATURE TYPE	Culvert
% PASSABILITY	0
OWNERSHIP	County – Clark
ROAD NAME	NE 102nd Ave



PROJECT SUMMARY	
OVERALL RANK	30
STREAM NAME / TRIB TO	Seabeck Cr / Hood Canal
WRIA NUMBER - NAME	12 - Kitsap
SPECIES AFFECTED	CHUM, COHO, STHD, SRCT, RT
SCOPE	Restoration
SPONSOR	Hood Canal SEG
PATHWAY	Coordinated
# OF BARRIERS: SITE IDs	1: 15.0400 0.60
TOTAL LINEAR GAIN	10.20
TOTAL REQUESTED AMOUNT	\$2,066,837

BARRIER SUMMARY	
SITE ID	15.0400 0.60
FEATURE TYPE	Culvert
% PASSABILITY	33
OWNERSHIP	County - Kitsap
ROAD NAME	Holly-Seabeck Rd



PROJECT SUMMARY	
OVERALL RANK	31
STREAM NAME / TRIB TO	Kenney Cr / NF Nooksack R
WRIA NUMBER - NAME	01 - Nooksack
SPECIES AFFECTED	PINK, CHUM, CHNK, COHO, STHD, SRCT, RT
SCOPE	Planning
SPONSOR	Whatcom County
PATHWAY	Coordinated
# OF BARRIERS: SITE IDs	1: 01.0392 0.10
TOTAL LINEAR GAIN	4.26
TOTAL REQUESTED AMOUNT	\$442,500

BARRIER SUMMARY	
SITE ID	01.0392 0.10
FEATURE TYPE	Culvert; Fishway
% PASSABILITY	33
OWNERSHIP	County - Whatcom
ROAD NAME	North Fork Rd



PROJECT SUMMARY	
OVERALL RANK	32
STREAM NAME / TRIB TO	Squalicum Cr / Bellingham Bay
WRIA NUMBER - NAME	01 - Nooksack
SPECIES AFFECTED	CHUM, CHNK, COHO, STHD, SRCT, RT, BT
SCOPE	Restoration
SPONSOR	City of Bellingham
PATHWAY	Coordinated
# OF BARRIERS: SITE IDs	1: 990435
TOTAL LINEAR GAIN	8.90
TOTAL REQUESTED AMOUNT	\$447,268

BARRIER SUMMARY	
SITE ID	990435
FEATURE TYPE	Culvert
% PASSABILITY	67
OWNERSHIP	City - Bellingham
ROAD NAME	Squalicum Pkwy



PROJECT SUMMARY	
OVERALL RANK	33
STREAM NAME / TRIB TO	Fisher Cr / Carpenter Cr
WRIA NUMBER - NAME	03 – Lower Skagit/Samish
SPECIES AFFECTED	CHUM, CHNK, COHO, STHD, SRCT, RT
SCOPE	Planning
SPONSOR	Skagit County
PATHWAY	Coordinated
# OF BARRIERS: SITE IDs	2: 03.0181 0.55, 03.0181 2.45
TOTAL LINEAR GAIN	5.39
TOTAL REQUESTED AMOUNT	\$332,000

BARRIER SUMMARY	
SITE ID	03.0181 0.55
FEATURE TYPE	Culvert; Fishway
% PASSABILITY	67
OWNERSHIP	County - Skagit
ROAD NAME	Cedardale Rd



BARRIER SUMMARY	
SITE ID	03.0181 2.45
FEATURE TYPE	Culvert; Fishway
% PASSABILITY	67
OWNERSHIP	County - Skagit
ROAD NAME	Starbird Rd



PROJECT SUMMARY	
OVERALL RANK	34
STREAM NAME / TRIB TO	Spurgeon Cr / Deschutes R
WRIA NUMBER - NAME	13 - Deschutes
SPECIES AFFECTED	CHUM, CHNK, COHO, STHD, SRCT, RT
SCOPE	Restoration
SPONSOR	Thurston County
PATHWAY	Coordinated
# OF BARRIERS: SITE IDs	2: 115 TC125, 341645
TOTAL LINEAR GAIN	1.20
TOTAL REQUESTED AMOUNT	\$1,700,000

BARRIER SUMMARY	
SITE ID	115 TC125
FEATURE TYPE	Culvert
% PASSABILITY	33
OWNERSHIP	County - Thurston
ROAD NAME	Chehalis W Trail



BARRIER SUMMARY	
SITE ID	341645
FEATURE TYPE	Culvert
% PASSABILITY	33
OWNERSHIP	County - Thurston
ROAD NAME	Latigo St SE



PROJECT SUMMARY	
OVERALL RANK	35
STREAM NAME / TRIB TO	Naylors Cr / Chimacum Cr
WRIA NUMBER - NAME	17- Quilcene/Snow
SPECIES AFFECTED	PINK, CHUM, COHO, STHD, SRCT, RT
SCOPE	Planning
SPONSOR	Jefferson County
PATHWAY	Coordinated
# OF BARRIERS: SITE IDs	2: 160756, 162127
TOTAL LINEAR GAIN	4.93
TOTAL REQUESTED AMOUNT	\$198,850

BARRIER SUMMARY	
SITE ID	160756
FEATURE TYPE	Culvert; Fishway
% PASSABILITY	33
OWNERSHIP	County - Jefferson
ROAD NAME	W Valley Rd



BARRIER SUMMARY	
SITE ID	162127
FEATURE TYPE	Culvert
% PASSABILITY	33
OWNERSHIP	County - Jefferson
ROAD NAME	Gibbs Lake Rd



PROJECT SUMMARY	
OVERALL RANK	36
STREAM NAME / TRIB TO	Geissler Cr / Wynoochee R
WRIA NUMBER - NAME	22 - Lower Chehalis
SPECIES AFFECTED	CHUM, COHO, STHD, SRCT, RT
SCOPE	Restoration
SPONSOR	Chehalis Basin Task Force
PATHWAY	Coordinated
# OF BARRIERS: SITE IDs	3: 127Y0316, 127Y0374, 103-1022
TOTAL LINEAR GAIN	2.35
TOTAL REQUESTED AMOUNT	\$590,408

BARRIER SUMMARY	
SITE ID	127Y0316
FEATURE TYPE	Culvert
% PASSABILITY	67
OWNERSHIP	Private
ROAD NAME	driveway; Geissler Rd



BARRIER SUMMARY	
SITE ID	127Y0374
FEATURE TYPE	Culvert
% PASSABILITY	67
OWNERSHIP	Private
ROAD NAME	driveway; Geissler Rd



BARRIER SUMMARY	
SITE ID	103-1022
FEATURE TYPE	Culvert
% PASSABILITY	67
OWNERSHIP	County - Grays Harbor
ROAD NAME	Wynoochee Rd W



PROJECT SUMMARY	
OVERALL RANK	37
STREAM NAME / TRIB TO	Scammon Cr / Chehalis R
WRIA NUMBER - NAME	23 - Upper Chehalis
SPECIES AFFECTED	CHUM, CHNK, COHO, STHD, SRCT, RT
SCOPE	Restoration
SPONSOR	Lewis Co CD
PATHWAY	Coordinated
# OF BARRIERS: SITE IDs	1: 601854
TOTAL LINEAR GAIN	1.21
TOTAL REQUESTED AMOUNT	\$147,227

BARRIER SUMMARY	
SITE ID	601854
FEATURE TYPE	Culvert
% PASSABILITY	33
OWNERSHIP	Private
ROAD NAME	private; Cooks Hill Rd




PROJECT SUMMARY	
OVERALL RANK	38
STREAM NAME / TRIB TO	Scammon Cr / Chehalis R
WRIA NUMBER - NAME	23 - Upper Chehalis
SPECIES AFFECTED	CHUM, COHO, STHD, SRCT, RT
SCOPE	Restoration
SPONSOR	Lewis County
PATHWAY	Coordinated
# OF BARRIERS: SITE IDs	1: 021(91025)(01010)
TOTAL LINEAR GAIN	0.83
TOTAL REQUESTED AMOUNT	\$561,560

BARRIER SUMMARY	
SITE ID	021(91025)(01010)
FEATURE TYPE	Culvert
% PASSABILITY	0
OWNERSHIP	County - Lewis
ROAD NAME	Graf Rd



PROJECT SUMMARY	
OVERALL RANK	39
STREAM NAME / TRIB TO	Dickerson Cr / Chico Cr
WRIA NUMBER - NAME	15 - Kitsap
SPECIES AFFECTED	CHUM, COHO, STHD, SRCT, RT
SCOPE	Restoration
SPONSOR	Kitsap Co CD
PATHWAY	Coordinated
# OF BARRIERS: SITE IDs	1: 15.0231 0.40
TOTAL LINEAR GAIN	3.42 Miles
TOTAL REQUESTED AMOUNT	\$494,500

BARRIER SUMMARY	
SITE ID	15.0231 0.40
FEATURE TYPE	Other
% PASSABILITY	33
OWNERSHIP	Private
ROAD NAME	private; David Rd NW



PROJECT SUMMARY	
OVERALL RANK	40
STREAM NAME / TRIB TO	Minter Cr / Henderson Bay
WRIA NUMBER - NAME	15 - Kitsap
SPECIES AFFECTED	CHUM, CHNK, PINK, COHO, STHD, SRCT, RT
SCOPE	Planning
SPONSOR	Pierce County
PATHWAY	Coordinated
# OF BARRIERS: SITE IDs	1: 105 K050818b
TOTAL LINEAR GAIN	1.26 Miles
TOTAL REQUESTED AMOUNT	\$90,000

BARRIER SUMMARY	
SITE ID	105 K050818b
FEATURE TYPE	Culvert
% PASSABILITY	67
OWNERSHIP	County - Pierce
ROAD NAME	118 th Ave NW



PROJECT SUMMARY	
OVERALL RANK	41
STREAM NAME / TRIB TO	George Davis Cr / Lake Sammamish
WRIA NUMBER - NAME	8 – Cedar/Sammamish
SPECIES AFFECTED	SOCK, COHO, STHD, SRCT, RT
SCOPE	Planning
SPONSOR	City of Sammamish
PATHWAY	Coordinated
# OF BARRIERS: SITE IDs	3: 920017, 920111, 920112
TOTAL LINEAR GAIN	0.38 Miles
TOTAL REQUESTED AMOUNT	\$722,350


BARRIER SUMMARY	
SITE ID	920017
FEATURE TYPE	Culvert
% PASSABILITY	33
OWNERSHIP	Private
ROAD NAME	Lake Sammamish Shore Ln



BARRIER SUMMARY	
SITE ID	920111
FEATURE TYPE	Culvert
% PASSABILITY	0
OWNERSHIP	City - Sammamish
ROAD NAME	E Lake Sammamish Pkwy



BARRIER SUMMARY	
SITE ID	920112
FEATURE TYPE	Dam
% PASSABILITY	33
OWNERSHIP	City - Sammamish
ROAD NAME	E Lake Sammamish Pkwy



PROJECT SUMMARY	
OVERALL RANK	42
STREAM NAME / TRIB TO	Langlois Cr / Snoqualmie R
WRIA NUMBER - NAME	7 - Snohomish
SPECIES AFFECTED	CHNK, CHUM, COHO, STHD, SRCT, BT, RT
SCOPE	Planning
SPONSOR	Snoqualmie Valley Water Improvement Dist.
PATHWAY	Coordinated
# OF BARRIERS: SITE IDs	1: 101SC-07
TOTAL LINEAR GAIN	1.37 Miles
TOTAL REQUESTED AMOUNT	\$65,200

BARRIER SUMMARY	
SITE ID	101SC-07
FEATURE TYPE	Culvert
% PASSABILITY	67
OWNERSHIP	County - King
ROAD NAME	Snoqualmie Valley Trail



PROJECT SUMMARY	
OVERALL RANK	43
STREAM NAME / TRIB TO	Ebright Cr / Lake Sammamish
WRIA NUMBER - NAME	8 – Cedar/Sammamish
SPECIES AFFECTED	SOCK, COHO, STHD, SRCT, RT
SCOPE	Planning
SPONSOR	City of Sammamish
PATHWAY	Coordinated
# OF BARRIERS: SITE IDs	1: 920108
TOTAL LINEAR GAIN	1.11 Miles
TOTAL REQUESTED AMOUNT	\$352,100

BARRIER SUMMARY	
SITE ID	920108
FEATURE TYPE	Culvert
% PASSABILITY	67
OWNERSHIP	City - Sammamish
ROAD NAME	E Lake Sammamish Pkwy



PROJECT SUMMARY	
OVERALL RANK	44
STREAM NAME / TRIB TO	Kristoferson Cr / Triangle Cove
WRIA NUMBER - NAME	6 – Island
SPECIES AFFECTED	CHUM, COHO, STHD, SRCT, RT
SCOPE	Restoration
SPONSOR	Island Co DNR
PATHWAY	Coordinated
# OF BARRIERS: SITE IDs	1: 1320092
TOTAL LINEAR GAIN	0.82 Miles
TOTAL REQUESTED AMOUNT	\$544,718

BARRIER SUMMARY	
SITE ID	1320092
FEATURE TYPE	Culvert
% PASSABILITY	67
OWNERSHIP	County - Island
ROAD NAME	NE Camano Dr



PROJECT SUMMARY	
OVERALL RANK	45
STREAM NAME / TRIB TO	Starbird Cr / Fisher Cr
WRIA NUMBER - NAME	3 – Lower Skagit/Samish
SPECIES AFFECTED	CHUM, COHO, STHD, SRCT, RT
SCOPE	Planning
SPONSOR	Skagit County
PATHWAY	Coordinated
# OF BARRIERS: SITE IDs	1: CR77
TOTAL LINEAR GAIN	8.56 Miles
TOTAL REQUESTED AMOUNT	\$46,500

BARRIER SUMMARY	
SITE ID	CR77
FEATURE TYPE	Culvert
% PASSABILITY	33
OWNERSHIP	County - Skagit
ROAD NAME	Bulson Rd



PROJECT SUMMARY	
OVERALL RANK	46
STREAM NAME / TRIB TO	Scammon Cr / Chehalis R
WRIA NUMBER - NAME	23 – Upper Chehalis
SPECIES AFFECTED	CHUM, COHO, STHD, SRCT, RT
SCOPE	Planning
SPONSOR	Lewis County
PATHWAY	Coordinated
# OF BARRIERS: SITE IDs	2: 021(14001)(01340), 021(14004)(00698)
TOTAL LINEAR GAIN	1.37 Miles
TOTAL REQUESTED AMOUNT	\$160,100

BARRIER SUMMARY	
SITE ID	021(14001)(01340)
FEATURE TYPE	Culvert
% PASSABILITY	33
OWNERSHIP	County - Lewis
ROAD NAME	Graf Rd



BARRIER SUMMARY	
SITE ID	021(14004)(00698)
FEATURE TYPE	Culvert
% PASSABILITY	67
OWNERSHIP	County - Lewis
ROAD NAME	Blanchard Rd



PROJECT SUMMARY	
OVERALL RANK	47
STREAM NAME / TRIB TO	Sexton Cr/Pilchuck R
WRIA NUMBER - NAME	7 - Snohomish
SPECIES AFFECTED	CHNK, CHUM, COHO, PINK, STHD, SRCT, BT, RT
SCOPE	Planning
SPONSOR	Snohomish Co
PATHWAY	Coordinated
# OF BARRIERS: SITE IDs	1: 310516
TOTAL LINEAR GAIN	1.10 Miles
TOTAL REQUESTED AMOUNT	\$141,780

BARRIER SUMMARY	
SITE ID	310516
FEATURE TYPE	Culvert; Fishway
% PASSABILITY	67
OWNERSHIP	County - Snohomish
ROAD NAME	Sexton Rd



PROJECT SUMMARY	
OVERALL RANK	48
STREAM NAME / TRIB TO	King Cr / Olequa Cr
WRIA NUMBER - NAME	26 – Cowlitz
SPECIES AFFECTED	COHO, STHD, SRCT, RT
SCOPE	Restoration
SPONSOR	Lewis Co CD
PATHWAY	Coordinated
# OF BARRIERS: SITE IDs	1: 700119
TOTAL LINEAR GAIN	1.60 Miles
TOTAL REQUESTED AMOUNT	\$200,076

BARRIER SUMMARY	
SITE ID	700119
FEATURE TYPE	Culvert
% PASSABILITY	33
OWNERSHIP	Private
ROAD NAME	King Rd



PROJECT SUMMARY	
OVERALL RANK	49
STREAM NAME / TRIB TO	King Cr / Olequa Cr
WRIA NUMBER - NAME	26 – Cowlitz
SPECIES AFFECTED	COHO, STHD, SRCT, RT
SCOPE	Restoration
SPONSOR	Lewis County
PATHWAY	Coordinated
# OF BARRIERS: SITE IDs	1: 700120
TOTAL LINEAR GAIN	1.12 Miles
TOTAL REQUESTED AMOUNT	\$371,678

BARRIER SUMMARY	
SITE ID	700120
FEATURE TYPE	Culvert
% PASSABILITY	33
OWNERSHIP	County - Lewis
ROAD NAME	King Rd



PROJECT SUMMARY	
OVERALL RANK	50
STREAM NAME / TRIB TO	Willows Cr / Sammamish R
WRIA NUMBER - NAME	8 – Cedar/Sammamish
SPECIES AFFECTED	COHO, SOCK, STHD, SRCT, RT
SCOPE	Restoration
SPONSOR	City of Redmond
PATHWAY	Coordinated
# OF BARRIERS: SITE IDs	1: 600300
TOTAL LINEAR GAIN	1.79 Miles
TOTAL REQUESTED AMOUNT	\$400,000

BARRIER SUMMARY	
SITE ID	600300
FEATURE TYPE	Culvert
% PASSABILITY	33
OWNERSHIP	City - Redmond
ROAD NAME	Willows Rd NE



PROJECT SUMMARY	
OVERALL RANK	51
STREAM NAME / TRIB TO	Ravensdale Cr / Lake Sawyer
WRIA NUMBER - NAME	9 – Duwamish/Green
SPECIES AFFECTED	CHUM, CHNK, COHO, STHD, SRCT, RT
SCOPE	Restoration
SPONSOR	King County Parks & Recreation
PATHWAY	Coordinated
# OF BARRIERS: SITE IDs	2: 930418, 930417
TOTAL LINEAR GAIN	0.65 Miles
TOTAL REQUESTED AMOUNT	\$2,513,614

BARRIER SUMMARY	
SITE ID	930418
FEATURE TYPE	Culvert
% PASSABILITY	67
OWNERSHIP	County - King
ROAD NAME	Trail; SR 169



BARRIER SUMMARY	
SITE ID	930417
FEATURE TYPE	Culvert
% PASSABILITY	33
OWNERSHIP	County - King
ROAD NAME	Trail; SR 169



PROJECT SUMMARY	
OVERALL RANK	52
STREAM NAME / TRIB TO	Unnamed / MF Quilceda Cr
WRIA NUMBER - NAME	7 - Snohomish
SPECIES AFFECTED	CHNK, CHUM, PINK, COHO, STHD, SRCT, RT
SCOPE	Restoration
SPONSOR	City of Marysville
PATHWAY	Coordinated
# OF BARRIERS: SITE IDs	1: 933309
TOTAL LINEAR GAIN	0.17 Miles
TOTAL REQUESTED AMOUNT	\$162,740

BARRIER SUMMARY	
SITE ID	933309
FEATURE TYPE	Culvert
% PASSABILITY	33
OWNERSHIP	City - Marysville
ROAD NAME	City trail; 152 nd St NE



PROJECT SUMMARY	
OVERALL RANK	53
STREAM NAME / TRIB TO	Secret Cr / Pilchuck Cr
WRIA NUMBER - NAME	5 - Stillaguamish
SPECIES AFFECTED	CHUM, COHO, STHD, SRCT, RT
SCOPE	Planning
SPONSOR	Snohomish County
PATHWAY	Coordinated
# OF BARRIERS: SITE IDs	1: 992167
TOTAL LINEAR GAIN	1.77 Miles
TOTAL REQUESTED AMOUNT	\$122,230

BARRIER SUMMARY	
SITE ID	992167
FEATURE TYPE	Culvert; Fishway
% PASSABILITY	67
OWNERSHIP	County - Snohomish
ROAD NAME	4 th Ave NW



PROJECT SUMMARY	
OVERALL RANK	54
STREAM NAME / TRIB TO	Unnamed / Grader Cr
WRIA NUMBER - NAME	20 – Soleduc/Hoh
SPECIES AFFECTED	COHO, STHD, SRCT, RT
SCOPE	Restoration
SPONSOR	Pacific Coast Salmon Coalition
PATHWAY	Coordinated
# OF BARRIERS: SITE IDs	1: 132131541
TOTAL LINEAR GAIN	0.06 Miles
TOTAL REQUESTED AMOUNT	\$68,931

BARRIER SUMMARY	
SITE ID	132131541
FEATURE TYPE	Culvert; Fishway
% PASSABILITY	33
OWNERSHIP	Private
ROAD NAME	Private/US 101



PROJECT SUMMARY	
OVERALL RANK	55
STREAM NAME / TRIB TO	Unnamed / Starbird Cr
WRIA NUMBER - NAME	3 – Lower Skagit/Samish
SPECIES AFFECTED	COHO, STHD, SRCT, RT
SCOPE	Planning
SPONSOR	Skagit County
PATHWAY	Coordinated
# OF BARRIERS: SITE IDs	1: CR80
TOTAL LINEAR GAIN	0.24 Miles
TOTAL REQUESTED AMOUNT	\$64,000

BARRIER SUMMARY	
SITE ID	CR80
FEATURE TYPE	Culvert
% PASSABILITY	0
OWNERSHIP	County - Skagit
ROAD NAME	Starbird Rd



PROJECT SUMMARY	
OVERALL RANK	56
STREAM NAME / TRIB TO	Williams Cr / Pilchuck R
WRIA NUMBER - NAME	7 - Snohomish
SPECIES AFFECTED	CHUM, COHO, STHD, SRCT, BT, RT
SCOPE	Planning
SPONSOR	Snohomish County
PATHWAY	Coordinated
# OF BARRIERS: SITE IDs	1: XID5170
TOTAL LINEAR GAIN	0.22 Miles
TOTAL REQUESTED AMOUNT	\$63,750

BARRIER SUMMARY	
SITE ID	XID5170
FEATURE TYPE	Culvert
% PASSABILITY	33
OWNERSHIP	County - Snohomish
ROAD NAME	Unnamed; S Machias Rd



PROJECT SUMMARY	
OVERALL RANK	57
STREAM NAME / TRIB TO	Lyon Cr / Lake Washington
WRIA NUMBER - NAME	8 – Cedar/Sammamish
SPECIES AFFECTED	CHNK, SOCK, COHO, STHD, SRCT, RT
SCOPE	Planning
SPONSOR	City of Lake Forest Park
PATHWAY	Coordinated
# OF BARRIERS: SITE IDs	1: 990253
TOTAL LINEAR GAIN	0.03 Miles
TOTAL REQUESTED AMOUNT	\$200,000

BARRIER SUMMARY	
SITE ID	990253
FEATURE TYPE	Culvert
% PASSABILITY	67
OWNERSHIP	City of Lake Forest Park
ROAD NAME	SR 104



PROJECT SUMMARY	
OVERALL RANK	58
STREAM NAME / TRIB TO	Secret Cr / Pilchuck Cr
WRIA NUMBER - NAME	5 - Stillaguamish
SPECIES AFFECTED	CHNK, PINK, CHUM, COHO, STHD, SRCT, RT
SCOPE	Planning
SPONSOR	Snohomish County
PATHWAY	Coordinated
# OF BARRIERS: SITE IDs	1: 992169
TOTAL LINEAR GAIN	0.18 Miles
TOTAL REQUESTED AMOUNT	\$144,755

BARRIER SUMMARY	
SITE ID	992169
FEATURE TYPE	Culvert
% PASSABILITY	33
OWNERSHIP	County - Snohomish
ROAD NAME	W Sunday Lake Rd



PROJECT SUMMARY	
OVERALL RANK	59
STREAM NAME / TRIB TO	Secret Cr / Pilchuck Cr
WRIA NUMBER - NAME	5 - Stillaguamish
SPECIES AFFECTED	CHUM, COHO, STHD, SRCT, RT
SCOPE	Restoration
SPONSOR	Snohomish County
PATHWAY	Coordinated
# OF BARRIERS: SITE IDs	1: 991974
TOTAL LINEAR GAIN	0.19 Miles
TOTAL REQUESTED AMOUNT	\$694,025

BARRIER SUMMARY	
SITE ID	991974
FEATURE TYPE	Culvert
% PASSABILITY	33
OWNERSHIP	County - Snohomish
ROAD NAME	268 th St NW



PROJECT SUMMARY	
OVERALL RANK	60
STREAM NAME / TRIB TO	Unnamed / Silver Lake
WRIA NUMBER - NAME	8 – Cedar/Sammamish
SPECIES AFFECTED	COHO, STHD, SRCT, RT
SCOPE	Planning
SPONSOR	City of Everett
PATHWAY	Coordinated
# OF BARRIERS: SITE IDs	1: 993125
TOTAL LINEAR GAIN	0.09 Miles
TOTAL REQUESTED AMOUNT	\$188,000

BARRIER SUMMARY	
SITE ID	993125
FEATURE TYPE	Culvert
% PASSABILITY	0
OWNERSHIP	City - Everett
ROAD NAME	Silver Lake Rd




PROJECT SUMMARY	
OVERALL RANK	61
STREAM NAME / TRIB TO	Ennis Cr / Strait of Juan de Fuca
WRIA NUMBER - NAME	18 – Elwha/Dungeness
SPECIES AFFECTED	CHUM, CHNK, PINK, COHO, STHD, SRCT, BT, RT
SCOPE	Planning
SPONSOR	City of Port Angeles
PATHWAY	Coordinated
# OF BARRIERS: SITE IDs	2: 931825, 992658
TOTAL LINEAR GAIN	1.20 Miles
TOTAL REQUESTED AMOUNT	\$200,000

BARRIER SUMMARY	
SITE ID	931825
FEATURE TYPE	Other
% PASSABILITY	33
OWNERSHIP	City - Port Angeles
ROAD NAME	Olympic Discovery Trail/Rayonier Access Rd



BARRIER SUMMARY	
SITE ID	992658
FEATURE TYPE	Culvert
% PASSABILITY	33
OWNERSHIP	City - Port Angeles
ROAD NAME	E Ennis Cr Rd



PROJECT SUMMARY	
OVERALL RANK	62
STREAM NAME / TRIB TO	Panther Cr / Black R
WRIA NUMBER - NAME	9 – Duwamish/Green
SPECIES AFFECTED	COHO, STHD, SRCT, RT
SCOPE	Planning
SPONSOR	City of Renton
PATHWAY	Coordinated
# OF BARRIERS: SITE IDs	1: 931933
TOTAL LINEAR GAIN	0.78 Miles
TOTAL REQUESTED AMOUNT	\$424,150

BARRIER SUMMARY	
SITE ID	931933
FEATURE TYPE	Culvert
% PASSABILITY	0
OWNERSHIP	City - Renton
ROAD NAME	Talbot Rd



PROJECT SUMMARY	
OVERALL RANK	63
STREAM NAME / TRIB TO	Erick Cr / Abernethy Cr
WRIA NUMBER - NAME	25 – Grays/Elochoman
SPECIES AFFECTED	COHO, STHD, RT
SCOPE	Restoration
SPONSOR	Cowlitz County
PATHWAY	Coordinated
# OF BARRIERS: SITE IDs	1: 106c0008
TOTAL LINEAR GAIN	2.82 Miles
TOTAL REQUESTED AMOUNT	\$1,099,050

BARRIER SUMMARY	
SITE ID	106c0008
FEATURE TYPE	Culvert
% PASSABILITY	33
OWNERSHIP	County - Cowlitz
ROAD NAME	Abernathy Creek Rd



PROJECT SUMMARY	
OVERALL RANK	64
STREAM NAME / TRIB TO	Unnamed / Little Pilchuck Cr
WRIA NUMBER - NAME	7 - Snohomish
SPECIES AFFECTED	COHO, STHD, SRCT, RT
SCOPE	Planning
SPONSOR	Snohomish County
PATHWAY	Watershed: Pilchuck
# OF BARRIERS: SITE IDs	1: 810283
TOTAL LINEAR GAIN	0.10 Miles
TOTAL REQUESTED AMOUNT	\$200,000

BARRIER SUMMARY	
SITE ID	810283
FEATURE TYPE	Culvert
% PASSABILITY	33
OWNERSHIP	County - Snohomish
ROAD NAME	123 rd Ave NE



PROJECT SUMMARY	
OVERALL RANK	65
STREAM NAME / TRIB TO	Unnamed / Little Pilchuck Cr
WRIA NUMBER - NAME	7 - Snohomish
SPECIES AFFECTED	COHO, STHD, SRCT, RT
SCOPE	Planning
SPONSOR	Snohomish County
PATHWAY	Watershed: Pilchuck
# OF BARRIERS: SITE IDs	1: 930004
TOTAL LINEAR GAIN	0.40 Miles
TOTAL REQUESTED AMOUNT	\$200,000

BARRIER SUMMARY				
SITE ID	930004			
FEATURE TYPE	Culvert			
% PASSABILITY	67			
OWNERSHIP	County - Snohomish			
ROAD NAME	66 th St NE			



PROJECT SUMMARY				
OVERALL RANK	66			
STREAM NAME / TRIB TO	Unnamed / Little Pilchuck Cr			
WRIA NUMBER - NAME	7 - Snohomish			
SPECIES AFFECTED	COHO, STHD, SRCT, RT			
SCOPE	Restoration			
SPONSOR	Sound Salmon Solutions			
PATHWAY	Watershed: Pilchuck			
# OF BARRIERS: SITE IDs	1: 930005			
TOTAL LINEAR GAIN	0.70 Miles			
TOTAL REQUESTED AMOUNT	\$190,000			

BARRIER SUMMARY				
SITE ID	930005			
FEATURE TYPE	Culvert			
% PASSABILITY	0			
OWNERSHIP	Private			
ROAD NAME	123 rd Ave NE			

