Land Transactions June 7 & 8, 2013

Acquisition Steps

Scoping and Need

Evaluation and Prioritization

Land Transaction

Integrating Ownership

Acquisition Steps

Scoping and Need

Evaluation and Prioritization

Land Transaction

Integrating Ownership

3

Land Transaction Stages

- Appraisal
- Appraisal Review
- Negotiations
- Purchase Option
- Fish and Wildlife Commission Approval *
- Close

Land Transaction Appraisal

- Appraisal Required by RCW 8.26.180
 - "(2) Real property shall be appraised before the initiation of negotiations …"
 - "(3) The acquiring agency shall provide the owner of real property to be acquired with a written statement of ... the amount it established as just compensation."

Land Transaction Appraisal

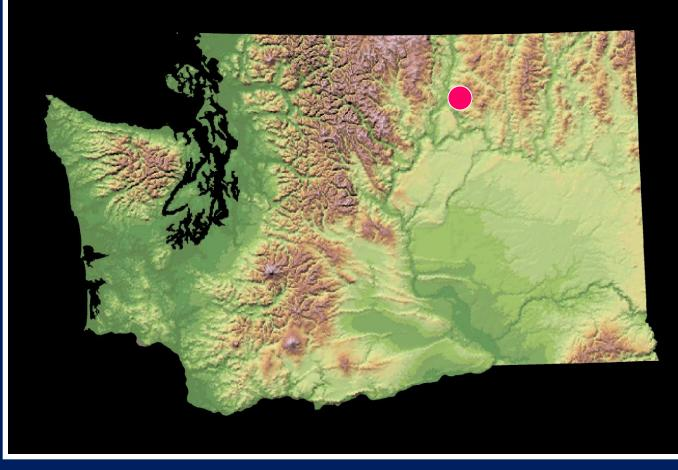
- Appraisal Standards
 - Determined by funding source
 - State funds require the Uniform Standards of Professional Appraisal Practice, referred to a USPAP
 - Federal funds require Uniform Standards for Federal Land Acquisition, referred to as "yellow book"

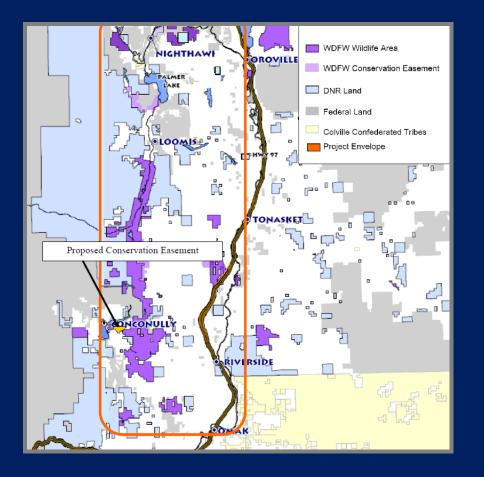
Land Transaction Appraisal

- Independent Fee Appraisers
 - 43 firms under contract
 - Firms selected based on knowledge in an area or property type
- Appraisal Review
 - Reviewed for compliance with appraisal standards
 - WDFW Chief Appraiser Shawn Kyes, MAI
 - Federal funds also require federal review

Just Compensation Established – Negotiations Begin

Project Location





WDFW Lands 20/20










June 7 & 8, 2013 WDFW Commission Meeting Presentation













Hood Canal Coordinating Council

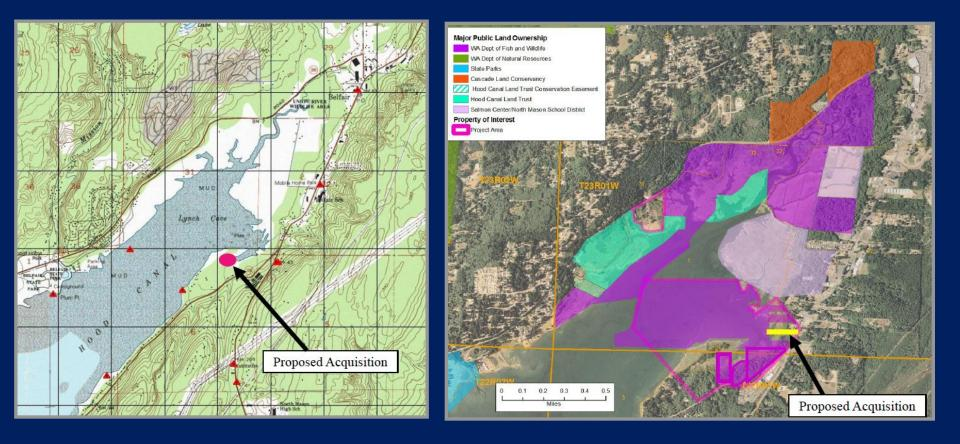
Pacific Coast Joint Venture

WDFW Lands 20/20



• Lynch Cove supports over 15,000 wintering waterfowl, five species of salmon including summer chum and Chinook.









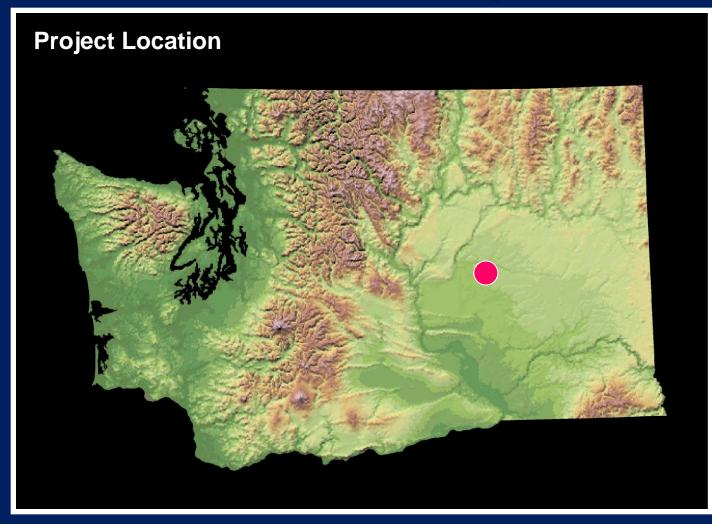


Recreation and Conservation Office





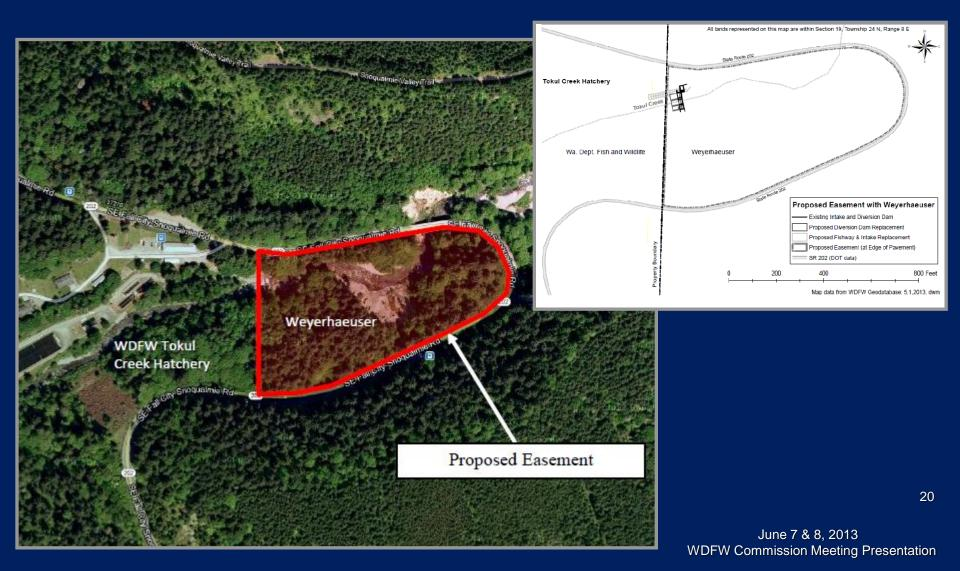
Yellowstone Pipeline Company Grant County



Tokul Creek Hatchery King County

Project Location

Tokul Creek Hatchery King County



Tokul Creek Hatchery King County

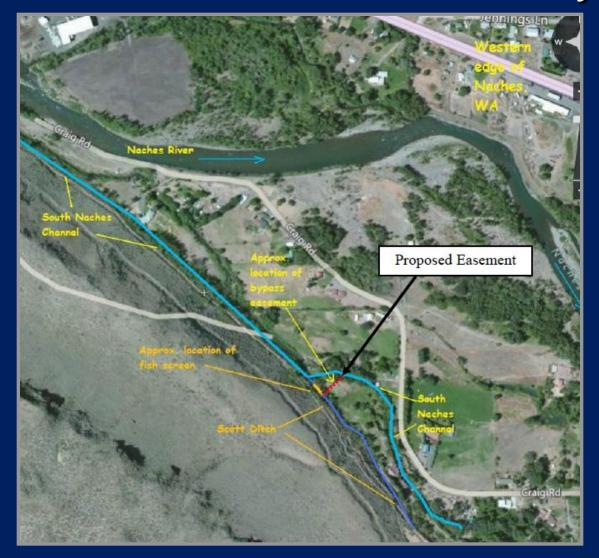


Scott Ditch Fish Bypass Kittitas County

Project Location



Scott Ditch Fish Bypass Kittitas County



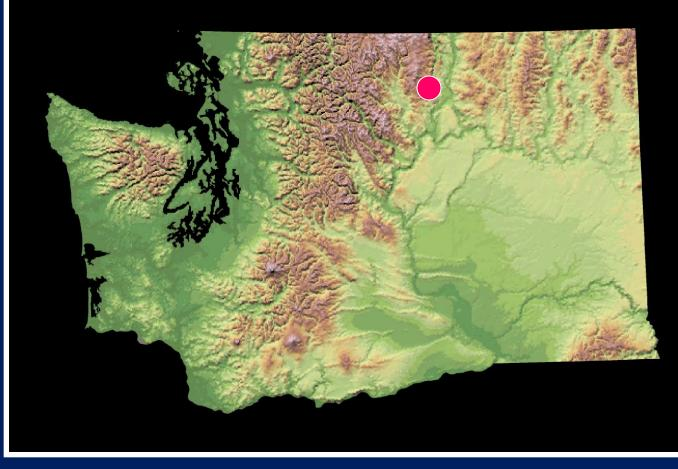
Easement Area Shown in Red 5' X 76.1'

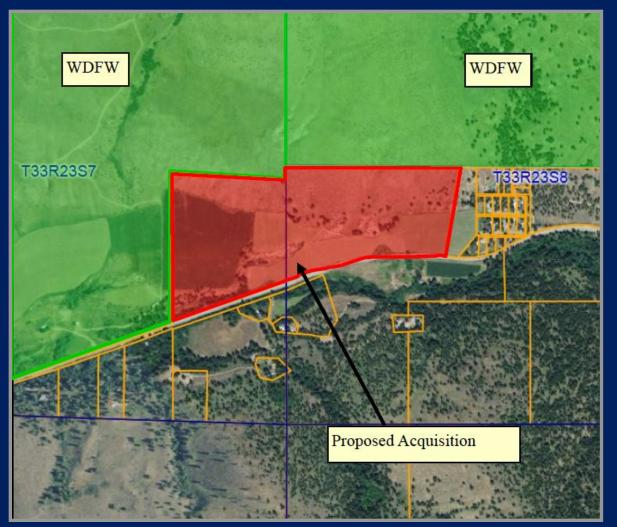
June 7 & 8, 2013 WDFW Commission Meeting Presentation

Scott Ditch Fish Bypass Kittitas County

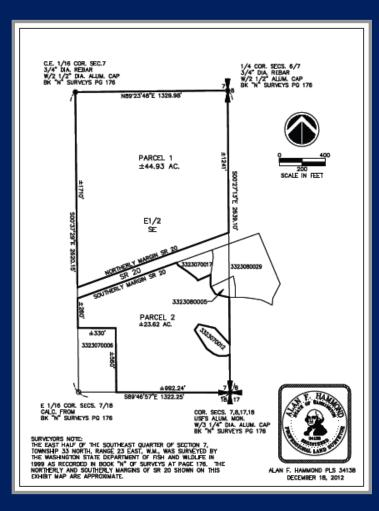


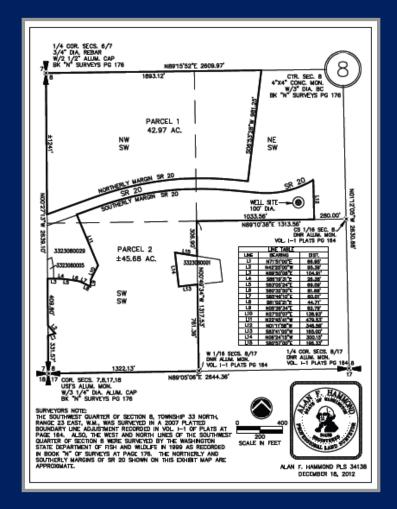
Project Location





June 7 & 8, 2013 WDFW Commission Meeting Presentation







PUBLIC COMMENT

Land Transactions

June 7 & 8, 2013

June 7 & 8, 2013 WDFW Commission Meeting Presentation