

Acquisition Steps

Scoping and Need

Evaluation and Prioritization

Land Transaction

> Integrating Ownership

Acquisition Steps

Scoping and Need

Evaluation and Prioritization

Land Transaction

> Integrating Ownership

Land Transaction Stages

- Appraisal
- Appraisal Review
- Negotiations
- Purchase Option
- Fish and Wildlife Commission Approval *
- Close

Land Transaction Appraisal


- Appraisal Required by RCW 8.26.180
 - "(2) Real property shall be appraised before the initiation of negotiations ..."
 - "(3) The acquiring agency shall provide the owner of real property to be acquired with a written statement of ... the amount it established as just compensation."

Land Transaction Appraisal

- **Appraisal Standards**
 - Determined by funding source
 - State funds require the Uniform Standards of Professional Appraisal Practice, referred to a USPAP
 - Federal funds require Uniform Standards for Federal Land Acquisition, referred to as "yellow book"

Land Transaction Appraisal

- Independent Fee Appraisers
 - 43 firms under contract
 - Firms selected based on knowledge in an area or property type
- Appraisal Review
 - Reviewed for compliance with appraisal standards
 - WDFW Chief Appraiser Shawn Kyes, MAI
 - Federal funds also require federal review
- Just Compensation Established Negotiations Begin

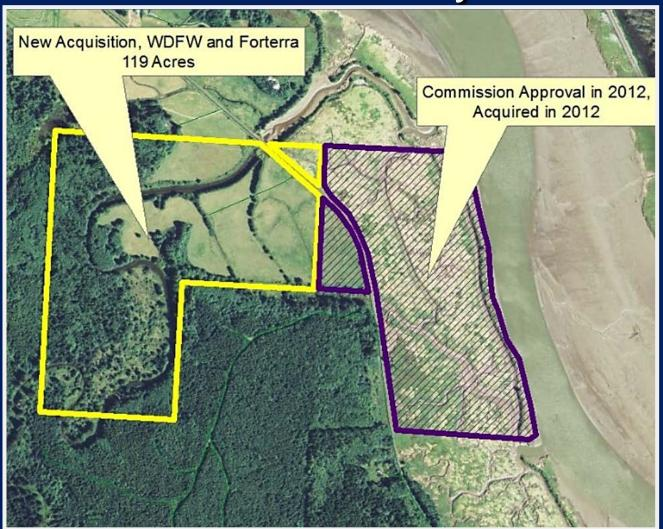






Emergent Salt Marsh

Forested Freshwater Wetlands



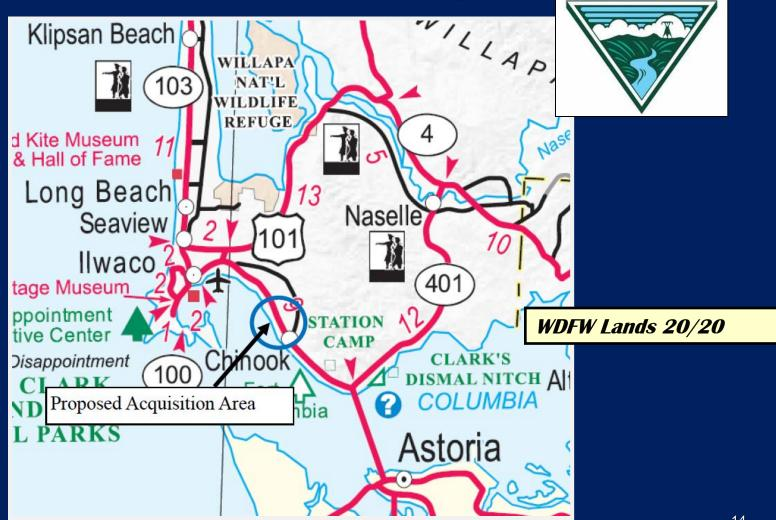


Unit of Johns River Wildlife Area \$1,000 Annual Operating Costs USFWS Funded Purchase

Mattson Property Pacific County




Mattson Property Pacific County



Mattson Property Pacific County



Mattson Property Pacific County



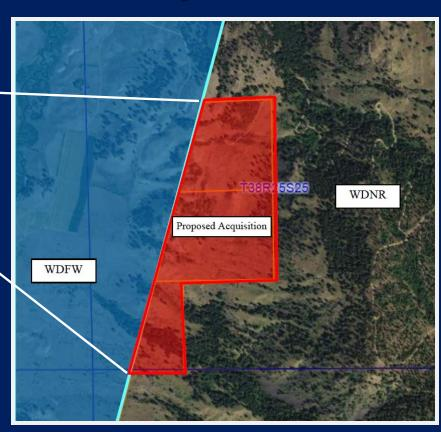
Unit of Johns River Wildlife Area

\$1,600 Annual Operating Cost

Bonneville Power Administration Funded Purchase












Addition to Sinlahekin Wildlife Area

\$1,000 Annual Operating Costs

\$580 Estimated Payment In-Lieu of Tax

Purchase Funded by
US Fish & Wildlife Service



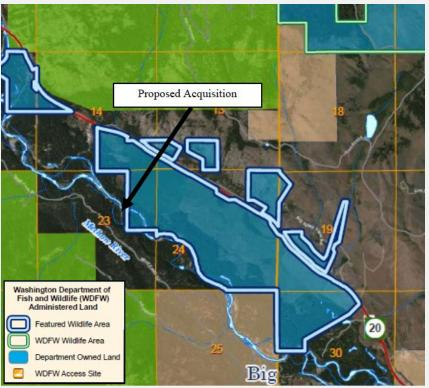



Fronts on the Methow River

North of Winthrop

Adjacent to Big Valley Unit







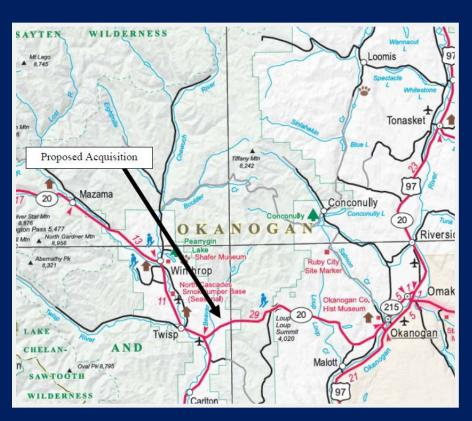
Addition to Methow Wildlife Area

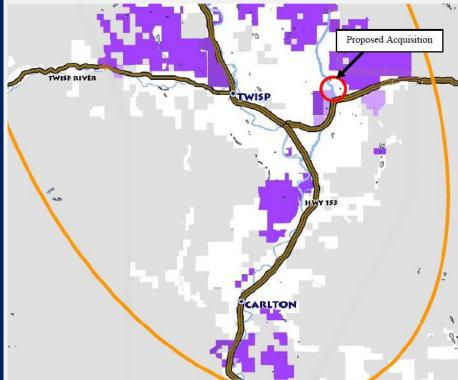
\$250 Annual Operating Costs

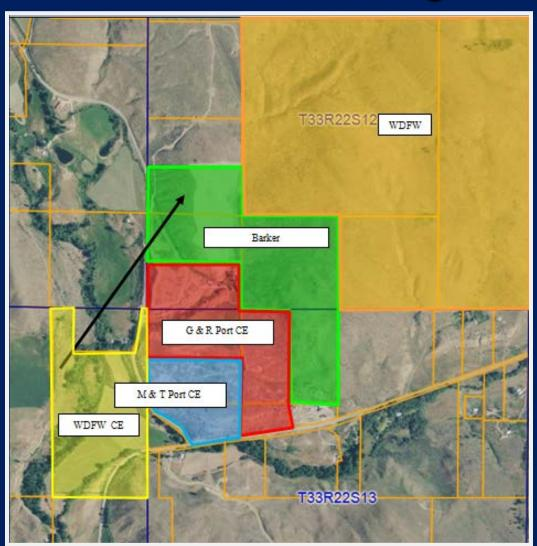
\$10 Estimated Payment In-Lieu of Tax

Purchase Funded by
US Fish & Wildlife Service









E. Barker 100 Acres

G & R Port 66.39 Acres

M & T Port 29.30 Acres





Addition to Methow Wildlife Area

\$800 Annual Operating Costs


\$1,500 Annual Monitoring Costs

\$200 Estimated Payment In-Lieu of Tax

Purchase Funded by

US Fish & Wildlife Service

Yellowstone Pipeline Company Grant County



Yellowstone Pipeline Company Grant County





Yellowstone Pipeline Company Grant County



PUBLIC COMMENT

Land Transactions August 2 & 3, 2013