Lands 20/20 Overview and Proposed Acquisition Grant Submittals For 2015

> Cynthia Wilkerson and Lauri Vigue Wildlife Program

Lands 20/20 Presentation

- WDFW Mission/Strategic Plan
- Conservation tools
- Land acquisition priorities
- Acquisition steps
- Acquisition funding sources
- 2015 Project Proposals
- Public comment summary
- Next steps

Preserve, protect and perpetuate fish, wildlife and ecosystems while providing sustainable and wildlife recreational and commercial opportunities

<u>Goal #1:</u> Conserve and protect native fish and wildlife.

<u>Goal #2:</u> Provide sustainable fishing, hunting, and other wildlife- related recreational and commercial experiences.

<u>Goal #3:</u> Promote a healthy economy, protect community character, maintain an overall high quality of life, and deliver high-quality customer service.

<u>Goal #4:</u> Build an effective and efficient organization by supporting our workforce, improving business processes, and investing in technology.

WDFW Conservation Tools

Regulatory

Species Augmentation

Land Use Planning Assistance

Private Lands Partnerships

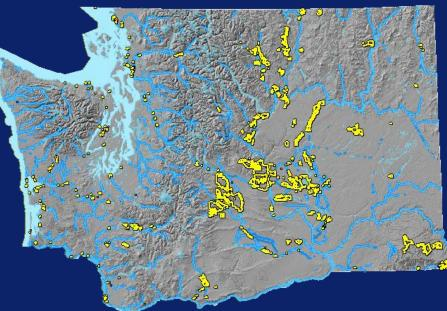
Real Property Management and Transactions





WDFW Lands

- Wildlife Areas = ~1,000,000 acres
 - Open 365 days/ year
 Four million visitors/ year
- Boat launch/Water Access
 Sites = 700







WDFW Land Acquisition Principles Conservation Initiative

□ Optimize, pursue, and use partnerships □ Evaluate whether acquisition is the best conservation alternative □ Pursue lands that provide long-term opportunities □ Pursue lands that will provide long-term ecological value □ Place a higher value on acquisitions that create blocks of ownership □ Pursue easements or other non-fee title options on smaller tracts □ Prioritize lands that are ecologically or socially important

Aquatic Habitats





Critical Habitat for Specific Species







Terrestrial Habitats







Statewide Priority Landscapes





Scoping and Need



Evaluation and Prioritization



Acquisition Implementation

Integrating Ownership

Information is subject to changes and amendments over time.

FISH ------


Lynx Recovery Plan

hington Department of Fish and Wildl

Game Management Plan July 2015 - June 2021

Washington's





Implementation

Integrating Ownership

Scoping and Need

Evaluation and Prioritization






Acquisition Implementation

Integrating Ownership

Information is subject to changes and amendments over time.

Scoping and Need

Evaluation and Prioritization





Acquisition Implementation

Integrating Ownership

Information is subject to changes and amendments over time.

February 6-7, 2015, WDFW Commission Meeting Presentation

Major Acquisition Funding Sources

WA State Recreation and Conservation Office (RCO)

 Aquatic Lands Enhancement Account (ALEA), Washington Wildlife and Recreation Program (WWRP), Salmon Recovery Funding Board (SRFB)




- USFWS
 - Cooperative Endangered Species Conservation Fund "Section 6"
 - National Coastal Wetland Conservation Act
 - North American Wetland Conservation Act




Strengthen common, shared values

Open Spaces

Protection of Water







Information is subject to changes and amendments over time.

Conservation Partners

Recreation & Conservation Funding Board





Recreation and Conservation Office

Trust for Public Lands Local Land Trusts **Conservation Northwest** The Nature Conservancy **Mule Deer Foundation Duke Foundation** US Fish & Wildlife Service **US Forest Service** DNR State Parks BLM Private landowners.







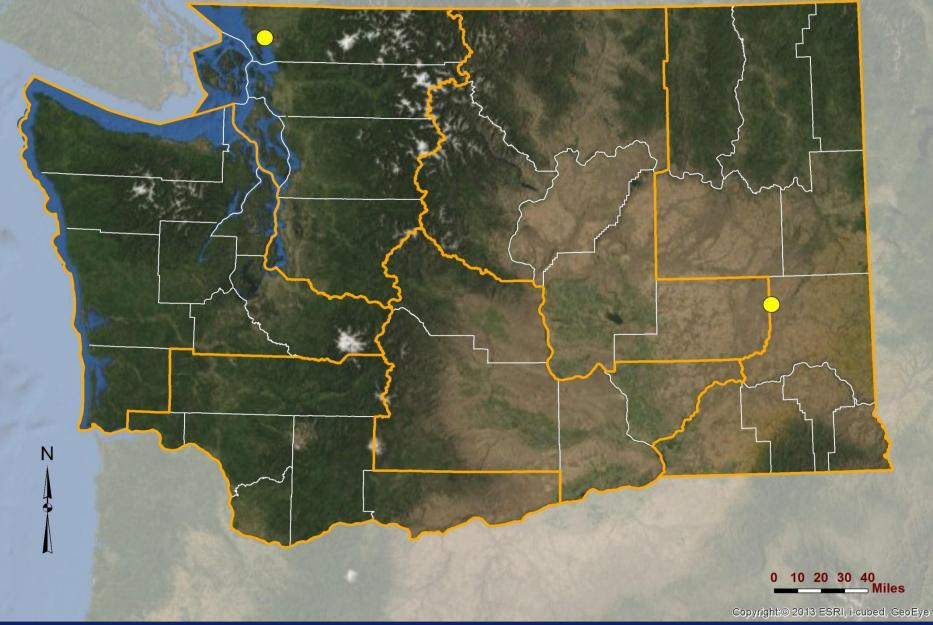








2015 WDFW Land Acquisition Project Proposals

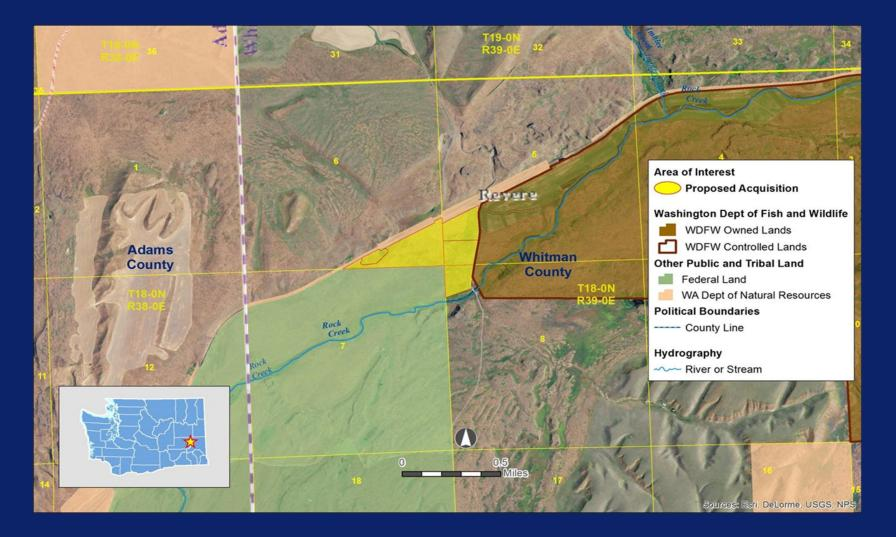


Lands 20/20 Overview

Region 1 Revere Addition

Region 4 Lower Nooksack River Project

Revere Addition



Region 1 Proposed Project

Revere Addition

Acres: 94

Funding Request: Donation

Acquisition Type: Fee Simple



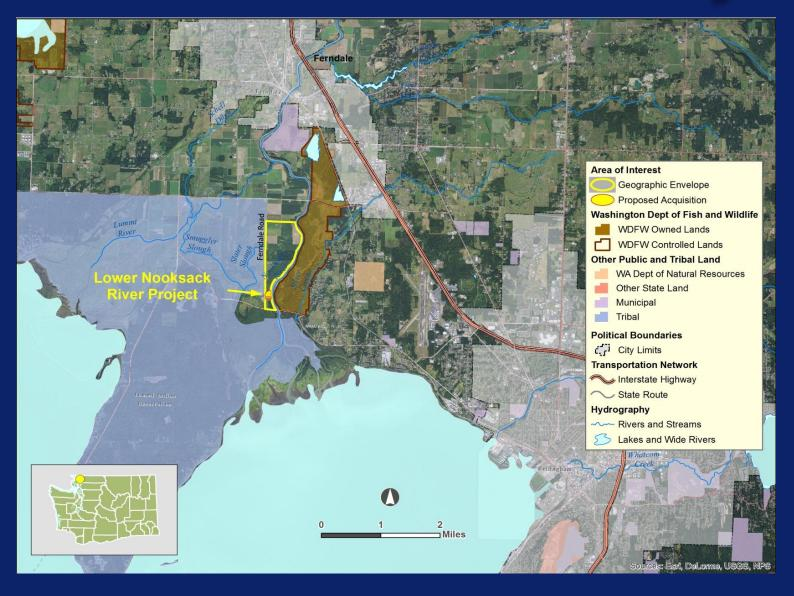
Region 1 Proposed Project

Revere Addition

- Located between Revere Wildlife Area and BLM lands
- 10 year commitment for habitat restoration
- Rainbow trout, sharp-tail grouse, upland birds
- Connectivity corridor for mule deer
- Palouse prairie grassland/shrub-steppe, channel scablands
- Hunting, wildlife viewing and hiking

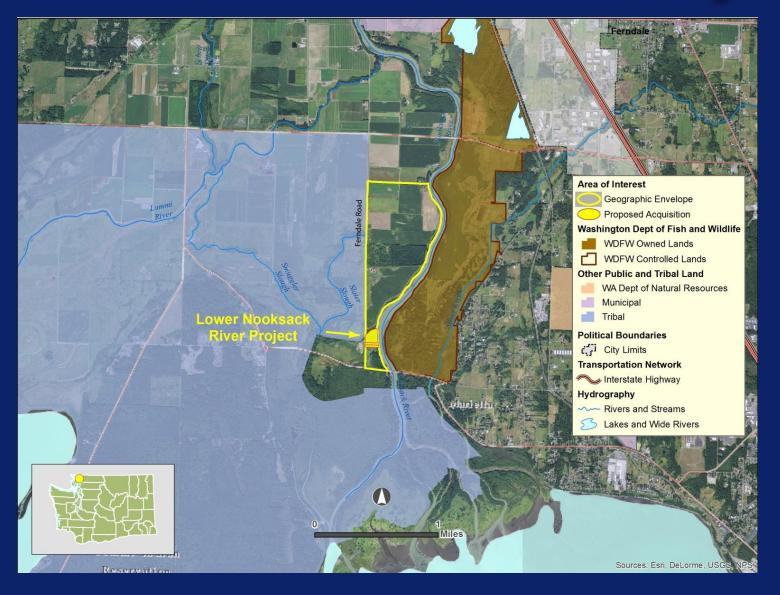
Local support: Pheasants Forever, Mule Deer Foundation, Inland Northwest Wildlife Council, Spokane Bird Dog Association

Lower Nooksack River Project



Information is subject to changes and amendments over time

Lower Nooksack River Project



Information is subject to changes and amendments over time.

Region 4 Proposed Project

Lower Nooksack River Project Acres: 10

Funding Source: Funded by USFWS Coastal Wetland Acquisition Type: Fee Simple



Region 4 Proposed Project

Lower Nooksack River Project

- Part of a 1,200 acre Lower Nooksack River
 Conservation and Restoration project
- Chinook, steelhead bull trout, waterfowl concentrations
- Wildlife viewing, hunting, fishing, hiking
- Multi-partner (Whatcom Co, Nooksack Salmon Enhancement Assoc., Lummi Tribe, Nooksack Tribe)

Lands 20/20 Public Comments

Public Comment Summary

Total comments received

Support

Opposed

nformation is subject to changes and amendments over time.

14

10

4

Public Comments

Support Letters

 Revere Addition supported by 5 individuals

- Lower Nooksack River Project supported by 1 individual
- Support for land acquisition in general -5 individuals

Next Steps

Respond to public comments as needed
 RCO Lands Forum - March 2015
 Finalize acquisitions
 Director approval