Game Reserves and Other Migratory Bird Hunting Regulations

Briefing and Public Hearing

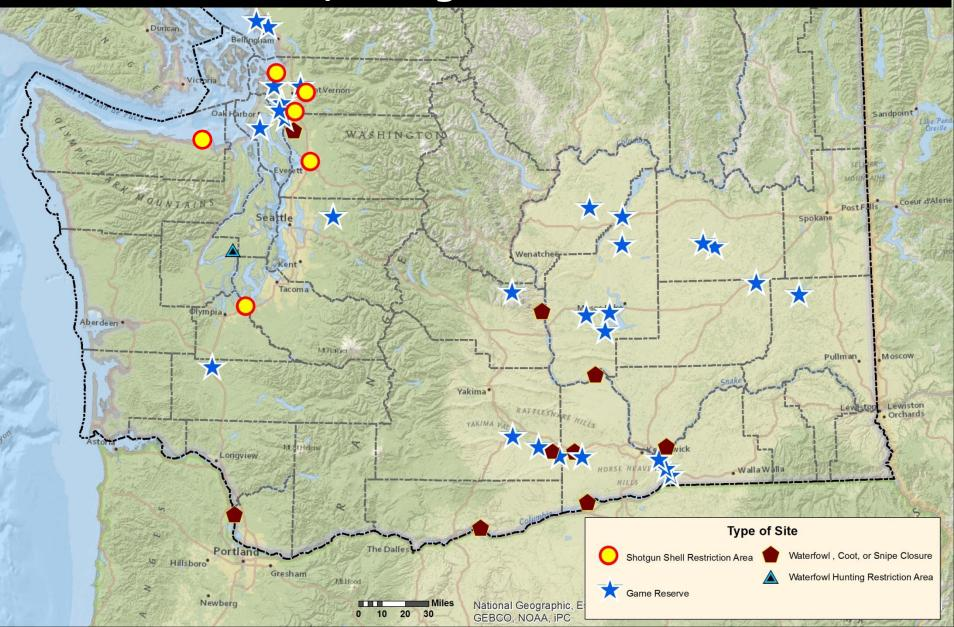


Don Kraege Waterfowl Section Manager Game Division, Wildlife Program

- 33 WACs in Chapter 232-16
 - Game Reserves
 - RCW 77.08.010 (31) "Game reserve" means a closed area where hunting for all wild animals and wild birds is prohibited.
 - Migratory Bird Hunting Closures
 - Hunting Restriction Areas
 - Shotgun Shell Restriction Areas

- Goals of reserves and closures
 - Reduce disturbance of wildlife in important habitat use areas
 - Manage wildlife distribution
 - Improve hunting success in surrounding areas
- Goals of hunting restriction areas and shotgun shell restriction areas
 - Improve quality of hunting experience
 - Improve hunting success

Game Reserves, Migratory Bird Closures, Hunting Restriction Areas, Shotgun Shell Restriction Areas



Rulemaking actions intended to:

- Update, clarify, and consolidate existing rules
- Remove reserves and closures no longer functioning for original purpose
- Improve recreational opportunities for migratory bird hunting
- Provide more clear information to the public regarding locations

Review process for Chapter 232-16

- Initial evaluation completed in 2011
- Mapping, boundary review initiated in 2013
- Public review in 2014-15 (>75% support)
- Commission action March / April 2015
- Distribute and post maps before 2015-16 seasons

28 WACs involved in current rule actions

- Repeals (3)
- Major changes (5)
- Minor changes (20)

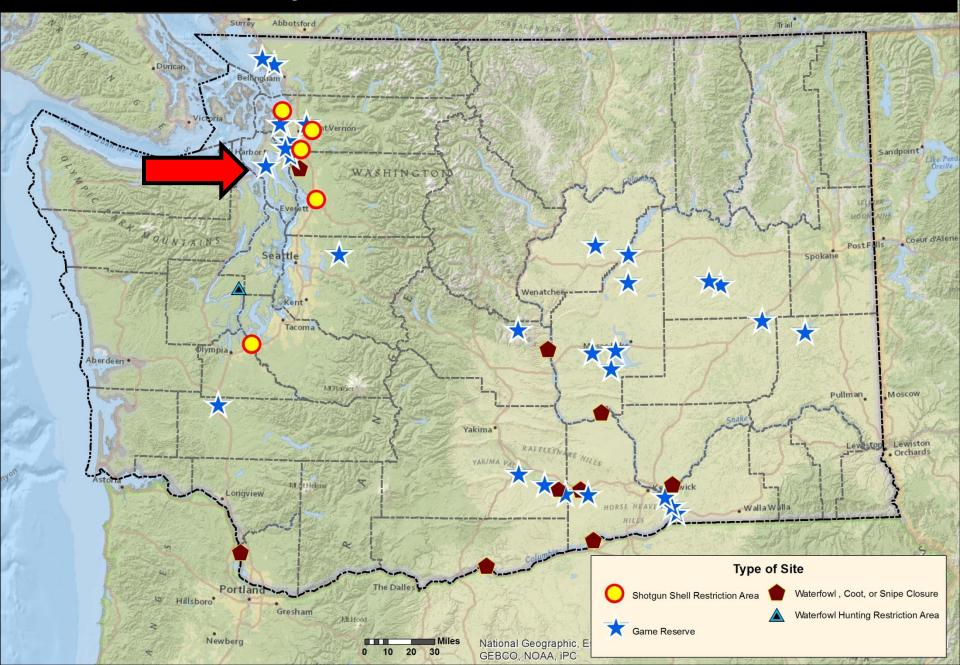




Repeals

- 232-16-480 Whidbey Island Game Farm Reserve
- 232-16-540 Yakima River Game Reserve
- 232-16-810 Port Susan Bay Canada goose closure

Whidbey Island Game Farm Reserve

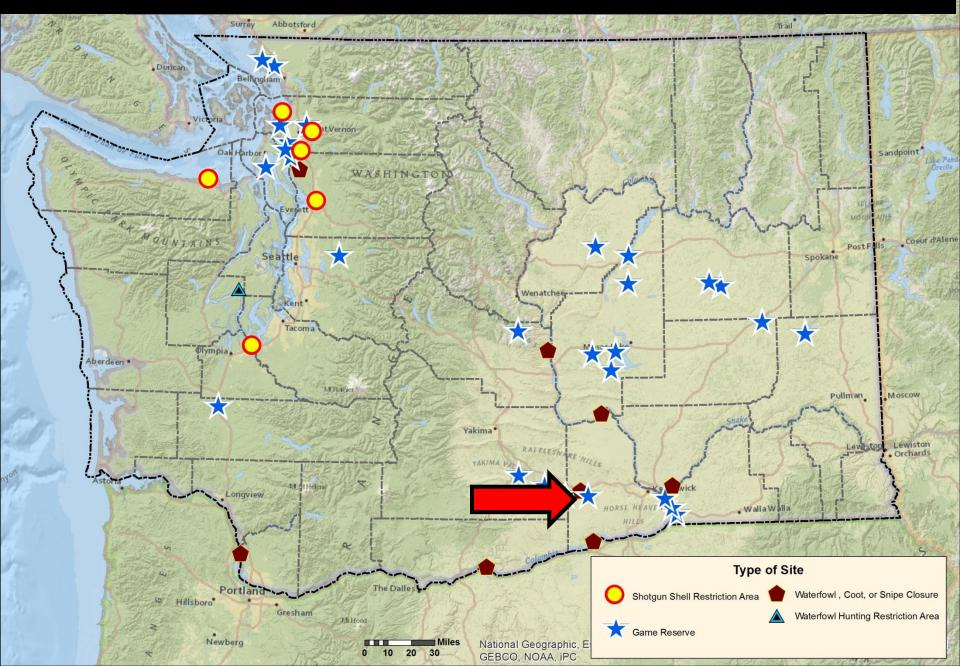




Repeals

- 232-16-480 Whidbey Island Game Farm Reserve
- 232-16-540 Yakima River Game Reserve
- 232-16-810 Port Susan Bay Canada goose closure

Yakima River Game Reserve

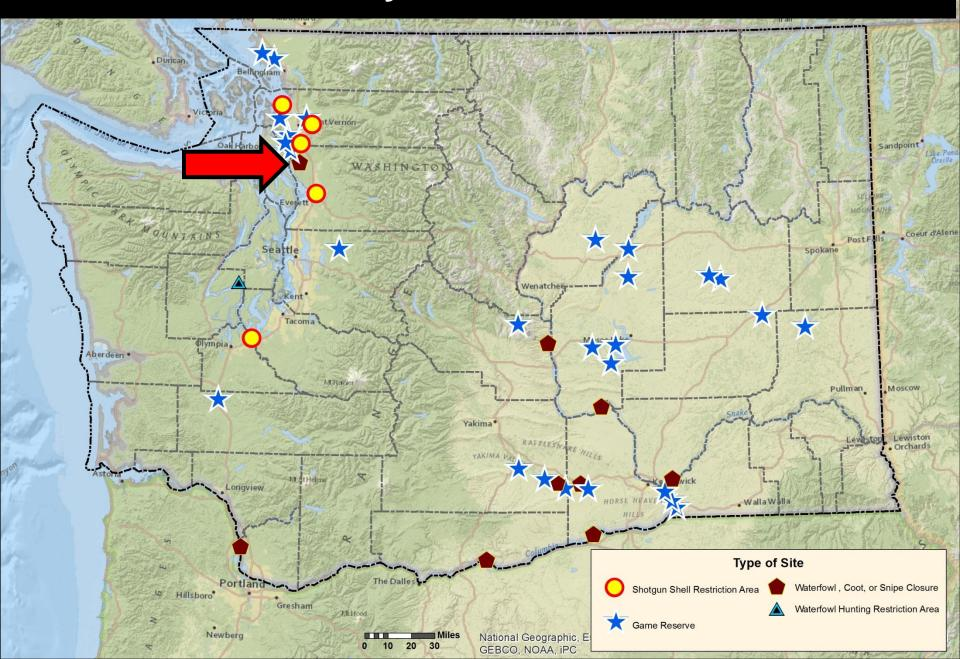


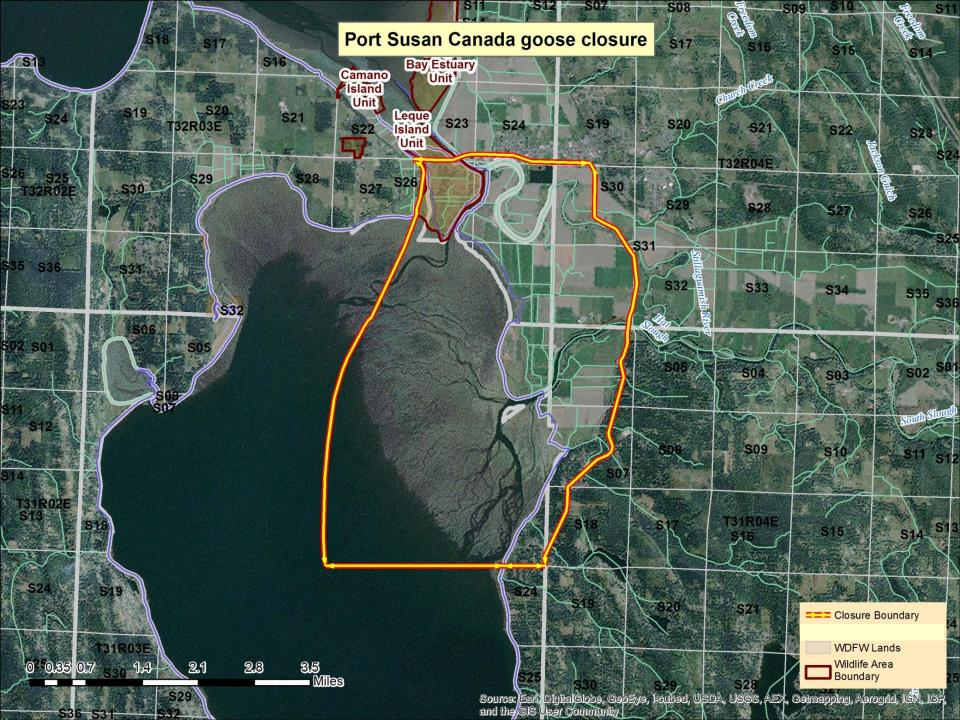




- 232-16-480 Whidbey Island Game Farm Reserve
- 232-16-540 Yakima River Game Reserve
- 232-16-810 Port Susan Bay Canada goose closure

Port Susan Bay Canada Goose Closure

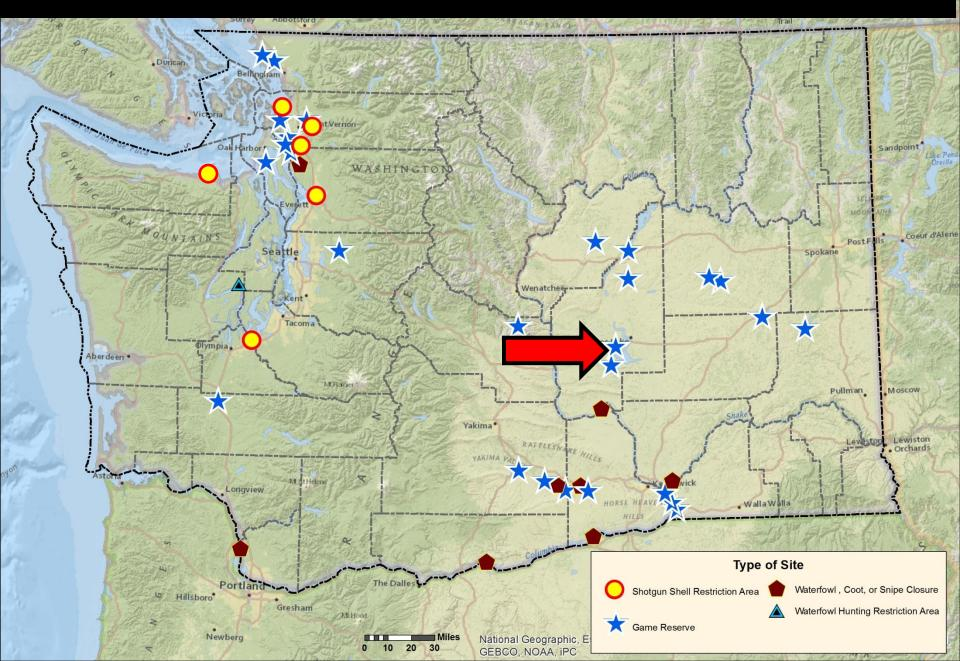


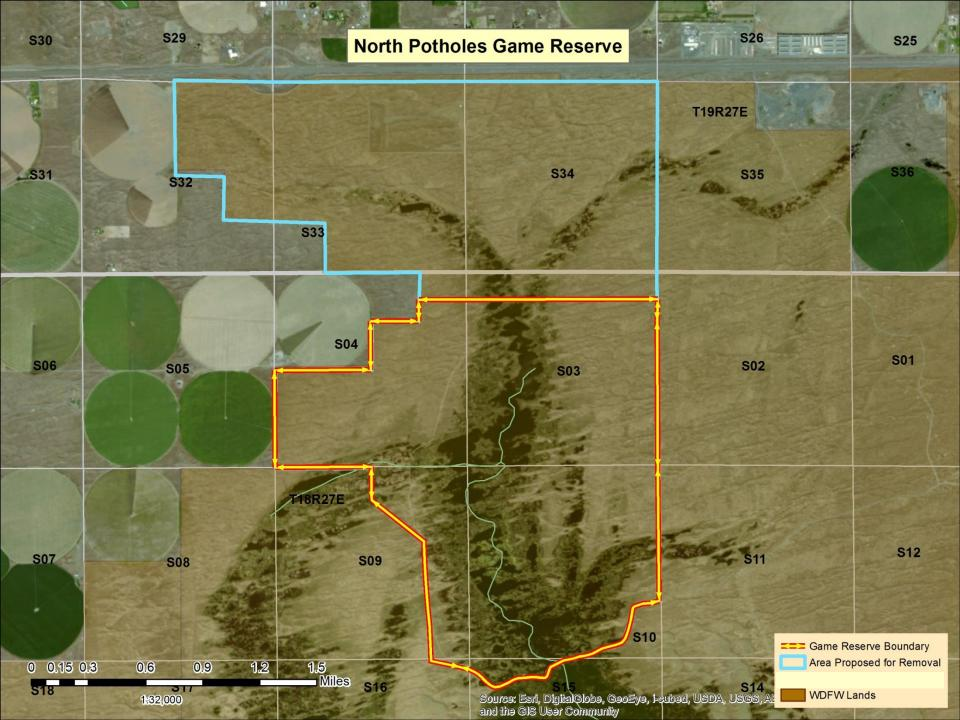


Major Changes

- 232-16-600 North Potholes Game Reserve
 - reduce size and create quality hunt area
- 232-16-640 Winchester Wasteway Game Reserve
 - reduce size and expand quality hunt area
- 232-16-740 Columbia, Snake, and Yakima River waterfowl, coot, and snipe closures
 - reduce size of Section 2 closure
 - eliminate Section 8
- 232-16-750 Belfair, Hood Canal hunting area restriction
 - expand and clarify quality hunt area
- 232-16-770 Shotgun shell restriction areas
 - add 3 quality hunt areas

North Potholes Game Reserve

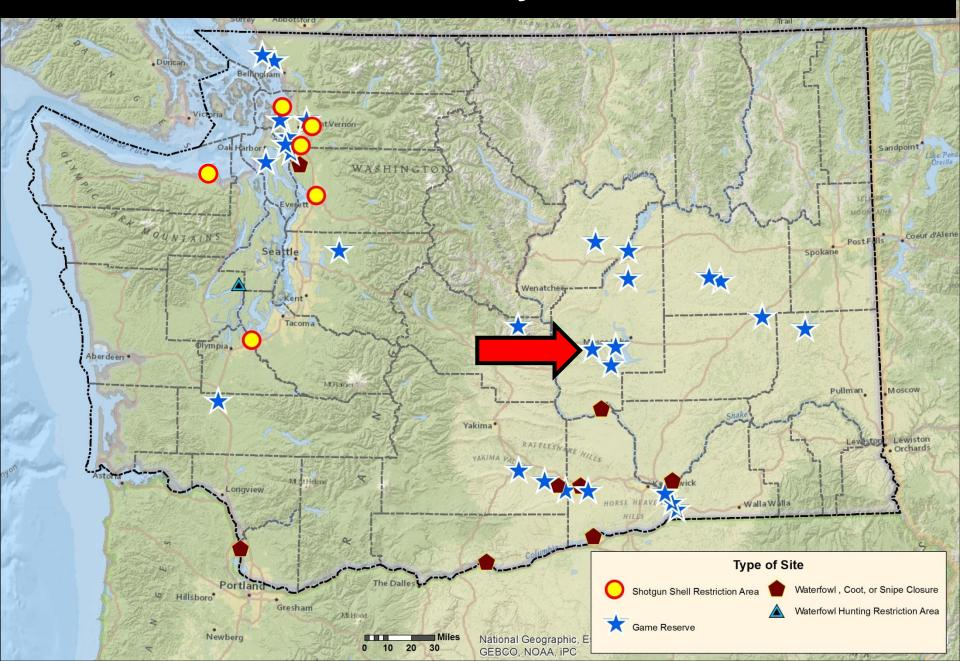


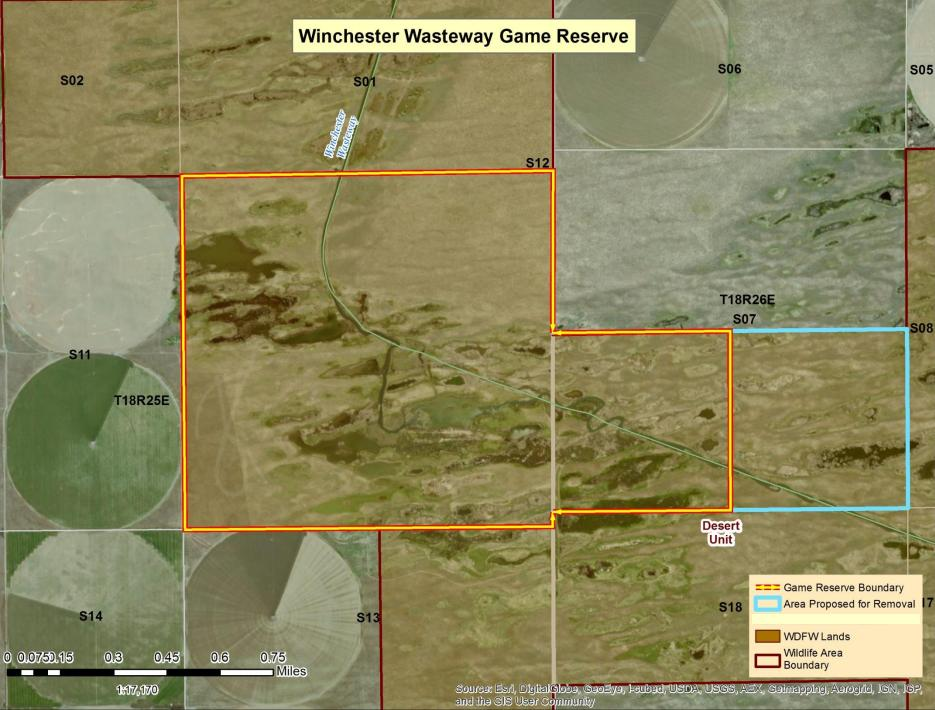


Major Changes

- 232-16-600 North Potholes Game Reserve
 reduce size and create quality hunt area
- 232-16-640 Winchester Wasteway Game Reserve
 - reduce size and expand quality hunt area
- 232-16-740 Columbia, Snake, and Yakima River waterfowl, coot, and snipe closures
 - reduce size of Section 2 closure
 - eliminate Section 8
- 232-16-750 Belfair, Hood Canal hunting area restriction
 - expand and clarify quality hunt area
- 232-16-770 Shotgun shell restriction areas
 - add 3 quality hunt areas

Winchester Wasteway Game Reserve

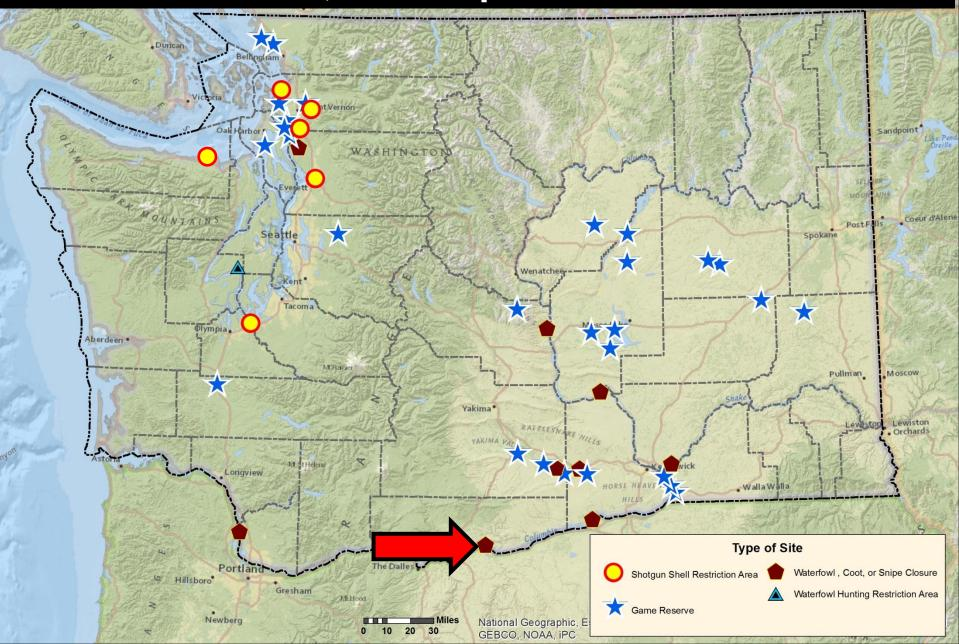


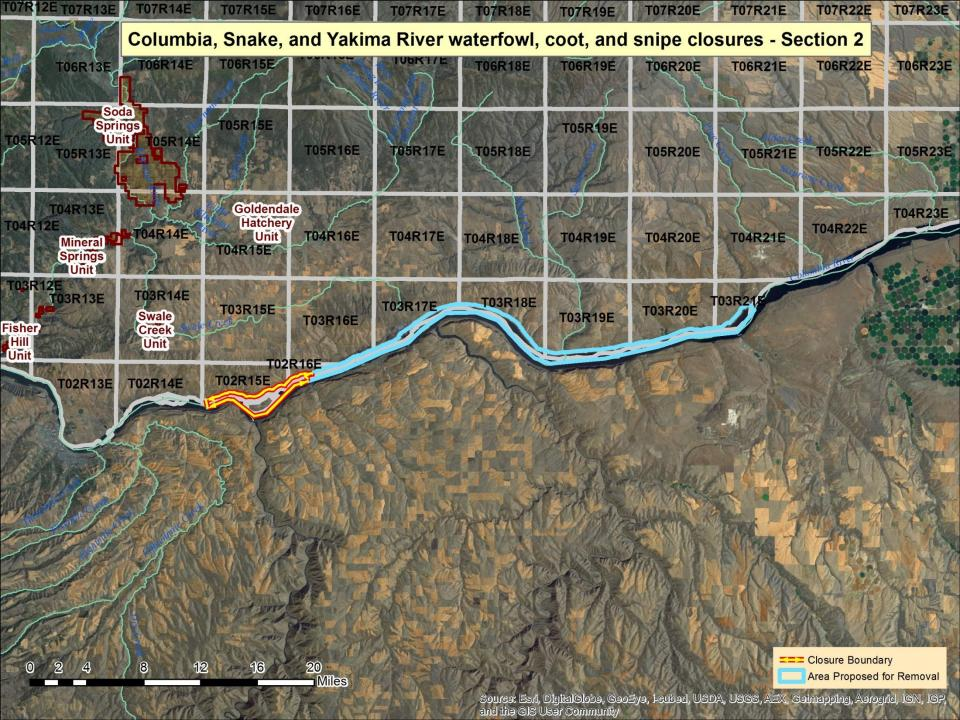


Major Changes

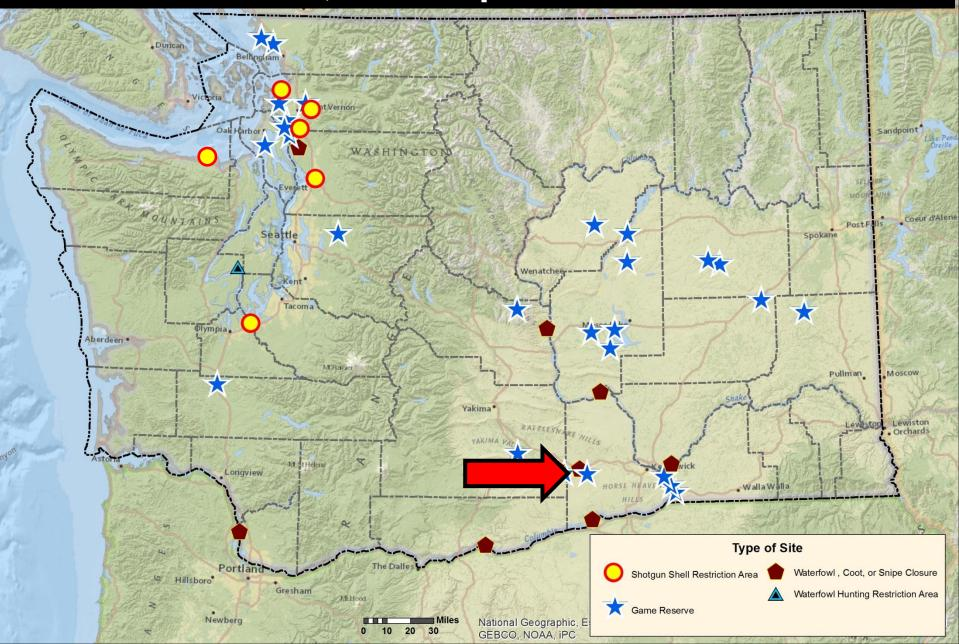
- 232-16-600 North Potholes Game Reserve
 reduce size and create quality hunt area
- 232-16-640 Winchester Wasteway Game Reserve
 reduce size and expand quality hunt area
- 232-16-740 Columbia, Snake, and Yakima River waterfowl, coot, and snipe closures
 - reduce size of Section 2 closure
 - eliminate Section 8 (Yakima River)
- 232-16-750 Belfair, Hood Canal hunting area restriction
 - expand and clarify quality hunt area
- 232-16-770 Shotgun shell restriction areas
 - add 3 quality hunt areas

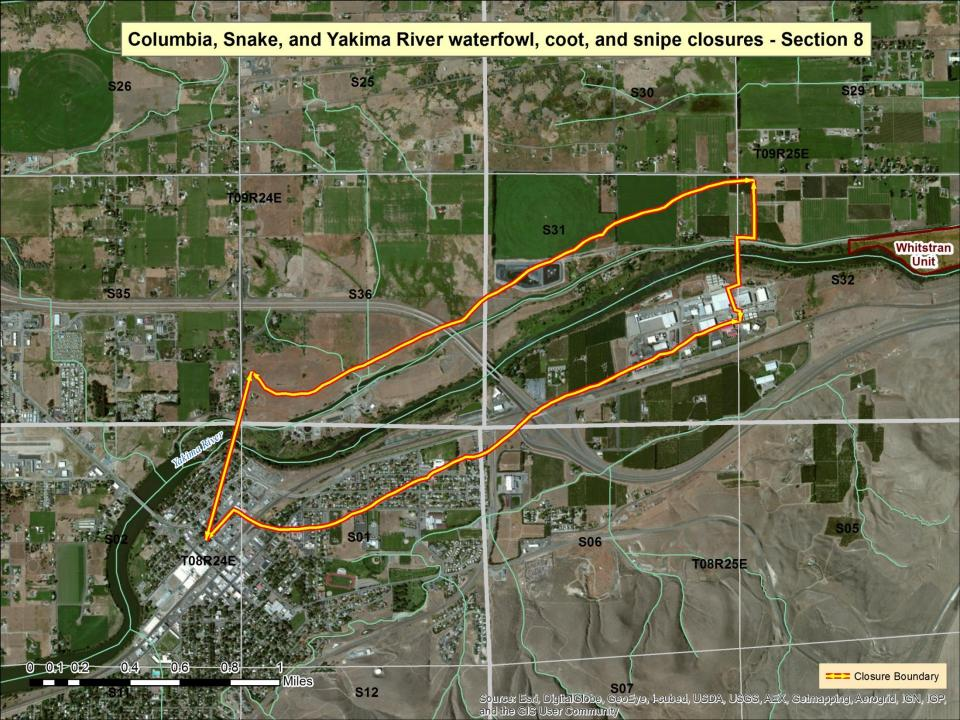
Columbia, Snake, and Yakima River Waterfowl Coot, and Snipe Closures – Section 2





Columbia, Snake, and Yakima River Waterfowl Coot, and Snipe Closures – Section 8

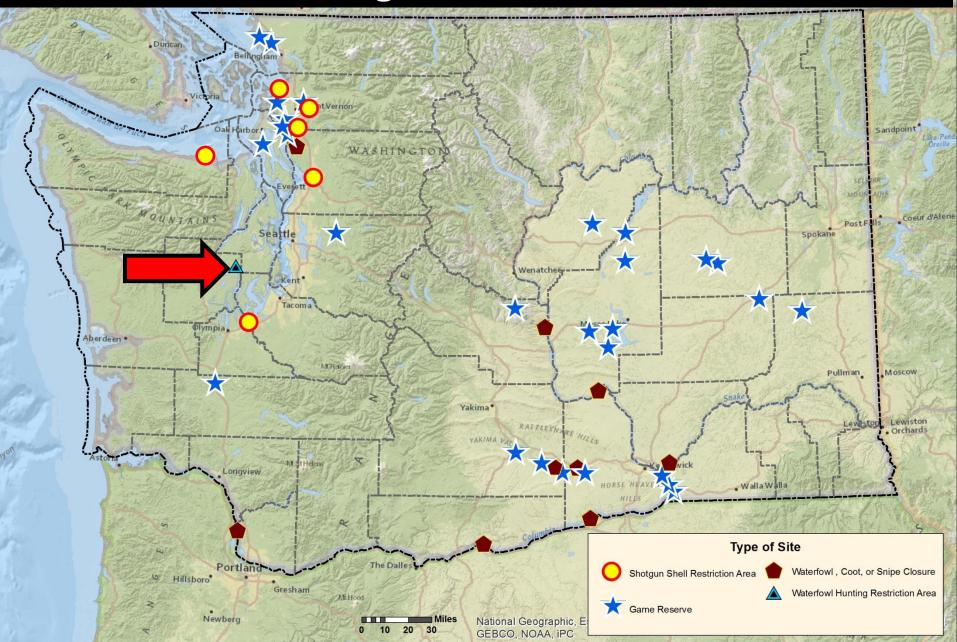




Major Changes

- 232-16-600 North Potholes Game Reserve
 - reduce size and create quality hunt area
- 232-16-640 Winchester Wasteway Game Reserve
 - reduce size and expand quality hunt area
- 232-16-740 Columbia, Snake, and Yakima River waterfowl, coot, and snipe closures
 - reduce size of Section 2 closure
 - eliminate Section 8
- 232-16-750 Belfair, Hood Canal hunting area restriction
 - expand and clarify quality hunt area
- 232-16-770 Shotgun shell restriction areas
 - add 3 quality hunt areas

Lynch Cove and Union River Hunting Restriction Area



Lynch Cove and Union River Hunting Restriction Area

CURRENT BOUNDARY

Hunting Area Restriction boundary

WDFW Lands

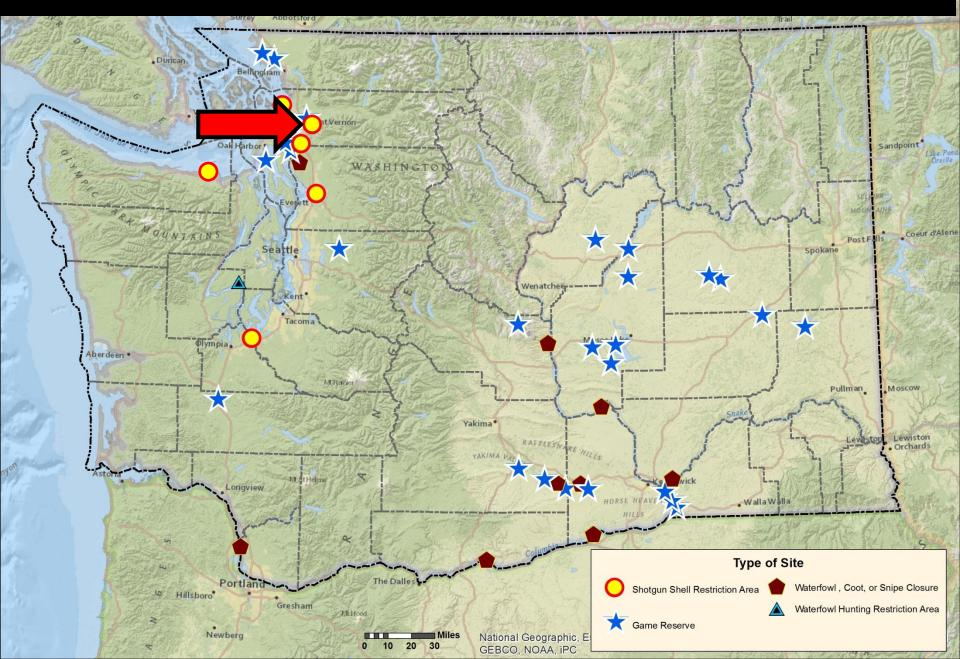
Source: Esri, DigitalGlobe, GeoEye, i-cubed, USDA, USGS, AEX, Getmapping, Aerogrid, IGN, IGP, and the GIS User Community

CREATER'S

Major Changes

- 232-16-600 North Potholes Game Reserve
 - reduce size and create quality hunt area
- 232-16-640 Winchester Wasteway Game Reserve
 - reduce size and expand quality hunt area
- 232-16-740 Columbia, Snake, and Yakima River waterfowl, coot, and snipe closures
 - reduce size of Section 2 closure
 - eliminate Section 8
- 232-16-750 Belfair, Hood Canal hunting area restriction
 - expand and clarify quality hunt area
- 232-16-770 Shotgun shell restriction areas
 - add 3 new quality hunt areas

Shotgun Shell Restriction Areas – Johnson / Debays



Johnson - Debays Slough Unit Shotgun Shell Restriction Area



0.21

0.28

0.35 Miles Shotgun Shell Restriction Area

WDFW Lands

Source: Esri, DigitalGlobe, GeoEye, i-cubed, USDA, USGS, AEX, Geimapping, Aerogrid, IGN, IGP, and the GIS User Community

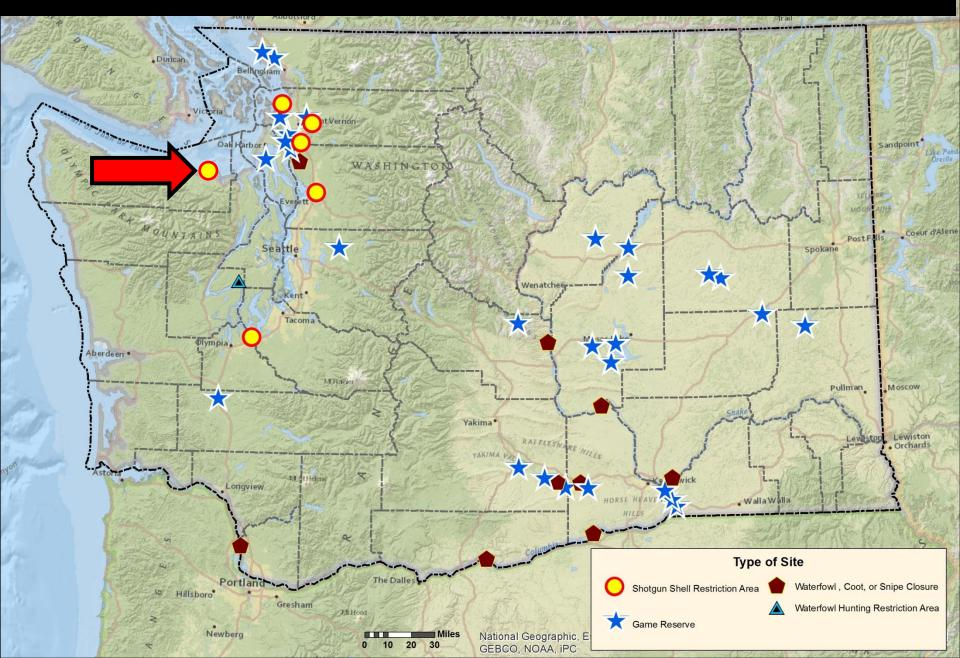
16.95

1:7,380

0.14

0 0.0350.07

Shotgun Shell Restriction Areas – Clallam County



Clallam County Shotgun Shell Restriction Area

Lower Dungeness Unit

NOTE: RECOMMENDED ADJUSTMENT

0 0.0425.085 0.17 0.255 0.34 0.425 Miles

1:9,250

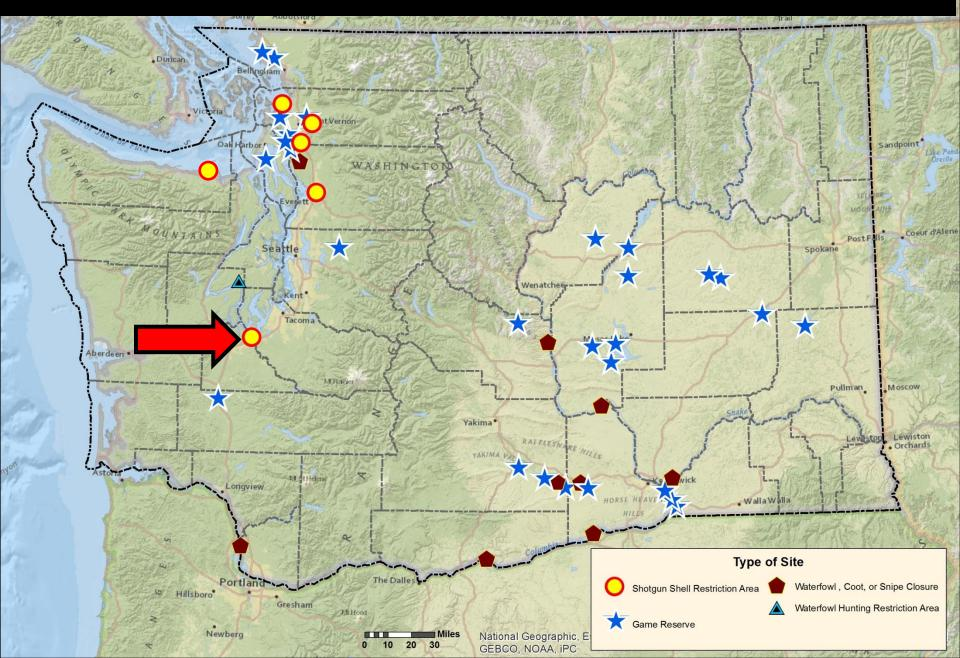
1

Shotgun Shell Restriction Area

WDFW Lands

Source: Esri, DigitalGlobe, GeoEye, i-cubed, USDA, USGS, AEX, Getmapping, Aerogrid, IGN, IGP, and the GIS User Community

Shotgun Shell Restriction Areas – Nisqually Unit



Nisqually Unit Shotgun Shell Restriction Area

Nisqually Unit

1.25 Miles

0 0.1250.25

0.5

1:26,240

0.75

1

-

111

Shotgun Shell Restriction Area

WDFW Lands

Source: Esri, DigitalClobe, GeoEye, I-cubed, USDA, USGS, AEX, Getmapping, Aerogrid, IGN, IGP, and the GIS User Community

Additional Rule Amendments WAC 232-12-068 Nontoxic Shot Requirements

- Goal: clarify and update current requirements
- 2009-11: phase-in of nontoxic shot requirements to all pheasant release sites (listed in WAC)
- 2012-14: new pheasant release sites added and others discontinued (WAC list not updated)
- Proposed amendments:
 - Remove list of 2019-11 release sites
 - Add new language referring to all WDFW designated pheasant release sites
 - Add new shot type (copper-clad iron) [adjustment]

Additional Rule Amendments WAC 232-28-299 Mandatory Report of Hunting Activity

- Goal: consolidate and clarify current rules
- Mandatory reporting for migratory birds initiated in 1990, non-reporting penalties added in 2013
- Proposed amendments:
 - No change to current big game, bear, and turkey reporting requirements (clarifications added)
 - Add current migratory bird reporting requirements
 - Retain maximum of one \$10 fee for all game species reporting violations during a license year
 - Allow removal of reporting language from WAC 232-28-436 and WAC 232-28-342

Questions?

