#### **Quilcene and Dabob Bay Flatfish Sport Rules**



Photo of Starry Flounder (Platichthys stellatus) by S. Axtell

#### Craig Burley, Fish Management Division Manager, Fish Program Dayv Lowry, Ph.D., Senior Research Scientist, Fish Program

WA Dept. of Fish and Wildlife, Information subject to changes and amendments over time

#### Presentation

- Background
- Process and schedule
- Sport rule proposal
- Analysis
- Public comment
- Options
- Commission Action

### Background

- Low dissolved oxygen conditions occur in Hood Canal
  - Configuration
  - Freshwater inflow and nutrients from upland sources
  - Poor mixing and highly stratified water column
- In 2004 the Department closed commercial and recreational fishing in Hood Canal due to low dissolved oxygen conditions
- Petition to allow bottomfish fishing in North Hood Canal region and Dabob Bay
- Commission directed staff to initiate rulemaking to consider allowing bottomfish fishing for selected species in waters shallower than 120 ft. in Quilcene Bay and Dabob Bay north of a true east line from Point Whitney to the Toandos Peninsula

#### **Process and Schedule**

- October 17, 2014: Commission direction to staff to initiate rulemaking
- October 22, 2014: Filed CR-101
- March 4, 2015: Filed CR-102
- March 6, April 1, 2015: Written Public comment accepted
- March 19, 2015: Public meeting in Pt. Townsend
- April 10, 2015: Commission briefing and public hearing
- June 12-13, 2015: Commission action

### **Quilcene and Dabob Bay**

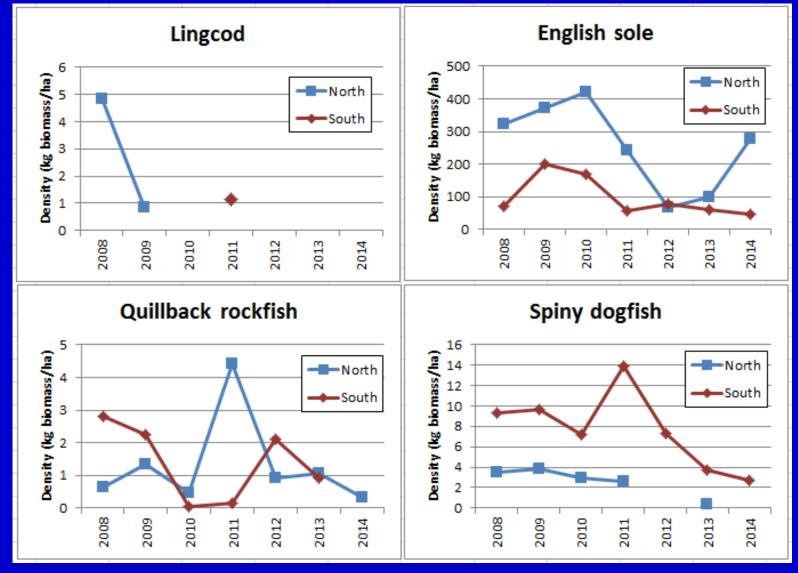
- North of true east line from Pt. Whitney to Toandos Peninsula
- Open in waters shallower than 120ft.



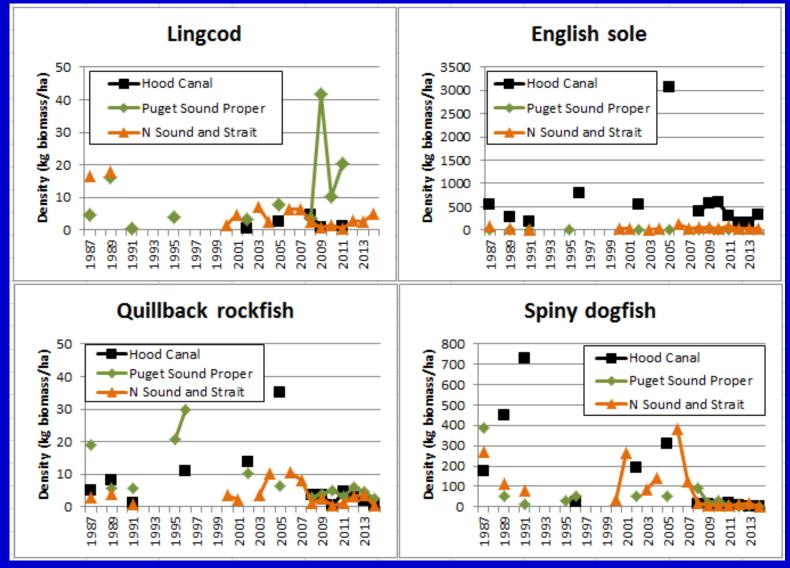
# **Sport Rule Proposal**

- Open year-round
- 15 fish daily limit
- Flatfish (except halibut)
  - Sole, flounder, and other flatfish species

- Fish, and habitat, occurrence data compiled from:
  - Bottom trawl surveys (1987-present)
  - Remotely operated vehicle (ROV) surveys (2004present)
  - Scuba-based surveys (1992-2011)
  - Drop-camera surveys (1994-2004)
- Limited data were available in the proposed fishing area
- Data from nearby locations/regions used to evaluate likelihood of fish/habitat occurrence



WA Dept. of Fish and Wildlife, Information subject to changes and amendments over time



WA Dept. of Fish and Wildlife, Information subject to changes and amendments over time

- ROV surveys inside Quilcene and Dabob Bays March 9-12, 2015 as part of larger rockfish-focused survey
- No rockfish, or high-relief habitats, were noted
- English sole, starry flounder, and other small flatfish were plentiful
- Flatfish were abundant both shallower and deeper than 120', suggesting deep waters will serve as a reserve

WA Dept. of Fish and Wildlife, Information subject to changes and amendments over time

#### **Comments Received**

37 comments received online via web or written7 people attended the public meeting1 person testified at the Commission public hearing

Percentage of comments:

Support/Support with Concerns -89%

Neutral – 4%

Oppose – 7%

WA Dept. of Fish and Wildlife, Information subject to changes and amendments over time

#### **Comments Support/Support with Concerns**

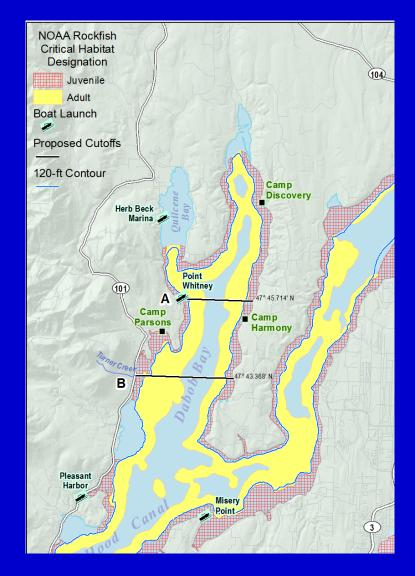
- Excited to see opportunity to fish for flatfish in this area
- Would like to see more area of Hood Canal open to fishing
- Would like to see other species of bottomfish and squid open
- Strongly in favor take a conservative approach
- Recommend opening entire Hood Canal for juveniles in summer
- Moving the line farther south to include more access sites to avoid long run times from popular marinas
- Reducing run times would increase safety

#### **Comments Oppose/Neutral**

- Concerns for illegal harvest of rockfish
- Hood canal not healthy enough for fisheries
- Oppose unless opened for all species

## **Quilcene and Dabob Bay**

- Options:
- Open in waters shallower than 120ft
- A: North of true east line from Pt. Whitney to Toandos Peninsula
- B: North of true east line from Turner Cr. To Toandos Peninsula



### **Preferred Option B**

- Additional area includes Camp Parsons and Camp Harmony
- Open area includes two boat ramps
- Reduces travel time from Pleasant Harbor
- Fishing area is north of observed listed rockfish species

#### Questions





WA Dept. of Fish and Wildlife, Information subject to changes and amendments over time



