Land Transactions January 13 & 14, 2017

milt Basin bto WDFW

Acquisition Steps



Lands 20/20 and Funding

Land Transaction

Integrating Ownership

Acquisition Steps

Scoping and Need

Lands 20/20 and Funding Land

Transaction

Integrating Ownership

Land Transaction Stages

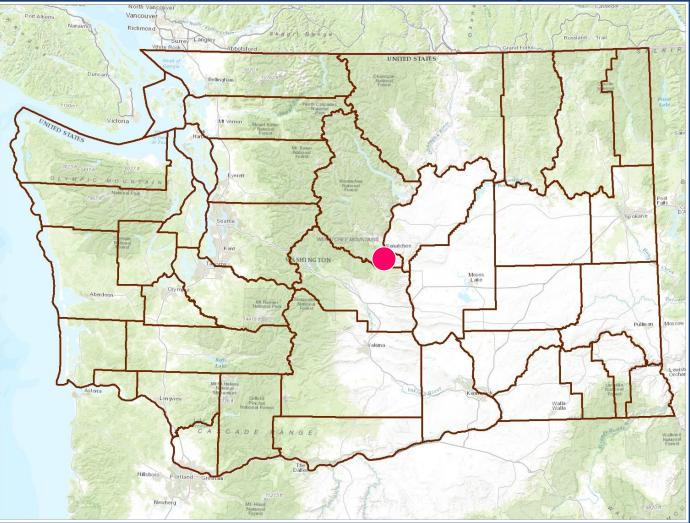
- Appraisal
- Appraisal Review
- Negotiations
- Purchase Option
- Fish and Wildlife Commission Approval
 Close


Land Transaction Appraisal

- Appraisal Required by RCW 8.26.180
- Appraisal Standards
- Independent Fee Appraisers
- Appraisal Review

Land Transaction

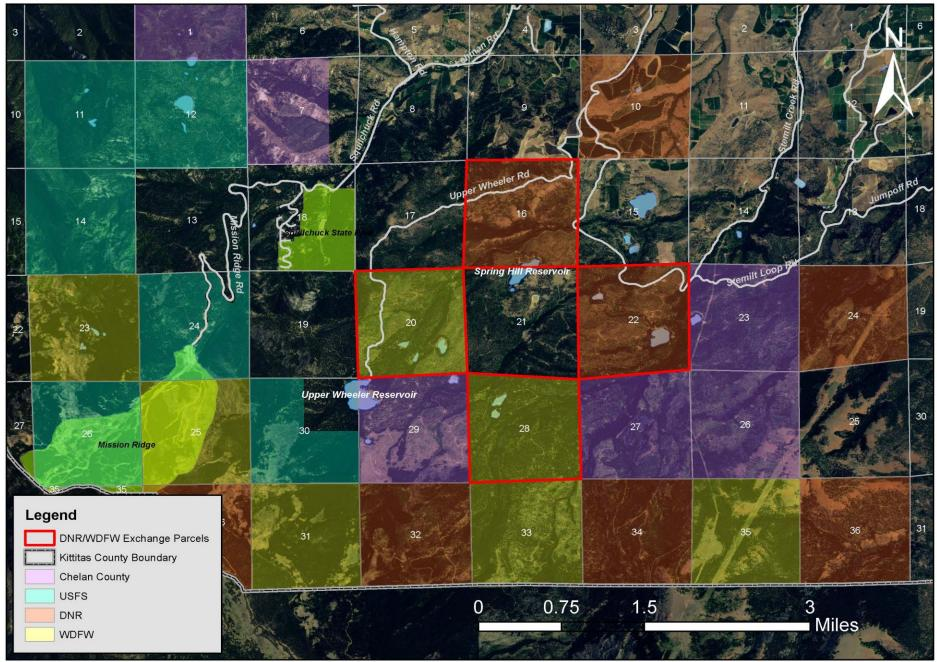
- Just Compensation Established
- Negotiations Begin
- Purchase or Option Signed
- Fish and Wildlife Commission Approval
- Close



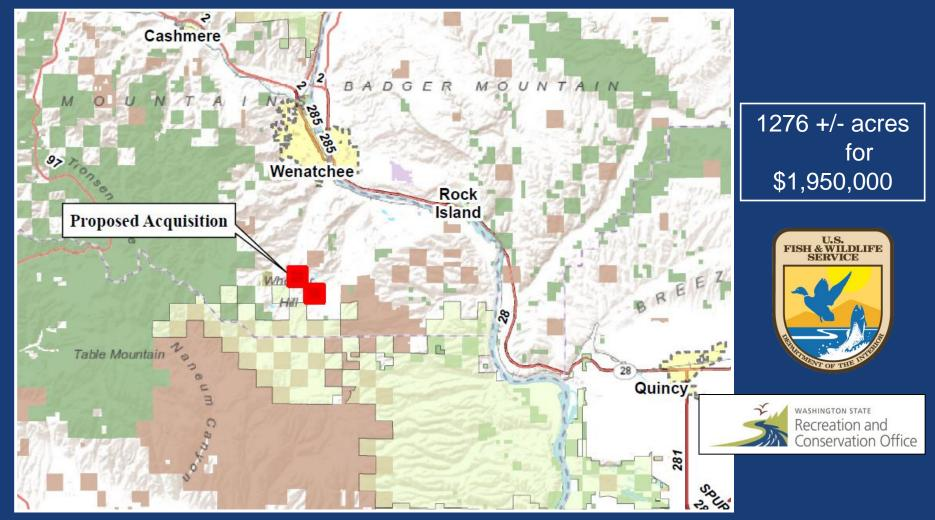




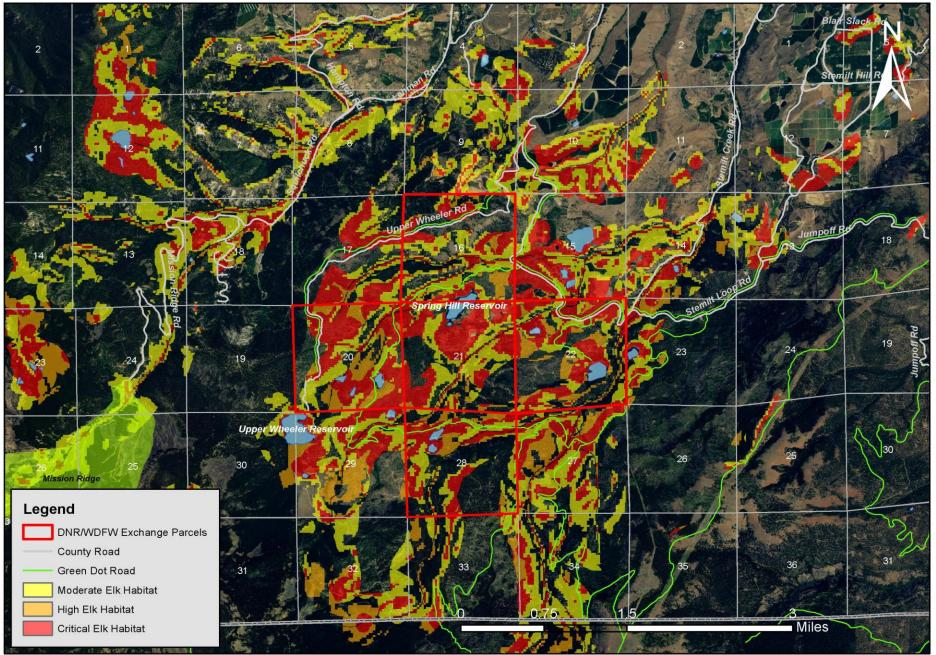
Stemilt Partnership Land Acquisition Initiative



Data credits: Chelan County GIS

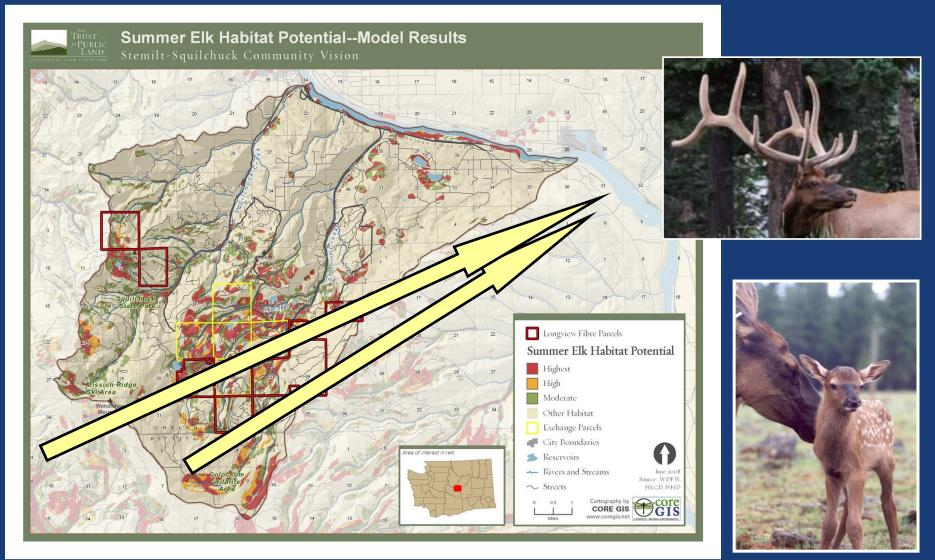


Colockum Elk Herd Summer Habitat as Assessed by WDFW

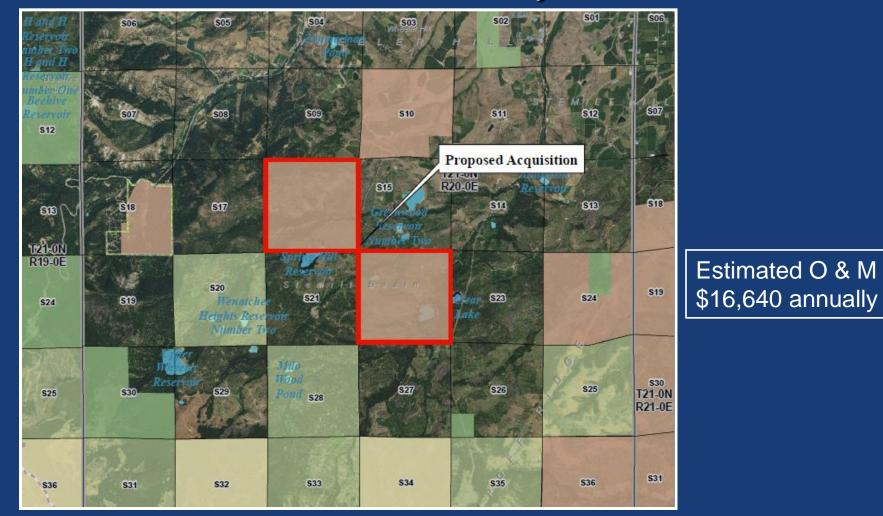


Data credits: Chelan County GIS, WDFW, Stemilt Vision Document

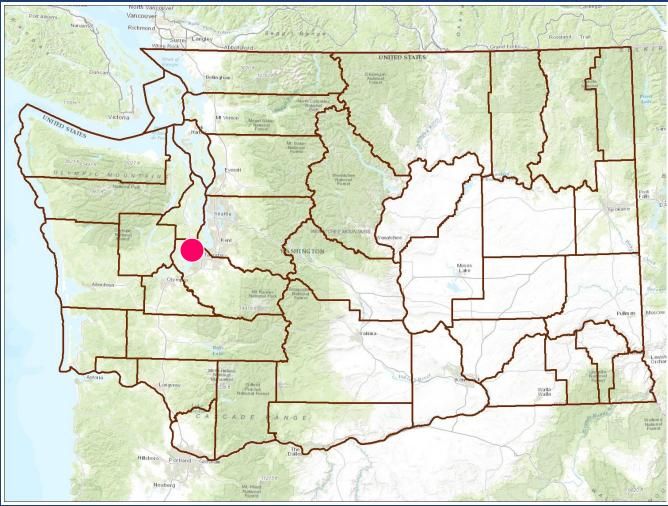
Stemilt Property







Anderson Island Transfer Pierce County



Conservation Easement Transfer

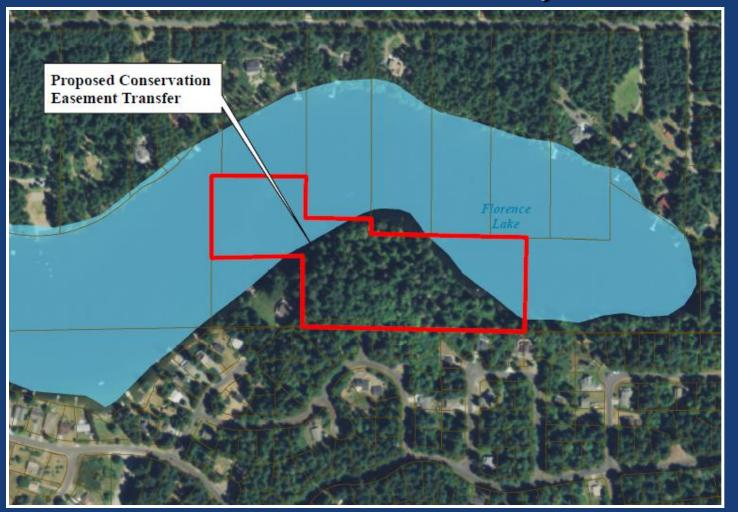
Anderson Island Park and Recreation District



Anderson Island Transfer Pierce County



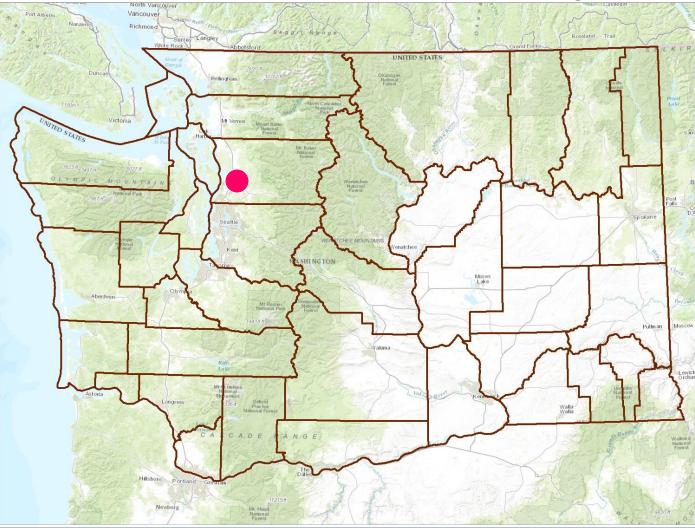
Anderson Island Transfer Pierce County



10 Acres

CE received in 1982

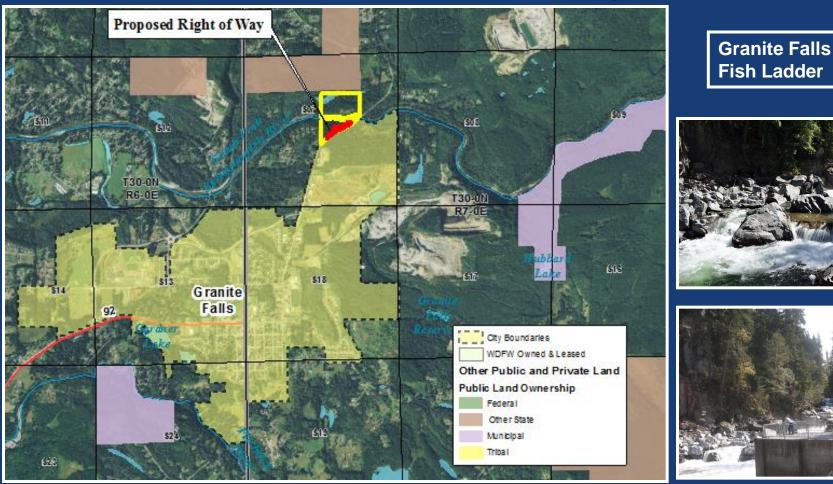
Granite Falls ROW Snohomish County



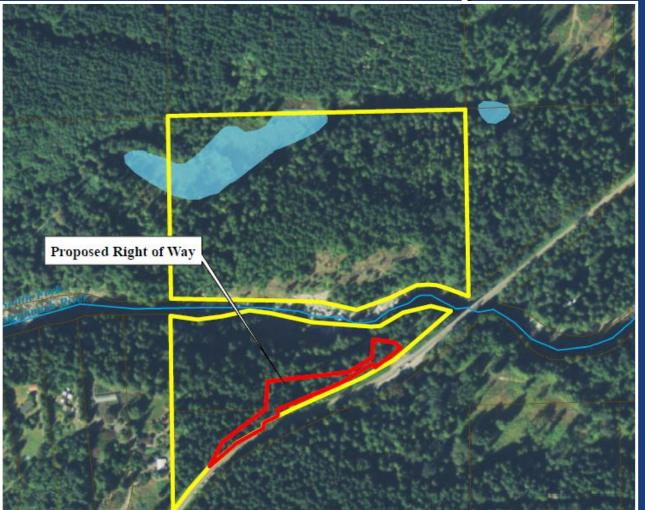




Granite Falls ROW Snohomish County



Granite Falls ROW Snohomish County



PUD paid \$2,400 for .37 Acres

PUBLIC COMMENT

Stemilt Basin Photo WDFW

Land Transactions January 13 & 14, 2017