# **Using Science to Improve Protection of Forage Fish**

TIM QUINN & PHILL DIONNE
HABITAT PROGRAM SCIENCE DIVISION

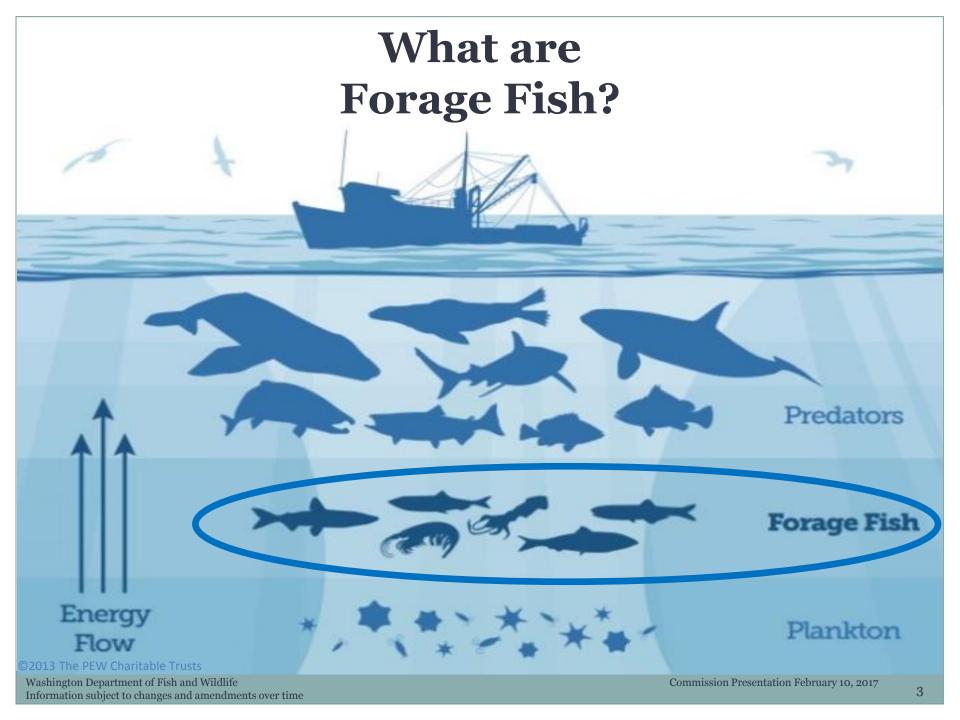


### **Overview**




- What are forage fish and why are they important
- How we document surf smelt habitat

 Recommended change to definition of occupied surf smelt spawning beach



## Surf Smelt are Forage Fish




# Surf Smelt spawn on the beach



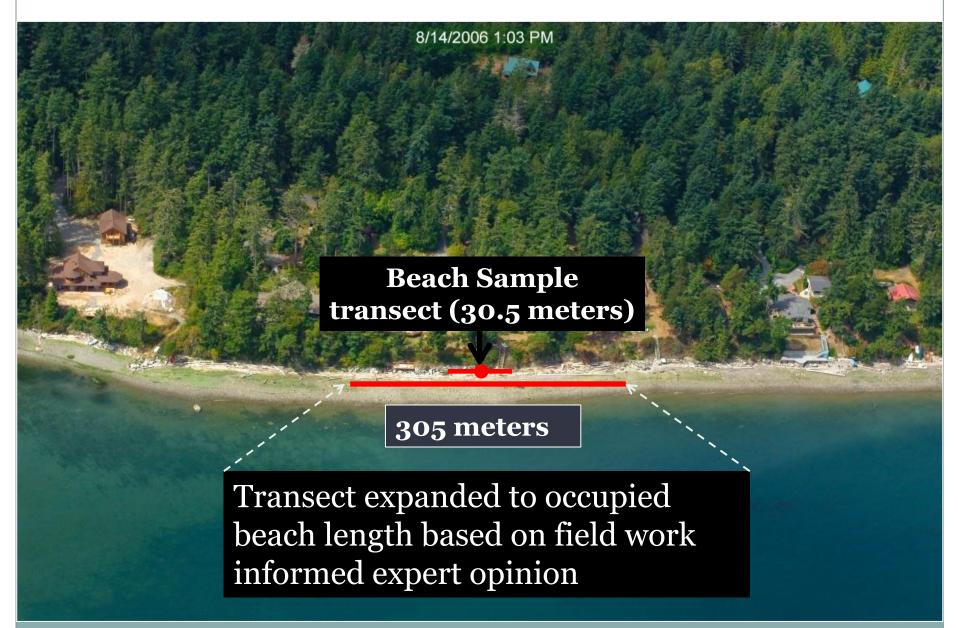


## **Sampling Methods**



# Habitat Program has mapped locations of forage fish spawning beaches for over 35 years

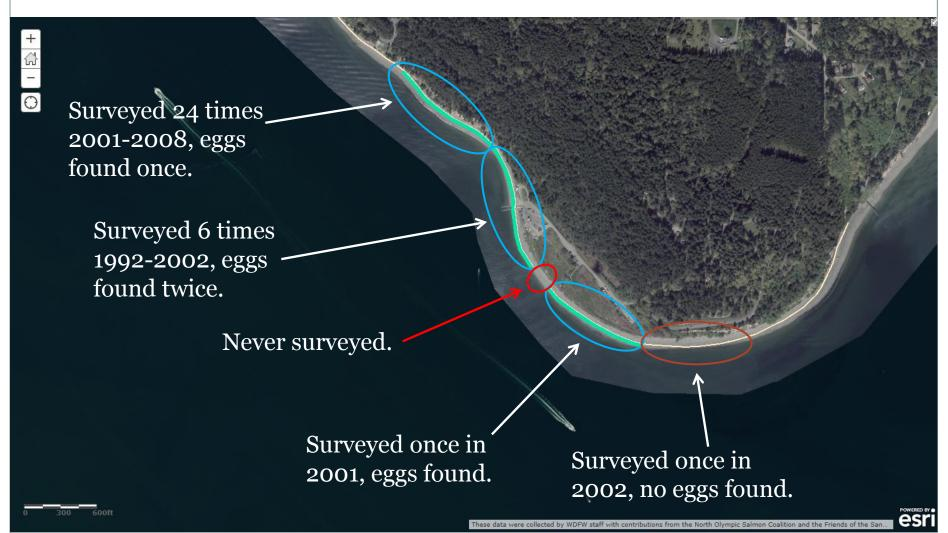




## Map of Documented Spawning Beaches



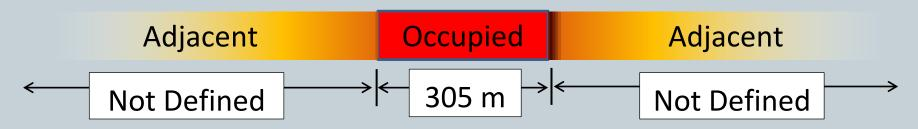
# **Challenge of Documenting Spawning Beaches**



## Occupancy Vs. Adjacency

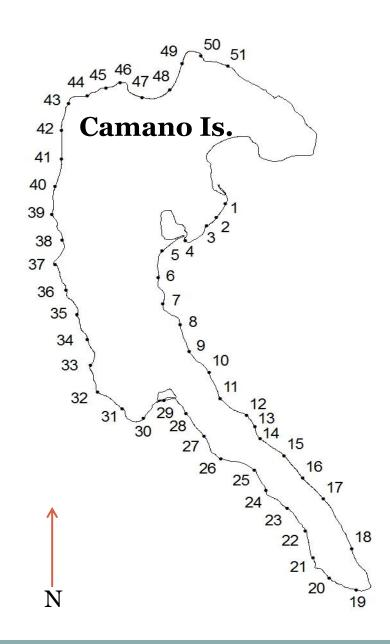
#### **Occupied Habitat**

- Occupied habitat requires work timing restrictions.
- Occupied habitat can require additional protection/mitigation requirements.
- In some cases landowners can work outside work windows if a survey fails to find eggs.



#### **Areas adjacent to occupied Habitat**

- WDFW can require surveys in areas adjacent to occupied habitat
- "Adjacency" not defined

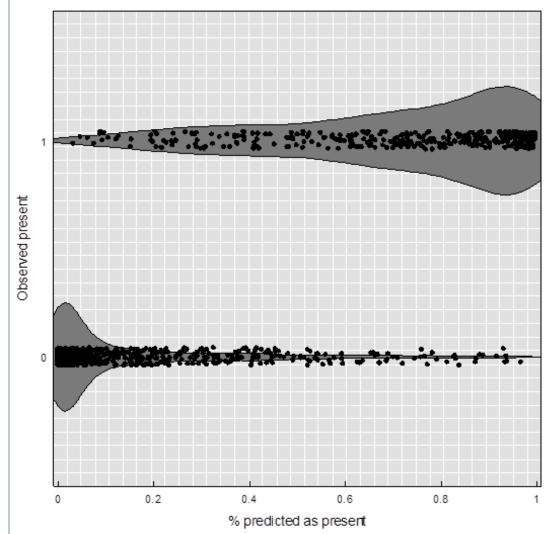


2012 Camano Is Study: sampled 52 sites every two weeks for over a year

Explored variables that explained presence/absence

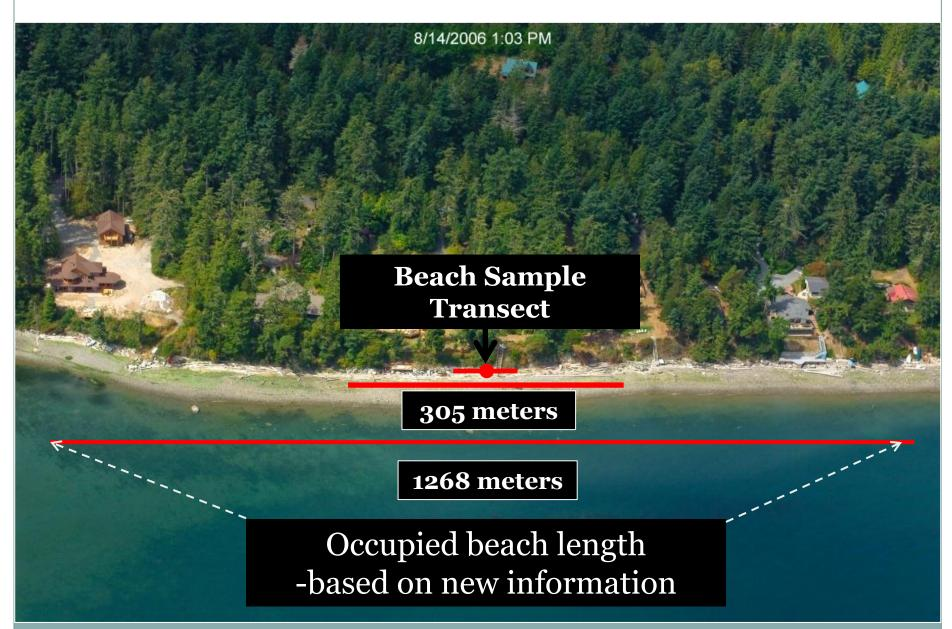
Determined that smelt presence/absence at one site significantly correlated with adjacent site 1.2 km apart

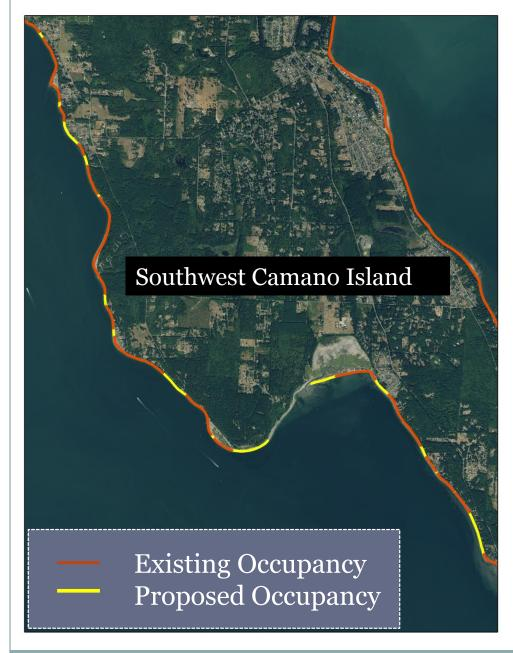
Quinn, T. Krueger, K. Pierce, K. Penttila, D. Perry, K. Hicks, T. and D. Lowry. 2012. Patterns of Surf Smelt, *Hypomesus pretiosus*, intertidal spawning habitat use in Puget Sound, Washington State. Estuaries and Coasts 35: 1214-1228.



The model is good, not perfect

Figure 2 Posterior predictive check. A vector of 1200 random draws was generated from the posterior  $[y^* \sim Ber(\hat{\theta} = \Pr(\theta | y)) \in \{0,1\}]$  for every point (site x time) in the data set and the proportion of successes (from 1200) plotted against the true value of  $Y_{it}$ .





Surf smelt spawning beaches currently mapped (in orange) and *proposed* (in yellow).



Surf smelt spawning beaches currently mapped (in orange) and *proposed* (in yellow).

Coast wide, the proposed expansion would roughly double the mapped length of spawning beaches.

## **Summary**

- Importance of the forage fish in the marine food web becoming better understood
- WDFW has updated the science on forage fish continuing this work as resources allow
- New data provides evidence for expanding occupied area for surf smelt based on egg presence

## Forage Fish Spawning Habitat Occupancy and Adjacency Standards

Alternatives Considered and Evaluated

# Randi Thurston HABITAT PROGRAM PROTECTION DIVISION

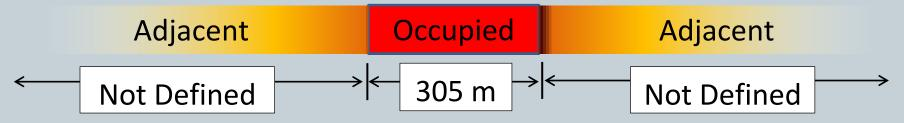


## **Advisory Group Membership**

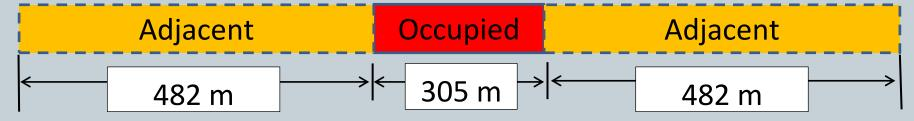
- Environmental Organizations (3)
- Regional Fish Enhancement Groups
- Forest Management (2)
- Commercial Fishers
- Ports
- Agriculture
- Prospectors
- Building Industry
- Consultant/Contractor

## 3 Alternatives

1. No occupancy change, adjacency case by case



2. No occupancy change, defined adjacency for Smelt



3. Increase occupancy for Smelt



## **Advisory Group Recommendation**

 Extend the proposed new beach occupancy standard for Surf Smelt

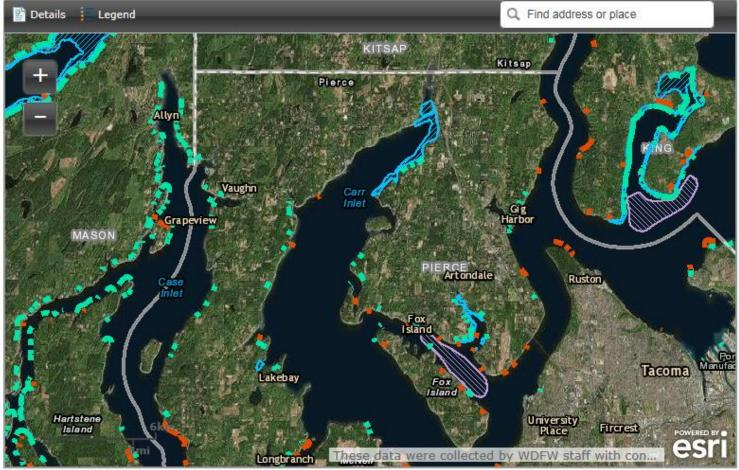
- Incorporate new occupancy standard into Agency GIS maps
  - WDFW Forage Fish Spawning Location Map
  - Priority Habitat and Species (PHS) on the Web

### WDFW Spawning Location Map/GIS Update

http://wdfw.wa.gov/conservation/research/projects/marine\_beach\_spawning/

#### Spawning Location Map NEW

The map below shows the documented spawning locations of Pacific Sand Lance, Surf Smelt, and Pacific Herring in Washington State. This map should not be considered all inclusive of spawning habitat because not all potential spawning habitat has been surveyed, and it is possible for surveys to fail to detect eggs even when eggs are present.



### **Potential Affects on Stakeholders**

### Saltwater Habitats of Special Concern

Expansion of documented surf smelt spawning areas

#### Authorized work times in saltwater areas

- Current work windows restrictions
  - No work in documented areas with surf smelt spawning seasons shorter than 6 months
  - Surveys required in areas where surf smelt spawning seasons are
     6 months or longer

## **Permittee/Contractor Comments**

- Contractors want to know if project is **in** or **out** of an "occupied" area for planning purposes
- Concerns about narrowing work windows (salmon, forage fish, etc)
- Want compensatory mitigation instead of closures or mitigation based on egg density
- Want more flexible mitigation options when impacts to forage fish habitat are unavoidable
- Want regulatory agencies to coordinate on mitigation requirements

## **Next Steps**

- State Environmental Policy Act process
  - Provide a forum for the public and other government agencies to comment on the proposal
  - Ensure environmental values are given appropriate consideration in decision making along with economic and technical considerations
  - Provides a response to all comments and explain measures WDFW will use to lessen concerns
- Change maps if all goes well