PROPOSED LAND TRANSACTION

TABLE OF CONTENTS

June 2 & 3, 2017

Decision Page		i
Proposed Acquisition	Alexander Property Snohomish County	1
		1a 1b
Proposed Acquisition	Mc Donald Property Yakima County	2
		2a 2b
Proposed Acquisition	Grow Property Yakima County	3
Highways Map Aerial Map		3a 3b
Proposed Acquisition	Kroll Property Yakima County	4
		4a 4b
Proposed Lease	Point Whitney Jefferson County	5

Summary Sheet

Meeting dates: JUNE 2 & 3, 2017 COMMISSION MEETING

Agenda item: PROPOSED LAND TRANSACTIONS

Presenter(s): Julie Sandberg, Real Estate Services Section Manager

Background summary:

ITEM 1: Alexander Property – This acquisition will secure 18 (+/-) acres of property adjacent to WDFW's Ebey Island Unit in Snohomish County. The property will help create public access to the middle portion of Ebey Island. These parcels have been leased yearly from the landowner to provide access to agricultural lessees that grow crops on the Wildlife Area and public access to hunters.

ITEMS 2, 3 & 4: The McDonald Property, the Grow Property and the Kroll properties are edge holdings to the Sunnyside/Snake River Wildlife Area.

The McDonald Property consists of 28 +/- acres in a location separating the wildlife area from a WDFW water access site and is immediately adjacent to a WDFW fish screen.

The Grow Property consists of 41+/- acres, is located between the Sunnyside Headquarters Unit and the Snipes Game Reserve.

The Kroll Property consists of 9 +/- acres surrounded by WDFW wildlife area and the Yakima River.

The 3 parcels will contribute to habitat protection, floodplain restoration, reduction of private property flooding, and enhance public recreation in the Wapato Reach of the Yakima River. In cooperation with the Yakima Basin Integrated Plan, WDFW is working with several partners to restore habitat for fish and wildlife in this important area of the Yakima River. Securing these properties in public ownership also prevents development of the properties into private hunt clubs within the wildlife area.

ITEM 5: The U.S. Navy is requesting a ten-year lease renewal for a shed with a rooftop warning light located at WDFW's Point Whitney property on Dabob Bay, Hood Canal. Because this is a renewal of a long-standing lease (exceeding 20 years total), it requires Commission approval. Fifty years ago, the lease was initiated by the Department of Fisheries for the Navy to construct a shed with a rooftop warning light. The shed houses communications equipment for Navy navigational purposes and the light warns boaters when Navy operations are in the vicinity.

Policy issue(s) you are bringing to the Commission for consideration:

Protecting critical fish and wildlife habitat and providing public recreational opportunities.

Public involvement process used and what you learned:

Items 1-5 were evaluated and approved through the Lands 20/20 process.

Item 1 is funded through Migratory Waterfowl (Duck Stamp) funding.

Item 2 is being funded by grants from RCO through the Washington Wildlife and Recreation Program (WWRP).

Items 3, 4 and 5 are funding by either PR or Migratory Waterfowl.

Action requested:

Approval of the proposed land transactions as presented.

Draft motion language:

Move to approve the acceptance of these items.

Justification for Commission action:

These actions will provide protection for critical fish and wildlife habitat and enhance public recreation.

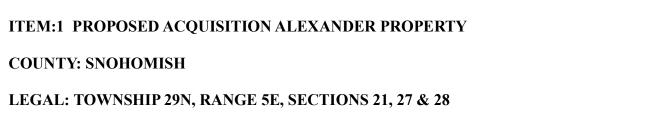
Communications Plan:

WDFW will distribute a press release informing the public of these actions and proceed to closing.

Budget Detail , June 2nd and 3rd, 2017 Fish and Wildlife Commission Land Transaction Agenda Item

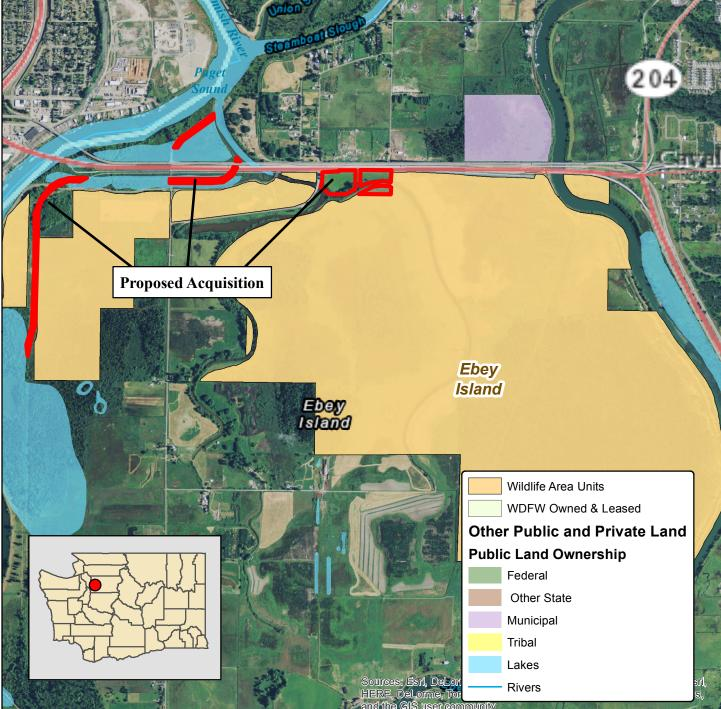
Item 1	Acres	Purc	hase Price	Project or Grant Name	Fund Source	Origin	al Grant Amount	Pre A	Action Balance	Post A	ction Balance
					Migratory						
Alexander	18+/-	\$	61,900.00	Ebey Island Access	Waterfowl	\$	78,000.00	\$	66,045.77	\$	4,145.77
	•	,									
Item 2	Acres	Purc	hase Price	Project or Grant Name	Fund Source	Origin	al Grant Amount	Pre A	Action Balance	Post A	ction Balance
				Seed Stock - Nesting							
McDonald	27+/-	\$	36,400.00	Habitat	USFWS PR	\$	606,619.42	\$	135,304.70	\$	98,904.70
Item 3	Acres	Purc	hase Price	Project or Grant Name	Fund Source	Origin	al Grant Amount	Pre A	Action Balance	Post A	ction Balance
				Seed Stock - Nesting							
Grow	41+/-	\$	65,000.00	Habitat	USFWS PR	\$	606,619.42	\$	135,304.70	\$	70,304.70
Item 4	Acres	Purc	hase Price	Project or Grant Name	Fund Source	Origin	al Grant Amount	Pre A	Action Balance	Post A	ction Balance
				Kroll Property	Migratory						
Kroll	9+/-	Ι φ	16,000.00	Acquisition	Waterfowl	\$	29,700.00	\$	22,186.78	\$	6,186.78

ITEM:1 PROPOSED ACQUISITION ALEXANDER PROPERTY **COUNTY: SNOHOMISH** LEGAL: TOWNSHIP 29N, RANGE 5E, SECTIONS 21, 27 & 28 **ACRES: 18 (+\-)** 10 20 Miles Hamilton Sedro-Woolley Burlington **Anacortes** WB WERROOT Mount La Conner Vernon North Mounta Oak Harbor Darrington Stanwood Ebey Hill Wheeler Coupeville Jumbo Mountain Marysville Arlington Port Green Mountain Townsend **Granite** Falls anysville Langley Lake Lake Snohomish Stevens **Proposed Acquisition** Everett MUMBER Mukilteo Monroe Mill Sultan Lynnwood Creek City Boundaries lex WDFW Owned & Leased Edmonds Mountlake Terrace Mour Bothell Other Public and Private Land Lake Boy Woodinville **Public Land Ownership** Federal **Park** Kirkland Other State Redmon Municipal Seattle Clyde Tribal Salle Hill Bellevue Lakes Seattle Sources: Esta Della Rivers Mercer HERE, DeLorme, Ton emerton Bremerton 1



ACRES: 18 (+/-)



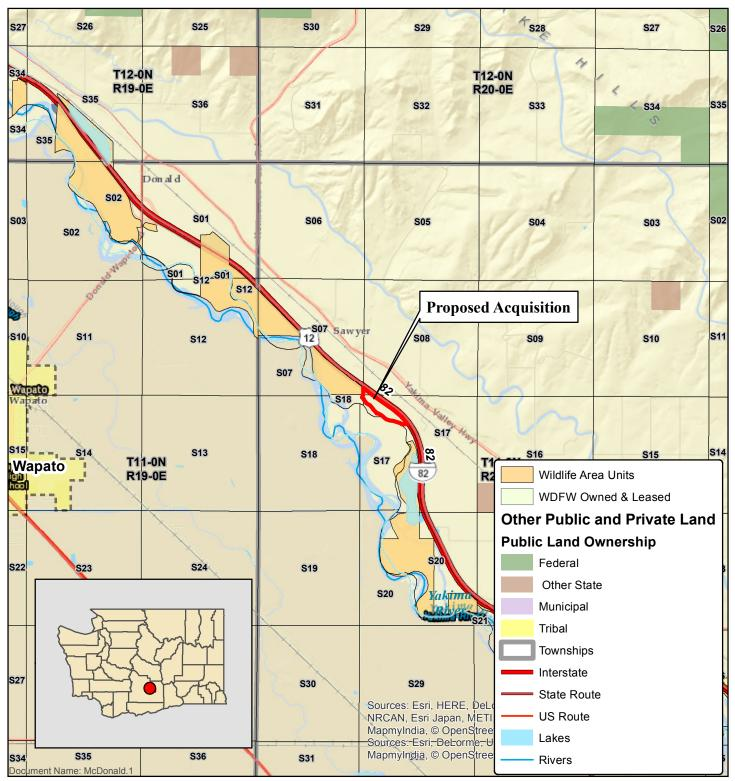


ITEM 2: PROPOSED ACQUISITION McDONALD PROPERTY

COUNTY: YAKIMA

LEGAL: TOWNSHIP 11N, RANGE 20E, SECTION 17






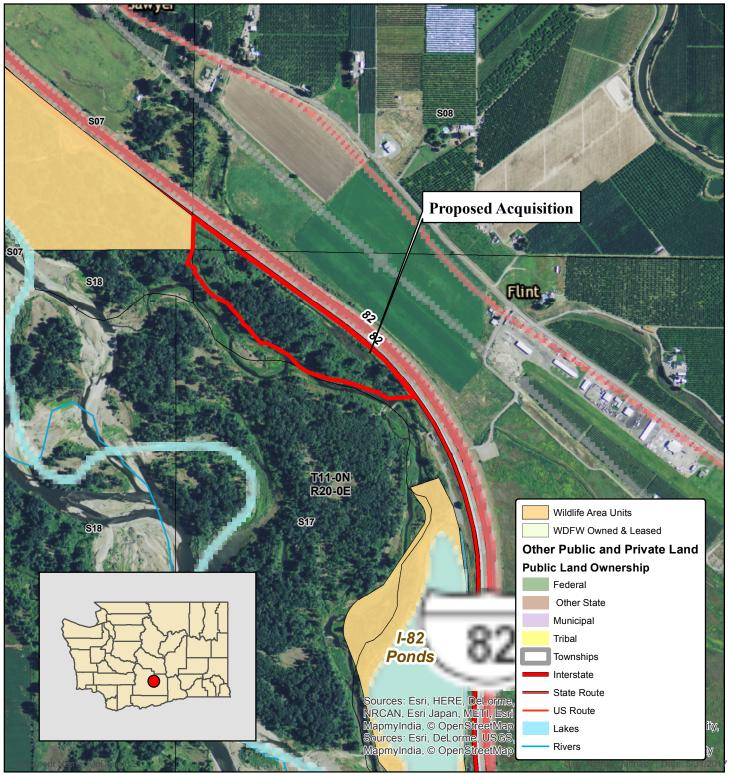
ITEM 2: PROPOSED ACQUISITION McDONALD PROPERTY

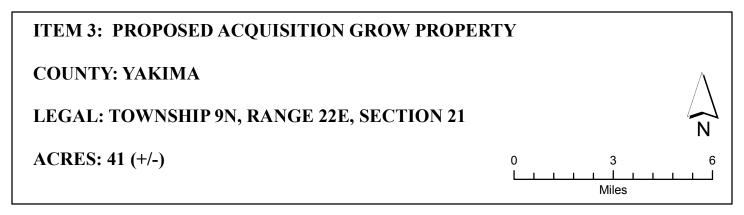
LEGAL: TOWNSHIP 11N, RANGE 20E, SECTION 17

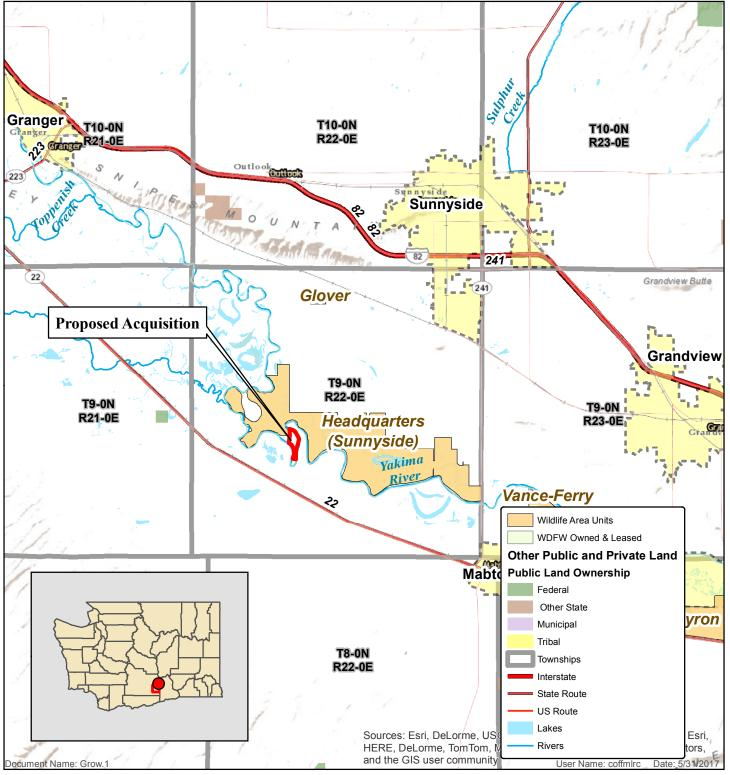
ACRES: 27 (+/-)

COUNTY: YAKIMA










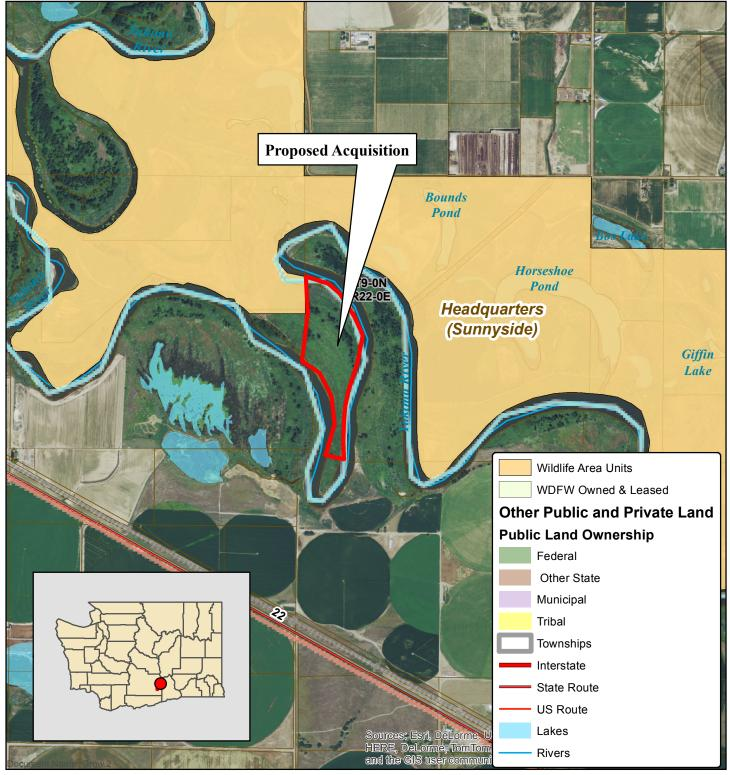
ITEM 3: PROPOSED ACQUISITION GROW PROPERTY

COUNTY: Yakima

LEGAL: Township 9N, Range 22E, Section 21

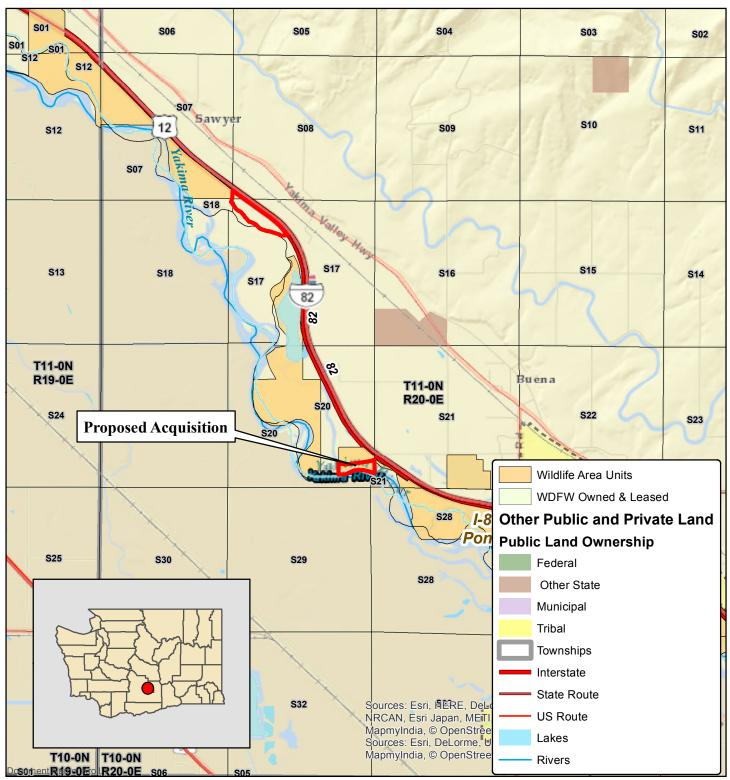
ACRES: 41 (+/-)





ITEM 4: PROPOSED ACQUISITION KROLL PROPERTY COUNTY: YAKIMA LEGAL: TOWNSHIP 11N, RANGE 20E, SECTION 20 ACRES: 9 (+/-) 0 1 2

Miles

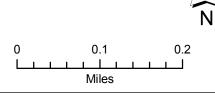


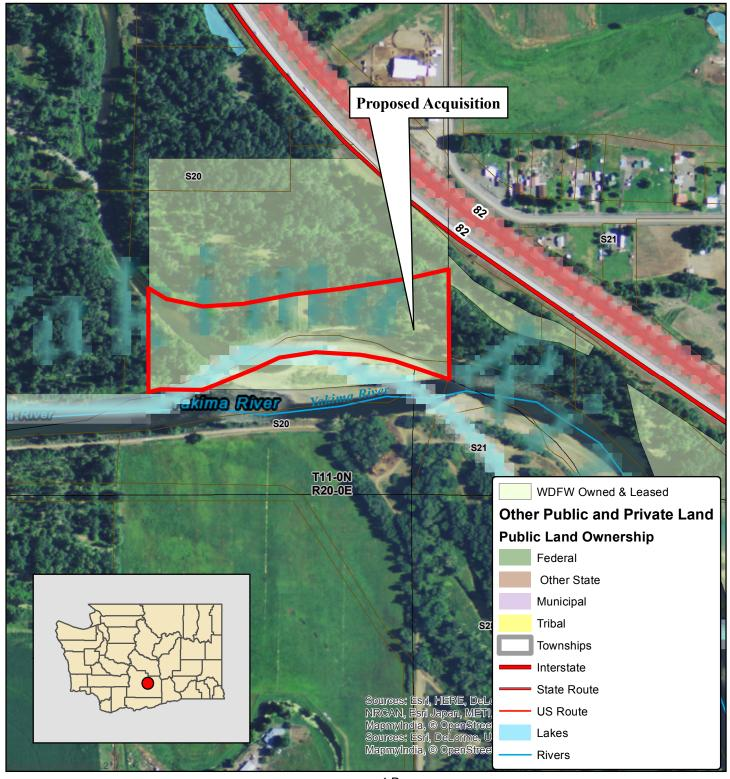
ITEM 4: PROPOSED ACQUISITION KROLL PROPERTY

COUNTY: YAKIMA

LEGAL: TOWNSHIP 11N, RANGE 20E, SECTION 20

ACRES: 9 (+/-)

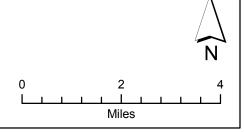




ITEM 5: PROPOSED LEASE POINT WHITNEY

COUNTY: JEFFERSON

LEGAL: TOWNSHIP 26N, RANGE 1W, SECTION 7





ITEM 5: PROPOSED LEASE POINT WHITNEY

COUNTY: JEFFERSON

LEGAL: TOWNSHIP 26N, RANGE 1W, SECTION 7

