
SPORT FISHING RULES

2003/2004 pamphlet edition

FISHING IN WASHINGTON





Jeff Koenings, Ph.D, Director Washington Department of Fish and Wildlife

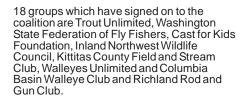
As anglers, we know the enjoyment a day on a boat or the bank can bring. But we also know that youngsters who never have a chance to bait a hook or land a fish when they are growing up are less likely to become anglers as adults. They also are less likely to understand the value of our fish resources and support their stewardship.

It's important that we introduce our youngest citizens to the outdoors and teach them the skills that will prompt them to return for a lifetime of recreational experiences. By doing so, we enrich their lives, encourage stewardship of our natural resources, and sustain a legacy of outdoor sportsmanship.

To this end, the Washington Department of Fish and Wildlife (WDFW) has signed an agreement with the Washington Wildlife Federation (WWF), which will send a coalition of volunteers to schools, fairs and special events across the state to offer youngsters hands-on training in outdoor pursuits. The partnership is a major step forward for WDFW's Outdoor Recreation Partnerships Initiative—"Go Play Outside."

The newly-formed coalition of trained and experienced volunteers provides an on-the-ground delivery system to transmit outdoor education to the next generation. Among the

A Message from the Director and the Commission Chair



The first of the coalition's events planned for 2003 is a middle-school field day that will offer about 220 sixth, seventh and eighth graders a chance to fish for trout and try their hands at other outdoor skills.

While the coalition provides the skilled people to deliver the training, funding for the endeavor will come from voluntary donations from fishers and hunters. Beginning this spring, each person who buys a recreational fishing and hunting license will be offered the opportunity to make a donation of \$1 or more toward this youth outdoor recreation education program managed by the coalition.

Those buying licenses online through the WDFW website will be the first to have this chance to contribute. This spring, anglers and hunters buying licenses in person or by telephone will be offered the same opportunity.



Will Roehl Chair Washington Fish and Wildlife Commission

The optional donations are expected to raise some \$50,000 a year. Except for a standard licensing administrative fee, all of those funds will go to pay for the youth events.

The coalition's work is expected to both compliment and reinforce WDFW's existing youth fishing program. That effort, spearheaded by members of the Washington Fish and Wildlife Commission, sponsors more than a dozen "how-to" youth fishing events annually across the state.

But one agency's efforts alone aren't enough to keep the outdoor legacy alive among Washington's youth. Like any large-scale endeavor, teaming up with locally-based interested citizens offers the best hope for meaningful action.

We hope the coalition's added efforts will be the beginning of a sustained program, pairing kids who are eager to learn with the mentors who can best inspire and teach them. Enthusiasm is contagious, and no one is better equipped to pass along an appreciation for the outdoors and the enjoyment it has to offer than those who feel passionately about the stewardship of the state's fish and wildlife



Lew Atkins Assistant Director, Fish Program



Jo Wadsworth
Deputy Assistant Director, Fish Program

A Message from the Assistant Director and the Deputy Assistant Director

Dear friends.

We hope this next year holds lots of opportunities to enjoy our wonderful resource. Over the past year, the Fish Program staff has been reviewing and researching ways to enhance your fishing experience and improve our Sportfishing Rules Pamphlet.

This year, the bid for publication of the pamphlet was awarded to a Washington State based business. We hope you will be pleased with the changes we have made. However, our changes this year only reflect the beginning of an improvement process we are undertaking. We need and encourage your input. Please be sure to check the survey included in this pamphlet and take time to partner with us in answering our questions and submitting your ideas.

Our goal is to present information in an accurate, clear, and consistent format. We are committed to carefully reviewing all recommendations and suggestions we receive. We appreciate the opportunity to work with you and look forward to hearing your suggestions. Please also visit our website at www.wa.gov/wdfw/ or contact us at (360) 902-2700 for questions or further information.

Washington Department of Fish & Wildlife

Jeff Koenings, Ph.D, Director Lew Atkins, Assistant Director, Fish Program

OLYMPIA OFFICE (Main Office) (360) 902-2700, TDD (360) 902-2207 Visitors: Natural Resources Building

1111 Washington St. SE Olympia, Washington, 98504

E-mail: fishpqm@dfw.wa.qov

WDFW Licensing: (360) 902-2464 WDFW Wildlife: (360) 902-2515

Mailing Address: 600 Capitol Way N

Olympia, WA 98501-1091 Internet Address: www.wa.gov/wdfw/

FISH PROGRAM STATEWIDE CUSTOMER

SERVICE: (360) 902-2700 (7:30AM-5:00PM M-F)

WDFW Habitat: (360) 902-2534 WDFW Enforcement: (360) 902-2936

REGIONAL OFFICES

SPOKANE: (509) 456-4082; 8702 N Division St., Spokane, WA 99218-1199 EPHRATA: (509) 754-4624; 1550 Alder St., NW Ephrata, WA 98823-9699 YAKIMA: (509) 575-2740; 1701 S 24th Ave., Yakima, WA 98902-5720 VANCOUVER*: (360) 696-6211; 2108 Grand Blvd., Vancouver, WA 98661-4624 MONTESANO*: (360) 249-4628; 48 Devonshire Road, Montesano, WA 98563-9618

MILL CREEK: (425) 775-1311; 16018 Mill Creek Blvd., Mill Creek, WA 98012-1296

*These offices operate 24-hour local recreational information lines which can be accessed by calling the listed telephone numbers and listening to the instructions.

Washington Fish & Wildlife Commission

(360) 902-2267

Will Roehl, Chair, Bellingham

Ron Ozment, Vice Chair, Cathlamet Russ Cahill, Member, Olympia Fred Shiosaki, Member, Spokane Bob Tuck, Member, Selah

Dawn Reynolds, Member, Pullman Lisa Pelly, Member, Bainbridge Island Kelly White, Member, Kettle Falls R. P. Van Gytenbeek, Member, Seattle

Hotline Numbers

WDFW Fishing Hotline: (360) 902-2500

Press 2 for recreational rules

Extension 1: Marine Areas 1-4, Washington To check on Fish Consumption Advisories: coastal rivers and tributaries, lakes, and razor 1-877-485-7316 clam openings.

Extension 2: Marine Area 1, Columbia and Snake rivers, Eastern Washington rivers, tributaries and lakes.

Extension 3: Marine Areas 5-13, Puget Sound including the Strait of Juan de Fuca.

Extension 4: Puget Sound rivers, tributaries and lakes.

Toll Free Shellfish Rule Change Hotline:

1-866-880-5431

Marine Toxins/PSP Hotline: 1-800-562-5632 or www.doh.wa.gov/ehp/sf/biotoxin.htm

To report fish kills, or oil or hazardous material spills: Department of Emergency Management: 1-800-258-5990

To Report Poaching: 1-800-477-6224 To Report Derelict Fishing Gear:

1-800-477-6224

GENERAL RULES & INFORMATION How to use this pamphlet 6 Selective Fishing 7 New for 2003 8 Statewide General Rules 17 License Information 10-11 Sport Catch Record Cards 12 Catch Record Card Codes 13 Definitions 14-16 FRESHWATER GENERAL RULES Statewide Freshwater Rules 20-21 Bull Trout/Dolly Varden & Eastern Brook Trout ID 18 Selected Game Fish ID Pictures 23-24 WESTSIDE FRESHWATER Westside Rivers - Special Rules 25 Westside Lakes - Special Rules 51 Unlisted Westside Lakes Access Areas 61 **EASTSIDE FRESHWATER** Eastside Rivers - Special Rules 62 Eastside Lakes - Special Rules 77

MARINE AREAS

Statewide Marine Area Rules 88
Marine Area Definitions and Codes 89
Marine Area Rules & Maps 93-117
Salmon ID Pictures 90
Atlantic, Coho & Chinook ID Pictures 91
Wild/Hatchery ID 91
Marine Fish ID Pictures 92

Unlisted Eastside Lakes Access Areas . 87

SHELLFISH/SEAWEED RULES

Statewide Shellfish/Seaweed Rule	s 118
Beaches with Health Restrictions	119
Public Beach List - Special Rules	120-121
Shellfish ID Pictures	122-123
Shellfish/Seaweed Species Rules	124-127
Shellfish Gear Rules	128

DEPARTMENT OF HEALTH ADVI	SURIES
Fish Consumption Advisory	22
Beaches with Health Restrictions	119

Fishing & Shellfishing Rules in State and National Parks, Federal Lands, Indian Reservations and Canada

Contact Olympic National Park at (360) 452-4501, Mt. Rainier National Park at (360) 569-2211, or North Cascades National Park at (360) 856-5700 for rules and other information that apply within the parks. To find out about fishing in more than 124 State Parks, call 1-800-233-0321.

State licenses and rules apply on National Forest lands.

Before fishing on Indian reservations, contact the tribe for the necessary permits and rules. Quinault Indian Nation, (360) 276-8211; Colville Confederated Tribes, (509) 634-4711; Yakama Nation, (509) 865-5121; Lummi Tribe, (360) 384-1489; Swinomish Tribal Community, (360) 466-7228; Makah Tribe (360) 645-2201; Kalispell Tribe (509) 445-1147.

An access permit is required to fish waters on the Fort Lewis Military Reservation. Call: (253) 967-6263 or (253) 967-6277.

General inquiries about Canadian fishing regulations and licensing, phone 1-604-666-0384 or FAX 1-604-666-1847.

This Pamphlet is Effective
May 1, 2003 through April 30, 2004

This Pamphlet contains information you need to legally fish throughout Washington State. (see WAC information summary below)

HOW TO USE THIS PAMPHLET

1 • • • • • • Read the General Information Pages

Read the Selective Fishery information, the Licensing information and the Catch Record Card Information. Also be sure to look at the "Rule Change Highlights for 2003".

- 2 • • • Read the Statewide General Rules
- 3 • • • Read Marine Area, Shellfish/Seaweed, or Freshwater Section

Read Statewide General Rules pertaining to that section in which you intend to fish.

4 • • • • • • Read the Special Rules for Area and Species You Intend to Fish

These rule modifications supersede the General Rules and are listed as they apply to specific areas or species.

This pamphlet is a summary of WDFW regulations. Before fishing in a National Park or on an Indian Reservation, contact the Tribe or Park to check their regulations.

Sportfishing Rule Development for 2004-2005


The 2004-2005 rule development process is what we term a "major cycle" year. This means that rule change proposals are accepted and considered from both the public and WDFW staff. Most types of rule change proposals for sport fishing are part of this process except for changes in salmon fisheries and licensing which are dealt within a different forum and/or require legislative action.

If you have participated before or are already on our mailing list, you will receive a mailout in early May containing a rule proposal form and detailed information about the process (timelines, etc.). If you haven't participated but would like to, call 360-902-2700 or write to the Olympia office. Information including a downloadable rule change form will also be available on our website at www.wa.gov/wdfw/. Proposals will need to be returned to WDFW by early July of 2003 to be considered in this year's process.

WAC Summary Information

This pamphlet is a summary of fishing regulations (Chapters 220-12, 220-16, 220-20, 220-55, 220-56, 232-12, and 232-28 of the Washington Administrative Code adopted by the Washington Fish and Wildlife Commission, and Title 77 of the Revised Code of Washington adopted by the Legislature). This pamphlet does not contain nor is it intended to contain all Department regulations. **NOTE:** Emergency rules may occur throughout the year and will supersede the rules contained in this pamphlet. Changes can be found by contacting the WDFW Fishing Hotline, the Shellfish Rule Change Hotline, statewide customer service, and are also available on the WDFW website. (See contact information on page 5.)

This program receives Federal financial assistance from the U.S. Fish and Wildlife Service. It is the policy of the Washington State Department of Fish and Wildlife (WDFW) to adhere to the following: Title VI of the Civil Rights Act of 1964, Section 504 of the Rehabilitation Act of 1973, Title II of the Americans with Disabilities Act of 1990, the Age Discrimination Act of 1975, and Title IX of the Education Amendments of 1972. The U.S. Department of the Interior and its bureaus prohibit discrimination on the basis of race, color, national origin, age, disability and sex (in educational programs). If you believe that you have been discriminated against in any program, activity, or facility, please contact the WDFW ADA Coordinator at 600 Capitol Way North, Olympia, Washington 98501-1091 or write to: U.S. Fish and Wildlife Service Office of External Programs 4040 N. Fairfax Drive, Suite 130 Arlington, VA 22203



SELECTIVE FISHING

Selective Fisheries for hatchery produced fish, and catch-and-release fisheries are increasingly important to providing recreational fishing opportunities in Washington. To ensure these fisheries are successful, it is absolutely essential that participating anglers comply with all regulations and take great care in releasing unmarked fish.

Photo shows the proper technique of releasing a fish with a dehooker without bringing the fish on board the vessel.

ATTENTION ANGLERS

SPECIAL REQUIREMENT FOR THE FOLLOWING 2003 FISHERIES:

- MARINE AREAS 5 & 6 CHINOOK SELECTIVE FISHERY
- AREA 10 JUNE CATCH-AND-RELEASE FISHERY

ANY SALMON TO BE RELEASED MAY NOT BE BROUGHT ON BOARD A VESSEL

HOW TO RELEASE FISH

When you need to release a fish, there are some special precautions you can take to give it the best chance of surviving:

- Minimize handling by leaving the fish in the water if at all possible if you must remove it from the water, return it to the water as soon as possible.
- Do not net your fish but if you must, use a net with cotton or rubber mesh.
- Use a hook remover (dehooker) when hooks are imbedded in the mouth or jaw.
- If a fish has swallowed the hook, cut your leader.
- · Keep fingers away from the eyes and gills of the fish.

STATEWIDE CATCH-AND-RELEASE AWARENESS DAY AUGUST 30, 2003

On this day anglers are encouraged to release their catches. Experience the thrill of sport fishing while voluntarily preserving our fish.

Rule Change Highlights for 2003

Marine Fish & Shellfish Changes

Protection of rockfish was the reason for several changes made in the rules for Marine Areas. In Marine Areas 5-13, anglers may not retain any canary rockfish or yelloweye rockfish. In Marine Areas 1-4, the daily limit for canary rockfish has been reduced from 2 to 1. It is now unlawful to bring yelloweye rockfish taken for personal use into any port in Marine Areas 1-13, and anglers may not bring canary rockfish in any port unless the adjacent waters are open to their retention (a landing may not exceed the allowable catch from adjacent waters). These rules apply regardless of where the rockfish were actually harvested. To provide protection for yelloweye rockfish, a C-shaped area in Marine Areas 3 and 4 has been closed to fishing for halibut and bottomfish, and anglers may not fish for salmon in this area with halibut or bottomfish on board their boat. (See Marine Areas 3 and 4 for the exact description). In Marine Areas 1-4, anglers may now harvest an aggregate of 15 bottomfish per day (subject to individual species limits) similar to the rule already in place for Areas 5-13.

A new shrimp district has been created in Port Townsend Bay. This will make it easier for staff to monitor the catch and adjust open days so that shrimpers harvest their quota in both the shrimp district and the larger Marine Area 9.

Salmon

Areas 5 & 6 Chinook Selective Fishery - Excited cries of "KING ON!" will once again ring out across the waters of Area 5 and the western portion of Area 6 this summer with the inauguration of Washington's first-ever marine water selective season for marked hatchery chinook. Fishing for chinook in these areas has been severely constrained in recent years for conservation of listed endangered Puget Sound wild chinook salmon. The 2003 summer sport salmon fishing season in Areas 5 and 6 kicks off July 1 and continues through September 30, but the buzz of "dock talk" is focused on the dates of July 5 through August 14, because that is when anglers will be permitted to keep up to 2 marked chinook (see pages 97-99 for a complete description of rules). Mass marking programs at state and tribal hatchery facilities have made it possible to distinguish hatchery chinook from their wild counterparts. Chinook retention is conditioned upon a quota not to exceed 3,500 fish, and chinook retention will be curtailed when the quota is attained, or after August 14, whichever occurs first. Considered a "pilot" program, a successful outcome in this fishery is vital to increased salmon fishing opportunities in the future. To make it a successful fishery, the department will increase sampling, monitoring and enforcement activities, and anglers must strictly adhere to fishing regulations and carefully handle fish to be released. Be sure to note a new regulation adopted for this fishery:

ANY SALMON TO BE RELEASED MAY NOT BE BROUGHT ON BOARD A VESSEL

Your cooperation and assistance with these efforts is important in determining the future of this fishery.

Ocean Chinook Size Limit Increases – The minimum size limit for chinook salmon in Areas 1-4 has increased to 26 inches. This is a change from the long standing chinook minimum size limit of 24 inches in ocean waters.

Pink Salmon in Abundance in '03! - A large return of pink salmon into Puget Sound is expected in 2003. Catch limits have been increased in many marine areas (Areas 3-9) and key northern Puget Sound rivers.

Buoy 10 Salmon Limit Increases – The Buoy 10 season opens August 1 with a two fish limit, but no more than 1 chinook. Beginning August 16, the daily limit will increase to 3 salmon, but no more than 1 chinook. This is due to the greater abundance of hatchery coho expected to return to the Columbia River in 2003.

June Salmon Fishing Re-opens in Tacoma - Changes in South Sound salmon fishing opportunity include Area 11 re-opening with a two fish limit in the month of June (see pages 112-113). Area 13 will be closed to salmon fishing for the month of June but will then be open continuously for salmon retention July 1 through May 31 (see pages 116-117).

Catch-and-Release in the Seattle Area - There will be a new summer 'catch-and-release' season June 16 through June 30 in Area 10 north of a line from Meadow Point to Point Monroe. Catch-and-release fishing reflects the diversity of interests that comprise meaningful recreational fishing opportunity in Washington. In this fishery, SALMON MAY NOT BE BROUGHT ON BOARD A VESSEL. It is vital that anglers carefully handle and release all salmon.

Stilly Coho are back! - The Stillaguamish River will be open September 1 – December 31, and for the first time in many years anglers will be allowed to keep coho salmon. A strong coho forecast has enabled managers to provide additional recreational fishing opportunity in the river.

Skagit Coho Limit Upped - The Skagit River coho return is expected to be strong enough to allow up to 3 coho in the daily limit through Ocober 31 (see page 43).

Carbon River Chinook Selective Fishery - A new chinook selective fishery will be implemented in the Carbon River, tributary to the Puyallup River in central Puget Sound. This regulation will allow the wild chinook to pass to the spawning grounds while targeting the abundant hatchery return. Although the river's season runs September 1 through November 30, the greatest period of chinook abundance is expected to occur during the first six weeks of this season (see page 27).

Freshwater Changes

The spring closure on Crab Creek from State Hwy 17 to Grant Co. Rd 7 has been changed to a gear restriction only from Grant Co. Rd 7 to 150 feet downstream of the Alder Street fill and the outlets from Moses Lake downstream to their point of confluence.

The season in the lower East Fork Lewis River has been changed to June 1-March 15 (catch-and-release for trout except up to 2 hatchery steelhead may be retained) with additional steelhead only opportunity April 16-May 31, selective gear rules.

Lower Washougal River Selective gear rules were added to the April 16-May 31 steelhead season.

Landlocked salmon rules were removed from Lake Scanewa and Mayfield Lake. Salmon fishing opportunity is still available on both of these waters. In Little Pend Oreille River, a change was made in the area where selective gear rules and catch-and-release apply.

Harvest of any freshwater bivalves (clams, mussels) has been closed in all freshwater areas of the state. This is in response to information that some populations of these animals are very depressed, and individual species are very hard to tell apart. There is also no field monitoring of these animals to obtain data on harvest or population status.

For details on all of these changes, see the individual water listings.

WDFW Tagging

The Department of Fish and Wildlife has released millions of chinook and coho salmon with microscopic coded-wire tags implanted in their heads. At one time, these fish also had their fins removed. However adipose fin removal is now used to indicate hatchery-origin chinook and coho tagged or not. The missing adipose fin no longer is an exclusive marker for coded-wire tagged salmon. WDFW samplers carry equipment to detect tags and will be collecting only the heads that actually carry a tag.

Mutilation of Fish is Illegal

You may not intentionally waste or mutilate game fish, food fish (such as dogfish), or shellfish.

The Land and Landowners

A true resource enthusiast respects the land and demonstrates this respect and appreciation while in the field. Remember to obtain permission from the landowner before entering upon his or her land to hunt or fish. And, while in the field, conduct yourself in a way that will ensure a welcome to those who follow after you.

Please Do Not Litter!

Boat Safely and Live to Fish Again

The Washington Department of Fish and Wildlife supports and encourages safe boating, and urges anglers to be careful and responsible on Washington's waterways. Recreational fishing accounts for about half of this state's boating fatalities. WDFW reminds anglers to always wear U.S. Coast Guard approved lifejackets, understand and be alert for weather and tide changes, carry all required safety equipment, and never "push your luck" when it comes to safety on the water. If you have never taken a boating safety course, contact the U.S. Coast Guard Auxiliary, U.S. Power Squadrons or Washington State Parks Boating Program for information on classes and home-study courses.

Derelict Fishing Gear

The Department of Fish and Wildlife is collecting information statewide on the locations of derelict fishing gear. To report the location of derelict gear, call 1-800-477-6224 or visit www.wa.gov/wdfw/. Information collected will be made available to organizations qualified to remove gear.

Heightened Security

After the events of September 11, 2001, security has been heightened around the nation. Please be aware that there are 500-yard Naval Vessel Protective Zones around all naval vessels. Also, most military installations on the water have exclusionary zones around them. For details, consult: http://nw.navcen.uscg.gov/lnm/d13/ or the local base commander or Coast Guard office.

Emergency Incident Hotline

Call toll-free at 1-800-477-6224, Monday-Friday, 8 a.m. - 5 p.m. The Washington State Department of Fish and Wildlife, Enforcement Program, encourages any citizen who witnesses a fish or wildlife offense, who has knowledge of a fish or wildlife offense, or has an encounter with dangerous wildlife, to report the violation/incident. Remember, this is not an informational hotline! This number is for emergencies only. To report a violation outside the hours listed above, call the nearest State Patrol Office listed below. The State Patrol has direct contact with Fish and Wildlife Officers. Leave a message or ask that an Enforcement Officer contact you.

Bremerton	(360) 478-4646	Marysville .	(360) 658-2588
Seattle	(206) 464-6610	Spokane .	(509) 456-4101
Tacoma	(206) 536-6210	Vancouver .	(360) 260-6333
Wenatche	e (509) 663-9721	Yakima .	(509) 575-2320

Help Stop Hitchhikers!

Even careful citizens can accidentally introduce harmful plants and animals into our state waters.

So what's the problem?





Zebra Mussel

European Green Crab

Outside their native home some plants and animals can:

- Cause billions of dollars worth of economic damage.
- Upset your region's natural and ecological balance.
- · Cripple sport and commercial fisheries.

Be a part of the solution!

- Don't release unwanted aquarium plants or animals into our waters.
- Don't discard unwanted live bait or its packing into the water.
- Don't launch your boat before removing all hitchhiking plants and animals and placing them in the trash.
- Don't release unwanted non-native live seafood or its packing into the water.

We can all be part of the solution and prevent major environmental and economic damage that can result from the presence of harmful plants and animals.

For more information visit our aquatic nuisance species web site at www.wa.gov/wdfw/fish-sh.htm or contact us at (360) 902-2700.

ense Intormati

Fishing License Requirements:

- Everyone 15 years of age or older **must** have a license.
- Federal and state law requires persons 15 years or older to give their Social Security number in order to obtain a license (Federal Law US Code: Title 42, Section 666, Paragraph 13, Section A. State Law RCW 77.32.014).
- Licenses must be on your person while fishing.
- When harvesting or transporting shellfish/seaweed, the license must be displayed on the outside of clothing.

Fishing Licenses are not Required for:

- Albacore tuna, common carp, crawfish, bullfrogs, smelt or unclassified marine invertebrates (see seasons and limits).
- Juveniles 14 years of age and younger (Catch Record Card may be required, see below).
- Free Fishing Weekend (Catch Record Card may be required, see below).
- Catch Record Cards (see page 12) are Required for <u>Everyone</u> (resident or non-resident) Fishing for:
 - Salmon
 - Sturgeon
 - Steelhead
 - **Dungeness Crab**
 - Halibut (Areas 5-13)

Vehicle Use Permits are Required to Park a Vehicle in many WDFW Access Areas (included with an annual license purchase, except shellfish/seaweed license).

Recreational License Types and Fee Schedule*

sident/ R n-resident	esident	Resident	(see qualifications next page)	Age16+
18 \$:	39.42	Notavailable	\$5.48	\$78.84
nbo only \$2	21.90	\$5.48	combo only	\$43.80
nbo only \$	19.71	\$5.48	combo only	\$39.42
nbo only \$	7.67	\$5.48	combo only	\$21.90
\$	6.57	\$6.57		\$ 6.57
E F	REE	FREE	FREE	FREE
1	-resident 8 \$ sbo only \$ sbo only \$ sbo only \$ \$ \$ \$ \$ \$ \$ \$ \$ \$ \$ \$ \$ \$ \$ \$ \$ \$ \$	-resident 8	## ## ## ## ## ## ## ## ## ## ## ## ##	Second

License Types

Combination License:** The combination license allows the license holder to fish in freshwater, saltwater and harvest shellfish/ seaweed. (See catch record card requirements, page 12).

Freshwater License:** The freshwater license allows the license holder to fish for food fish or game fish species in freshwater areas (see catch record card requirements, page 12).

Saltwater License:** The saltwater license allows the license holder to fish for food fish or game fish species in saltwater (see catch record card requirements, page 12).

Shellfish/Seaweed License: The shellfish/seaweed license allows the license holder to harvest Dungeness and red rock crab, goose barnacles, mussels, octopus, oysters, razor clams, scallops, sea cucumber, sea urchins, shrimp, softshell and hardshell clams, squid and seaweed (see catch record card requirements, page 12).

2-day (consecutive) License: . This short term license allows the license holder to fish two consecutive days for any species in freshwater or saltwater or to harvest shellfish/seaweed. This license is not valid for game fish for the 8-day period beginning the last Saturday in April. (See catch record card requirements, page 12).

^{**}There are three areas where anglers may legally fish with either a freshwater, saltwater, or combination license. These are Grays Harbor (Marine Area 2-2), Willapa Bay (Marine Area 2-1) and the Columbia River between a line from Rocky Point on the Washington shore to Tongue Point on the Oregon shore and the Buoy 10 line.

Purchasing Your Licenses

Internet Sales

Telephone Sales

Using the WILD System

Using the WILD automated system, licenses may be purchased via the Internet at www.fishhunt.dfw.wa.gov/.

Using the WILD automated system, licenses may be purchased over the telephone at 1-866-246-9453.

At the conclusion of a telephone or internet sale, an authorization number will be issued. This number may be used as your license to fish for species that do not require a catch record card or a wearable license. Licenses and catch record cards will be mailed to you. Species that you may not fish for with only an authorization number include shellfish, seaweed, halibut in areas 5-13, sturgeon, salmon and steelhead.

Licenses may be purchased at over 500 license dealers across the state. For a license dealer near you check our website at www.fishhunt.dfw.wa.gov/

or call (360) 902-2464.

Dealer Outlet Sales

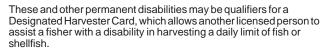
Think of your WILD ID number as your permanent license number.
Using your WILD number will:

- Increase the accuracy of your licenses and license history.
- Require only one license document.
- Decrease the time spent at a license dealer.

License Qualifications for Persons with Disabilties

Reduced-fee licenses may be provided to persons who submit an application with proper documentation as:

- Blind or visually impaired
- Developmentally disabled
- Physically disabled and permanently uses a wheelchair
- Resident qualified veteran with a 30% or more service-connected disability



Applications for reduced fees or a Designated Harvester Card must be processed through a Department of Fish and Wildlife office.

To request an application or for more information, write: WDFW Licensing Division, 600 Capitol Way N, Olympia, WA 98501-1091 or call (360) 902-2464

Fishing Contests

Any event where six or more licensed anglers fish competitively for game fish and determine winners, regardless of the prize value, is defined as a fishing contest, and requires a permit from WDFW. For more information, or to request an application for a permit to conduct a fishing contest, contact WDFW's Fish Program at (360) 902-2700. There is a \$24 fee for the permit.

For More License Information

Call: (360) 902-2464 Email: licensing@dfw.wa.gov

Visit our website: www.wa.gov/wdfw/

or write: WDFW

600 Capitol Way N

Olympia, WA 98501-1091

Free Fishing Weekend

The weekend corresponding with National Fishing Week has been declared "Free Fishing Weekend" in Washington. On this weekend, June 7-8, 2003, fishing licenses are not required for food fish, shellfish and game fish. Catch record cards, which are free, may be required. A Vehicle Use Permit is



not required to use WDFW lands during "Free Fishing Weekend."

These free fishing days are valid for everyone, regardless of residency or age. All other rules remain in effect. Only waters open to fishing may be fished; lure and/or bait restrictions along with size and catch limits currently in place must be followed.

Vehicle Use Permit

Vehicle use permits are required to park vehicles at all posted WDFW wildlife areas and water access sites. These permits generate funding for maintenance of WDFW lands and water access sites used by hunters, anglers, boaters, bird watchers, and other recreationalists.

The permits are issued once annually to each license holder and are transferable between two vehicles. Additional permits may be purchased for \$5 each. Original permits are \$10 each if purchased separately without a fishing or hunting license. Vehicle Use Permits must be clearly displayed and visible from outside the vehicle. They can be placed on the dash, hung from the rear-view mirror, or placed on the front seat. The penalty for parking on WDFW lands without a permit will automatically be reduced from \$66 to \$30 if the vehicle owner shows proof he or she has purchased a permit within 15 days of the violation.

Washington Department of Fish and Widths
VEHICLE USE PERMIT Doe 9 00000000000 To 000000000 Winds Home \$4,0000 To 000000000 Winds Loome \$1.

Thanks for your support

For a list of locations where these permits are required, go to our web site at www.wa.gov/wdfw/ or visit a WDFW office in Spokane, Ephrata, Wenatchee, Yakima, Mill Creek, Olympia, Vancouver, or Montesano.

Sport Catch Record Cards

The sport Catch Record Card is an important management tool for estimating the recreational catch of sturgeon, steelhead, salmon, Dungeness crab and halibut. A catch record card must be in your possession to fish for the above species, except while fishing for halibut in Areas 1-4. **Washington Aministrative Code (WAC 220-56-175) requires return of your Catch Record Card by Apr. 30, even if nothing is caught or you did not fish.**Please return Catch Record Cards to: Washington Department of Fish and Wildlife; Fish Program, Catch Record Cards; 600 Capitol Way N; Olympia WA 98501-1091.

ALL ENTRIES ON SPORT CATCH RECORD CARDS MUST BE IN INK.

STURGEON

All sturgeon kept are required to be recorded on your catch record card. The annual limit is 10 fish, even if an angler possesses both a Washington and an Oregon license and catch record card. Anglers may continue to catch and release after retaining 10 sturgeon in waters of the Columbia River forming Oregon/Washington boundary.

Catch Type Codes:

- (W) = White Sturgeon; barbels near snout tip, vent behind pelvic fins.
- (G) = Green Sturgeon; barbels near mouth, vent between pelvic fins.






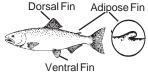
Immediately after retaining a sturgeon and before fishing again, record catch information in ink. Example: A 44" green sturgeon with barbels near the mouth, caught at Buoy 10 on Feb. 15 would be written as shown.

STU	RG	E	NC	Oit	you to	h for St	urpeo	o_)	Yes	No
DESIGNATION AND STREET	ME	lar 145	inta tim	10004	128	OF AREA	100			- STEELS
151	72	15	G	44	4	100				
S	TUE	}G	EC	IN.	10	ST	UF	G	ΕC	N.
* K	EP.	C	NI	Y	1	KE	3P7	0	NI	Y
1										
47					11.					

STEELHEAD

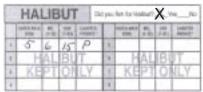
All steelhead kept are required to be recorded on your catch record card. Immediately after retaining a steelhead and before fishing again, record catch information in ink. Example: A steelhead without an adipose fin caught in the Skagit River on Feb. 15 would be written as shown:





HALIBUT

All halibut kept are required to be recorded on your catch record card when fishing for halibut in Marine Areas 5-13. Immediately after retaining a halibut and before fishing again, record catch information in ink. Example: A halibut caught in Area 5 on June 15 from a rental boat would be written as shown:



Halibut caught in Areas 1-4 do not have to be recorded.

- C = Charter
- P = Private or Rental

SALMON

All salmon kept are required to be recorded on your catch record card, except when fishing in a lake under "landlocked salmon" rules. Immediately after retaining a salmon and before fishing again, record catch information in ink. Example: A 19" chinook salmon caught in Willapa Bay on Feb. 15 would be written as shown:

	SAL	MC	NC	Del	year f	in for Sale	monT,	Χ'n	
	1000 FISA 1200	#0 (7.00)	(MT)	171510	N.	187311400	40	500	9450
1	2-1	2	15	KJ			_		
3					100			1	
3.					14.		- 1		
ă.	S	AL	MO	N	10	S	AL	MC	N
1	-KE	PT	ON	LY	*	KE	PT	01	ILY:

Species Codes for Marine Areas and Adults in Freshwater

- K = King or chinook
- S = Silver or coho
- R = Red or sockeye
- H = Humpy or pink
- D = Dog or chum

DO NOT use the letter C as a species code.

Species Codes for Jacks in Freshwater, Willapa Bay (2-1) and Grays Harbor (2-2)

- KJ = King jacks or chinook jacks (12" to less than 24")
- SJ = Silver jacks or coho jacks (12" to less than 20")

DUNGENESS CRAB

All Dungeness crab kept are required to be recorded on your catch record card. Immediately after retaining Dungeness crab aboard a vessel or from the shore and before fishing again, record catch information in ink. Use a separate line for different gear types, and be sure to make a tally mark for each crab kept. The tally mark is used by field enforcement officers to ensure each crab kept is immediately recorded. At the end of the fishing trip or prior to moving to a new catch record card area, enter the total number of tally marks in the total crab column. Example: 3 male Dungeness crab caught in Hood Canal using SCUBA on Feb. 15 would be written as shown:

9	s made.	86;	844	60AT	200	DAME.	THE	NOA.	100	255	700	SAA ANTI	Distant That I is
Ť		EX	AH	PL	Es	00000	100	7.	0	15	A	5	91
6	12	2	15	5	3	111							
6										-			
ß.		- (æ	Αŀ	5		*		(ĴΆ	A.E	3	
ě.	K	EF	T	0	NI	Υ.	=	K	EF	T	O	NI.	Y

Gear Types:

- P = pot fished from floating buoy or boat
- R = ringnet fished from floating buoy or boat
- D = pot, ringnet, star trap or other gear fished from dock
- W = wading from shore using any gear
- S = diving using SCUBA

FOR CATCH AREA CODES REFER TO NEXT PAGE OR THE INSTRUCTION SHEET RECEIVED WITH YOUR CATCH RECORD CARD

For more information on completing your Catch Record Card for crab go to the WDFW website at www.wa.gov/wdfw/fish/shelfish/crabreg/crc.htm.

Catch Record Card Codes

Duget Sound Degion	Columbia Divar Basian	Constal Barrian
824 Baker River	Columbia River Region 501 Abernathy Creek 503 Alder Creek (Cowlitz Co.) 682 American River 505 Asotin Creek 508 Big White Salmon River 509 Blue Creek (Lewis Co.) 684 Bumping River 609 Cedar Creek (Clark Co.) 511 Cedar Creek (Okanogan Co.) 515 Chinook River 555 Cispus River 517 Coal Creek (Cowlitz Co.) 519 Columbia R 01: Buoy 10 to Rocky PtTongue Pt. line 521 Columbia R 03: Longview Br. to I-5 Br. 523 Columbia R 03: Longview Br. to I-5 Br. 524 Columbia R 03: Longview Br. to I-5 Br. 525 Columbia R 04: I-5 Br. to Bonneville Dam 527 Columbia R 05: Bonneville to The Dalles Dam 528 Columbia R 06: The Dalles to John Day Dam 530 Columbia R 07: John Day to McNary Dam 531 Columbia R 08: McNary Dam to Hwy 395 Br. @ Pasco 535 Columbia R 09: Hwy 395 Br. to Priest Rapids Dam 537 Columbia R 10: Priest Rapids to Wanapum Dam 538 Columbia R 11: Wanapum to Rock Island Dam 540 Columbia R 12: Rock Island to Rocky Reach Dam 541 Columbia R 13: Rocky Reach to Wells Dam 542 Columbia R 14: Wells to Chief Joseph Dam 543 Columbia R 13: Rocky Reach to Wells Dam 544 Columbia R 14: Wells to Chief Joseph Dam 557 Coweeman River 559 Cowlitz R. above Cowlitz Falls Dam and Lake Scanewa 561 Cowlitz R. below Mayfield Dam 563 Cowlitz R. below Mayfield Dam 564 Cowlitz R. below Mayfield Dam 565 Gowlitz R. below Mayfield Dam 566 Cowlitz R. below Mayfield Dam 567 Coreek 570 Gobar Creek 571 Civil Creek 572 Coreek 572 Coreek 573 Coreek 574 Coreek 575 Grays River 575 Grays River 576 Grays River 577 Coreek 577 Coreek 578 Coreek 579 Coreek 579 Coreek 579 Coreek 570 Coreek	305 Bear River (Pacific Co.)
784 Berry Creek	553 Alder Creek (Cowlitz Co.)	386 Big River (Clallam Co.)
702 Big Beer Creek 706 Black River (Thurston Co.)	505 Asotin Creek	400 Calawah River
708 Burley Creek (Kitsap Co.)	508 Big White Salmon River	308 Cedar Creek (Grays Hrbr.)
710 California Creek	509 Blue Creek (Lewis Co.)	311 Cedar Creek (Jefferson Co.)
802 Carbon River	609 Cedar Creek (Clark Co.)	317 Chehalis R. below Black R.
826 Cascade River	511 Cedar Creek (Okanogań Co.)	319 Chehalis River, So. Fork
711 Cedar Creek (Mason Co.)	515 Chinook River	392 Clearwater River
714 Chambers Creek	517 Coal Creek (Cowlitz Co.)	408 Cook Creek
716 Chuckanut Creek	519 Columbia R 01: Buoy 10 to Rocky PtTongue Pt. line	339 Copalis River
770 Cialian Rivel 720 Coulter Creek	521 Columbia R 02: Rocky PtTongue Pt. line to Longview Br.	342 Flk River (Gravs Harbor Co.)
722 Curley Creek (Kitsap Co.)	525 Columbia R 04: I-5 Br. to Bonneville Dam	345 Goodman Creek (Jefferson Co.)
724 Dakota Creek (Whatcom Co.)	527 Columbia R 05: Bonneville to The Dalles Dam	348 Hoh River above Hwy 101
728 Deschutes River	531 Columbia R 07: John Day to McNary Dam	355 Hoguiam River
732 Dewatto River	533 Columbia R 08: McNary Dam to Hwy 395 Br. @ Pasco	358 Humptulips River
734 Dosewallips River 736 Duckabush River	535 Columbia R 09: Hwy 395 Br. to Priest Rapids Dam	360 Humptulips River, East Fork
738 Dungeness River	539 Columbia R 11: Wanapum to Rock Island Dam	323 Joe Creek
740 East Twin River	541 Columbia R 12: Rock Island to Rocky Reach Dam	367 Johns River
744 Goldsborough Creek	543 Columbia R 13: Rocky Reach to Wells Dam 545 Columbia R 14: Wells to Chief Joseph Dam	371 Moclins River
746 Green/Duwamish River (King Co.)	557 Coweeman River	373 Mosquito Creek (Jefferson Co.)
750 Hamma Hamma River	559 Cowlitz R. above Cowlitz Falls Dam and Lake Scanewa	3/5 Naselle River
758 Issaguah Creek	563 Cowlitz R. below Mayfield Dam 563 Cowlitz R. between Mayfield and Cowlitz Falls dams	325 Newaukum River
868 Jim Creek	and Lake Mayfield	382 North River
754 Kennedy Creek 760 Lake WA Shin Canal	580 Deep River (Wahkiakum Co.)	388 Ozette River 390 Palix River
762 Lake Washington/Lake Sammamish	586 Entiat River	394 Queets River
766 Little Quilcene River	589 Germany Creek	370 Quigg Lake (Grays Harbor Co.)
770 McAllister Creek (Thurston Co.)	600 Gobar Creek 502 Granda Ronda River	327 Quinayute River
772 McDonald Creek (Clallam Co.)	595 Grays River	410 Quinault R, Lower (below L.
774 McLane Creek (Thurston Co.)	596 Grays River, West Fork	Quinault, not Cook Cr.)
776 Mill Creek (Mason Co.)	598 Hamilton Creek	Quinault)
778 Minter Creek (Pierce/Kitsap Co.)	672 Icicle Creek	414 Raft Rivér
780 Mission Creek (Shonomish Co.)	602 Kalama River above Kalama Falls Hatchery	3// Salmon Creek (Pacific Co.)
786 Nisqually River	607 Klickitat River	329 Satsop River
788 Nooksack River, Middle Fork	567 Lacamas Creek (Lewis Co.)	331 Satsop River, West Fork
790 Nooksack River, North Fork 792 Nooksack River, South Fork	6/0 Lake Wenatchee 611 Lewis River (below F. Fork)	384 Smith Creek (Pacific Co.)
794 Nooksack River, below North Fork	613 Lewis River, East Fork	406 Sol Duc River
730 Percival Creek	615 Lewis River, North Fork	418 Sooes River (Clallam Co.)
840 Pilchuck River (Snohomish Sys.)	618 Little Washougal River	419 Van Winkle Creek (Gravs
796 Purdy Creek (Mason Co.)	621 Methow River	Harbor Co.)
800 Purdy Creek (Spohomish Co.)	624 Mill Creek (Cowlitz Co.)	420 Waatch River 422 Willana R. So. Fork
804 Puyallup River	655 Mill Creek (Walla Walla Co.)	424 Willapa River
810 Pysht River	686 Naches River	380 Williams Creek
842 Raging River	62/ Okanogan River 569 Olegua Creek (Cowlitz Co.)	337 Wynoochee River
814 Salt Creek (Clallam Co.)	632 Rock Creek (Skamania Co.)	
816 Samish River	635 Salmon Creek (Clark Co.)	
828 Sauk River	638 Skamokawa Creek	
818 Sekiu River	640 Snake R 1: below Ice Harbor Dam	Marino Aroa Codos
820 Sherwood Creek 822 Siebert Creek	642 Snake R 2: Ice Harbor to Lower Monumental Dam	1 Ilwaco
830 Skagit River	646 Snake R 4: Little Goose to Lower Granite Dam	Westport-Ocean Shores
834 Skokomish River (Mason Co.)	648 Snake R 5: Lower Granite to Interstate Bridge	2-1. Willapa Bay
844 Skykomish River	งวบ อกลหย ห ง: upstream of the Interstate Bridge, Clarkston	3. LaPush
846 Skykomish River, No. Fork	571 Tilton River	4. Neah Bay
850 Snohomish River	657 Touchet River	5. Sekiu and Pillar Point 6. East Juan de Fuca Strait
852 Snoqualmie River	575 Toutle River, No. Fork	7. San Juan Islands
748 Soos Creek	577 Toutle River, So. Fork	8-1. Deception Pass, Hope Island,
864 Squalicum Creek	653 Tucannon River 659 Walla Walla River	ลาน จหลัฐแ ๒๘५ 8-2. Ports Susan and Gardner
872 Stillaguamish R, No. Fork	665 Washougal R, West Fork	Admiralty Inlet
876 Stillaguamish River	667 Washougal River	10. Seattle-Bremerton 11. Tacoma -Vashon Island
832 Suiattle River	677 Wind River above Shipherd Falls	12. Hood Canal
854 Sultan River	680 Wind River below Shipherd Falls	13. South Puget Sound
856 Tokul Creek	690 Yakıma River	Coo man and descriptions in the Marine
858 Tolt River		See map and descriptions in the Marine Section for area definitions.
836 Vance Creek	Collumbia R 13: Wells to Chief Joseph Dam Coweeman River Coweeman River Coweeman River Cowlitz R. below Mayfield Dam Cowlitz R. below Mayfield Dam Cowlitz R. below Mayfield and Cowlitz Falls dams and Lake Mayfield Deep River (Wahkiakum Co.) Deep River (Wahkiakum Co.) Elicohoman River Entiat River Entiat River Germany Creek Cowlitz R. below Hore Grays River Grays River Grays River Grays River Grays River Grays River Cowlitz Co.) Hamilton Creek Cowlitz Co.) Hamilton Creek Cowlitz Co.) Cowlitz Co.) Cowlitz Co. Cowlitz Co.) Cowlitz Co. Cowlitz C	
860 Wallace River		
884 Whatcom Creek		
808 White (Stuck) River		
816 Samish River 764 Sammamish River 828 Sauk River 818 Sekiu River 820 Sherwood Creek 822 Siebert Creek 830 Skagit River 834 Skookomish River (Mason Co.) 838 Skookom Creek 844 Skykomish River, No. Fork 848 Skykomish River, So. Fork 850 Snohomish River 852 Snoqualmie River 748 Soos Creek 806 South Prairie Creek 864 Squalicum Creek 872 Stillaguamish R, No. Fork 874 Stillaguamish R, No. Fork 875 Stillaguamish R, So. Fork 876 Stillaguamish R, So. Fork 877 Stillaguamish R, So. Fork 878 Tahuya River 878 Tahuya River 878 Tahuya River 878 Tahuya River 878 Tokul Creek 858 Tolk River 880 Union River 880 Wallace River 881 Wastom Creek 882 West Twin River 883 White (Stuck) River 884 Whatcom Creek 888 White (Stuck) River		
		12

Definitions

ADULT SALMON

In freshwater and Marine Areas 2-1 and 2-2, chinook 24" or more in length; coho 20" or more in length; and pink, chum, and sockeye salmon 12" or more in length are adults.

ANGLING (HOOK & LINE FISHING)

Fishing for personal use (not for sale or barter) with a line attached to a pole capable of being held in hand while landing fish, or a hand-operated line without a rod or reel

BAIT

Anything that attracts fish or shellfish by scent and/or flavor. This includes any device made of feathers, hair, fiber, wood, metal, glass, cork, leather, rubber, or plastic which uses scent and/or flavoring to attract fish or wildlife.

Bottomfish

Includes Pacific cod, Pacific tomcod, Pacific hake (or whiting), walleye pollock, all species of dabs, sole and flounders (except Pacific halibut), lingcod and other species of greenling, ratfish, sablefish, the following species of sculpin: cabezon, buffalo sculpin, great sculpin, red Irish Iord, brown Irish Iord, Pacific staghorn sculpin; wolfeel, giant wrymouth, plainfin midshipman, all species of shark, skate, rockfish, rattail, and surfperches excluding shiner perch.

Bow-and-Arrow Fishing

Taking food fish with a line attached to an arrow and propelled by a bow.

CATCH-AND-RELEASE FISHING

A type of fishing where all of the fish caught are released back into the water alive.

CHUMMING

Scattering feed or other materials to attract fish to a location.

CLOSED WATERS

A body of water where fishing is prohibited.

DAILY LIMIT

The maximum number or pounds of fish, shellfish, or seaweed of a given species and size which a person may legally keep in a single day.

EMERGENCY RULE (RCW 34.05.350)

An emergency rule is filed by an agency when an agency determines that immediate action is necessary. An emergency rule takes affect upon filing with the code revisor unless a later date is specified.

EQUIPPED WITH A MOTOR

A motor is attached to the floating device, regardless of whether the motor is in the water.

FLY

A lure on which thread, feathers, hackle, or yarn cover a minimum of half of the shank of the hook. Metallic colored tape, tinsel, mylar, or beadeyes may be used as an intergral part of the design of the fly pattern.

FLY FISHING ONLY

In "Fly Fishing Only" waters, an angler may use only the following tackle: up to 2 flies, each with a barbless single hook which measures 1/2" or smaller measured from the point to shank and a conventional fly line (other line may be used for backing or leader if attached to at least 25 feet of fly line). Anglers may not use fixed spool reels, bait, or weight attached to the leader or line.

A fisher with a disability may fish in "Fly Fishing Only" waters with spin casting gear with a casting bubble provided that the fisher has a special use disability permit in his or her possession. All other restrictions listed above still apply.

FOOD FISH

Includes forage fish, halibut, bottomfish, common carp, shad, tuna, mackerel, salmon and sturgeon.

FORAGE FISH

Includes anchovy, sand lance, herring, sardine, and smelt.

FORAGE FISH DIP NET

A section of netting (maximum mesh size is 1/2" stretched mesh) distended by a rigid frame not exceeding 36" across and directly attached to a rigid handle. May only be used for forage fish.

FROZEN

Fish or shellfish that are hard frozen throughout.

FRESH

Fish or shellfish that are refrigerated, iced, salted, or surface glazed.

FRESHWATER AREA

Those waters within any freshwater river, lake, stream or pond. On the bank or within 10 yards of any freshwater river, lake, stream or pond. On or within any boat launch, ramp, or parking facility associated with any freshwater river, lake, stream, or pond.

GAFFING

Attempting to take fish by impaling fish with a hook attached directly to a pole or other

GAME FISH

Includes bass, burbot (freshwater ling), catfish, crappie, grayling, northern pikeminnow, peamouth chub, yellow perch, northern pike, tiger musky, sucker, sunfish, grass carp, trout (including steelhead and kokanee), landlocked chinook, coho and Atlantic salmon, walleye and whitefish.

STATEWIDE GENERAL RULES

Rules that apply to all fishing statewide.

HATCHERY FISH

Means a chinook or coho missing an adipose fin, or steelhead or cutthroat missing an adipose fin or a ventral fin and having a healed scar at the location of the missing fin.

Definitions

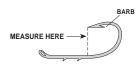
Ноок

BARBLESS

A hook from which all barbs have been deleted when manufactured, filed off, or pinched down.

SINGLE

A hook with a single point.

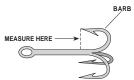


DOUBLE

A hook with two points on a common shank.

TREBLE

A hook with three points on a common shank.



IN THE FIELD OR IN TRANSIT

Anywhere other than at an ordinary residence. Dockside fish cleaning facilities, boat ramps, and cold storage lockers are considered in the field.

INTERNAL COMBUSTION ENGINES PROHIBITED

Means fishing from a floating device equipped with an internal combustion engine is prohibited.

JACK SALMON

Chinook and coho salmon that return at a younger age than most members of their species. For freshwater rules and in Willapa Bay (area 2-1) and Grays Harbor (area 2-2), a jack salmon is a chinook less than 24" in length or a coho less than 20" in length.

JUVENILE ONLY

Waters open for fishing only to youth under 15 years of age.

KOKANEE

Freshwater resident sockeye salmon, also called silver trout. Where the sea-run (sockeye) and the resident (kokanee) forms occur together, refer to the Freshwater Special Rules for the size differences between kokanee and sockeye.

LANDLOCKED SALMON RULES

In waters where landlocked salmon rules apply, salmon are regulated as trout. Seasons, daily limits, and size restriction rules for landlocked salmon are identical to the game fish rules for trout in the same water. The angler's combined catch of salmon and trout applies toward the trout limit. A Catch Record Card is not required to retain salmon in these waters.

LENGTH

The shortest distance between the tip of the nose and the extreme tip of the tail, measured while the fish is laying on its side on a flat surface with its tail in a normal position.



LURE

A manufactured article, complete with hooks, constructed of feathers, hair, fiber, wood, metal, glass, cork, leather, rubber, or plastic which does not use scent and/or flavoring to attract fish.

MARINE AREA

Those waters contained within the boundaries of Washington state, within Puget Sound, Hood Canal, the Strait of Juan de Fuca, the San Juan Islands, the Strait of Georgia, and the Pacific Ocean, including estuaries seaward of the river or stream mouth (see Mouth definition).

MAXIMUM SIZE (MAX. SIZE)

The largest size of fish or shellfish that may be kept. For fish, the maximum size refers to the length.

MINIMUM SIZE (MIN. SIZE)

The smallest size of fish or shellfish that may be kept. For fish, the minimum size refers to the length.

Motors Prohibited

Fishing from a floating device equipped with a motor is prohibited.

Моитн

Unless otherwise defined, the mouth of a stream, river or slough is a line projected between the outermost uplands at the mouth. Outermost uplands are those lands not covered by water during ordinary high water.

NIGHT CLOSURE

Fishing is closed from one hour after official sunset to one hour before official sunrise.

NON-BUOYANT LURE RESTRICTION

When a non-buoyant lure restriction is in effect, anglers fishing with a non-buoyant lure (one that sinks in freshwater) may only use a lure that is equipped with one single hook measuring 3/4" or less from point to shank. The single hook restriction does not apply to a buoyant lure (one that floats in freshwater).

ORDINARY RESIDENCE

A residential dwelling where a person normally lives, with associated features such as address, telephone number, utility account, etc. A motorhome or camper parked at a campsite is not considered to be an ordinary residence.

Possession Limit

The number of daily limits allowed to be kept in the field, or in transit.

Definitions

PROCESSED

Fish or shellfish that have been subjected to heat (including kippering, smoking, canning, and boiling).

PUGET SOUND

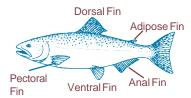
All saltwater areas east of the Bonilla-Tatoosh line, outside the mouth of any river or stream, including the Strait of Juan de Fuca, Georgia Strait, Hood Canal, and all bays and inlets.

QUOTA MANAGEMENT

Salmon, halibut, sturgeon and some shellfish are managed by allocations in many areas. These fisheries close when the allocations have been taken.

RELEASE WILD CHINOOK, COHO, STEELHEAD OR CUTTHROAT

Wild chinook, coho, steelhead or cutthroat may not be kept; only hatchery fish of the designated species may be kept. Hatchery fish are identified by missing adipose or ventral fins and a healed scar in the location of the missing fin. (See Wild Chinook and Coho, and Wild Steelhead and Cutthroat.)



RESIDENT

A person who has lived in Washington at least 90 days preceding license purchase and who does not hold a resident license from any other state.

SALMON

Includes chinook, coho, pink, chum, sockeye and Atlantic salmon.

SFAWFFD

Marine species of algae, such as kelp, rock weed, and sea lettuce.

SELECTIVE GEAR RULES

Only unscented artificial flies or lures with one single barbless hook are allowed. Up to a total of three artificial flies or lures containing single barbless hooks may be used. Bait is prohibited; fish may be released until the daily limit is retained. No one may fish from any floating device equipped with a motor, except where specifically allowed under Special Rules for individual waters. If any fish has swallowed the hook or is hooked in the gill, eye, or tongue, it should be kept if legal to do so.

SHELLFISH

Includes dungeness, red rock, tanner, king and box crab, razor clams, softshell and hardshell clams, oysters, shrimp, sea cucumbers, sea urchins, scallops, goose barnacles, cockles, mussels, squid, octopus and crawfish.

SNAGGING

Attempting to take fish with a hook and line in such a way that the fish does not voluntarily take the hook(s) in its mouth.

SPEAR FISHING

Attempting to take fish by impaling the fish on a shaft, arrow, or other device.

SPECIAL RULES

Are the rule exceptions to the statewide rules as listed in the Freshwater Special Rules, Marine Area additional Rules, and Shellfish/Seaweed Rules.

STATEWIDE FRESHWATER RULES

Rules that are specific to freshwater fishing.

MARINE AREA RULES

Rules that are specific to saltwater fishing.

STATEWIDE FRESHWATER SPECIES RULES

Statewide rules for freshwater game fish and food fish.

STATEWIDE SHELLFISH/ SEAWEED RULES

Rules that are specific to Shellfish and Seaweed harvest.

STEELHEAD

A sea-run rainbow trout over 20" in length.

TROLLING

Fishing from a vessel while in gear making progress under power.

TROUT

When used in the fishing pamphlet, the term trout includes rainbow trout, steelhead, brook, brown, cutthroat, golden, lake and kokanee (silver trout) as well as landlocked chinook, coho, and Atlantic salmon, and grayling.

Unclassified Marine Invertebrates

Marine invertebrates not listed in the shellfish definition, such as snails, nudibranchs, shore crabs, graceful crabs, sand dollars, starfish, white sea cucumbers, limpets, chitons, etc.

WEIGHT

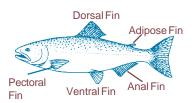
The weight of fish or shellfish before cleaning them and the wet weight for seaweed on which daily and possession pound limits are based.

WILD CHINOOK AND COHO

Wild chinook and coho have intact adipose fins

WILD STEELHEAD AND CUTTHROAT

Wild steelhead and cutthroat have intact adipose and ventral fins.



Statewide General Rules*

Harvest Rules

You May Not:

Fish in closed waters.

Possess fish or shellfish that do not meet the minimum and maximum size limits, weight limits, or sex restrictions, or that are in excess of the daily or possession limit.

Intentionally waste game fish, food fish, or SHELLFISH. This includes mutilating or clipping fins and returning to the water any live fish (such as DOGFISH).

Remove eggs from SALMON or STURGEON without keeping the body of the fish.

Use SALMON, HERRING, or HALIBUT for anything other than human consumption or fishing bait.

Possess or use live fish for game fish bait.

Snag or attempt to snag fish.

Fish for (unless authorized by Special Rules) or harass game fish or food fish within 400 feet downstream of a man-made dam, fish ladder, or other obstruction or in rearing, holding, or passage facilities.

Harvest any part of another person's daily limit, except for persons who possess a designated harvester card.

Continue to fish for SALMON after the adult portion of the daily limit (freshwater) has been retained, or after the daily limit has been retained for marine waters, except that where a saltwater license is valid each fisher aboard a vessel may continue to deploy angling gear or SHELLFISH gear until the daily limit of food fish and SHELLFISH for all licensed and juvenile anglers aboard has been achieved.

Use any type of chemical irritant to harvest fish, SHELLFISH or unclassified marine invertebrates unless a special exception has been made by the Director.

Offer any recreationally caught fish or SHELLFISH for sale or barter.

Buying Treaty Indian Caught Fish

In order to buy, sell or possess STEELHEAD, sea-run CUTTHROAT, or Dolly Varden/bull trout lawfully taken by a treaty Indian, a person must meet the following requirement: The fish must be accompanied by a written statement showing taker's name, address, tribal affiliation, and treaty fish identification card number, number of fish, date and location where taken. This rule does not apply to treaty Indians nor to game fish purchased from a fish buyer licensed by the Department of Fish and Wildlife.

Gear Rules

You May Not:

Use drugs, explosives, or poison that may kill or injure fish and wildlife.

Use more than one line while fishing, except that a second line using forage fish jig gear is lawful while fishing in Marine Areas 5-13.

Fish with a rod not under your immediate control.

Use a net, except to land legally-hooked fish or a dip net for forage fish.

Fish for salmon, sturgeon, octopus or crab in saltwater with underwater spearfishing gear.

Fish for game fish, SALMON, SHAD, STURGEON or SHELLFISH with bow and arrow or spear.

Chum (broadcast feed) to attract game fish unless authorized by Special Rules.

Use a gaff hook, except to land legally hooked HALIBUT, TUNA or DOGFISH shark.

Use a HERRING rake or a SMELT rake.

You are Required to:

Cooperate with data collection or other sampling of food fish, game fish, SHELLFISH or SEAWEED upon request of Department of Fish and Wildlife personnel. This includes relinquishing any part of a SALMON, STEELHEAD, or other species of fish containing coded-wire tags.

Stop at mandatory check stations established by the Department of Fish and Wildlife.

Show fish, SHELLFISH, and SEAWEED in your possession and required licenses, catch record cards, and gear being used upon request of a Fish and Wildlife officer.

Fill out your Catch Record Card immediately upon retaining SALMON, STEELHEAD, HALIBUT, or STURGEON. For Dungeness crab, fill out immediately when fishing from a boat or dock or upon returning to shore when wading or diving.

Landing of Yelloweye and Canary Rockfish

No YELLOWEYE rockfish may be landed into any Washington port, regardless of the area of catch, including Canadian waters and waters off Oregon. A maximum of 1 CANARY rockfish per person may be landed into Areas 1-4, regardless of the area of catch. No CANARY rockfish may be landed into any port in Areas 5-13, regardless of the area of catch.

Possession Rules

You may not fish for or harvest fish or shellfish in an area with catch in your possession that does not meet the rules of that area. You may, however, pass through such an area without stopping to fish.

You may not possess another person's game fish unless it is accompanied by a statement showing the name, address, license number, date, county, and area where it was taken, and the signature of the angler who harvested it.

You may not hold recreationally-caught food fish, game fish, or SHELLFISH in storage by a custom canner, hotel or restaurant, or a cold storage plant without tags listing the name and address of its owner.

Fish or shellfish may be cleaned or portioned while in the field with the following exceptions: It is unlawful for a angler to fail to retain proof of compliance with species, size, number, weight, sex or wild or hatchery origin restriction, if such restrictions apply, until the angler is ashore and has finished fishing for the day.

For all rockfish species and for fish with a length restriction, anglers must retain the fish carcass until coming ashore to comply with the above rule. This does not apply if the catch is in the process of being prepared for immediate consumption. It is unlawful to possess Dolly Varden/Bull trout in the field in such condition that the species and total length cannot be determined.

It is unlawful to possess in the field STURGEON eggs without having retained the intact carcass of the fish from which the eggs were removed.

In Marine Areas 1-6, it is unlawful for any person to possess more than one daily limit of fish or SHELLFISH in fresh form while aboard a vessel.

Fish and Shellfish Caught in Canada


If you are transporting Canadian-caught fish or shellfish into a Washington port, you must possess a Canadian license, and if required, a Canadian catch record. SHELLFISH or food fish other than SALMON taken from Canadian waters must comply with Canadian sport fishing rules. You may not stop to fish in Washington waters if transporting Canadian-caught fish or SHELLFISH that do not meet Washington fishing regulations.

All SALMON caught in Canada and landed at Washington ports must meet the restrictions in place for the port where landed at the time of the landing, including both daily and size limits. If the adjacent waters are closed, no landing of fresh SALMON is allowed. You may not land both a Canadian and a Washington limit of SALMON on the same day (one or the other, but not both).

BROOK TROUT, BULL TROUT OR DOLLY VARDEN?

Why you should care.

Bull trout and Dolly Varden are native to Washington waters and are listed as threatened under the Endangered Species Act. Brook trout are not native to Washington and
can negatively impact bull trout and Dolly Varden. All three species look very much
alike and often live in the same waters. Brook trout may be harvested in most waters,
but bull trout/Dolly Varden harvest is limited to a few select waters (see special rules
for details). Here's how to tell them apart.



The dorsal fin is the Key to telling them apart. If the dorsal fin has black spots or "worm tracks," it's a brook trout. If the dorsal fin is clear or olive colored, with no distinct spots, it's a bull trout or Dolly Varden

So remember, in waters that are closed to harvest of bull trout:

No black, put it back!

Statewide Freshwater Rules

Using Freshwater Rules

Read:

The Statewide Freshwater Rules and Statewide Freshwater Species Rules. Determine seasons and general rules applying to game fish or food fish for which you intend to fish. Remember to check for emergency rules. These changes can be found by contacting the WDFW Fishing Hotline, statewide customer service and are also available on the WDFW website.

2 • • • • • Choose:

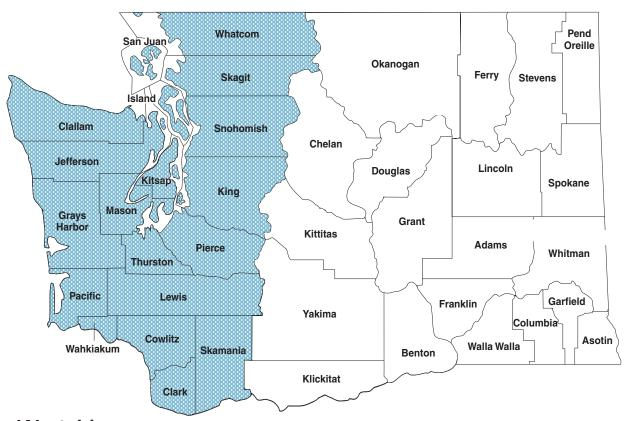
The location you are going to fish and check that area for Special Rule listings. Special Rules are divided into four areas: Westside Rivers, Westside Lakes, Eastside Rivers and Eastside Lakes. RIVERS lists rivers, streams and beaver ponds. LAKES lists lakes, ponds, and reservoirs. For the purposes of this pamphlet, all sections of the COLUMBIA AND SNAKE RIVERS are rivers (not reservoirs) and any special rules that apply are listed in the Eastside Rivers section. See map below for additional infomation.

3 •••••• If your area is listed in a Special Rules section:

Read Special Rules Instructions on bottom of page 20. If your area is NOT listed in the Special Rules (pages 25-87) then all the Statewide Rules apply.

4 • • • • • • • The following terms are used frequently in the Special Rules:

Catch-and-release, Chumming, Daily Limit, Fly Fishing Only, Juvenile Only, Landlocked Salmon Rules, Length, Maximum Size, Minimum Size, Night Closure, Non-Buoyant Lure Restriction, Selective Gear Rules, Release wild Steelhead, Release wild Chinook, Release wild Coho or Release wild Cutthroat. **Definitions can be found on pages 14-16.**



Westside Eastside

Statewide Freshwater Rules

Tackle

Hook and line angling only. Barbed or barbless hooks may be used, and a hook may be single, double, or treble, but not more than one line with up to three hooks per angler may be used.

Single barbless hooks are required in areas designated as "fly fishing only" or "selective gear rules," and while fishing for STURGEON.

All fishing gear must be kept in immediate control and may not be left unattended while fishing. Rodholders may be used but the rod must be easily removed without delay; rod may be left in holder while playing the fish. Downriggers may be used if the line releases from the downrigger while playing and landing the fish.

A club or dipnet may be used to assist landing a legal fish taken by legal gear. A gaff hook may not be used.

It is unlawful to chum or broadcast any substance to attract game fish, unless specifically authorized by the Special Rules.

Where use of bait is prohibited, or where lures or flies are used voluntarily, game fish may be caught and released until the daily limit is retained. If any fish has swallowed the hook or is hooked in the gill, eye, or tongue, it should be kept if legal to do so.

See Shellfish/Seaweed section for CRAWFISH rules.

Seasons

The following rules and seasons apply <u>unless</u> listed otherwise in the Special Rules. Freshwater areas are open 24 hours per day when open.

LAKES, PONDS AND RESERVOIRS are open to fishing for game fish (except Dolly Varden/Bull Trout and grass carp) YEAR-ROUND.

RIVERS, STREAMS AND BEAVER PONDS are open to fishing for GAME FISH (except Dolly Varden/Bull Trout and grass carp) JUNE 1- OCTOBER 31.

ALL FRESHWATER AREAS are CLOSED to fishing for SALMON, Dolly Varden/Bull Trout and GRASS CARP unless listed as open in Special Rules. Fishing for COMMON CARP, STURGEON, SHAD, or SMELT (unless specifically noted in Special Rules) is open only during open game fish or salmon seasons.

Sturgeon

Catch Record Cards are required statewide. Annual STURGEON limit is 10 fish even if the angler holds both a Washington and Oregon license. In Columbia River waters forming the boundary between Washington and Oregon, STURGEON anglers may continue to fish (catch-and-release) after a daily or yearly limit has been retained.

Single barbless hooks and bait are required to fish for STURGEON. In the field, eggs must be retained with intact carcass of fish from which they came. STURGEON fishing is not allowed at night.

Any STURGEON not to be retained must be released immediately. Oversized STURGEON cannot be removed totally or in part from the water.

TAGGED STURGEON: Do not remove tags from fish not of legal size or that will not be retained, but record: tag number and color, date and location of catch, fish length, your name and address. If fish is retained, remove tag and send with above information to WDFW Vancouver office.

Wild STEELHEAD, DOLLY VARDEN/BULL TROUT, and SALMON may only be kept where specifically authorized in the Special Rules.

"Open Listings"

An "open" listing does not authorize anglers to trespass on private property (which often includes the bed of the stream) or reservation lands. Please respect private property and reservation boundaries by contacting the land owner before entering reservation lands or waters.

Special Rules Instructions

The Special Rules (pages 25-87) list freshwater areas where the Statewide Freshwater Rules and the Statewide Freshwater Species Rules have been modified.

Unless listed in the Special Rules, all Statewide Rules remain in effect.

For All Game Fish and SALMON the Special Rules show all of the fishing opportunities for each freshwater area listed.



EULACHON (Columbia River smelt) may not be retained in the Columbia River or its tributaries unless uthorized by emergency rule.

The terms "All Game Fish" and "Other Game Fish" include the Game Fish species on definitions pages, except Dolly Varden/Bull Trout and GRASS CARP.

The term TROUT includes: <u>STEELHEAD</u>, BROWN, CUTTHROAT, RAINBOW, LAKE, GOLDEN and EASTERN BROOK TROUT; GRAYLING; KOKANEE; LANDLOCKED ATLANTIC, COHO, AND CHINOOK SALMON.

County references after lakes or streams are there to make it easier to locate the waters listed, or to differentiate between two places with the same name. They do not mean that the rules apply only to the portion of water in that county.

References in the Special Rules to "motors prohibited" mean fishing from a floating device equipped with a motor is prohibited. "Internal combustion engines prohibited" means fishing from a floating device equipped with an internal combustion engine is prohibited. "Equipped with" means the motor is attached to the floating device, regardless of whether the motor

is in the water.

In the Special Rules, all seasons for named lakes in Grant and Adams counties apply to inlet and outlet streams. In Grant, Adams, Franklin, Okanogan and Douglas counties, you may fish up to the base of all man-made dams or other obstructions (in listed and unlisted areas), except Zosel Dam. Benton County rivers, streams and beaver ponds are open year-round.

Lakes with this icon have lake access areas, which usually, but not always, include a boat ramp.

For SMELT, COMMON CARP, SHAD and STURGEON, the Statewide Freshwater Species Rules apply unless one of these four species is listed in the Special Rules.

Statewide Freshwater Species Rules

Game Fish

Possession Limit for Game Fish is 2 Daily Limits in any form.

SPECIES	ADDITIONAL RULES
BASS (See DOH advisory, page 22)	No min. size. Daily limit 5. Only BASS less than 12" or greater than 17" may be retained. No more than 1 over 17" may be retained. Bass may be caught, retained, and released alive from a livewell until a daily limit is in possession.
TIGER MUSKELLUNGE (MUSKY)	Min. size 36". Daily limit 1.
WALLEYE	Min. size 16". Daily limit 5. No more than 1 over 22" may be retained. WALLEYE may be caught, retained, and released alive from a livewell until daily limit is in possession.
WHITEFISH	No min. size. Daily limit 15.
BURBOT (FRESHWATER LING)	No min. size. Daily limit 5. Set lines with not more than 5 hooks may be used where listed in the Special Rules. Set lines must be clearly identified with the angler's name and address.
CHANNEL CATFISH	No min. size. Daily limit 5.
CRAPPIE, NORTHERN PIKE, NORTHERN PIKEMINNOW, PEAMOUTH CHUB, PERCH, SUCKERS, SUNFISH, CATFISH (except CHANNEL), BULLFROGS	No min. size. No daily limit. BULLFROGS must be taken by angling, hand-dip netting, spearing (gigging) or with bow-and-arrow (no license required).
GRASS CARP	CLOSED.
TROUT: The combined daily limit for combined daily limit, only 2	an angler that fishes in both rivers and lakes on the same day is 5 TROUT. In the TROUT may be from rivers, except as provided for EASTERN BROOK TROUT.
BROWN TROUT CUTTHROAT TROUT RAINBOW TROUT LAKE TROUT GOLDEN TROUT KOKANEE GRAYLING LANDLOCKED ATLANTIC.	In rivers, streams & beaver ponds: Min. size 8". Daily limit 2. When fishing with bait, all TROUT (except STEELHEAD) equal to or greater than the minimum size are counted as part of the daily limit whether kept or released.
CHINOOK, AND COHO SALMON.	In lakes, ponds, & reservoirs: No min. size. Daily limit 5. When fishing with bait, all TROUT (except STEELHEAD) equal to or greater than the minimum size are counted as part of the daily limit whether kept or released.
EASTERN BROOK TROUT	In rivers : No min. size. Daily limit 5. Anglers may keep up to 5 EASTERN BROOK TROUT, but no more than 5 TROUT total, and no more than 2 can be other TROUT species.
STEELHEAD	Min. size 20". Daily limit 2. No more than 2 STEELHEAD may be retained as part of TROUT combined daily limit. Where wild STEELHEAD are listed as open in the Special Rules, no more than 1 wild STEELHEAD may be retained per day. Annual limit 30 STEELHEAD of which no more than 5 may be wild STEELHEAD. STEELHEAD may be caught and released until the daily limit is retained.
DOLLY VARDEN/BULL TROUT	When listed as open under the special rules, count as part of the TROUT combined daily limit for rivers and lakes.

Release of wild STEELHEAD and Dolly Varden/Bull Trout is required year-round in freshwater areas, unless specifically exempted in the Special Rules.

Food Fish

SPECIES	ADDITIONAL RULES/POSSESSION LIMIT
COMMON CARP, SHAD	No min. size. No daily limit. No possession limit. COMMON CARP may also be taken by spear or bow-and-arrow.
SALMON (Anglers may not continue to fish for SALMON after the adult portion of the daily limit has been retained.)	Possession limit - 2 daily limits in fresh form. An additional 40 pounds of SALMON may be possessed in frozen or processed form. ATLANTIC SALMON may be retained during any open trout or salmon fishery. There is no size limit or daily limit for ATLANTIC SALMON.
EULACHON (Columbia River Smelt)	CLOSED - Columbia River and tributaries.
OTHER SMELT and EULACHON outside the Columbia River system	No min. size. Daily limit 10 lbs. all species combined. Note: Daily limit is 10 lbs. in the aggregate with herring, sardines, sandlance and anchovies. Possession limit - 1 daily limit in fresh form. Additional SMELT may be possessed in a frozen or processed form. All SMELT caught must be kept and count toward the daily limit. SMELT may be taken by dip net.
STURGEON See the Special Rules for waters upstream of Bonneville Dam.	Min. size 42". Max. size 60". Daily limit 1. Possession limit - 2 daily limits. Annual limit 10.

Eat Fish? Read This! Advice from the Washington Department of Health on Eating Fish

Statewide Bass Advisory: Women of childbearing age and children under 6 should consume NO more than 2 meals of bass per month. This is based on information from a recent study of 20 lakes and rivers in Washington State. Smallmouth and largemouth bass had elevated levels of mercury in the majority of these lakes and rivers. Although this level of mercury is about half the national average, it is enough to raise a health concern.

Statewide Fish Consumption Advisory for Mercury: Women of childbearing age and children under six should not eat any shark, swordfish, tilefish, king mackerel or either fresh or frozen tuna steak, because of high levels of mercury. Women and children should also limit the amount of canned tuna they eat:

But... Keep Eating Fish! Fish is good for you. It is a great source of low-fat protein. It has been linked to reduced risks of coronary artery disease and high blood pressure. WISELY choose the type of fish and the amount you eat. While eating fish regularly is encouraged by the Department of Health (DOH), certain locally caught fish from some state waterbodies may contain high levels of toxic chemicals. To protect you and your family's health, DOH and county health departments have issued fish consumption advisories for areas and species of concern. For advisories on specific bodies of water in Washington State see the table below:

	Fish Advisory and C	onsumption Recommer	ndation Chart				
Body of Water/Location	Species	Women of child bearing age	Children<6 years	General Population			
Lake Roosevelt/ NE Tri Counties	All Fish	2 meals/month					
Lake Whatcom/ Whatcom Co.	Smallmouth bass Yellow perch	No consumption 1 meal/month	No consumption 1 meal/month	No restriction No restriction			
Budd Inlet/ Thurston Co.	Shellfish	All Gro	ups: No consumption				
Commencement Bay/ Pierce Co.	Bottomfish, shellfish, crab	All Groups: No consumption All Groups: No consumption					
Duwamish River/ King Co.	Shiner perch, flounder, English sole, rockfish Shellfish Crab	All Groups: 1 meal/month NO FISH LIVERS All Groups: 1 meal/month NO FISH LIVERS All Groups: No consumption All Groups: Do not eat the wet gooey insides (hepatopancreas)					
Dyes Inlet/ Bremerton/ Kitsap Co. Eagle Harbor/ Bremerton / Kitsap Co.	Shellfish, bottomfish, crab Shellfish, bottomfish, crab	· · ·					
Indian Island/ Jefferson Co. Manchester State Park/ Kitsap Co.	Shellfish Shellfish	All Gro All Gro	ups: No consumption ups: No consumption				
Puget Sound/ King Co.	Bottomfish, shellfish, crab, seaweed	All Gro All Gro	ups: No consumption ups: No consumption				
Sinclair Inlet/ Bremerton/ Kitsap Co.	Bottomfish, crab, rockfish	h All Groups: No consumption					
Spokane River/ Spokane Co.	Rainbow trout Mountain whitefish Largescale sucker	Above Upriver dam: no consumption; Below dam to 9 mi dam: 1 meal/month Above Upriver dam: no consumption; Below dam to 9 mi dam: 1 meal/ every other month All Groups: 1 meal/ month					
Yakima River/ Yakima Co.	Mountain whitefish, carp, bottomfish, bridgelip sucke	All Gro All Gro	ups: 4 meals/month ups: 4 meals/month				

Note: An adult meal size is 8 ounces; a child's meal is assumed to be smaller, based on body size.

Additional Information: Anglers are encouraged to contact DOH or your local health department for updated advisories, information on health effects, and fish cleaning and cooking methods to reduce exposure to some contaminants. Call DOH toll-free at 877-485-7316 or visit the DOH website at www.doh.wa.gov/fish/.

Department of Health Shellfish/Seaweed Advisory

Shellfish or seaweed may be contaminated from exposure to bacteria, biotoxins, viruses, or chemicals. Consumption of contaminated shellfish or seaweed can pose a health risk to humans. One potential biotoxin is Paralytic Shellfish Poisoning (PSP) also called "red tide." PSP becomes a problem when clams, oysters, scallops, mussels, or other shellfish consume and concentrate a microscopic algae which contains a potentially lethal biotoxin. Symptoms include numbness of the tongue and lips, and tingling in the extremities and fingertips. This may be followed by loss of muscular control and difficulty in breathing. Amnesic Shellfish Poisoning (ASP) results when shellfish concentrate a different biotoxin called domoic acid. Symptoms of ASP include abdominal cramps, diarrhea, vomiting, disorientation, dizziness, and memory loss. If any of these symptoms occur after eating shellfish, get immediate medical attention.

Marine Toxin Levels can change rapidly: Contact the Department of Health Marine Biotoxin Hotline 1-800-562-5632 or check the Internet www.doh.wa.gov/ehp/sf/biotoxin.htm. Do not harvest in areas listed as closed on the Biotoxin Hotline, also avoid taking other shellfish which eat clams (such as moon snails or hairy tritons).

Selected Washington Game Fish



Body color is variable and may be silvery in lakes and reservoirs. It has a red to pink streak on its side and irregular spotting. There are no teeth on the back of the tongue



Cutthroat Trout

Body color is variable. The maxillary (upper jaw bone) usually extends beyond the margin of the eye. The hyoid teeth are behind the tongue. There may be a red or orange slash on the underside of the jaw. Spotting is more closely grouped toward the tail. Sea-run coastal cutthroat return in fall after one year in an estuary.



Golden Trout

Coloration is brilliant and distinct with a green back and gold-toned sides. There are a few spots below mid-point of the body and white tips on the dorsal, anal and pelvic fins. Parr marks show on the side of the body.



Lake Trout (Mackinaw)

Dark gray or gray green above with a light gray to white belly. Colored spots are absent, fins have small white borders, and the tail is forked. It inhabits large, deep lakes.



Kokanee (Silver Trout)

Its back is greenish blue to silver with faint speckling. The sides and belly are silvery with no distinct spotting. When kokanee spawn in fall, their sides turn red to scarlet. The inside of the mouth is white, not black as in some salmon.




Steelhead (Female)

Steelhead are ocean-run rainbow which run in both summer and winter seasons, returning after one to three years at sea.



Brown Trout

This trout's back is brown or olive with large spots. Sides are light brown to yellowish with large dark spots surrounded by halos of blue-gray. The tail has few spots



Brook Trout

Dark green or blue with white belly, its upper body and dorsal fin have wormlike markings. It's sides have yellow and pink spots with blue rings. The lower fins are white-tipped and the tail is square.



Dolly Varden/Bull Trout

This fish is olive green to brown above and on the sides with no wormlike markings. There are cream or crimson spots. The tail is slightly forked. Dolly Varden are a sea-run version, more silvery in color, and spend one year in an estuary. Bull trout are found in Eastern and Western Washington, usually in larger reservoirs.



Whitefish

Coloration is light grayish-blue on black with silvery sides and a dull, whitish belly. It has large scales, and a small mouth without teeth.

Selected Washington Game Fish



Largemouth Bass

This bass is dark green on the back and sides, with a dark, horizontal band along its sides. The belly is white. The large jaw, when closed, extends behind the eye.



Bluegill

The bluegill is olive green to bluish with a blue and orange lower body. It has vertical bars on each side and solid black gill opercular lobes.



Yellow Perch

This perch has a greenish to yellow body, a white belly, and vertical dark crossbars on each side. There are no prominent teeth.



Bullhead

The body is darkish-black to brown. Its head is not as flat as a channel catfish. The cat-like barbels on it's mouth are brown or yellow. The skin has no scales, there are no spots on the side, and the tail is not forked.



Smallmouth Bass

This bass is dark olive to brown on the back, with a white belly. The sides are bronze and have dark vertical bands. The small jaw does not extend behind the eyes.



Walleye

Coloration is black to brown on a whitish background. The lower portion of the tail fin is also whitish. It has a dark spot on the first dorsal fin, but no strong cross bars on the sides. The teeth are elongated.



Crappie

The body is silvery, with dark spots. The fins have dark bands. White crappie may have vertical bars on the sides.



Channel Catfish

The body goes from blackish to silvery to white on the sides. There may be some small irregular spots on the sides. Its skin lacks scales. It has cat-like black barbels on the mouth and jaw, a flat head and forked tail.





WESTERN GOOD FROM





RARE TROOP

Call today
1-800-635-4194
www.nature-discovery.com

More Posters / Prints by Windsor Nature Discovery Warmwater Bass, Saltwater, Hummingbirds & many more.



WATER	SPECIES	SEASON	ADDITIONAL RULES			
			rkers 500' below salmon hatchery upstream to Abernathy Falls.			
from mouth (Hwy. 4 Bridge) to	TROUT	June 1-Aug. 31	Min. size 14". Daily limit 2. CLOSED to fishing for STEELHEAD.			
Apomatry I allo		ŭ	Release wild CUTTHROAT.			
	Other Game Fish TROUT	June 1-Aug. 31 Nov. 1-Mar. 15	Statewide min. size/daily limit. Min. size 14". Daily limit 2. Release wild CUTTHROAT.			
	Other Game Fish	Nov. 1-Mar. 15	Statewide min. size/daily limit.			
ALDER CREEK (Cowlitz Co.)	CLOSED WATER	S				
			ridge at Concrete to fish barrier dam. n-buoyant lure restriction when open.			
	TROUT	Sept. 1-Oct. 31	Min. size 14". Daily limit 2.			
	Dolly Varden/Bull Trout Other Game Fish		Min. size 20". May be retained as part of TROUT daily limit. Statewide min. size/daily limit.			
	SALMON	July 1-July 31	Min. size 12". Daily limit 2 SOCKEYE only.			
BARNABY SLOUGH (Skagit Co.)	CLOSED WATER	S				
BEAR RIVER (Pacific Co.) from	ALL SPECIES - n	ight closure and no	n-buoyant lure restriction and single barbless hooks required			
mouth (Hwy. 101 Bridge) to Lime Quarry Rd. (approximately 2 river	Aug. 16-Nov. 30.	.9.11 0.000.0 0.10 1.10	zasyani iaro roomonon ana omgro zararoso noono roquiroa			
miles)	All Game Fish SALMON	June 1-Mar. 31 Sept. 1-Nov. 30	Catch-and-release.			
	SALIVION	Sept. 1-110V. 30	Min. size 12". Daily limit 6. No more than 2 adults may be retained of which only 1 may be a wild adult COHO. Release adult CHINOOK.			
from Lime Quarry Rd. upstream	ALL SPECIES - n	ight closure and no	n-buoyant lure restriction Aug. 16-Nov. 30.			
	All Game Fish	June 1-Mar. 31	Catch-and-release. Selective gear rules.			
DEAVED ODEEK (T						
BEAVER CREEK (Thurston Co.)		See Black River	(below).			
BEAVER CREEK (Wahkiakum Co.) (tributary to Elochoman River)	CLOSED WATER	S				
BEAVER PONDS in Kitsap Co., and those ponds in Mason Co. on Tahuya	TROUT	Last Sat. in AprOct. 31	No min. size. Daily limit 2.			
Peninsula west of Belfair-Bremerton	Other Game Fish	Last Sat. in AprOct. 31	Statewide min. size/daily limit.			
Hwy. (SR3)						
BERRY CREEK (Lewis Co.) (tributary to Nisqually River)	All Game Fish	June 1-Oct. 31	Statewide min. size/daily limit. Selective gear rules.			
BIG BEAR CREEK (Snohomish/King	CLOSED WATER	S				
Co.) (tributary of Sammamish River)						
BIG BEAVER CREEK (Whatcom Co.)	CLOSED WATER	S - from closed wat	ter markers on Ross Lake upstream 1/4 mile.			
	All Game Fish	July 1-Oct. 31	Catch-and-release. Selective gear rules.			
that aré tributaries to Big Beaver Creek						
BIG BEEF CREEK (Kitsap Co.) from Seabeck Hwy. bridge to Lake	CLOSED WATER	S - within 100 ft. of	the Seabeck Highway NW Big Beef Creek Bridge Aug. 1 -Aug. 31.			
Symington	All Game Fish	June 1-Aug. 31	Statewide min. size/daily limit. CLOSED to fishing for CUTTHROAT.			
BIG QUILCENE RIVER		See Quilcene Riv	ver (page 41)			
BIG RIVER (Clallam Co.)	TROUT	June 1-Feb. 29	Min. size 14". Daily limit 2. 1 wild STEELHEAD per day may be			
•	Other Game Fish		retained Dec. 1-Féb. 29. Statewide min. size/daily limit.			
BLACK RIVER (Thurston Co.) from	TROUT	June 1-Oct. 31	Min. size 14". Daily limit 2. Selective gear rules.			
west of I-5 including Waddell Creek.	Other Game Fish	June 1-Oct. 31	Statewide min. sizé/daily limit. Selective gear rules.			
Mima Creek, Dempsey Creek, Beaver Creek, Salmon Creek and Blooms Ditch						
BLOOMS DITCH	See Black River (above).					
BLUE CREEK (Lewis Co.) mouth to posted sign at cable crossing		S - Feb. 1-Nov. 30. ight closure and no	n-buoyant lure restriction Dec. 1-Jan 31.			
	TROUT	Dec. 1-Jan. 31	Min. size 12". Daily limit 5. No more than 2 over 20" may be			
			retained. Release wild CUTTHROAT and STEELHEAD with missing			
(continued on next page)	Other Game Fish	CLOSED	ngire vondar IIII.			
BLUE CREEK (Lewis Co.) mouth to posted sign at cable crossing	ALL SPECIES - n TROUT	S - Feb. 1-Nov. 30. ight closure and no	·			

WATER	SPECIES	SEASON	ADDITIONAL RULES	
BLUE CREEK (cont.) from posted sign			NDS:III ON I NO I I I	
at cable crossing to posted sign at fence about 40' downstream from rearing pond outlet				
from posted sign at fence to posted sign above rearing pond outlet (including rearing pond outlet)	CLOSED WATER ALL SPECIES - n	S - Feb. 1-Nov. 30. ight closure and no	n-buoyant lure restriction Dec. 1-Jan. 31.	
(moduling realing poils outlet)	TROUT	Dec. 1-Jan. 31	Open only to anglers who permanently use a wheelchair. Min size 12". Daily limit 5. No more than 2 over 20" may be retained. Release wild CUTTHROAT and STEELHEAD with missing right ventral fin.	
	Other Game Fish		vential III.	
from posted sign above rearing pond outlet to Spencer Rd.	CLOSED WATER	S		
BOGACHIEL RIVER (Clallam Co.)	TROUT	June 1-Apr. 30	Min. size 14". Daily limit 2. 1 wild STEELHEAD per day may be	
from mouth to Hwy. 101 Bridge	Other Game Fish	June 1-Apr. 30	retained Dec. 1-Apr. 30. Statewide min. size/daily limit.	
	SALMON	July 1-Aug. 31 Sept. 1-Nov. 30	Min. size 12". Daily limit 6. No more than 2 adults may be retained. Release wild adult CHINOOK and wild adult COHO. Min. size 12". Daily limit 6. No more than 3 adults may be retained. No more than a total of 2 adults may be CHINOOK and wild COHO.	
from Hwy. 101 Bridge to Olympic	ALL SPECIES – s	selective gear rules	Dec.1-Apr. 30.	
National Park boundary	TROUT	June 1-Apr. 30	Min. size 14". Daily Limit 2.	
	Other Game Fish		Statewide min. size/daily limit.	
BOUNDARY CREEK (Clallam Co.) (Lyre River)	CLOSED WATER	CLOSED WATERS		
BOXLEY CREEK (King Co.) (SF Snoqualmie River)	CLOSED WATERS - from mouth to falls (located approximately River Mile 0.9).			
BURLEY CREEK (Kitsap Co.)	TROUT Other Game Fish	June 1-Feb. 29 June 1-Feb. 29	Min. size 14". Daily Limit 2. Statewide min. size/daily limit.	
BUTTER CREEK (Lewis Co.)	TROUT Other Game Fish	June 1-Oct. 31 June 1-Oct. 31	Min. size 10". Daily limit 2. Selective gear rules. Statewide min. size/daily limit. Selective gear rules.	
CALAWAH RIVER (Clallam Co.) from mouth to Hwy. 101 Bridge	TROUT	June 1-Apr. 30	Min. size 14". Daily Limit 2. 1 wild STEELHEAD per day may be retained Dec. 1-Apr. 30.	
modurito riwy. 101 Bhage	Other Game Fish SALMON		Statewide min. size/daily limit. Min. size 12". Daily limit 6. No more than 2 adults may be retained.	
	SALMON	July 1-Aug. 31 Sept. 1-Nov. 30	Release wild adult CHINOOK and wild adult COHO. Min. size 12". Daily limit 6. No more than 3 adults may be retained. No more than a total of 2 adults may be CHINOOK and wild COHO.	
from Hwy. 101 Bridge to forks	ALL SPECIES o	elective gear rules	· · · · · · · · · · · · · · · · · · ·	
, o		Ü		
	Other Game Fish	June 1-Apr. 30 June 1-Apr. 30	Min. size 14". Daily Limit 2. Statewide min. size/daily limit.	
South Fork, from mouth to Olympic National Park boundary	ALL SPECIES - s	elective gear rules	Dec. 1-Feb. 29.	
National Falk boundary	TROUT Other Game Fish	June 1-Feb. 29 June 1-Feb. 29	Min. size 14". Daily Limit 2. Statewide min. size/daily limit.	
CAMPBELL CREEK (Mason Co.)	CLOSED WATERS			
CANYON CREEK (Clark Co.)	TROUT Other Game Fish	June 1-Oct. 31 June 1-Oct. 31	Min. size 8". Daily limit 5. Statewide min. size/daily limit.	
CANYON RIVER (Mason and Grays Harbor Co.)	CLOSED WATERS			
CANYON CREEK (Snohomish Co.) (South Fork Stillaguamish River) mouth to forks	TROUT Other Game Fish	June 1-Feb. 29 June 1-Feb. 29	Min. size 14". Daily limit 2. Statewide min. size/daily limit.	

WATER	SPECIES	SEASON	ADDITIONAL RULES	
CARBON RIVER (Pierce Co.) from			n-buoyant lure restriction and single barbless hooks required	
mouth to Voight Creek	Aug. 1-Nov. 30.			
	TROUT Other Game Fish SALMON	June 1-Mar. 31 June 1-Mar. 31 Sept. 1-Nov. 30	Min. size 14". Daily limit 2. Statewide min. size/daily limit. Min. size 12". Daily limit 6. No more than 4 adults may be retained of which no more than 2 may be adult hatchery CHINOOK. Release wild adult CHINOOK, and CHUM.	
from Voight Creek to Hwy. 162 Bridge	TROUT Other Game Fish TROUT Other Game Fish	Dec. 1-Mar. 31	Min. size 14". Daily limit 2 Statewide min. size/daily limit. Min. size 14". Daily limit 2. Statewide min. size/daily limit.	
CASCADE RIVER (Skagit Co.) from mouth to Rockport-Cascade Road Bridge	TROUT Dolly Varden/bull trout Other Game Fish SALMON	Oct. 1-Feb. 29 Oct. 1-Feb. 29 Oct. 1-Feb. 29 Sept. 16-Nov. 30	Min. size 14". Daily limit 2. Min. size 20". May be retained as part of TROUT daily limit. Statewide min. size/daily limit. Min. size 12". Daily limit 4 hatchery COHO only.	
from Rockport-Cascade Road Bridge upstream	TROUT Dolly Varden/bull trout Other Game Fish	June 1-Feb. 29 June 1-Feb. 29 June 1-Feb. 29	Min. size 14". Daily limit 2. Min. size 20". May be retained as part of TROUT daily limit Statewide min. size/daily limit.	
CEDAR CREEK (Clark Co.) (tributary	CLOSED WATER	S - from the Grist N	Mill Bridge to 100' upstream of the falls.	
of North Fork Lewis) from mouth to Grist Mill Bridge	TROUT Other Game Fish	June 1-Mar. 15 June 1-Mar. 15	Min. size 12". Daily limit 2. Release wild CUTTHROAT. Statewide min. size/daily limit.	
CEDAR CREEK (Jefferson Co.) outside Olympic National Park	TROUT	June 1-Feb. 29	Min. size 14". Daily limit 2. 1 wild STEELHEAD per day may be retained Dec. 1-Feb. 29.	
outside Olympic National Park	Other Game Fish	June 1-Feb. 29	Statewide min. size/daily limit.	
CEDAR RIVER (King Co.) from mouth to Cedar Falls (RM 34)	CLOSED WATER	S		
CHAMBERS CREEK ESTUARY (Pierce Co.) downstream of markers	Marine Area 13 ru	les apply downstrea	am of Burlington Northern Railroad Bridge.	
400' below the Boise-Cascade Dam (near West Tacoma Mill) to Burlington Northern Railroad Bridge	TROUT Other Game Fish SALMON	July 1-Nov. 15 July 1-Nov. 15 July 1-Nov. 15	Min. size 14". Daily limit 2. Statewide min. size/daily limit. Min. size 12". Daily limit 6. No more than 2 adults may be retained. Release wild COHO.	
CHEHALIS RIVER (Grays Harbor Co.) from mouth (Hwy. 101 Bridge in	ALL SPECIES - s	ingle barbless hook	s required Aug. 16-Nov. 30.	
Aberdeen) to Porter Bridge	TROUT Other Game Fish SALMON SALMON SALMON STURGEON	June 1-Apr. 15 June 1-Apr. 15 Apr. 16-July 31 Oct. 1-Nov. 30 Dec. 1-Jan. 31 Year-round	Min. size 14". Daily limit 2. Statewide min. size/daily limit. Min. size 12". Daily limit 6. No more than 2 adults may be retained. Min. size 12". Daily limit 6. No more than 2 adults may be retained. Release adult CHINOOK. Min. size 12". Daily limit 6. No more than 2 adults may be retained of which only 1 may be a wild adult COHO. Release adult CHINOOK. Min. size 42". Max. size 60". Daily limit 1. Fishing for STURGEON allowed 24-hours a day.	
from Porter Bridge to high Bridge	ALL SPECIES - S	ingle harhless hook	s required Aug. 16-Nov. 30.	
on Weyerhauser 1000 line approximately 400 yards downstream of Roger Creek	TROUT Other Game Fish SALMON SALMON SALMON	June 1-Apr. 15	Min. size 14". Daily limit 2. Statewide min. size/daily limit. Min. size 12". Daily limit 6. No more than 2 adults may be retained. Min. size 12". Daily limit 6. No more than 2 adults may be retained. Release adult CHINOOK. Min. size 12". Daily limit 6. No more than 2 adults may be retained. Release adult CHINOOK and wild adult COHO.	
	STURGEON	Year-round	Min. size 42". Max. size 60". Daily limit 1. Fishing for STURGEON allowed 24-hours a day.	
CHEHALIS RIVER, SOUTH FORK (Lewis Co.) from mouth to Hwy. bridge at Boistfort School.	TROUT Other Game Fish	June 1-Apr. 15 June 1-Apr. 15	Min. size 14". Daily limit 2. Statewide min. size/daily limit.	
CHIMACUM CREEK (Jefferson Co.) from mouth to Ness's Corner Rd.	TROUT Other Game Fish	June 1-Aug. 31 June 1-Aug. 31	Min. size 14". Daily limit 2. Statewide min. size/daily limit.	
from Ness's Corner Rd. upstream	TROUT Other Game Fish	June 1-Oct. 31 June 1-Oct. 31	Min. size 14". Daily limit 2. Statewide min. size/daily limit.	

WATER	SPECIES	SEASON	ADDITIONAL RULES		
CISPUS RIVER (Lewis Co.) from mouth (posted markers at the Lewis County PUD kayak launch) upstream to the NORTH FORK	All Game Fish STEELHEAD SALMON	June 1-Oct. 31 Nov. 1-May 31 Year-round	Statewide min. size/daily limit. Release CUTTHROAT. Min. size 20". Daily limit 2 hatchery STEELHEAD only. Min. size 8". Daily limit 6. No more than 2 adults may be retained. Release wild CHINOOK Jan. 1-July 31. Release wild COHO.		
CISPUS RIVER, NORTH FORK (Lewis Co.)	TROUT Other Game Fish	June 1-Oct. 31 June 1-Oct. 31	Min. size 8". Daily limit 2. No more than 1 over 12". Release CUTTHROAT Statewide min. size/daily limit.		
CLALLAM RIVER (Clallam Co.)	TROUT Other Game Fish	June 1-Feb. 29 June 1-Feb. 29	Min. size 14". Daily limit 2. Statewide min. size/daily limit.		
CLEARWATER RIVER (Jefferson Co.) from mouth to Snahapish River	TROUT Other Game Fish SALMON	June 1-Apr. 15 June 1-Apr. 15 Sept. 1-Nov. 30	Min. size 14". Daily limit 2. 1 wild STEELHEAD per day may be retained Dec. 1-Apr. 15. Statewide min. size/daily limit. Min. size 12". Daily limit 6. No more than 2 adults may be retained.		
from Snahapish River upstream	TROUT Other Game Fish	June 1-Oct. 31 June 1-Oct. 31	Min. size 14". Daily limit 2. Statewide min. size/daily limit.		
CLOQUALLUM CREEK (Grays Harbor Co.) from mouth to Hwy. 8 Bridge	TROUT Other Game Fish	June 1-Mar. 31 June 1-Mar. 31	Min. size 14". Daily limit 2. Statewide min. size/daily limit.		
from Hwy. 8 Bridge to the 2nd Bridge on Cloquallum Rd	TROUT Other Game Fish	June 1-Feb. 29 June 1-Feb. 29	Min. size 14". Daily limit 2. Statewide min. size/daily limit.		
CLOUGH CREEK (King Co.) (SF Snoqualmie River)	CLOSED WATER	S			
CLOVER CREEK (Pierce Co.) within boundaries of McChord Air Force Base	TROUT Other Game Fish	June 1-Oct. 31 June 1-Oct. 31	Min. size 12". Daily limit 2. Selective gear rules. Statewide min. size/daily limit. Selective gear rules.		
COAL CREEK (Cowlitz Co.) from mouth to 400' below falls	TROUT Other Game Fish TROUT Other Game Fish	Nov. 1-Feb. 29	Min. size 14". Daily limit 2. Release wild CUTTHROAT. Statewide min. size/daily limit. Min. size 14". Daily limit 2. Release wild CUTTHROAT. Statewide min. size/daily limit.		
COAL CREEK (King Co.) (tributary of Lake Washington)	CLOSED WATERS				
COAL CREEK (King Co.) (near Snoqualmie) from mouth to Hwy. I-90	Juveniles only (u	ınder 15 years old)			
	TROUT Other Game Fish	Last Sat. in AprOct. 31 Last Sat. in AprOct. 31	No min. size. Daily limit 2. Statewide min. size/daily limit.		
COLUMBIA RIVER		See Eastside Riv	ers - Special Rules (page 63)		
CONNELLY CREEK (Lewis Co.) and all tributaries	CLOSED WATER	S - from 400' below	the city of Morton dam upstream.		
COPALIS RIVER (Grays Harbor Co.) from mouth to Carlisle Bridge	TROUT Other Game Fish SALMON	June 1-Feb. 29 June 1-Feb. 29 Sept. 1-Jan. 31	Min. size 14". Daily limit 2. Statewide min. size/daily limit. Min. size 12". Daily limit 6. No more than 2 adults may be retained. Release adult CHINOOK.		
from Carlisle Bridge upstream	TROUT Other Game Fish	June 1-Feb. 29 June 1-Feb. 29	Min. size 14". Daily limit 2. Statewide min. size/daily limit.		
COUGAR CREEK (Cowlitz Co.) (tributary to Yale Reservoir)	All Game Fish	June 1-Aug. 31	Statewide min. size/daily limit.		
COULTER CREEK (Kitsap/Mason Co.)	TROUT Other Game Fish	June 1-Oct. 31 June 1-Oct. 31	Min. size 14". Daily limit 2. Statewide min. size/daily limit.		
COWEEMAN RIVER (Cowlitz Co.) from mouth to Mulholland Creek	TROUT Other Game Fish	June 1-Mar. 15 June 1-Mar. 15	Min. size 12". Daily limit 2. Release wild CUTTHROAT. Statewide min. size/daily limit.		
COWLITZ RIVER (Cowlitz/Lewis Co.) from boundary markers at mouth to barrier dam (continued on next page)	TROUT Other Game Fish TROUT SALMON SALMON	June 1-Mar. 31 June 1-Mar. 31 Apr. 1-May 31 May 1-July 31 Aug. 1-Dec. 31	Min. size 12". Daily limit 5. No more than 2 over 20" may be retained. Release wild CUTTHROAT. Release STEELHEAD with missing right ventral fin. Statewide min. size/daily limit. Min. size 20". Daily limit 2 hatchery STEELHEAD, except release STEELHEAD with missing right ventral fin. Min. size 12". Daily limit 6. No more than 1 adult may be retained. Release wild CHINOOK. Min. size 12". Daily limit 6. No more than 3 adults may be retained, of which no more than 2 may be adult CHINOOK. From Blue Creek to Mill Creek release CHINOOK Oct. 1-Dec 31.		

WATER	SPECIES	SEASON	ADDITIONAL RULES		
COWLITZ RIVER (cont.)	SALMON	Jan. 1-Apr. 30	Min. size 12". Daily limit 6. No more than 2 adults may be retained. Release wild CHINOOK, wild COHO, and CHUM.		
	STURGEON STURGEON EULACHON	May 1-June 30 July 1-Apr. 30 CLOSED	Catch-and-release (See page 64)*. Min. size 42". Max. size 60". Daily limit 1 (See page 64)*.		
	marker on the opp deadline. 2) ALL S boats prohibited a	osite shore. 1) CLC PECIES - night clo	arrier Dam upstream from a line from Mill Creek to a boundary DSED WATERS - from Barrier Dam downstream 400' or the posted sure and non-buoyant lure restriction Apr. 1-Oct. 31. 3) Fishing from g from south side of river is prohibited May 1-June 15. 5) Hours of 00 p.m. daily.		
from posted PUD sign on Peters Road to the mouth of Ohanepecosh & Muddy Fork.	All Game Fish SALMON	Year-round Year-round	Statewide min. size/daily limit. Release CUTTHROAT. Min. size 8". Daily limit 6. No more than 2 adults may be retained. Release wild CHINOOK Jan. 1-July 31. Release wild COHO.		
COWLITZ RIVER (Lewis Co.) Clear Fork and Muddy Fork	All Game Fish	June 1-Oct. 31	Statewide min. size/daily limit. Release CUTTHROAT.		
CRANBERRY CREEK (Mason Co.) from mouth to Lake Limerick.	CLOSED WATER	S			
CURLEY CREEK (Kitsap Co.)	TROUT Other Game Fish	June 1-Feb. 29 June 1-Feb. 29	Min. size 14". Daily limit 2. Statewide min. size/daily limit.		
DAKOTA CREEK (Whatcom Co.) from mouth (line from outermost headland on south bank to house at 1285 Runge Ave., Blaine, WA (1/4 mile downstream of Blaine Rd. Bridge) to Giles Rd. Bridge)	All Game Fish SALMON	June 1-Oct. 31 Oct. 1-Dec. 31	Statewide min. size/daily limit. Min. size 12". Daily limit 2.		
DEEP CREEK (Clallam Co.)	All Game Fish	Dec. 1-Feb. 29	Catch-and-release except up to 2 hatchery STEELHEAD may be retained.		
DEEP RIVER (Wahkiakum Co.) from mouth to town bridge	TROUT Other Game Fish SALMON STURGEON STURGEON STURGEON STURGEON	Year-round Year-round Year-round May 1-July 9 July 10-Sept. 30 Oct. 1-Apr. 30	Min. size 14". Daily limit 2. Release wild CUTTHROAT. Statewide min. size/daily limit. Min. size 12". Daily limit 6. No more than 2 adults may be retained. Release wild CHINOOK, wild COHO, and CHUM Jan. 1-July 31. Min. size 42". Max. size 60". Daily limit 1 (See page 64)*. Catch-and-release (See page 64)*. Min. size 42". Max. size 60". Daily limit 1 (See page 64)*.		
from town bridge upstream	TROUT Other Game Fish STURGEON STURGEON STURGEON	Year-round Year-round May 1-July 9 July 10-Sept. 30 Oct. 1-Apr. 30	Min. size 14". Daily limit 2. Statewide min. size/daily limit. Min. size 42". Max. size 60". Daily limit 1 (See page 64)*. Catch-and-release (See page 64)*. Min. size 42". Max. size 60". Daily limit 1 (See page 64)*.		
DEER CREEK and LITTLE DEER CREEK (Skagit/Snohomish Co.) (tributaries to North Fork Stillaguamish)	CLOSED WATER	S			
DEER CREEK (Mason Co.)	CLOSED WATER	s			
DEMPSEY CREEK		See Black River	(page 25).		
DESCHUTES RIVER (Thurston Co.) downstream of lowest Tumwater Falls fish ladder	CLOSED WATER Capitol Blvd. in Tu		lowest Tumwater Falls fish ladder to the Old Hwy. 99 Bridge on		
from the Old Hwy. 99 Bridge on	ALL SPECIES - n	ALL SPECIES - night closure and non-buoyant lure restriction Aug. 1-Nov. 30.			
Capitol Blvd. in Tumwater upstream to the Henderson Blvd. Bridge near Pioneer Park	TROUT Other Game Fish SALMON	June 1-Mar. 31 June 1-Mar. 31 July 1-Nov. 30	Min. size 14". Daily limit 2. Statewide min. size/daily limit. Min. size 12". Daily limit 6. No more than 2 adults may be retained. Release COHO.		
from the Henderson Blvd. Bridge near Pioneer Park upstream	All Game Fish SALMON	Year-round July 1-Nov. 30	Catch-and-release except up to 2 hatchery STEELHEAD may be retained. Selective gear rules. Min. size 12". Daily limit 6. No more than 2 adults may be retained. Release COHO. Selective gear rules.		

WATER	SPECIES	SEASON	ADDITIONAL RULES
DEWATTO RIVER (Mason Co.) from mouth to Dewatto-Holly Rd bridge		•	s required Sept. 16-Oct. 31.
	All Game Fish	June 1-Feb. 29	Catch and-release. Selective gear rules June 1-Sept. 15 and Nov. 1-Feb. 29.
	SALMON	Sept. 16-Oct. 31	Min. size 12". Daily limit 2 COHO only.
from Dewatto-Holly Rd. Bridge to Bear Creek-Dewatto Rd.	All Game Fish	June 1-Feb. 29	Catch-and-release. Selective gear rules.
from Bear Creek-Dewatto Rd. upstream	All Game Fish	June 1-Oct. 31	Catch-and-release. Selective gear rules.
DICKEY RIVER (Clallam Co.) (and all forks) from mouth to East Fork Dickey	TROUT	June 1-Apr. 30	Min. size 14". Daily limit 2. 1 wild STEELHEAD per day may be retained Dec. 1-Apr. 30.
River including Olympic National Park	Other Game Fish SALMON	June 1-Apr. 30 July 1-Aug. 31	Statewide min. size/daily limit. Min. size 12". Daily limit 6. No more than 2 adults may be retained.
	SALMON	Sept. 1-Nov. 30	Release wild adult CHINOOK and wild adult COHO. Min. size 12". Daily limit 6. No more than 3 adults may be retained. No more than a total of 2 adults may be CHINOOK and wild COHO.
from East Fork Dickey River	TROUT	June 1-Apr. 30	Min. size 14". Daily limit 2. 1 wild STEELHEAD per day may be
upstream (all forks)	Other Game Fish	June 1-Apr. 30	retained Dec. 1-Apr. 30. Statewide min. size/daily limit.
DOSEWALLIPS RIVER (Jefferson Co.)	All Game Fish	June 1-Aug. 31	Catch-and-release except up to 2 hatchery STEELHEAD may be
from mouth to Hwy. 101 Bridge	All Game Fish	Nov. 1-Feb. 29	retained. Catch-and-release except up to 2 hatchery STEELHEAD may be
	SALMON	Nov. 1-Dec. 15	retained. Min. size 12". Daily limit 2 CHUM only.
from Hwy. 101 Bridge to Mason Co.	All Game Fish	June 1-Aug. 31	Catch-and-release except up to 2 hatchery STEELHEAD may be
PUD #1 overhead electrical distribution line	All Game Fish	Nov. 1-Feb. 29	retained. Catch-and-release except up to 2 hatchery STEELHEAD may be retained.
from Mason Co. PUD #1 overhead electrical distribution line to Olympic National Park boundary about 3/4 mile downstream of falls	All Game Fish	June 1-Feb. 29	Catch-and-release except up to 2 hatchery STEELHEAD may be retained.
DUCKABUSH RIVER (Jefferson Co.)	All Game Fish	June 1-Aug. 31	Catch-and-release except up to 2 hatchery STEELHEAD may be
from mouth to Mason Co. PUD #1 overhead electrical distribution line	All Game Fish	Nov. 1-Feb. 29	retained. Catch-and-release except up to 2 hatchery STEELHEAD may be
	SALMON	Nov. 1-Dec. 15	retained. Min. size 12". Daily limit 2 CHUM only.
from Mason Co. PUD #1 overhead electrical distribution line to the Olympic National Park boundary	All Game Fish	June 1-Feb. 29	Catch-and-release except up to 2 hatchery STEELHEAD may be retained.
DUNGENESS RIVER (Clallam Co.) from mouth to hatchery intake pipe at RM 11.3	TROUT Other Game Fish SALMON	Oct. 16-Feb. 29 Oct. 16-Feb. 29 Oct. 16-Dec. 31	Min. size 14". Daily limit 2. Statewide min. size/daily limit. Min. size 12". Daily limit 4 hatchery COHO only.
from the hatchery intake pipe at	CLOSED WATER	S - from the forks a	t Dungeness Forks Campground to Gold Creek.
RM 11.3 to Gold Creek	TROUT Other Game Fish	Oct. 16-Nov. 30 Oct. 16-Feb. 29	Min. size 14". Daily limit 2. Statewide min. size/daily limit.
from Gold Creek upstream	TROUT Other Game Fish	June 1-Oct. 31 June 1-Oct. 31	Min. size 14". Daily limit 2. Statewide min. size/daily limit.
DUWAMISH RIVER		See Green River	(page 32).
EAST TWIN RIVER (Clallam Co.)	TROUT Other Game Fish	June 1-Oct. 31 June 1-Oct. 31	Min. size 14". Daily limit 2. Statewide min. size/daily limit.
ELK RIVER (Grays Harbor Co.) from	ALL SPECIES - s	ingle barbless hook	s required Aug. 16-Nov. 30.
mouth (Hwy. 105 Bridge) to confluence of east and middle branches	TROUT Other Game Fish SALMON	June 1-Feb. 29 June 1-Feb. 29 Oct. 1-Nov. 30	Min. size 14". Daily limit 2. Statewide min. size/daily limit. Min. size 12". Daily limit 6. No more than 2 adults may be retained. Release adult CHINOOK.
from confluence of east and middle branches upstream	TROUT Other Game Fish	June 1-Feb. 29 June 1-Feb. 29	Min. size 14". Daily limit 2. Statewide min. size/daily limit.

WATER	SPECIES	SEASON	ADDITIONAL RULES	
	CLOSED WATERS - from WDFW temporary rack downstream to Foster (Risk) Rd. Bridge while rack is installed in river; from a point 50' above to 100' below the outlet pipes from the most downstream Elochoman Hatchery rearing pond and extending 30' out from the south bank of the river; from 100' above the upper hatchery rack downstream to the Elochoman Hatchery Bridge located 400' below the upper hatchery rack; from West Fork upstream. ALL SPECIES - night closure and non-buoyant lure restriction and line and weight and lure or bait must be moving (not stationary) Sept. 1-Oct. 31.			
	TROUT Other Game Fish SALMON	June 1-Mar. 15	Min. size 14". Daily limit 2. Release wild CUTTHROAT. Statewide min. size/daily limit. Min. size 12". Daily limit 6. No more than 2 adults may be retained. Release CHINOOK upstream of Hwy. 4 Bridge Oct. 1-Dec. 31. Release wild COHO, and CHUM.	
ELWHA RIVER (Clallam Co.) from	CLOSED WATER	S - from approximat	ely 50 yards upstream to 50 yards downstream of Elwha Tribal	
mouth to marker at outfall of WDFW rearing channel (about RM 3.2)	Hatchery outfall as	posted.	ting device prohibited.	
	TROUT Other Game Fish SALMON	Oct. 1-Feb. 29 Oct. 1-Feb. 29 Oct. 1-Nov. 15	Min. size 14". Daily limit 2. Statewide min. size/daily limit. Min. size 12". Daily limit 6 COHO only. No more than 4 adults may be retained.	
from marker at outfall of WDFW rearing channel (about RM 3.2) to			stream of the south spillway on Aldwell Lake Dam to Aldwell Dam. ting device prohibited.	
Aldwell Lake Dam	TROUT Other Game Fish SALMON	June 1-Feb. 29	Min. size 14". Daily limit 2. Statewide min. size/daily limit. Min. size 12". Daily limit 6 COHO only. No more than 4 adults may be retained.	
from Lake Aldwell upstream including all tributaries except Indian Creek up to the Olympic National Park boundary	TROUT Other Game Fish	June 1-Oct. 31 June 1-Oct. 31	Min. size 12". Daily limit 2. Selective gear rules. Statewide min. size/daily limit. Selective gear rules.	
FISHER SLOUGH (Skagit Co.) from mouth to Hwy. 530 Bridge	TROUT Other Game Fish	Year-round Year-round	Min. size 14". Daily limit 2. Statewide min. size/daily limit.	
from Hwy. 530 Bridge upstream	TROUT Other Game Fish	June 1-Oct. 31 June 1-Oct. 31	Min. size 14". Daily limit 2. Statewide min. size/daily limit.	
FISHTRAP CREEK (Whatcom Co.) from Koh Rd. to Bender Rd.	Juveniles only (u	ınder 15 years old)		
nom Nom Nu. to Bender Nu.	All Game Fish	June 1-Oct. 31	Statewide min. size/daily limit.	
GERMANY CREEK (Cowlitz Co.) from mouth to end of Germany Creek Rd. (approximately 5 miles)	TROUT Other Game Fish TROUT Other Game Fish	Nov. 1-Mar. 15	Min. size 14". Daily limit 2. Release wild CUTTHROAT. CLOSED to fishing for STEELHEAD June 1-Aug. 31. Statewide min. size/daily limit. Min. size 14". Daily limit 2. Release wild CUTTHROAT. Statewide min. size/daily limit.	
GOBAR CREEK (Cowlitz Co.) (tributary to Kalama River)	TROUT Other Game Fish	June 1-Mar. 15 June 1-Mar. 15	Min. size 12". Daily limit 2. Release wild CUTTHROAT. Release STEELHEAD. Statewide min. size/daily limit.	
GOLDSBOROUGH CREEK (Mason Co.)	TROUT Other Game Fish	June 1-Oct. 31 June 1-Oct. 31	Min. size 14". Daily limit 2. Statewide min. size/daily limit.	
GOODMAN CREEK (Jefferson Co.) outside Olympic National Park	TROUT Other Game Fish	June 1-Feb. 29 June 1-Feb. 29	Min. size 14". Daily limit 2. 1 wild STEELHEAD per day may be retained Dec. 1-Feb. 29. Statewide min. size/daily limit.	
GORST CREEK (Kitsap Co.)	CLOSED WATER	S - from lower bridg	ge on the Old Belfair Hwy. upstream (including tributaries).	
	TROUT Other Game Fish	June 1-Oct. 31 June 1-Oct. 31	Min. size 14". Daily limit 2. Statewide min. size/daily limit.	
GOSNELL CREEK (Mason Co.) (tributary to Lake Isabella) and all tributaries	TROUT Other Game Fish	June 1-Oct. 31 June 1-Oct. 31	Min. size 14". Daily limit 2. Statewide min. size/daily limit.	
GRAYS RIVER (Wahkiakum Co.) from mouth to Hwy. 4 Bridge		ight closure and nor ng (not stationary) S	n-buoyant lure restriction Sept. 1-Oct. 15. Line and weight and lure or ept. 1-Oct. 15.	
	STEELHEAD SALMON	Sept. 1-Oct. 15 Nov. 15-Mar. 15 Sept. 1-Oct. 15	Min. size 20". Daily limit 2 hatchery STEELHEAD only. Min. size 20". Daily limit 2 hatchery STEELHEAD only. Min. size 12". Daily limit 6. No more than 2 adults may be retained.	
(continued on next page)	EULACHON	CLOSED	Min. size 12". Daily limit 6. No more than 2 adults may be retained. Release CHINOOK, wild COHO, and CHUM.	

WATER	SPECIES	SEASON	ADDITIONAL RULES	
GRAYS RIVER (cont.) from Hwy. 4	ALL SPECIES - n	ight closure and non	-buoyant lure restriction Sept. 1-Oct. 15. Line and weight and lure or	
Bridge to South Fork	bait must be moving (not stationary) Sept. 1-Oct. 15.			
	STEELHEAD	Sept. 1-Oct. 15 Dec. 15-Mar. 15	Min. size 20". Daily limit 2 hatchery STEELHEAD only. Min. size 20". Daily limit 2 hatchery STEELHEAD only.	
	SALMON	Sept. 1-Oct. 15	Min. size 12". Dailý limit 6. No more than 2 adults may be retained. Release CHINOOK, wild COHO, and CHUM.	
GRAYS RIVER, EAST FORK (Wahkiakum Co.)	TROUT	June 1-Oct. 31	Min. size 14". Daily limit 2. Release CUTTHROAT. Selective gear rules.	
,	Other Game Fish		Statewide min. size/daily limit. Selective gear rules.	
GRAYS RIVER, WEST FORK (Wahkiakum Co.) mouth to hatchery intake/ footbridge	All Game Fish STEELHEAD	June 1-Aug. 31 Dec. 15-Mar. 15	Statewide min. size/daily limit. Min. size 20". Daily limit 2 hatchery STEELHEAD only.	
GRAY WOLF RIVER (Clallam Co.) from mouth at Dungeness Forks Campground to bridge at RM 1	CLOSED WATER	S		
from bridge at RM 1 upstream to the Olympic National Park boundary	TROUT Other Game Fish	June 1-Oct. 31 June 1-Oct. 31	Min. size 14". Daily limit 2. Selective gear rules. Statewide min. size/daily limit. Selective gear rules.	
GREEN RIVER (Cowlitz Co.)	and above the sal water intake at the	mon hatchery rack (e upper end of the h ight closure and no	d from 2800 Bridge upstream; from 400' or posted markers below (when installed in the river), and from 400' below to 400' above the atchery from Sept. 1-Nov. 30. n-buoyant lure restriction from mouth to 400' below salmon hatchery	
	STEELHEAD	Apr. 1-Nov. 30	Min. size 20". Daily limit 2 hatchery STEELHEAD only. Open from mouth to 400' feet below water intake at upper end of the hatchery	
	SALMON	Apr. 1-July 31	through May 31. Min. size 12". Daily limit 6. No more than 2 adults. Open from mouth to 400' feet below water intake at upper end of the hatchery through	
	SALMON	Aug. 1-Nov. 30	May 31. Release wild CHINOOK. Min. size 12". Daily limit 6. No more than 3 adults may be retained, of which no more than 2 may be adult CHINOOK. Release wild COHO, and CHUM. Release CHINOOK Oct. 1-Nov. 30.	
GREEN (DUWAMISH) RIVER (King Co.) from mouth (First Ave. South Bridge) to SW 43rd St./S 180th St.	ALL SPECIES - n floating device pro	ight closure and nor hibited Nov. 1-Feb.	n-buoyant lure restriction Sept. 16-Nov. 30. Fishing from any 29.	
Bridge	TROUT	June 1-July 31	Min. size 14". Daily limit 2. 1 wild STEELHEAD per day may be retained when open July 1-Nov. 30.	
	Other Game Fish TROUT	June 1-July 31 Sept. 16-Feb. 29	Statewide min. size/daily limit. Min. size 14". Daily limit 2. 1 wild STEELHEAD per day may be retained when open July 1-Nov. 30.	
	Other Game Fish SALMON	Sept. 16-Feb. 29 Sept. 16-Dec. 31	Statewide min. size/daily limit. Min. size 12". Daily limit 6. No more than 2 adults may be retained. Release CHINOOK.	
from SW 43rd St./S 180th St. Bridge to S. 277th Bridge in Auburn	ALL SPECIES - n device prohibited		n-buoyant lure restriction Oct. 1-Nov. 30. Fishing from any floating	
	TROUT	June 1-July 31	Min. size 14". Daily limit 2. 1 wild STEELHEAD per day may be retained when open July 1-Nov. 30.	
	Other Game Fish TROUT	June 1-July 31 Oct. 1-Feb. 29	Statewide min. size/daily limit. Min. size 14". Daily limit 2. 1 wild STEELHEAD per day may be retained when open July 1-Nov. 30.	
	Other Game Fish SALMON	Oct. 1-Feb. 29 Oct. 1-Dec. 31	Statewide min. size/daily limit. Min. size 12". Daily limit 6. No more than 2 adults may be retained. Release CHINOOK.	
from the S 277th Bridge to Auburn- Black Diamond Road Bridge	ALL SPECIES - n floating device pro	ight closure and nor hibited Nov. 1-Mar.	n-buoyant lure restriction Oct. 16-Nov. 30. Fishing from any 15.	
	TROUT	June 1-July 31	Min. size 14". Daily limit 2. 1 wild STEELHEAD per day may be	
	Other Game Fish TROUT	June 1-July 31 Oct. 16-Mar. 15	retained when open July 1-Nov. 30. Statewide min. size/daily limit. Min. size 14" Daily limit 2. 1 wild STEELHEAD per day may be retained when open July 1-Nov. 30.	
	Other Game Fish SALMON	Oct. 16-Mar. 15 Oct. 16-Dec. 31	Statewide min. size/daily limit. Min. size 12". Daily limit 6. No more than 2 adults may be retained. Release CHINOOK.	
(continued on next page)				

WATER	SPECIES	SEASON	ADDITIONAL RULES
GREEN (DUWAMISH) RIVER (cont.) from the Auburn-Black Diamond Road Bridge to the Tacoma Headworks Dam	(Crisp) Creek.		e Palmer Ponds outlet rack and within 150' of the mouth of Keta n-buoyant lure restriction Aug. 1-Nov. 30.
	TROUT	June 1-Mar. 15	Min. size 14". Daily limit 2. 1 wild STEELHEAD per day may be
	Other Game Fish		retained July 1-Nov. 30. Statewide min. size/daily limit.
	SALMON	Nov. 1-Dec. 31	Min. size 12". Daily limit 2 CHUM only.
GREENWATER RIVER (King Co.) from mouth to Greenwater Lakes	TROUT Other Game Fish	June 1-Oct. 31 June 1-Oct. 31	Min. size 12". Daily limit 2. Selective gear rules. Statewide min. size/daily limit. Selective gear rules.
HAMILTON CREEK (Skamania Co.)	CLOSED WATER	S - all tributaries do	wnstream of the Hwy. 14 Bridge.
	TROUT Other Game Fish	June 1-Oct. 31 June 1-Oct. 31	Min. size 12". Daily limit 2. Release wild CUTTHROAT. Statewide min. size/daily limit.
HAMMA HAMMA RIVER (Mason Co.) from mouth to 400' below falls	All Game Fish All Game Fish	June 1-Aug. 31 Nov. 1-Feb. 29	Catch-and-release. Selective gear rules. Catch-and-release. Selective gear rules.
HAMMERSLEY INLET (Mason Co.) freshwater tributaries (See also Oakland Bay.) (page 40)	CLOSED WATER	S - freshwater tribut	taries, except Mill Creek.
HARVEY CREEK (Snohomish Co.)	CLOSED WATER	S	
HOH RIVER (Jefferson Co.) from mouth to Dept. of Natural Resources	TROUT	May 16-May 31	Open Wednesdays through Sundays only. Catch-and-release except up to 2 hatchery STEELHEAD may be retained.
Oxbow Campground boat launch	TROUT	June 1-Apr. 15	Min. size 14". Daily limit 2. 1 wild STEELHEAD per day may be retained Dec. 1-Apr. 15.
	Other Game Fish SALMON	June 1-Apr. 15 May 16-Aug. 31	Statewide min. size/daily limit. Open Wednesdays through Sundays only. Min. size 12". Daily limit
	SALMON	Sept. 1-Nov. 30	6. No more than 1 adult may be retained. Min. size 12". Daily limit 6. No more than 2 adults may be retained.
from Dept. of Natural Resources	TROUT	May 16-May 31	Open Wednesdays through Sundays only. Catch-and-release
Oxbow Campground boat launch to Willoughby Creek	TROUT	June 1-Apr. 15	except up to 2 hatchery STEELHEAD may be retained. Min. size 14". Daily limit 2. Selective gear rules Dec. 1-Apr. 15.
······ougy e. ee.	Other Game Fish SALMON		Statewide min. size/daily limit. Selective gear rules Dec. 1-Apr. 15. Open Wednesdays through Sundays only. Min. size 12". Daily limit
	SALMON	Sept. 1-Nov. 30	6. No more than 1 adult may be retained. Min. size 12". Daily limit 6. No more than 2 adults may be retained.
from Willoughby Creek to Morgans	ALL SPECIES - s	elective gear rules	June 1-Oct. 15 and Dec. 1-Apr. 15.
Crossing boat launch site	TROUT	June 1-Apr. 15 June 1-Apr. 15	Min. size 14". Daily limit 2.
	Other Game Fish SALMON	Oct. 16-Nov. 30	Statewide min. size/daily limit. Min. size 12". Daily limit 6. No more than 2 adults may be retained.
from Morgans Crossing boat	TROUT	June 1-Apr. 15	Min. size 14". Daily limit 2. Selective gear rules.
launch site to Olympic National Park boundary below mouth of	Other Game Fish	June 1-Apr. 15	Statewide min. sizé/daily limit. Selective gear rules.
South Fork Hoh			
HOH RIVER, SOUTH FORK (Jefferson Co.) from mouth to Olympic National	TROUT Other Game Fish	June 1-Apr. 15 June 1-Apr. 15	Min. size 14". Daily limit 2. Selective gear rules. Statewide min. size/daily limit. Selective gear rules.
Park boundary			
HOKO RIVER (Clallam Co.) from mouth to cement bridge on Lake	ALL SPECIES - fl	y fishing only Sept.	1-Oct 31.
Ozette Hwy. (upper Hoko Bridge)	TROUT	June 1-Mar. 15	Min. size 14". Daily limit 2. 1 wild STEELHEAD per day may be retained Dec. 1-Mar.15.
	Other Game Fish	June 1-Mar. 15	Statewide min. size/daily limit.
from upper Hoko Bridge to Ellis Creek Bridge (River Mile 18.5)	TROUT Other Game Fish	June 1-Mar. 31 June 1-Mar. 31	Catch-and-release. Fly fishing only. Statewide min. size/daily limit.
HOQUIAM RIVER (Grays Harbor Co.) (and all forks except East Fork) from	ALL SPECIES - s	ingle barbless hook	s required Aug. 16-Nov. 30.
mouth (Hwy. 101) to bridge on Dekay	TROUT Other Game Fish	June 1-Mar. 31 June 1-Mar. 31	Min. size 14". Daily limit 2.
Rd. (west fork)	SALMON	Oct. 1-Nov. 30	Statewide min. size/daily limit. Min. size 12". Daily limit 6. No more than 2 adults may be retained. Release adult CHINOOK.
from Dekay Rd. Bridge upstream	TROUT	June 1-Mar. 31	Min. size 14". Daily limit 2.
	Other Game Fish	June 1-Mar. 31	Statewide min. size/daily limit.

WATER	SPECIES	SEASON	ADDITIONAL RULES		
HOQUIAM RIVER, EAST FORK			s required Aug. 16-Nov. 30.		
(Grays Harbor Co.) from mouth to abandoned flat car bridge downstream of mouth of Berryman Creek	TROUT Other Game Fish SALMON	June 1-Mar. 31 June 1-Mar. 31 Oct. 1-Nov. 30	Min. size 14". Daily limit 2. Statewide min. size/daily limit. Min. size 12". Daily limit 6. No more than 2 adults may be retained. Release adult CHINOOK.		
from abandoned flat car bridge below mouth of Berryman Creek upstream	TROUT Other Game Fish	June 1-Mar. 31 June 1-Mar. 31	Min. size 14". Daily limit 2. Statewide min. size/daily limit.		
HUMPTULIPS RIVER (Grays Harbor Co.) from mouth (Jessie Slough) to	ALL SPECIES - night closure and single barbless hooks required Aug. 16-Nov. 30.				
Hwy. 101 Bridge	TROUT Other Game Fish SALMON SALMON	June 1-Feb. 29 June 1-Feb. 29 Oct. 16-Oct. 31 Nov. 1-Jan. 31	Min. size 14". Daily limit 2. Statewide min. size/daily limit. Min. size 12". Daily limit 6. No more than 2 adults may be retained of which only 1 may be an adult CHINOOK. Release wild adult COHO. Min. size 12". Daily limit 6. No more than 2 adults may be retained. Release adult CHINOOK and wild adult COHO.		
from Hwy. 101 Bridge to confluence	ALL SPECIES - n	ight closure and sin	gle barbless hooks required Aug. 16-Nov. 30.		
of EAST and WEST FORKS	TROUT Other Game Fish	June 1-Mar. 31 June 1-Mar. 31	Min. size 14". Daily limit 2. Statewide min. size/daily limit.		
EAST FORK, from mouth to concrete bridge on Forest Service	ALL SPECIES - n	ight closure and no	n-buoyant lure restriction Aug. 16-Nov. 30.		
Rd. between Humptulips Guard Station and Grisdale	TROUT Other Game Fish	June 1-Oct. 31 June 1-Oct. 31	Min. size 14". Daily limit 2. Statewide min. size/daily limit.		
WEST FORK, from mouth to Donkey Creek	ALL SPECIES - n	ight closure and no	n-buoyant lure restriction Aug. 16-Nov. 30.		
Dollney Greek	TROUT Other Game Fish	June 1-Feb. 29 June 1-Feb. 29	Min. size 14". Daily limit 2. Statewide min. size/daily limit.		
INDIAN CREEK (Clallam Co.) (tributary to Elwha River) from mouth to first Hwy. 101 crossing	TROUT Other Game Fish	June 1-Oct. 31 June 1-Oct. 31	Min. size 12". Daily limit 2. Selective gear rules. Statewide min. size/daily limit. Selective gear rules.		
ISSAQUAH CREEK (King Co.)	CLOSED WATER	S			
JIMMY-COME-LATELY CREEK (Clallam Co.)	TROUT Other Game Fish	June 1-Aug. 31 June 1-Aug. 31	Min. size 14". Daily limit 2. Statewide min. size/daily limit.		
JOE CREEK (Grays Harbor Co.) (Pacific Beach) from State Hwy. 109	ALL SPECIES - single barbless hooks required Aug. 16-Nov. 30.				
Bridge to Ocean Beach Rd. Bridge	TROUT All Game Fish SALMON	June 1-Nov. 30 June 1-Nov. 30 Sept. 1-Nov. 30	Min. size 14". Daily limit 2. Statewide min. size/daily limit. Min. size 12". Daily limit 6. No more than 2 adults may be retained. Release adult CHINOOK.		
JOHNS CREEK (Mason Co.)	CLOSED WATER	S			
JOHNS RIVER (Grays Harbor Co.)	ALL SPECIES - s	ingle barbless hook	s required Aug. 16-Nov. 30.		
from mouth (Hwy. 105 Bridge) to Ballon Creek	TROUT Other Game Fish SALMON	June 1-Feb. 29 June 1-Feb. 29 Oct. 1-Nov. 30	Min. size 14". Daily limit 2. Statewide min. size/daily limit. Min. size 12". Daily limit 6. No more than 2 adults may be retained. Release adult CHINOOK.		
from Ballon Creek upstream (including North and South Forks)	CLOSED WATERS				
JOHNSON CREEK (Lewis Co.) (tributary to Cowlitz River)	TROUT Other Game Fish	June 1-Oct. 31 June 1-Oct. 31	Min. size 10" Daily limit 2. Selective gear rules. Statewide min. size/daily limit. Selective gear rules.		
JOHNSON CREEK (Whatcom Co.) from NP Railroad tracks to Lawson St.	Juveniles only (u	ınder 15 years old)			
footbridge in Sumas	All Game Fish	June 1-Oct. 31	Statewide min. size/daily limit.		
KALALOCH CREEK, (Jefferson Co.)	CLOSED WATER	S - section posted a	as Olympic National Park water supply.		
outside Olympic National Park	TROUT Other Game Fish	June 1-Feb. 29 June 1-Feb. 29	Min. size 14". Daily limit 2. 1 wild STEELHEAD per day may be retained Dec. 1-Feb. 29. Statewide min. size/daily limit.		

WATER	SPECIES	SEASON	ADDITIONAL RULES
KALAMA RIVER (Cowlitz Co.) from boundary markers at the mouth to 1000' above fishway at upper salmon hatchery	CLOSED WATER: above the tempora installed in the rive ALL SPECIES - li rack Sept. 1-Oct. 3 Sept. 1-Oct. 31. F	S - from 1000' below ry rack downstream r below Modrow Brine and weight and I 31. Night closure an ly fishing only from thery Sept. 1-Oct. 3	v fishway to 1000' above fishway at upper salmon hatchery; from 200' to a set of markers 1500' below the temporary rack while rack is
	TROUT SALMON EULACHON	Year-round Year-round	Min. size 20". Daily limit 2. Release wild CUTTHROAT. Min. size 12". Daily limit 6. No more than 2 adults may be retained. Release wild COHO. Release CHUM. Release wild CHINOOK Jan. 1-July 31. Upstream of the natural gas pipeline crossing, release CHINOOK Oct. 1-Dec. 31.
from 4000l oh ove fieldere et varion			de vice a consiste and with an above modelli to d
from 1000' above fishway at upper salmon hatchery upstream to			devices equipped with motors prohibited.
Summers Creek	TROUT Other Game Fish	Year-round Year-round	Min. size 14". Daily limit 2. Release wild CUTTHROAT. Release all STEELHEAD in mainstem and tributaries. Selective gear rules. Statewide min. size/daily limit. Selective gear rules.
from Summers Creek upstream to Kalama Falls			about 1 mile above gate at end of county road) to Kalama Falls. ng from floating devices equipped with motors prohibited.
	TROUT Other Game Fish	June 1-Mar. 31 June 1-Mar. 31	Min. size 14". Daily limit 2. Release wild CUTTHROAT. Release all STEELHEAD in mainstem and tributaries. Statewide min. size/daily limit.
KELSEY CREEK (King Co.) (tributary of Lk. Washington)	CLOSED WATER	S	
	ALL SPECIES - n	ight closure and no	n-buoyant lure restriction Oct. 1-Dec. 31.
mouth (500 yards east of the north- bound Hwy. 101 Bridge) to northbound Hwy. 101 Bridge	TROUT Other Game Fish SALMON	June 1-Feb. 29 June 1-Feb. 29 Oct. 1-Nov. 30	Min. size 14". Daily limit 2. Statewide min. size/daily limit. Min. size 12". Daily limit 6. No more than 2 adults may be retained. Release COHO. Barbless hooks required.
from the northbound Hwy. 101 Bridge to falls		S - from falls downs ight closure and nor	stream 400'. n-buoyant lure restriction Oct. 1-Dec. 31.
	TROUT Other Game Fish	June 1-Feb. 29 June 1-Feb. 29	Min. size 14". Daily limit 2. Statewide min. size/daily limit.
KIMBALL CREEK (King Co.) (near Snogualmie)	Juveniles only (u	nder 15 years old)	
onoqualinio,	TROUT Other Game Fish	Last Sat. in AprOct. 31 Last Sat. in AprOct. 31	No min. size. Daily limit 2. Statewide min. size/daily limit.
LACAMAS CREEK (Clark Co.)	Lawful to fish upst	ream to the base of	Lacamas Lake Dam.
	All Game Fish	June 1-Oct. 31	Statewide min. size/daily limit.
LACAMAS CREEK (Lewis Co.) (tributary to Cowlitz River)	TROUT Other Game Fish	June 1-Feb. 29 June 1-Feb. 29	Min. size 14". Daily limit 2. Release CUTTHROAT. Statewide min. size/daily limit.
LEWIS RIVER (Clark Co.) from boundary markers at mouth to mouth of EAST FORK.	TROUT Other Game Fish SALMON SALMON SALMON STURGEON STURGEON EULACHON	Year-round Year-round May 1-July 31 Aug. 1-Dec. 31 Jan. 1-Apr. 30 May 1-June 30 July 1-Apr. 30 CLOSED	Min. size 12". Daily limit 2. Release wild CUTTHROAT. Statewide min. size/daily limit. Min. size 12". Daily limit 6. No more than 1 adult may be retained. Release wild CHINOOK. Min. size 12". Daily limit 6. No more than 3 adults may be retained of which no more than 2 may be adult CHINOOK. Release wild COHO, and CHUM. Min. size 12". Daily limit 6. No more than 2 adults. Release CHUM, wild COHO and wild CHINOOK. Catch-and-release (See page 64)*. Min. size 42". Max. size 60". Daily limit 1 (See page 64)*.
LEWIS RIVER, EAST FORK (South) (Clark/Skamania Co.) from mouth to top boat ramp at Lewisville Park (continued on next page)	TROUT Other Game Fish STEELHEAD	June 1-Mar. 15 June 1- Mar 15 April 16-May 31	Catch-and-release except up to 2 hatchery STEELHEAD may be retained. Statewide min. size/daily limit. Min. size 20". Daily limit 2 hatchery STEELHEAD only. Selective gear rules.

WATER	SPECIES	SEASON	ADDITIONAL RULES	
LEWIS RIVER, EAST FORK (South) (cont.) from top boat ramp at Lewisville Park upstream	CLOSED WATERS - from posted markers at the lower end of Big Eddy to 100' upstream of Lucia Fa CLOSED WATERS - from 400' downstream to 400' upstream of Molton Falls. CLOSED WATERS - from 400' downstream of Horseshoe Falls upstream including all tributaries a Horseshoe Falls.			
	TROUT Other Game Fish	June 1-Mar. 15 June 1- Mar 15	Catch-and-release except up to 2 hatchery STEELHEAD may be retained. Statewide min. size/daily limit.	
LEWIS RIVER, NORTH FORK (Clark/	CLOSED WATER	S - shoreward of ca	able buoy and corkline at outlet of Lewis River Salmon Hatchery fish	
Skamania Co.) from mouth to Còlvin Creek	ladder. ALL SPECIES - n	ight closure and no	n-buoyant lure restriction Apr. 1-Oct. 31 upstream of Johnson Creek. ted from Johnson Creek to Colvin Creek May 1-July 31.	
	TROUT Other Game Fish SALMON	Year-round Year-round May 1-July 31	Min. size 20". Daily limit 2. Release wild CUTTHROAT. Statewide min. size/daily limit. Min. size 12". Daily limit 6. No more than 1 adult. Release wild CHINOOK.	
	SALMON	Aug. 1-Dec. 31	Min. size 12". Daily limit 6. No more than 3 adults may be retained of which no more than 2 may be adult CHINOOK. Release wild COHO, and CHUM.	
	SALMON EULACHON	Jan. 1-Apr. 30 CLOSED	Min. size 12". Daily limit 6. No more than 2 adults. Release CHUM, wild COHO and wild CHINOOK.	
from Colvin Creek to Merwin Dam	CLOSED WATER ALL SPECIES - n	S - from overhead pight closure and no	power lines to Merwin Dam. n-buoyant lure restriction Apr. 1-Sept. 30.	
	TROUT Other Game Fish TROUT Other Game Fish SALMON	June 16-Sept. 30 June 16-Sept. 30 Dec. 16-Apr. 30 Dec. 16-Apr. 30 Aug. 1-Sept. 30	Min. size 20". Daily limit 2. Release wild CUTTHROAT. Statewide min. size/daily limit. Min. size 20". Daily limit 2. Release wild CUTTHROAT. Statewide min. size/daily limit. Statewide min. size/daily limit. Min. size 12". Daily limit 6. No more than 3 adults may be retained of which no more than 2 may be adult CHINOOK. Release wild COHO,	
	SALMON	Jan. 1-Apr. 30	and CHUM. Min. size 12". Daily limit 6. No more than 2 adults may be retained. Release CHUM, wild COHO and wild CHINOOK.	
	EULACHON	CLOSED		
from cable crossing to Yale Dam (1300')	CLOSED WATER			
from Eagle Cliff Bridge upstream to lower falls including all tributaries	All Game Fish	June 1-Oct. 31	Catch-and-release. Selective gear rules.	
LILLIWAUP RIVER (Mason Co.) from mouth to 200' below falls	All Game Fish	June 1-Aug. 31	Catch-and-release. Selective gear rules.	
LITTLE BEAR CREEK (Snohomish/ King Co.) (tributary of Sammamish River)	CLOSED WATER	S		
LITTLE HOKO RIVER (Clallam Co.)	All Game Fish	June 1-Oct. 31	Catch-and-release. Selective gear rules.	
LITTLE NISQUALLY RIVER (Lewis Co.)	TROUT Other Game Fish	June 1-Oct. 31 June 1-Oct. 31	Min. size 10". Daily limit 2. Selective gear rules. Statewide min. size/daily limit. Selective gear rules.	
LITTLE QUILCENE RIVER (Jefferson Co.) from mouth to the Little Quilcene	CLOSED WATER	S - mouth to Hwy. 1	01 Bridge Sept. 1-Oct. 31.	
River Bridge on Penny Creek Rd.	TROUT Other Game Fish	June 1-Feb. 29 June 1-Feb. 29	Min. size 14". Daily limit 2. Statewide min. size/daily limit.	
LITTLE WHITE SALMON RIVER (Skamania Co.) (see also Drano Lake, page 53).	CLOSED WATER north boundary of	S - from the orange the Little White Sal	fishing boundary markers at Drano Lake to the intake near the mon National Fish Hatchery.	
, ,	TROUT Other Game Fish	June 1-Oct. 31 June 1-Oct. 31	Min. size 8". Daily limit 5. Statewide min. size/daily limit.	
LYRE RIVER (Clallam Co.) from mouth to falls near River Mile 3	TROUT Other Game Fish	June 1-Feb. 29 June 1-Feb. 29	Min. size 14". Daily limit 2. Statewide min. size/daily limit.	
from falls near River Mile 3 upstream	TROUT Other Game Fish	June 1-Oct. 31 June 1-Oct. 31	Catch-and-release. Selective gear rules. Catch-and-release. Selective gear rules.	
MAY CREEK (King Co.) (tributary of Lake Washington)	CLOSED WATER	S		

WATER	SPECIES	SEASON	ADDITIONAL RULES		
MCALLISTER CREEK (Thurston Co.)	ALL SPECIES - night closure and non-buoyant lure restriction Aug. 1-Nov. 30.				
from mouth to Olympia-Steilacoom Rd. Bridge	TROUT Other Game Fish SALMON	June 1-Oct. 31 June 1-Oct. 31 July 1-Nov. 30	Min. size 14". Daily limit 2. Statewide min. size/daily limit. Min. size 12". Daily limit 6. No more than 4 adults may be retained.		
from Olympia-Steilacoom Rd.	ALL SPECIES - night closure and non-buoyant lure restriction Aug. 1-Nov. 30.				
Bridge upstream	TROUT Other Game Fish	June 1-Oct. 31 June 1-Oct. 31	Min. size 14". Daily limit 2. Statewide min. size/daily limit.		
MCDONALD CREEK (Clallam Co.)	TROUT Other Game Fish		Min. size 14". Daily limit 2. Statewide min. size/daily limit.		
MCLANE CREEK (Thurston Co.) from a line 50' north of and parallel to the Mud Bay Rd. Bridge to a line 100' upstream of and parallel to the south bridge on Hwy. 101	CLOSED to fishing for SALMON - waters within 400' of outfall of Allison Springs Pond. ALL SPECIES - night closure and non-buoyant lure restriction Aug. 1-Nov. 30.				
	All Game Fish SALMON	June 1-Oct. 31 July 1-Nov. 30	Statewide min. size/daily limit. Except TROUT - Min. size 14" upstream of the south bridge on Hwy. 101. Min. size 12". Daily limit 6. No more than 2 adults may be retained. Release COHO.		
from a line 100' upstream of and parallel to the south bridge on Hwy. 101 upstream	ALL SPECIES - night closure and non-buoyant lure restriction Aug. 1-Oct. 31.				
	TROUT Other Game Fish	June 1-Oct. 31 June 1-Oct. 31	Min. size 14". Daily limit 2. Statewide min. size/daily limit.		
MELANEY CREEK (Mason Co.)	CLOSED WATERS				
MILL CREEK (Cowlitz Co.)	TROUT Other Game Fish TROUT Other Game Fish	Nov. 1-Mar. 15	Min. size 14". Daily limit 2. Release wild CUTTHROAT. Statewide min. size/daily limit. Min. size 14". Daily limit 2. Release wild CUTTHROAT. Statewide min. size/daily limit.		
MILL CREEK (Lewis Co.) (tributary to Cowlitz River) mouth to hatchery road	ALL SPECIES - night closure and non-buoyant lure restriction Dec. 1-Dec. 31.				
crossing culvert	All Game Fish STEELHEAD	June 1-Oct. 31 Dec. 1Dec. 31	Statewide min. size/daily limit. Min. size 20". Daily limit 2 hatchery STEELHEAD, except release STEELHEAD with missing right ventral fin.		
MILL CREEK (Mason Co.)	TROUT Other Game Fish	June 1-Oct. 31 June 1-Oct. 31	Min. size 14". Daily limit 2. Statewide min. size/daily limit.		
IIMA CREEK See Black River (page 25).					
MINERAL CREEK (Lewis Co.) (tributary to Nisqually River)	TROUT Other Game Fish	June 1-Oct. 31 June 1-Oct. 31	Min. size 12". Daily limit 2. Selective gear rules. Statewide min. size/daily limit. Selective gear rules.		
MINERAL CREEK, NORTH FORK (Lewis Co.)	TROUT Other Game Fish	June 1-Oct. 31 June 1-Oct. 31	Min. size 12". Daily limit 2. Selective gear rules. Statewide min. size/daily limit. Selective gear rules.		
MINTER CREEK (Pierce/Kitsap Co.)	CLOSED WATERS - from mouth to WDFW intake dam June 1-Oct. 31.				
	TROUT Other Game Fish SALMON	June 1-Oct. 31 June 1-Oct. 31 Nov. 1-Dec. 31	Min. size 14". Daily limit 2. Statewide min. size/daily limit. Min. size 12". Daily limit 4 CHUM only. Open from mouth to fishing boundary markers located approximately 50 ft. downstream of hatchery rack.		
MOCLIPS RIVER (Grays Harbor Co.) from mouth to Quinault Indian Reservation boundary	TROUT Other Game Fish	June 1-Feb. 29 June 1-Feb. 29	Min. size 14". Daily limit 2. Statewide min. size/daily limit.		
MORSE CREEK (Clallam Co.) from mouth to Port Angeles Dam	TROUT Other Game Fish	June 1-Feb. 29 June 1-Feb. 29	Min. size 14". Daily limit 2. Statewide min. size/daily limit.		
MOSQUITO CREEK (Jefferson Co.) outside Olympic National Park	TROUT Other Game Fish	June 1-Feb. 29 June 1-Feb. 29	Min. size 14". Daily limit 2. 1 wild STEELHEAD per day may be retained Dec. 1-Feb. 29. Statewide min. size/daily limit.		
MUCK CREEK (Pierce Co.) and all tributaries within Ft. Lewis Military Reservation	Contact Ft. Lewis (253) 967-6277 or (253) 967-9686 for a land use permit.				
	TROUT Other Game Fish	June 1-Oct. 31 June 1-Oct. 31	Catch-and-release. Selective gear rules. Statewide min. size/daily limit. Selective gear rules.		

WATER	SPECIES	SEASON	ADDITIONAL RULES		
NASELLE RIVER (Pacific Co.) from Hwy. 101 Bridge to the Hwy. 4 Bridge	ALL SPECIES - n		n-buoyant lure restriction Aug. 16-Nov. 30. Line and weight and lure		
Hwy. 101 Bridge to the Hwy. 4 Bridge	All Game Fish	June 1-Mar. 31	Catch-and-release except up to 2 hatchery STEELHEAD may be		
	SALMON	Aug. 1-Jan. 31	retained. Min. size 12". Daily limit 6. No more than 3 adults may be retained of which no more than 1 may be a wild adult COHO and no more than 2 may be adult CHINOOK. No more than 2 CHUM may be retained.		
	STURGEON	Year-round	Min. size 42". Max. size 60". Daily limit 1.		
from the Hwy. 4 Bridge to the Crown Mainline (Salme) Bridge	CLOSED WATERS - within 400' both upstream and downstream of entrance to Naselle Salmon Hatchery attraction channel.				
Marrine (Same) Bridge	ALL SPECIES - night closure and single barbless hooks required Aug. 16-Nov. 30. Line and weight and lure or bait must be moving (not stationary) Aug. 16-Nov. 30.				
	All Game Fish	June 1-Mar. 31	Catch-and-release except up to 2 hatchery STEELHEAD may be retained.		
	SALMON	Oct. 16-Jan. 31	Min. size 12". Daily limit 6. No more than 3 adults may be retained of which no more than 1 may be a wild adult COHO and no more than 2 may be adult CHINOOK. No more than 2 CHUM may be retained.		
from the Crown Mainline (Salme) Bridge to the north fork	CLOSED WATER ALL SPECIES - n	S - from the falls in ight closure and no	Sec. 6, T10N, R8W (Wahkiakum Co.) downstream 400'. n-buoyant lure restriction Aug. 16-Nov. 30.		
	All Game Fish	June 1-Mar. 31	Catch-and-release except up to 2 hatchery STEELHEAD may be retained.		
from the north fork upstream	All Game Fish	June 1-Oct. 31	Catch-and-release. Selective gear rules.		
NASELLE RIVER, SOUTH FORK (Pacific Co.) from mouth to Bean Creek	ALL SPECIES - n	ight closure and no	n-buoyant lure restriction Aug. 16-Nov. 30.		
	All Game Fish STURGEON	June 1-Feb. 29 Year-round	Catch-and-release. Selective gear rules. Min. size 42". Max. size 60". Daily limit 1.		
NEMAH RIVER, MIDDLE (Pacific Co.) from mouth upstream to the Dept. of Natural Resources Bridge on Middle Nemah A-Line Rd.	ALL SPECIES - n	ight closure and sin	gle barbless hooks required Aug. 16-Nov. 30.		
	All Game Fish SALMON	June 1-Mar. 31 Aug. 1-Jan. 31	Catch-and-release. Min. size 12". Daily limit 6. No more than 2 adults may be retained of which no more than 1 may be a wild adult COHO.		
from Dept. of Natural Resources Bridge on Middle Nemah A-Line Rd. upstream	ALL SPECIES - night closure and non-buoyant lure restriction Aug. 16-Nov. 30.				
	All Game Fish	June 1-Mar. 31	Catch-and-release. Selective gear rules.		
NEMAH RIVER, NORTH (Pacific Co.) from Hwy. 101 Bridge upstream to lower bridge on dead-end lower	ALL SPECIES - night closure and single barbless hooks required Oct. 1-Nov. 30. Line and weight and lure or bait must be moving (not stationary) Oct. 1-Nov. 30.				
Nemah Rd.	All Game Fish	June 1-July 31	Catch-and-release except up to 2 hatchery STEELHEAD may be retained.		
	All Game Fish	Oct. 1-Mar. 31	Catch-and-release except up to 2 hatchery STEELHEAD may be retained.		
	SALMON	Oct. 1-Jan. 31	Min. size 12". Daily limit 6. No more than 3 adults may be retained of which no more than 1 may be a wild adult COHO and no more than 2 may be adult CHINOOK. No more than 2 CHUM may be retained.		
from bridge on dead-end lower Nemah Rd. upstream	CLOSED WATERS - Aug. 1-Sept. 30 from Nemah Hatchery downstream. ALL SPECIES - night closure and non-buoyant lure restriction Aug. 16-Nov. 30.				
	All Game Fish	June 1-Mar. 31	Catch-and-release except up to 2 hatchery STEELHEAD may be retained.		
NEMAH RIVER, SOUTH (Pacific Co.) from mouth (Lynn Pt. 117 degrees true to opposite shore) to confluence with Middle Nemah	ALL SPECIES - night closure and single barbless hooks required Aug. 16-Nov. 30.				
	All Game Fish SALMON	June 1-Mar. 31 Aug. 1-Jan. 31	Catch-and-release. Min. size 12". Daily limit 6. No more than 2 adults may be retained of which no more than 1 may be a wild adult COHO.		
from confluence with Middle Nemah upstream	All Game Fish	June 1-Mar. 31	Catch-and-release. Selective gear rules.		
NEWAUKUM RIVER, including SOUTH FORK (Lewis Co.) mouth to Gheer Creek	ALL SPECIES - night closure and single barbless hooks required Aug. 16-Nov. 30.				
	TROUT Other Game Fish SALMON	June 1-Mar. 31 June 1-Mar. 31 Oct. 16-Nov. 30	Min. size 14". Daily limit 2. Statewide min. size/daily limit. Min. size 12". Daily limit 6. No more than 2 adults may be retained.		
	SALMON	Dec. 1-Feb. 29	Release adult CHINOOK. Min. size 12". Daily limit 6. No more than 2 adults may be retained. Release wild adult COHO and adult CHINOOK.		
		ulas all Statowida I			

WATER	SPECIES	SEASON	ADDITIONAL RULES		
NEWAUKUM RIVER, including SOUTH FORK (cont.) Gheer Creek to Hwy. 508 Bridge near Kearny Creek	TROUT Other Game Fish	June 1-Mar. 31 June 1-Mar. 31	Min. size 14". Daily limit 2. Statewide min. size/daily limit.		
NEWAUKUM RIVER, MIDDLE FORK (Lewis Co.) from mouth to Taucher Rd. Bridge	TROUT Other Game Fish	June 1-Mar. 31 June 1-Mar. 31	Min. size 14". Daily limit 2. Statewide min. size/daily limit.		
NEWAUKUM RIVER, NORTH FORK (Lewis Co.)	CLOSED WATER	S - from 400' down	stream of Chehalis city water intake upstream.		
(Lewis Go.)	TROUT Other Game Fish	June 1-Mar. 31 June 1-Mar. 31	Min. size 14". Daily limit 2. Statewide min. size/daily limit.		
NIAWIAKUM RIVER (Pacific Co.) from Hwy. 101 Bridge to the South Bend/ Palix Rd. Bridge	(Willapa Bay) rule	s apply downstrean	ngle barbless hooks required Aug. 16-Nov. 30. Marine Area 2-1 n of Hwy. 101 Bridge.		
	All Game Fish SALMON	June 1-Oct. 31 Sept. 1-Nov. 30	Catch-and-release. Min. size 12". Daily limit 6. No more than 2 adults may be retained of which no more than 1 may be a wild adult COHO. Release adult CHINOOK.		
NISQUALLY RIVER (Pierce Co.) from mouth to the military tank crossing	ALL SPECIES - ni	ight closure and nor	n-buoyant lure restriction Aug. 1-Nov. 30.		
bridge (located one mile upstream of mouth of Muck Creek)	TROUT Other Game Fish SALMON	June 1-Nov. 30 June 1-Nov. 30 July 1-Jan. 31	Min. size 14". Daily limit 2. Statewide min. size/daily limit. Min. size 12". Daily limit 6. No more than 2 adults may be retained.		
from the military tank crossing bridge (located one mile upstream	ALL SPECIES - n	ight closure and no	n-buoyant lure restriction Aug. 1-Nov. 30.		
of mouth of Muck Creek) to 400' below LaGrande Powerhouse	TROUT Other Game Fish	June 1-Nov. 30 June 1-Nov. 30	Min. size 14". Daily limit 2. Statewide min. size/daily limit.		
NOOKSACK RIVER (Whatcom Co.) from Lummi Indian Reservation	ALL SPECIES - n	ight closure and no	n-buoyant lure restriction Aug. 1-Nov. 30.		
boundary to Mt. Baker High School Bus Barn at Deming	TROUT Other Game Fish SALMON	June 1-Feb. 29 June 1-Feb. 29 Aug. 1-Aug. 31	Min. size 14". Daily limit 2. Statewide min. size/daily limit. Min. size 12". Daily limit 2 PINK only. Selective gear rules, except fishing from boats equipped with motor allowed. Open only downstream of the Guide Meridian Bridge (Hwy. 539).		
	SALMON	Sept. 1-Dec. 31	Min. size 12". Daily limit 2. Release CHINOOK and wild COHO.		
from Mt. Baker High School Bus Barn at Deming to confluence of	ALL SPECIES - n	ight closure and no	n-buoyant lure restriction Oct. 1-Nov. 30.		
North and South forks	TROUT Other Game Fish SALMON	Oct. 1-Feb. 29 Oct. 1-Feb. 29 Oct. 16-Dec. 31	Min. size 14". Daily limit 2. Statewide min. size/daily limit. Min. size 12". Daily limit 2. Release CHINOOK and wild COHO.		
NOOKSACK RIVER NORTH FORK (Whatcom Co.) from mouth to Maple	ALL SPECIES - n	ight closure and non-	-buoyant lure restriction Aug. 1-Nov. 30. Motors prohibited Nov. 1-Mar. 15.		
Creek	TROUT Other Game Fish SALMON	June 1-Feb. 29 June 1-Feb. 29 Oct. 1-Oct. 31	Min. size 14". Daily limit 2. Statewide min. size/daily limit. Min. size 12". Daily limit 2. Release CHINOOK and wild COHO.		
from Maple Creek to Nooksack Falls	TROUT Other Game Fish	June 1-Feb. 29 June 1-Feb. 29	Min. size 14". Daily limit 2. Motors prohibited Nov. 1-Mar. 15. Statewide min. size/daily limit. Motors prohibited Nov. 1-Mar. 15.		
NOOKSACK RIVER, MIDDLE FORK (Whatcom Co.)	TROUT Other Game Fish	June 1-Feb. 29 June 1-Feb. 29	Min. size 14". Daily limit 2. Motors prohibited Nov. 1-Mar. 15. Statewide min. size/daily limit. Motors prohibited Nov. 1-Mar. 15.		
NOOKSACK RIVER, SOUTH FORK (Skagit/Whatcom Co.)from mouth to	ALL SPECIES - s	elective gear rules	June 1-Feb. 29 and night closure Aug. 1-Oct. 31.		
Skookum Creek	TROUT Other Game Fish SALMON	June 1-Feb. 29 June 1-Feb. 29 Oct. 16-Dec. 31	Min. size 14". Daily limit 2. Statewide min. size/daily limit. Min. size 12". Daily limit 2. Release CHINOOK and wild COHO.		
from Skookum Creek upstream	CLOSED WATERS				
NORTH CREEK (Snohomish/King Co.) (tributary of Sammamish River)	CLOSED WATER	S			
NORTH RIVER (Grays Harbor/Pacific	ALL SPECIES - night closure and single barbless hooks required Aug. 16-Nov. 30.				
Co.) from Hwy. 105 Bridge to Salmon Creek	All Game Fish	June 1-Feb. 29	Catch-and-release except up to 2 hatchery STEELHEAD may be		
	SALMON	Sept. 1-Nov. 30	retained. Min. size 12". Daily limit 6. No more than 2 adults may be retained of which no more than 1 may be a wild adult COHO. Release adult CHINOOK.		
(continued on next page)	STURGEON	Year-round	Min. size 42". Max. size 60". Daily limit 1.		

WATER	SPECIES	SEASON	ADDITIONAL RULES
NORTH RIVER (cont.) from Salmon Creek to Falls River	ALL SPECIES - n	ight closure and nor	-buoyant lure restriction Aug. 16-Nov. 30.
Creek to Falls River	All Game Fish	June 1-Feb. 29	Catch-and-release except up to 2 hatchery STEELHEAD may be retained.
from Falls River upstream	All Game Fish	June 1-Oct. 31	Catch-and-release. Selective gear rules.
OAKLAND BAY (Mason Co.) freshwater tributaries (See also Hammersley Inlet, page 33).	CLOSED WATER Creek, Uncle John Creek to Lake Lim	n Creek, Campbell (taries, except Goldsborough Creek (including Shelton Creek, Canyon Creek, Melaney Creek, Deer Creek, Johns Creek, and Cranberry
OHANAPECOSH RIVER (Lewis/Pierce Co.) (tributary to Cowlitz River)	TROUT Other Game Fish	June 1-Oct. 31 June 1-Oct. 31	Min. size 12". Daily limit 2. Selective gear rules. Statewide min. size/daily limit. Selective gear rules.
OLEQUA CREEK (Lewis Co.)	TROUT Other Game Fish	June 1-Feb. 29 June 1-Feb. 29	Min. size 14". Daily limit 2. Release CUTTHROAT. Statewide min. size/daily limit.
PALIX RIVER (Pacific Co.) from Hwy. 101 Bridge to the confluence of the South and Middle Forks	ALL SPECIES - n Marine Area 2.1 (\	ight closure and sind Willapa Bay) rules a	gle barbless hooks required Aug. 16-Nov. 30. pply downstream of Hwy. 101 Bridge.
Count and Windle Forks	All Game Fish SALMON	June 1-Mar. 31 Sept. 1-Nov. 30	Catch-and-release. Min. size 12". Daily limit 6. No more than 2 adults may be retained of which no more than 1 may be a wild adult COHO. Release adult CHINOOK.
	STURGEON	Year-round	Min. size 42". Max. size 60". Daily limit 1.
from the confluence of South and	ALL SPECIES - n	ight closure and no	n-buoyant lure restriction Aug. 16-Nov. 30.
Middle forks upstream (all forks)	All Game Fish	June 1-Mar. 31	Catch-and-release. Selective gear rules.
PANTHER CREEK (Skamania Co.) (tributary to Wind River)	CLOSED WATER	S	
PEABODY CREEK (Clallam Co.)	Juveniles only (u	nder 15 years old)	
	All Game Fish	June 1-Oct. 31	Statewide min. size/daily limit.
PERCIVAL CREEK (Thurston Co.)	TROUT Other Game Fish	June 1-Oct. 31 June 1-Oct. 31	Min. size 14". Daily limit 2. Statewide min. size/daily limit.
PHILIPPA CREEK (King Co.) (tributary to north fork Snoqualmie River)	CLOSED WATER	S	
PILCHUCK CREEK (Snohomish Co.) from mouth to Hwy. 9 Bridge	TROUT Other Game Fish	June 1-Feb. 29 June 1-Feb. 29	Min. size 14". Daily limit 2. Selective gear rules June 1-Nov. 30. Statewide min. size/daily limit. Selective gear rules June 1-Nov. 30.
PILCHUCK RIVER (Snohomish Co.) from mouth to 500' downstream of the Snohomish City Diversion Dam	CLOSED WATER ALL SPECIES - fi	S - from 500' downs shing from any floa	stream of the Snohomish City Diversion Dam upstream. ting device prohibited.
Chonomish only biversion bann	TROUT Other Game Fish	Dec. 1-Feb. 29 Dec. 1-Feb. 29	Min. size 14". Daily limit 2. Statewide min. size/daily limit.
PIPERS CREEK (King Co.) (Carkeek Creek)	CLOSED WATER	S - from mouth ups	tream, and all tributaries.
PORTAGE CREEK (Snohomish Co.)	CLOSED WATER	S	
PRATT RIVER (King Co.) (tributary to Middle Fork Snoqualmie)	All Game Fish	June 1-Oct. 31	Catch-and-release. Selective gear rules.
PURDY CREEK (Mason Co.)	All Game Fish	June 1-Aug. 15	Catch-and-release. Selective gear rules.
PUYALLUP RIVER (Pierce Co.) from	ALL SPECIES - n	ight closure and no	n-buoyant lure restriction Aug. 1-Nov. 30.
11th St. Bridge to Carbon River	TROUT Other Game Fish SALMON	June 1-Mar. 31 June 1-Mar. 31 Aug. 1-Dec. 31	Min. size 14". Daily limit 2. Statewide min. size/daily limit. Min. size 12". Daily limit 6. No more than 2 adults may be retained.
from Carbon River to Soldier's Home Bridge in Orting	TROUT Other Game Fish	June 1-Mar. 31 June 1-Mar. 31	Min. size 14". Daily limit 2. Statewide min. size/daily limit.
from Soldier's Home Bridge in Orting to the electron power plant outlet	TROUT Other Game Fish	June 1-Jan. 31 June 1-Jan. 31	Min. size 14". Daily limit 2. Statewide min. size/daily limit.

WATER	SPECIES	SEASON	ADDITIONAL RULES	
PYSHT RIVER (Clallam Co.)	TROUT Other Game Fish	June 1-Feb. 29 June 1-Feb. 29	Min. size 14". Daily limit 2. 1 wild STEELHEAD per day may be retained Dec. 1-Feb. 29. Statewide min. size/daily limit.	
PYSHT RIVER, SOUTH FORK (Clallam Co.)	TROUT Other Game Fish	June 1-Oct. 31 June 1-Oct. 31	Min. size 14". Daily limit 2. Statewide min. size/daily limit.	
QUILCENE RIVER (Jefferson Co.) from mouth to Rodgers St.	All Game Fish All Game Fish	June 1-Aug. 15 Nov. 1-Feb. 29	Catch-and-release. Catch-and-release.	
from Rodgers St. to Hwy. 101	WDFW access eariver only.	asement from Hwy	101 Bridge downstream approximately 1 mile on north side of	
Bridge		elective gear rules	June 1-Feb. 29 and night closure Aug. 16-Dec. 31.	
	All Game Fish SALMON	June 1-Feb. 29 Aug. 16-Oct. 31	Catch-and-release. Min. size 12". Daily limit 4 COHO only.	
from Hwy. 101 Bridge to electric weir at Quilcene National Fish Hatchery	CLOSED WATER	S		
from electric weir at Quilcene National Fish Hatchery to upper boundary of Falls View Campground	All Game Fish	June 1-Feb. 29	Catch-and-release. Selective gear rules.	
QUILLAYUTE RIVER (Clallam Co.) from mouth to confluence of Sol Duc	TROUT	May 1-May 31	Catch-and-release except up to 2 hatchery STEELHEAD may be	
and Bogachiel rivers, including Olympic National Park waters	TROUT	June 1-Apr. 30	retained. Min. size 14". Daily limit 2. 1 wild STEELHEAD per day may be retained Dec. 1-Apr. 30	
Olympic Ivalional Fair waters	Other Game Fish SALMON	June 1-Apr. 30 Mar. 1-Aug. 31	Statewide min. size/daily limit. Min. size 12". Daily limit 6. No more than 2 adults may be retained. Release wild adult COHO and wild adult CHINOOK.	
	SALMON	Sept. 1-Nov. 30	Min. size 12". Daily limit 6. No more than 3 adults may be retained. No more than a total of 2 adults may be CHINOOK and wild COHO.	
QUINAULT RIVER, UPPER (Jefferson Co.) from mouth at upper end of	TROUT	June 1-Mar. 31	Min. size 14". Daily limit 2. 1 wild STEELHEAD per day may be retained Dec. 1-Mar. 31.	
Quinault Lake upstream to National Park boundary	Other Game Fish SALMON	June 1-Mar. 31 July 1-Oct. 31	Statewide min. size/daily limit. Min. size 12". Daily limit 6 JACKS only.	
RAGING RIVER (King Co.) from mouth to Hwy. 18 Bridge (3 miles upstream from Preston)	TROUT Other Game Fish	June 1-Feb. 29 June 1-Feb. 29	Min. size 14". Daily limit 2. Statewide min. size/daily limit.	
ROCK CREEK (King Co.) Cedar River tributary below Landsburg Dam	CLOSED WATER	S		
ROCK CREEK (Skamania Co.)	TROUT Other Game Fish	June 1-Mar. 15 June 1-Mar. 15	Min. size 12". Daily limit 2. Release wild CUTTHROAT. Statewide min. size/daily limit.	
ROSS LAKE TRIBUTARY STREAMS NOT LISTED AS CLOSED (Whatcom Co.)	upstream the dista	ance indicated: BIG	KE are CLOSED from the closed water markers near their mouths BEAVER CREEK - 1/4 mile (see special Big Beaver Creek stream. All other tributaries - 1 mile.	
	All Game Fish	July 1-Oct. 31	Statewide min. size/daily limit.	
SALMON CREEK (Clark Co.) from	TROUT	June 1-Mar. 15	Min. size 12". Daily limit 2. Release wild CUTTHROAT. CLOSED to	
mouth to 72nd Ave. NE	Other Game Fish	June 1-Mar. 15	fishing for STEELHEAD June 1-Oct. 31. Statewide min. size/daily limit.	
SALMON CREEK (Jefferson Co.) and all forks	CLOSED WATERS			
SALMON CREEK (Pacific Co.) (tributary to Naselle River)	All Game Fish	June 1-Feb. 29	Catch-and-release. Selective gear rules.	
SALMON CREEK (Thurston Co.) See Black River (page 25).				
SALMON RIVER (Jefferson Co.) outside Quinault Indian Reservation and Olympic National Park	TROUT Other Game Fish	June 1-Feb. 29	Min. size 14". Daily limit 2. 1 wild STEELHEAD per day may be retained Nov. 1-Feb. 29. Statewide min. size/daily limit.	
			,	
mouth to Q1000 Bridge	SALMON	Sept. 1-Nov. 30	Min. size 12". Daily limit 6. No more than 3 adults may be retained of which no more than 2 may be CHINOOK.	
SALT CREEK (Clallam Co.) from mouth to bridge on Hwy. 112 (continued on next page)	TROUT Other Game Fish	June 1-Feb. 29 June 1-Feb. 29	Min. size 14". Daily limit 2. Statewide min. size/daily limit.	
11-3-7				

WATER	SPECIES	SEASON	ADDITIONAL RULES			
SALT CREEK (cont.) from Hwy. 112 upstream	TROUT Other Game Fish	June 1-Oct. 31 June 1-Oct. 31	Min. size 14". Daily limit 2. Statewide min. size/daily limit.			
SAMISH RIVER (Skagit/Whatcom Co.) from mouth (Samish Island/ Bayview-	ALL SPECIES - n	ALL SPECIES - night closure and non-buoyant lure restriction Aug. 1-Dec. 31.				
Edison Rd. Bridge) to Thomas Rd. Bridge	TROUT Other Game Fish SALMON	June 1-Mar. 15 June 1-Mar. 15 July 1-Dec. 31	Min. size 14". Daily limit 2. Statewide min. size/daily limit. Min. size 12". Daily limit 2.			
from Thomas Rd. Bridge to I-5 Bridge	ALL SPECIES - n	ight closure and no	n-buoyant lure restriction Aug. 1-Dec. 31.			
	TROUT Other Game Fish SALMON	Oct. 1-Dec. 31	Min. size 14". Daily limit 2. Statewide min. size/daily limit. Min. size 12". Daily limit 2.			
from I-5 Bridge to Hickson Bridge			9 Bridge to WDFW salmon rack. n-buoyant lure restriction Aug. 1-Dec. 31.			
	TROUT Other Game Fish	June 1-Mar. 15 June 1-Mar. 15	Min. size 14". Daily limit 2. Statewide min. size/daily limit.			
SAMMAMISH RIVER (SLOUGH) (King	CLOSED WATER	S - all tributaries.				
Co.) from 68th Ave. NE Bridge to Lake Sammamish	TROUT	June 1-Aug. 31	Catch-and-release. Selective gear rules. CLOSED to fishing for			
	Other Game Fish	June 1-Aug. 31	STEELHEAD. Statewide min. size/daily limit. Selective gear rules.			
SATSOP RIVER AND EAST FORK	ALL SPECIES - n	light closure and sin	ngle barbless hooks required Aug. 16-Nov. 30.			
(Grays Harbor Co.) from mouth to bridge at Schafer State Park	TROUT Other Game Fish SALMON	June 1-Mar. 31 June 1-Mar. 31 Oct. 1-Jan. 31	Min. size 14". Daily limit 2. Statewide min. size/daily limit. Min. size 12". Daily limit 6. No more than 2 adults may be retained. Release adult CHINOOK.			
from bridge at Schafer State Park	ALL SPECIES - night closure and single barbless hooks required Aug. 16-Oct. 31.					
upstream	TROUT Other Game Fish	June 1-Oct. 31 June 1-Oct. 31	Min. size 14". Daily limit 2. Statewide min. size/daily limit.			
SATSOP RIVER, MIDDLE FORK	ALL SPECIES - n	ight closure and no	n-buoyant lure restriction Aug. 16-Nov. 30.			
(Grays Harbor Co.) (Turnow Branch) and WEST FORK from mouth to Cougar Smith Rd.	TROUT Other Game Fish	June 1-Feb. 29 June 1-Feb. 29	Min. size 14". Daily limit 2. Statewide min. size/daily limit.			
from Cougar Smith Rd. upstream	ALL SPECIES - n	ight closure and no	n-buoyant lure restriction Aug. 16-Oct. 31.			
	TROUT Other Game Fish	June 1-Oct. 31 June 1-Oct. 31	Min. size 14". Daily limit 2. Statewide min. size/daily limit.			
SAUK RIVER (Skagit/ Snohomish Co.) from mouth to Darrington Bridge	TROUT Dolly Varden/bull trout Other Game Fish All Game Fish		Min. size 14". Daily limit 2. Min. size 20". May be retained as part of TROUT daily limit. Statewide min. size/daily limit. Catch-and-release. Selective gear rules.			
from Darrington Bridge to Whitechuck River	TROUT Dolly Varden/bull trout Other Game Fish	June 1-Feb. 29 June 1-Feb. 29 June 1-Feb. 29	Min. size 14". Daily limit 2. Min. size 20". May be retained as part of TROUT daily limit. Statewide min. size/daily limit.			
from Whitechuck River upstream including NORTH FORK and SOUTH FORK to Elliott Creek	TROUT Dolly Varden/bull trout Other Game Fish	June 1-Oct. 31 June 1-Oct. 31 June 1-Oct. 31	Min. size 14". Daily limit 2. Selective gear rules. Min. size 20". May be retained as part of TROUT daily limit. Selective gear rules. Statewide min. size/daily limit. Selective gear rules.			
SOUTH FORK above Elliott Creek	All Game Fish	June 1-Aug. 31	Statewide min. size/daily limit. Selective gear rules.			
			,			
SEKIU RIVER (Clallam Co.) from mouth to forks	TROUT Other Game Fish		Min. size 14". Daily limit 2. Statewide min. size/daily limit.			
from forks upstream	TROUT Other Game Fish	June 1-Oct. 31 June 1-Oct. 31	Min. size 14". Daily limit 2. Statewide min. size/daily limit.			
SHELTON CREEK (Mason Co.)	CLOSED WATER	S				
SHERWOOD CREEK (Mason Co.)	TROUT Other Game Fish	June 1-Oct. 31 June 1-Oct. 31	Min. size 14". Daily limit 2. Statewide min. size/daily limit.			

WATER	SPECIES	SEASON	ADDITIONAL RULES	
SIEBERT CREEK (Clallam Co.)	TROUT Other Game Fish	June 1-Oct. 31 June 1-Oct. 31	Min. size 14". Daily limit 2. Statewide min. size/daily limit.	
SILVER CREEK (Lewis Co.) (tributary to Cowlitz River) mouth to USFS Rd. 4778	TROUT Other Game Fish	June 1-Oct. 31 June 1-Oct. 31	Min. size 12". Daily limit 2. Selective gear rules. Statewide min. size/daily limit. Selective gear rules.	
SKAGIT RIVER (Skagit/Whatcom Co.) T end of Ika Island, then to white monumer then to white monument on east side of T	it on east end of Cra	I by a line projected aft Island, then to wh	from terminus of jetty with McGlinn Island to white monument on east nite monument near corner of levee on west side of Dry Slough, and	
from mouth to memorial Hwy. Bridge (Hwy. 536 at Mt. Vernon)	ALL SPECIES - S	elective gear rules I	Mar. 1-May 31, except motors allowed.	
Enage (Thy. 666 at the Verticity	TROUT Dolly Varden/bull trout Other Game Fish SALMON SALMON	Year-round Year-round Year-round Aug. 16-Oct. 31 Nov. 1-Dec. 31	Min. size 14". Daily limit 2. Min. size 20". May be retained as part of TROUT daily limit. Statewide min. size/daily limit. Min. size 12". Daily limit 4 of which no more than 3 may be COHO and no more than 2 may be CHUM. Release CHINOOK. Min. size 12". Daily limit 2. Release CHINOOK.	
from Memorial Hwy. Bridge (Hwy. 536 at Mt. Vernon) to mouth of Gilligan Creek	TROUT Dolly Varden/bull trout Other Game Fish SALMON SALMON	June 1-Mar. 31 June 1-Mar. 31 June 1-Mar. 31 Aug. 16-Oct. 31 Nov. 1-Dec. 31	Min. size 14". Daily limit 2. Min. size 20". May be retained as part of TROUT daily limit. Statewide min. size/daily limit. Min. size 12". Daily limit 4 of which no more than 3 may be COHO and no more than 2 may be CHUM. Release CHINOOK. Min. size 12". Daily limit 2. Release CHINOOK.	
from mouth of Gilligan Creek to the	ALL SPECIES - n	ight closure and no	n-buoyant lure restriction July 1-Nov. 30.	
Dalles Bridge at Concrete	TROUT Dolly Varden/bull trout Other Game Fish SALMON	June 1-Mar. 15 June 1-Mar. 15 June 1-Mar. 15 Sept. 16-Oct. 31	Min. size 14". Daily limit 2. Min. size 20". May be retained as part of TROUT daily limit. Statewide min. size/daily limit. Min. size 12". Daily limit 4 of which no more than 3 may be COHO and no more than 2 may be CHUM. Release CHINOOK.	
	SALMON	Nov. 1-Dec. 31	Min. size 12". Daily limit 2. Release CHINOOK.	
from the Dalles Bridge at Concrete to Cascade River	the Baker River ar River June 16-Jun	nd line projected ac le 30 and Aug. 1-Au	projected across the thread of the river 200' above the east bank of ross the thread of the river 200' below the west bank of the Baker ag. 31. n-buoyant lure restriction July 1-Nov. 30.	
	TROUT Dolly Varden/bull trout Other Game Fish All Game Fish	June 1-Mar. 15 June 1-Mar. 15 June 1-Mar. 15 Mar. 16-Apr. 30	Min. size 14". Daily limit 2. Min. size 20". May be retained as part of TROUT daily limit. Statewide min. size/daily limit. Catch-and-release. Selective gear rules, except lawful to fish from a floating device equipped with a motor, but not while under power.	
	SALMON SALMON	July 1-July 31 Sept. 16-Oct. 31	Min. size 12". Daily limit 2 SOCKEYE only. Open only downstream from a point 200' above the east bank of the Baker River. Min. size 12". Daily limit 4 of which no more than 3 may be COHO and no more than 2 may be CHUM. Release CHINOOK.	
	SALMON	Nov. 1-Dec. 31	Min. size 12". Daily limit 2. Release CHINOOK.	
from Cascade River to Bacon Creek		· ·	n-buoyant lure restriction July 1-Nov. 30.	
	TROUT Dolly Varden/bull trout Other Game Fish All Game Fish	June 1-Mar. 15	Min. size 14". Daily limit 2. Min. size 20". May be retained as part of TROUT daily limit. Statewide min. size/daily limit. Catch-and-release. Selective gear rules, except lawful to fish from a floating device equipped with a motor, but not while under power.	
from Bacon Creek to Gorge Dam			verhouse at Newhalem to Gorge Dam. n-buoyant lure restriction July 1-Nov. 30.	
	TROUT Dolly Varden/bull trout Other Game Fish	June 1-Feb. 29 June 1-Feb. 29 June 1-Feb. 29	Min. size 14". Daily limit 2. Min. size 20". May be retained as part of TROUT daily limit. Statewide min. size/daily limit.	
SKAMOKAWA CREEK (Wahkiakum Co.) mouth (Hwy. 4 Bridge) to forks below Oatfield and Middle Valley Rd.	STEELHEAD	Nov. 1-Mar. 15	Min. size 20". Daily limit 2 hatchery STEELHEAD only.	
SKATE CREEK (Lewis Co.) (tributary to Cowlitz River)	TROUT Other Game Fish	June 1-Oct. 31 June 1-Oct. 31	Min. size 8". Daily limit 5. No more than 1 over 12" may be retained. Statewide min. size/daily limit.	
SKOKOMISH RIVER (Mason Co.) from mouth to Hwy. 101 Bridge	ALL SPECIES - night closure and non-buoyant lure restriction and single barbless hooks required Aug. 1-Nov. 30.			
(continued on next page)	All Game Fish SALMON	June 1-Feb. 29 Aug. 1-Sept. 30	Catch-and-release except up to 2 hatchery STEELHEAD may be retained. Min. size 12". Daily limit 1. Release CHUM.	
137	I in the Special Ru	<u> </u>		

WATER	SPECIES	SEASON	ADDITIONAL RULES
SKOKOMISH RIVER (cont.)	SALMON	Oct. 1-Dec. 15	Min. size 12". Daily limit 6. No more than 4 adults may be retained of which only 1 may be an adult CHINOOK. Release CHUM Oct. 1-15.
from Hwy. 101 Bridge to forks	All Game Fish	June 1-Feb. 29	Catch-and-release except up to 2 hatchery STEELHEAD may be retained.
SKOKOMISH RIVER, NORTH FORK (Mason Co.) from mouth to lower dam	All Game Fish	June 1-Feb. 29	Catch-and-release except up to 2 hatchery STEELHEAD may be retained.
North Fork above Lake Cushman to Olympic National Park boundary	TROUT Other Game Fish	June 1-Aug. 31 June 1-Aug. 31	Catch-and-release. Selective gear rules. Statewide min. size/daily limit. Selective gear rules.
SKOKOMISH RIVER, SOUTH FORK (Mason Co.) from mouth to Rule Creek	CLOSED WATER	S - from Church Cr	eek to Rule Creek.
	All Game Fish	June 1-Feb. 29	Catch-and-relese exept up to 2 hatchery STEELHEAD may be retained.
from Rule Creek upstream	TROUT Other Game Fish	June 1-Oct. 31 June 1-Oct. 31	Min. size 12". Daily limit 2. Selective gear rules. Statewide min. size/daily limit. Selective gear rules.
SKOOKUM CREEK (Mason Co.) The mouth is defined as a line 400 yards downstream of the old railroad bridge. Marine Area 13 rules apply below the mouth.	TROUT Other Game Fish	June 1-Oct. 31 June 1-Oct. 31	Min. size 14". Daily limit 2. Statewide min. size/daily limit.
SKOOKUMCHUCK RIVER (Thurston Co.) (see also Skookumchuck	ALL SPECIES - n	ight closure and sin	ngle barbless hooks required Aug. 16-Nov. 30.
Reservoir) from mouth to 400' below outlet of PP&L Dept. of Fish and	TROUT Other Game Fish SALMON SALMON	June 1-Apr. 30 June 1-Apr. 30 Oct. 16-Nov. 30 Dec. 1-Feb. 29	Min. size 14". Daily limit 2. Statewide min. size/daily limit. Min. size 12". Daily limit 6. No more than 2 adults may be retained. Release adult CHINOOK. Min. size 12". Daily limit 6. No more than 2 adults may be retained. Release adult CHINOOK and wild adult COHO.
from Skookumchuck Reservoir	TROUT	June 1-Oct. 31	Min. size 12". Daily limit 2. Selective gear rules.
upstream and all tributaries	Other Game Fish	June 1-Oct. 31	Statewide min. size/daily limit. Selective gear rules.
SKYKOMISH RIVER (Snohomish Co.) mouth to Lewis St. Bridge in Monroe	device prohibited	Nov. 1-Feb. 29 from	n-buoyant lure restriction Aug. 1-Nov. 30. Fishing from any floating boat ramp below Lewis St. Bridge at Monroe to 2500' downstream.
	TROUT Dolly Varden/bull trout Other Game Fish All Game Fish SALMON	June 1-Feb. 29 June 1-Feb. 29 June 1-Feb. 29 Mar. 1-Apr. 30 Sept. 1-Dec. 31	Min. size 14". Daily limit 2. Min. size 20". May be retained as part of TROUT daily limit. Statewide min. size/daily limit. Catch-and-release. Selective gear rules. Min. size 12". Daily limit 4. No more than a total of 2 may be COHO and CHUM. Release CHINOOK.
Lewis St. Bridge in Monroe to	ALL SPECIES - 1	night closure and no	on-buoyant lure restriction June 1-Nov. 30.
Wallace River	TROUT Dolly Varden/bull trout Other Game Fish All Game Fish SALMON SALMON		Min. size 14". Daily limit 2. Min. size 20". May be retained as part of TROUT daily limit. Statewide min. size/daily limit. Catch-and-release. Selective gear rules. Open only downstream of the mouth of the Sultan River Min. size 12". Daily limit 1 hatchery CHINOOK only. Min. size 12". Daily limit 4. No more than a total of 2 may be COHO
			and CHUM. Release CHINOOK.
Wallace River to forks	Aug. 1. ALL SPECIES - n	•	ream to 1000' downstream of Reiter Ponds outlet June 1 to 8:00 a.m. n-buoyant lure restriction Aug. 1-Nov. 30. Fishing from any floating Mar. 31.
	TROUT Dolly Varden/bull trout Other Game Fish SALMON	June 1-Feb. 29 June 1-Feb. 29 June 1-Feb. 29 Sept. 1-Dec. 31	Min. size 14". Daily limit 2. Min. size 20". May be retained as part of TROUT daily limit. Statewide min. size/daily limit. Min size 12". Daily limit 4. No more than a total of 2 may be COHO and CHUM. Release CHINOOK.
SKYKOMISH RIVER, NORTH FORK (Snohomish Co.) from mouth to Deer Falls (about1/4 mile upstream of Goblin			nstream of Bear Creek Falls to Deer Falls. n-buoyant lure restriction Aug. 1-Nov. 30.
Creek)	TROUT Other Game Fish	June 1-Feb. 29 June 1-Feb. 29	Min. size 14". Daily limit 2. Statewide min. size/daily limit.
from Deer Falls upstream	All Game Fish	June 1-Oct. 31	Statewide min. size/daily limit.

WATER	SPECIES	SEASON	ADDITIONAL RULES
SKYKOMISH RIVER, SOUTH FORK (King/Snohomish Co.) from mouth to	ALL SPECIES - ni CLOSED WATER	ght closure and nor S - from Sunset Fa	n-buoyant lure restriction Aug. 1-Nov. 30. Ils Fishway to 600' downstream of fishway.
Sunšet Falls Fishwaý	TROUT Other Game Fish	June 1-Feb. 29 June 1-Feb. 29	Min. size 14". Daily limit 2. Statewide min. size/daily limit.
from Sunset Falls upstream	TROUT Other Game Fish WHITEFISH	June 1-Nov. 30 June 1-Nov. 30 Dec. 1-Feb. 29	Min. size 14". Daily limit 2. Selectve gear rules. Statewide min. size/daily limit. Selectve gear rules. No min. size. Daily limit 15 WHITEFISH only.
SMITH CREEK (Pacific Co.) from mouth to Hwy. 101 Bridge	ALL SPECIES - n	ight closure and sin	ngle barbless hooks required Aug. 16-Nov. 30.
mount to riwy. To r Bhage	All Game Fish	June 1-Feb. 29	Catch-and-release except up to 2 hatchery STEELHEAD may be retained.
	SALMON	Sept. 1-Nov. 30	Min. size 12". Daily limit 6. No more than 2 adults may be retained. of which no more than 1 may be a wild adult COHO. Release adult CHINOOK.
	STURGEON	Year-round	Min. size 42". Max. size 60". Daily limit 1.
from Hwy. 101 Bridge upstream	All Game Fish	June 1-Feb. 29	Catch-and-release except up to 2 hatchery STEELHEAD may be retained.
SNOHOMISH RIVER (Snohomish Co.) from mouth (Burlington Northern	ALL SPECIES - ni	ght closure and nor	n-buoyant lure restriction Aug. 1-Nov. 30.
Railroad Bridges) (including all channels, sloughs, and interconnected waterways) upstream to confluence of the Skykomish and Snoqualmie rivers (all channels)	TROUT Dolly Varden/bull trout Other Game Fish SALMON STURGEON	June 1-Feb. 29 June 1-Feb. 29 June 1-Feb. 29 Aug. 16-Dec. 31 Year-round	Min. size 14". Daily limit 2. Min. size 20". May be retained as part of TROUT daily limit. Statewide min. size/daily limit. Min. size 12". Daily limit 4. No more than a total of 2 may be COHO and CHUM. Release CHINOOK. Min. size 42". Max. size 60". Daily limit 1. CLOSED to fishing for STURGEON upstream of Hwy. 2 Bridge Mar. 1-May. 31.
SNOQUALMIE RIVER (King Co.) from mouth to Snoqualmie Falls	Plant #2 building (ALL SPECIES - n allowed. Fishing f	north bank). ight closure Sept. 1	wer tunnel at falls and within 50' of any point on Puget Power's lower -Nov. 30. Selective gear rules June 1-Nov. 30, except motors vice prohibited Nov. 1-Feb. 29 from boat ramp at Plumb access to).
	TROUT Other Game Fish SALMON	June 1-Feb. 29 June 1-Feb. 29 Sept. 1-Dec. 31	Min. size 14". Daily limit 2. Statewide min. size/daily limit. Min. size 12". Daily limit 2. Release CHINOOK and PINK.
from Snoqualmie Falls upstream, including the North and South Forks	TROUT Other Game Fish All Game Fish	June 1-Oct. 31 June 1-Oct. 31 Nov. 1-May 31	Min size 10". Daily limit 2. Selective gear rules. Statewide min. size/daily limit. Selective gear rules. Catch-and-release. Selective gear rules.
Middle Fork Snoqualmie from mouth, including upstream and all tributaries except Pratt and Taylor rivers	All Game Fish	Year-round	Catch-and-release. Selective gear rules.
SNOW CREEK (Jefferson Co.) and all tributaries including Crocker Lake	CLOSED WATER	S	
SOL DUC RIVER (Clallam Co.) from mouth to concrete pump station at Sol Duc Hatchery	TROUT TROUT Other Game Fish SALMON SALMON	May 1-May 31 June 1-Apr. 30 June 1-Apr. 30 Mar. 1-Aug. 31 Sept. 1-Nov. 30	Catch-and-release except up to 2 hatchery STEELHEAD may be retained. Min. size 14". Daily limit 2. 1 wild STEELHEAD per day may be retained Dec. 1-Apr. 30. Statewide min. size/daily limit. Min. size 12". Daily limit 6. No more than 2 adults may be retained. Release wild adult CHINOOK and wild adult COHO. Min. size 12". Daily limit 6. No more than 3 adults may be retained. No more than a total of 2 adults may be CHINOOK and wild COHO.
from concrete pump station at Sol Duc Hatchery to Hwy. 101 Bridge downstream of Snider Creek	TROUT Other Game Fish	June 1-Apr. 30 June 1-Apr. 30	Min. size 14". Daily limit 2. Selective gear rules Nov. 1-Apr. 30. Statewide min. size/daily limit. Selective gear rules Nov. 1-Apr. 30.
from Hwy. 101 Bridge downstream of Snider Creek to Olympic National Park boundary	TROUT Other Game Fish	June 1-Oct. 31 June 1-Oct. 31	Min. size 14". Daily limit 2. Selective gear rules. Statewide min. size/daily limit. Selective gear rules.
SOOES RIVER (Clallam Co.) (Suez River)	TROUT Other Game Fish	June 1-Feb. 29 June 1-Feb. 29	Min. size 14". Daily limit 2. Statewide min. size/daily limit.
SOOS CREEK (King Co.) from mouth to	ALL SPECIES - ni	ght closure Sept. 1-	Oct. 31.
continued on next page)	TROUT Other Game Fish	June 1-Aug. 31 June 1-Aug. 31	Min. size 14". Daily limit 2. Statewide min. size/daily limit.

MATER	CDECUE	CEACON!	ADDITIONAL DILLEC	
WATER	SPECIES	SEASON	ADDITIONAL RULES	
SOOS CREEK (cont.)	SALMON	Oct. 11-Nov. 2	Juveniles anglers only (under 15 years old). Min. size 12". Daily limit 2 COHO only. Only 1 single hook may be used.	
from bridge near hatchery residence to salmon hatchery rack	Other Game Fish		Min. size 14". Daily limit 2. Statewide min. size/daily limit.	
SOUTH PRAIRIE CREEK (Pierce Co.)	CLOSED WATER	S - from mouth to F	Page Creek.	
STETATTLE CREEK (Whatcom Co.)	CLOSED WATERS - from mouth to Bucket Creek (about 1-1/2 miles upstream).			
STEVENS CREEK (Grays Harbor Co.) mouth to Hwy. 101 Bridge	TROUT Other Game Fish	June 1-Feb. 29 June 1-Feb. 29	Min. size 14". Daily limit 2. Statewide min. size/daily limit.	
STILLAGUAMISH RIVER (Snohomish	ALL SPECIES - n	ight closure and no	n-buoyant lure restriction Aug. 1-Nov. 30.	
Co.) and all sloughs downstream of Warm Beach-Stanwood Hwy.	TROUT Other Game Fish SALMON	Year-round Year-round Sept. 1-Dec. 31	Min. size 14". Daily limit 2. Statewide min. size/daily limit. Min. size 12". Daily limit 4. No more than a total of 2 may be COHO and CHUM. Release CHINOOK.	
from Warm Beach-Stanwood Hwy. upstream to forks			rol structure/barrier dam (downstream of I-5) downstream 200' . Nov. 30 and selective gear rules except motors allowed	
	All Game Fish TROUT Other Game Fish SALMON	June 1-Nov. 30 Dec. 1-Feb. 29 Dec. 1-Feb. 29 Sept. 1-Dec. 31	Catch-and-release except up to 2 hatchery STEELHEAD may be retained. Min. size 14". Daily limit 2. Statewide min. size/daily limit. Min. size 12". Daily limit 4. No more than a total of 2 may be COHO and CHUM. Release CHINOOK.	
STILLAGUAMISH RIVER, NORTH FORK (Snohomish Co.) from mouth to Swede Heaven Bridge	device equipped v	vith a motor prohibit	n-buoyant lure restriction Aug. 1-Nov. 30. Fishing from any floating ted upstream of the Hwy 530 Bridge at mile post 28.8 (Cicero Bridge). oped with a motor prohibited downstream from the Hwy 530 Bridge.	
	All Game Fish TROUT Other Game Fish	Mar. 1-Nov. 30 Dec. 1-Feb. 29 Dec. 1-Feb. 29	Fly fishing and catch-and-release except up to 2 hatchery STEELHEAD may be retained. Min. size 14". Daily limit 2. Statewide min. size/daily limit.	
STILLAGUAMISH RIVER, SOUTH FORK (Snohomish Co.) from mouth to Mt. Loop Hwy. Bridge (above Granite	CLOSED WATERS - from 400' below fishway outlet upstream to Mt. Loop Hwy. Bridge (above Granite Falls). ALL SPECIES - night closure and non-buoyant lure restriction Aug. 1-Nov. 30.			
Falls)	TROUT Other Game Fish	June 1-Feb. 29 June 1-Feb. 29	Min. size 14". Daily limit 2. Statewide min. size/daily limit.	
from Mt. Loop Hwy. Bridge (above	ALL SPECIES - n	ight closure and no	n-buoyant lure restriction Aug. 1-Nov. 30.	
Granite Falls) upstream	All Game Fish	June 1-Nov. 30	Statewide min. size/daily limit.	
STUCK RIVER		See White River	(page 49).	
SUIATTLE RIVER (Skagit Co.)	TROUT Dolly Varden/bull trout Other Game Fish	June 1-Oct. 31 June 1-Oct. 31 June 1-Oct. 31	Min. size 8". Daily limit 2. Min. size 20". May be retained as part the TROUT daily limit. Statewide min. size/daily limit.	
SULTAN RIVER (Snohomish Co.) from mouth to diversion dam at River Mile	CLOSED WATERS - from diversion dam at River Mile 9.7 downstream 400'.			
9.7	TROUT Dolly Varden/bull trout Other Game Fish	June 1-Feb. 29 June 1-Feb. 29 June 1-Feb. 29	Min. size 14". Daily limit 2. Min. size 20". May be retained as part the TROUT daily limit. Statewide min. size/daily limit.	
SULTAN RIVER NORTH AND SOUTH FORKS (Snohomish Co.)	CLOSED WATERS			
SUNDAY CREEK (King Co.) (tributary to North Fork Snoqualmie River)	CLOSED WATERS (Note: Sunday Lake open year-round).			
SWAMP CREEK (Snohomish/King Co.) (tributary to Sammamish River)	CLOSED WATERS			
TAHUYA RIVER (Mason Co.) from	ALL SPECIES - single barbless hooks required Sept. 16-Oct. 31			
mouth to marker àpproximatély1 mile above North Shore Rd. bridge	All Game Fish	June 1-Feb. 29	Catch-and-release. Selective gear rules June 1-Sept. 15 and Nov.1-Feb 29.	
(continued on next page)	SALMON	Sept. 16-Oct. 31	Min. size 12". Daily limit 2 COHO only.	

WATER	SPECIES	SEASON	ADDITIONAL RULES	
TAHUYA RIVER (cont.) from marker	All Game Fish	June 1-Feb. 29	Catch-and-release. Selective gear rules.	
approximately 1 mile above North Shore Rd. bridge to Bear Creek-Dewatto Rd. crossing				
from Bear Creek-Dewatto Rd. crossing upstream	All Game Fish	June 1-Oct. 31	Catch-and-release. Selective gear rules.	
TATE CREEK (King Co.) (tributary to North Fork Snoqualmie River)	CLOSED WATER	S		
TAYLOR RIVER (King Co.) (tributary to Middle Fork Snoqualmie)	All Game Fish	June 1-Oct. 31	Catch-and-release. Selective gear rules.	
THORNTON CREEK (King Co.) (tributary to Lake Washington)	CLOSED WATER	S		
TIBBETTS CREEK (King Co.) (tributary to Lake Sammamish)	CLOSED WATER	S		
TILTON RIVER (Lewis Co.) from mouth to West Fork	TROUT Other Game Fish SALMON	June 1-Mar. 31 June 1-Mar. 31 June 1-Dec. 31	Min. size 8". Daily limit 5. No more than 1 over 12" may be retained. Statewide min. size/daily limit. Min. size 12". Daily limit 6. No more than 2 adults may be retained. Release wild COHO.	
TILTON RIVER, EAST, NORTH SOUTH AND WEST FORKS (Lewis Co.)	TROUT Other Game Fish	June 1-Oct. 31 June 1-Oct. 31	Min. size 12". Daily limit 2. Selective gear rules. Statewide min. size/daily limit. Selective gear rules.	
TOKUL CREEK (King Co.) from mouth to railroad trestle	railroad trestle (RI	√l 1.1).	ole boundary marker (approximately 700' upstream of mouth) to 00 p.m7:00 a.m. and non-buoyant lure restriction Dec. 1-Feb. 29.	
	TROUT Other Game Fish	Dec. 1-Feb. 29 Dec. 1-Feb. 29	Min. size 14". Daily limit 2. Statewide min. size/daily limit.	
TOLT RIVER (King Co.) from mouth to USGS trolley cable near confluence of North and South forks	CLOSED WATERS - from USGS trolley cable to the falls in Section 21, Township 26N, Range 8E on North Fork, and to dam on South Fork.			
	TROUT Other Game Fish	June 1-Feb. 29 June 1-Feb. 29	Min. size 14". Daily limit 2. Selective gear rules June 1-Nov. 30. Statewide min. size/daily limit. Selective gear rules June 1-Nov. 30.	
TOLT RIVER, NORTH FORK (King Co.) from falls upstream in Section 26	All Game Fish	June 1-Oct. 31	Catch-and-release. Selective gear rules.	
TOLT RIVER, SOUTH FORK (King Co.) from dam upstream	TROUT Other Game Fish	June 1-Oct. 31 June 1-Oct. 31	Min size 10". Daily limit 2. Selective gear rules. Statewide min. size/daily limit. Selective gear rules.	
TOUTLE RIVER (Cowlitz Co.) from mouth to forks	STEELHEAD SALMON	June 1-Nov. 30 Aug. 1-Nov. 30	Min. size 20". Daily limit 2 hatchery STEELHEAD only. Min. size 12". Daily limit 6. No more than 3 adults may be retained of which no more than 2 may be adult CHINOOK. Release wild COHO, and CHUM.	
TOUTLE RIVER, NORTH FORK		S - from the posted	deadline downstream of the fish collection facility upstream, and all	
(Cowlitz Co.)	tributaries. ALL SPECIES - n mouth of the Gree	ight closure and no n River Sept. 1-Oc	on-buoyant lure restriction from confluence with South Fork to the t. 15.	
	STEELHEAD SALMON	June 1-Nov. 30 Aug. 1-Nov. 30	Min. size 20". Daily limit 2 hatchery STEELHEAD only. Min. size 12". Daily limit 6. No more than 3 adults may be retained, of which no more than 2 may be adult CHINOOK. Release wild COHO, and CHUM. From Kidd Valley Bridge near Hwy. 504 upstream release CHINOOK Oct. 1-Nov. 30.	
TOUTLE RIVER, SOUTH FORK	CLOSED WATER	S - all tributaries.		
(Cowlitz Co.) mouth to 4100 Rd. Bridge	STEELHEAD	June 1-Mar. 31	Min. size 20". Daily limit 2 hatchery STEELHEAD only. Selective gear rules Dec. 1-Mar. 31.	
from 4100 Rd. Bridge upstream to	CLOSED WATER	S - all tributaries.		
source	STEELHEAD	June 1-Nov. 30	Min. size 20". Daily limit 2 hatchery STEELHEAD only.	
TROUT CREEK (Skamania Co.) (tributary to Wind River)	CLOSED WATER	S		

WATER	SPECIES	SEASON	ADDITIONAL RULES
TYE RIVER (King Co.) from Foss River	TROUT	June 1-Oct. 31	Min. size 14". Daily limit 2. Selective gear rules June 1-Oct. 31.
to Alpine Falls	Other Game Fish WHITEFISH	June 1-Oct. 31 Nov. 1-Feb. 29	See statewide rulés . Selective gear rules June 1-Oct. 31. No min. size. Daily limit 15 WHITEFISH only.
from Alpine Falls upstream	TROUT Other Game Fish	June 1-Oct. 31 June 1-Oct. 31	Min size 10". Daily limit 2. Statewide min. size/daily limit.
UNCLE JOHN CREEK (Mason Co.)	CLOSED WATER	S	
UNION RIVER (Mason Co.) from mouth to North Shore Rd. Bridge	All Game Fish	June 1-Feb. 29	Catch-and-release.
from North Shore Rd. Bridge to the lower bridge on the Old Belfair Hwy.	All Game Fish All Game Fish	June 1-Aug. 15 Nov. 1-Feb. 29	Catch-and-release. Selective gear rules. Catch-and-release. Selective gear rules.
from lower bridge on the Old Belfair Hwy. upstream	CLOSED WATER	S - from watershed	boundary upstream (including all tributaries).
riwy. upstream	All Game Fish	June 1-Oct. 31	Catch-and-release. Selective gear rules.
VALLEY CREEK (Clallam Co.)	Juveniles only (u	nder 15 years old).
	All Game Fish	June 1-Oct. 31	Statewide min. size/daily limit.
VANCE CREEK (Mason Co.)	TROUT Other Game Fish	June 1-Oct. 31 June 1-Oct. 31	Min. size 14". Daily limit 2. Statewide min. size/daily limit.
VAN WINKLE CREEK (Grays Harbor	ALL SPECIES - ni	ght closure and nor	n-buoyant lure restriction Aug. 16-Nov. 30.
Co.) mouth to 400' below outlet of Lake Aberdeen Hatchery	All Game Fish SALMON	June 1-Oct. 31 Sept. 1-Jan. 31	Min. size 14". Daily limit 2. Min. size 12". Daily limit 6. No more than 2 adults may be retained. Release adult CHINOOK, wild adult COHO, and CHUM.
VOIGHT CREEK (Pierce Co.)	CLOSED WATER	S - from mouth to H	Hwy. 162 Bridge.
WADDELL CREEK		See Black River	(page 25).
WALLACE RIVER (Snohomish Co.) from mouth (furthest downstream railroad bridge) to 200' upstream of water intake of salmon hatchery	upstream of water	intake of salmon h	gton-Northern Railroad Bridge downstream of Hwy. 2 to 200' atchery June 1-Aug. 31. ating device prohibited Nov. 1-Feb. 29.
water make or samon nateriery	TROUT Dolly Varden/bull trout Other Game Fish SALMON	June 1-Feb. 29 June 1-Feb. 29 June 1-Feb. 29 Sept. 1-Nov. 30	Min. size 14". Daily limit 2. Min. size 20". May be retained as part of TROUT daily limit. Statewide min. size/daily limit. Min. size 12". Daily limit 2 COHO only.
from 200' upstream of water intake	ALL SPECIES - F	ishing from any floa	ating device prohibited Nov. 1-Feb. 29.
of salmon hatchery to Olney Creek	TROUT Dolly Varden/bull trout Other Game Fish	Nov. 1-Feb. 29 Nov. 1-Feb. 29 Nov. 1-Feb. 29	Min. size 14". Daily limit 2. Min. size 20". May be retained as part of TROUT daily limit. Statewide min. size/daily limit.
WASHOUGAL RIVER (Clark Co.) from mouth to Mt. Norway Bridge at Vernon Rd.	the Washougal Riv	ver to the east end	e projected from the James River pumphouse southeasterly across of the Hwy. 14 Bridge at the upper end of Lady Island. on-buoyant lure restriction and line and weight and lure or bait must be 31.
	TROUT Other Game Fish STEELHEAD	June 1-Mar. 15 June 1-Mar. 15 Apr. 16-May 31	Catch-and-release except up to 2 hatchery steelhead may be retained. Statewide min. size/daily limit. Min. size 20". Daily limit 2 hatchery STEELHEAD only. Selective
	SALMON	Aug. 1-Mar. 15	gear rules. Min. size 12". Daily limit 6. No more than 3 adults may be retained, of which no more than 2 may be adult CHINOOK. Release wild COHO, and CHUM. Upstream of Little Washougal River release CHINOOK Oct. 1-Dec. 31.
from Mt. Norway Bridge upstream	ALL SPECIES - n	S - from bridge at Sight closure and nong (not stationary) S	Salmon Falls upstream including all tributaries. on-buoyant lure restriction Sept. 1-Oct. 31. Line and weight and lure or Sept. 1-Oct. 31.
	TROUT Other Game Fish SALMON	June 1-Mar. 15 June 1-Mar. 15 Aug. 1-Mar. 15	Catch-and-release except up to 2 hatchery steelhead may be retained. Statewide min. size/daily limit. Min. size 12". Daily limit 6. No more than 3 adults may be retained, of which no more than 2 may be adult CHINOOK. Release wild COHO, and CHUM. Release CHINOOK Oct. 1-Dec 31.
WASHOUGAL RIVER, WEST	CLOSED WATER	S - from mouth to w	vater intake at WDFW Hatchery.
(NORTH) FORK (Clark/Skamania Co.)	TROUT Other Game Fish	June 1-Mar. 15 June 1-Mar. 15	Catch-and-release except up to 2 hatchery steelhead may be retained. Statewide min. size/daily limit.

WATER	SPECIES	SEASON	ADDITIONAL RULES		
WEST TWIN RIVER (Clallam Co.)	TROUT Other Game Fish		Min. size 14". Daily limit 2. Statewide min. size/daily limit.		
WHATCOM CREEK (Whatcom Co.) from mouth to yellow markers below foot bridge below Dupont St. in Bellingham	Terminal to the so	uthernmost point of	ne flashing light at the southwest end of the Port of Bellingham North the dike surrounding the Georgia Pacific treatment pond. n-buoyant lure restriction Aug. 1-Dec. 31.		
	TROUT Other Game Fish SALMON	June 1-Feb. 29 June 1-Feb. 29 Aug. 1-Dec. 31	Min. size 14". Daily limit 2. Statewide min. size/daily limit. Min. size 12". Daily limit 6. No more than 2 adults may be retained.		
from footbridge below Dupont St. to stone bridge at Whatcom Falls Park			. Bridge to the stone bridge at Whatcom Falls Park. n-buoyant lure restriction Aug. 1-Dec. 31.		
	TROUT Other Game Fish	June 1-Feb. 29 June 1-Feb. 29	Min. size 14". Daily limit 2. Statewide min. size/daily limit.		
from stone bridge at Whatcom Falls Park to Lake Whatcom		ight closure and no inder 15 years old)	n-buoyant lure restriction Aug. 1-Oct. 31.		
	TROUT Other Game Fish	Last Sat. in AprOct. 31 Last Sat. in AprOct. 31	No min. size. Daily limit 2 Statewide min. size/daily limit.		
WHITE (STUCK) RIVER (Pierce Co.)	ALL SPECIES - n	ight closure and nor	-buoyant lure restriction Oct. 1-Nov. 30.		
from mouth to R St. Bridge in Auburn	TROUT Other Game Fish	Oct. 1-Feb. 29 Oct. 1-Feb. 29	Min. size 14". Daily limit 2. Statewide min. size/daily limit.		
from R St. Bridge in Auburn to Hwy. 410 Bridge at Buckley	CLOSED WATER ALL SPECIES - n	S - Puget Power ca	inal including screen bypass channel above screen at Dingle Basin. n-buoyant lure restriction Oct. 1-Oct. 31.		
	TROUT Other Game Fish	Oct. 1-Oct. 31 Oct. 1-Oct. 31	Min. size 14". Daily limit 2. Statewide min. size/daily limit.		
from Weyerhaeuser 6000 Rd.	ALL SPECIES - n	ALL SPECIES - night closure and non-buoyant lure restriction Oct. 1-Nov. 30.			
Bridge (Bridge Camp) upstream	All Game Fish WHITEFISH	June 1-Oct. 31 Nov. 1-Jan. 31	Statewide min. size/daily limit. No min. size. Daily limit 15 WHITEFISH only.		
WHITECHUCK RIVER (Snohomish Co.)	TROUT Dolly Varden/bull trout Other Game Fish		Min. size 8". Daily limit 2. Min. size 20". May be retained as part of TROUT daily limit. Statewide min. size/daily limit.		
WILLAPA RIVER (Pacific Co.) from mouth (Dept. of Fish and Wildlife boat launch in South Bend) to Hwy. 6 Bridge	ALL SPECIES - night closure and single barbless hooks required Aug. 16-Nov. 30. Line and weight and lure or bait must be moving (not stationary) Aug. 16-Nov. 30. Fishing from any floating device prohibited Nov. 1-Mar. 31 from bridge on Willapa Rd. (Camp One Bridge) to Fork Creek.				
approximately 2 miles below mouth of Trap Creek	All Game Fish	June 1-Mar. 31	Catch-and-release except up to 2 hatchery STEELHEAD may be		
	SALMON	Aug. 1-Jan. 31	retained. Min. size 12". Daily limit 6. No more than 3 adults may be retained of which no more than 1 may be a wild adult COHO. No more than 2		
	STURGEON	Year-round	adult CHINOOK. No more than 2 CHUM. Min. size 42". Max. size 60". Daily limit 1.		
from Hwy. 6 Bridge to Fork Creek	lure or bait must b	e moving (not static	gle barbless hooks required Aug. 16-Nov. 30. Line and weight and onary) Aug. 16-Nov. 30. Fishing from any floating device prohibited a Rd. (Camp One Bridge) to Fork Creek.		
	All Game Fish	June 1-Mar. 31	Catch-and-release except up to 2 hatchery STEELHEAD may be		
	SALMON	Oct. 16-Jan. 31	retained. Min. size 12". Daily limit 6. No more than 3 adults may be retained of which no more than 1 may be a wild adult COHO. No more than 2 adult CHINOOK. No more than 2 CHUM.		
from Fork Creek upstream	ALL SPECIES - n	ight closure and no	n-buoyant lure restriction Aug. 16-Oct. 31.		
·	All Game Fish	June 1-Oct. 31	Catch-and-release. Selective gear rules.		
WILLAPA RIVER, SOUTH FORK (Pacific Co.)	ALL SPECIES - n		stream 400' n-buoyant lure restriction Aug. 16-Nov. 30.		
	All Game Fish	June 1-Feb. 29	Catch-and-release except up to 2 hatchery STEELHEAD may be retained.		
WILLIAMS CREEK (Pacific Co.)	All Game Fish	June 1-Feb. 29	Catch-and-release. Selective gear rules.		

WATER	SPECIES	SEASON	ADDITIONAL RULES
WIND RIVER (Skamania Co.) from mouth (boundary line/ markers) to Burlington-Northern Railroad Bridge	ALL SPECIES - ni restriction Aug. 1-0	ight closure and non Oct. 31.	-buoyant lure restriction May 1-June 30 and non-buoyant lure
3.	SALMON & STEELHEAD	May 1-June 30	Min. size 12" for SALMON. Min. size 20" for STEELHEAD. Daily limit is a total of 2 SALMON or hatchery STEELHEAD.
	TROUT Other Game Fish SALMON	Aug. 1-Oct. 31	Min. size 14". Daily limit 2. Statewide min. size/daily limit. Min. size 12". Daily limit 6. No more than 2 adults may be retained.
from Burlington-Northern Railroad Bridge to 100' above Shipherd Falls	CLOSED WATER ALL SPECIES - n Aug. 1-Oct.31.	S - from 400' below ight closure and nor	to 100' above Shipherd Falls. n-buoyant lure restriction May 1-June 30. Non-buoyant lure restriction
	SALMON & STEELHEAD SALMON	May 1-June 30 Aug. 1-Oct. 31	Min. size 12" for SALMON. Min. size 20" for STEELHEAD. Daily limit is a total of 2 SALMON or hatchery STEELHEAD. Min. size 12". Daily limit 6. No more than 2 adults may be retained. Release CHINOOK.
	TROUT Other Game Fish	July 1-Mar. 15 July 1-Mar. 15	Min. size 14". Daily limit 2. Statewide min. size/daily limit.
from 100' above Shipherd Falls upstream	CLOSED WATER Fish Hatchery ups ALL SPECIES - n	S - from a boundary tream, including all ight closure and no	y marker approximately 800 yards downstream of Carson National tributaries and from 400' below to 100' above the coffer dam. n-buoyant lure restriction May 1-June 30.
	SALMON & STEELHEAD	May 1-June 30	Min. size 12" for SALMON. Min. size 20" for STEELHEAD. Daily limit is a total of 2 SALMON or hatchery STEELHEAD.
WINSTON CREEK (Lewis Co.) (tributary to Cowlitz River)	TROUT Other Game Fish	June 1-Oct. 31 June 1-Oct. 31	Min. size 10" Daily limit 2. Selective gear rules. Statewide min. size/daily limit. Selective gear rules.
WISHKAH RIVER (Grays Harbor Co.) from mouth to WEST FORK	ALL SPECIES - S	ingle barbless hook	s required Aug. 16-Nov. 30.
HOIT HOURT O WEST TORK	TROUT Other Game Fish SALMON	June 1-Mar. 31 June 1-Mar. 31 Oct. 1-Nov. 30	Min. size 14". Daily limit 2. Statewide min. size/daily limit. Min. size 12". Daily limit 6. No more than 2 adults may be retained. Release adult CHINOOK.
from mouth of WEST FORK to 400' below the outlet of Wishkah rearing ponds	CLOSED WATER below outlet chann		shkah Rearing Ponds (formerly Mayr Bros.) downstream to 400'
ponds	TROUT Other Game Fish	June 1-Mar. 31 June 1-Mar. 31	Min. size 14". Daily limit 2. Statewide min. size/daily limit.
from dam upstream	TROUT Other Game Fish	June 1-Oct. 31 June 1-Oct. 31	Min. size 14". Daily limit 2. Statewide min. size/daily limit.
WISHKAH RIVER, EAST FORK (Grays Harbor Co.)	TROUT Other Game Fish	June 1-Oct. 31 June 1-Oct. 31	Min. size 14". Daily limit 2. Release wild CUTTHROAT. Statewide min. size/daily limit.
WISHKAH RIVER, WEST FORK (Grays Harbor Co.)	TROUT Other Game Fish	June 1-Oct. 31 June 1-Oct. 31	Min. size 14". Daily limit 2. Release wild CUTTHROAT. Statewide min. size/daily limit.
WOODLAND CREEK (Thurston Co.)	TROUT Other Game Fish	June 1-Oct. 31 June 1-Oct. 31	Min. size 14". Daily limit 2. Statewide min. size/daily limit.
WYNOOCHEE RIVER (Grays Harbor	ALL SPECIES - s	ingle barbless hook	s required Aug. 16-Nov. 30.
Co.) from mouth to 7400 Line Bridge above mouth of Schafer Creek	TROUT Other Game Fish SALMON	June 1-Mar. 31 June 1-Mar. 31 Oct. 1-Nov. 30	Min. size 14". Daily limit 2. Statewide min. size/daily limit. Min. size 12". Daily limit 6. No more than 2 adults may be retained.
	SALMON	Dec. 1-Jan. 31	Release adult CHÍNOOK. Min. size 12". Daily limit 6. No more than 2 adults may be retained of which no more than 1 may be a wild adult COHO. Release adult
	EULACHON	CLOSED	CHINOOK.
from 7400 Line Bridge above mouth of Schafer Creek upstream	CLOSED WATER downstream 400'.	S - from Wynooche	e Dam downstream 400' and from barrier dam near Grisdale
	TROUT Other Game Fish All Game Fish	June 1-Oct. 31 June 1-Oct. 31 Dec. 1-Mar. 31	Min. size 14". Daily limit 2. Selective gear rules. Statewide min. size/daily limit. Selective gear rules. Selective gear rules. Catch-and-release except up to 2 hatchery STEELHEAD may be retained. Fishing from a floating device
	EULACHON	CLOSED	prohibited.
YELLOWJACKET CREEK (Lewis Co.) (tributary to Cispus River)	TROUT Other Game Fish	June 1-Oct. 31 June 1-Oct. 31	Min. size 12". Daily limit 2. Selective gear rules. Statewide min. size/daily limit. Selective gear rules.

WATER ABERDEEN LAKE (Grays Harbor Co.)	All Game Fish	SEASON	ADDITIONAL RULES Statewide min. size/daily limit.
, , ,			
ALDRICH LAKE (Mason Co.)	All Game Fish	Last Sat. in AprOct. 31	Statewide min. size/daily limit.
ALDWELL LAKE (Clallam Co.)	ALL SPECIES - Se	elective gear rules,	except motors allowed.
	TROUT Other Game Fish	Last Sat. in AprOct. 31 Last Sat. in AprOct. 31	Min. size 12". Daily limit 2. Statewide min. size/daily limit.
ALEXANDER LAKE (Kitsap Co.)	CLOSED WATER	S	
AMERICAN LAKE (Pierce Co.)	All Game Fish	Year-round	Statewide min. size/daily limit. Chumming permitted.
ANDERSON LAKE (Jefferson Co.)	All Game Fish	Last Sat. in AprOct. 31	Statewide min. size/daily limit. Internal combustion engines prohibited. Catch-and-release. Selective gear rules Sept. 1-Oct. 31.
ARMSTRONG LAKE (Snohomish Co.)	All Game Fish	Last Sat. in AprOct. 31	Statewide min. size/daily limit.
BAKER LAKE (Whatcom Co.)	CLOSED WATER	S - area 200' in rad	ius around pump discharge at the south end of lake.
	TROUT Other Game Fish	Last Sat. in AprOct. 31 Last Sat. in AprOct. 31	Min. size 6". Maximum size 18". Daily limit 5. Statewide min. size/daily limit. Chumming permitted.
BATTLE GROUND LAKE (Clark Co.)	All Game Fish	Year-round	Statewide min. size/daily limit. No more than 2 TROUT over 20" may be retained. Internal combustion engines prohibited.
BAY LAKE (Pierce Co.)	All Game Fish	Last Sat. in AprOct. 31	Statewide min. size/daily limit.
BEAVER LAKE (Clallam Co.)	ALL SPECIES - Se	elective gear rules,	except electric motors allowed.
	TROUT Other Game Fish	Year-round Year-round	No min. size. Daily limit 1. Statewide min. size/daily limit.
BEAVER PONDS		See Westside Riv	vers - Special Rules (page 25).
BENSON LAKE (Mason Co.)	All Game Fish	Last Sat. in AprOct. 31	Statewide min. size/daily limit.
BIG LAKE (Skagit Co.)	All Game Fish SALMON	Year-round Year-round	Statewide min. size/daily limit. Landlocked SALMON rules apply.
BLACK LAKE (Pacific Co.)	All Game Fish	Last Sat. in AprOct. 31	Statewide min. size/daily limit.
BLUE LAKE (Cowlitz Co.)	All Game Fish	Last Sat. in AprOct. 31	Catch-and-release. Selective gear rules.
BOSWORTH LAKE (Snohomish Co.)	All Game Fish	Last Sat. in AprOct. 31	Statewide min. size/daily limit.
BOYLE LAKE (King Co.)	CLOSED WATER	S - inlet and outlet.	
	All Game Fish	Last Sat. in AprOct. 31	Statewide min. size/daily limit.
BRADLEY LAKE (Pierce Co.)	All Game Fish SALMON	Year-round Year-round	Statewide min. size/daily limit. Landlocked SALMON rules apply.
BRIDGES LAKE (King Co.)	CLOSED WATER	S - inlet and outlet.	
	All Game Fish	Last Sat. in AprOct. 31	Statewide min. size/daily limit.
BUCK LAKE (Kitsap Co.)	All Game Fish	Last Sat. in AprOct. 31	Statewide min. size/daily limit.
CADY LAKE (Mason Co.)	All Game Fish	Year-round	Catch-and-release and fly fishing only. Internal combustion engines prohibited.
CAIN LAKE (Whatcom Co.)	All Game Fish	Last Sat. in AprOct. 31	Statewide min. size/daily limit.
CALLIGAN LAKE (King Co.)	CLOSED WATER	S - all tributary strea	ams and upper 1/3 of outlet stream.
	All Game Fish	June 1-Oct. 31	Statewide min. size/daily limit.
		les all Statewide	

	0050150	054001	ADDITIONAL DUE TO	
WATER CAPITOL LAKE (Thurston Co.) from	SPECIES	SEASON	ADDITIONAL RULES west of set of markers on western shoreline of south basin of Capitol	
outlet to 400' below lowest Tumwater Falls (Deschutes River) fish ladder	Lake. The operation prior written author	on of all motorboats rization is first obtai	is prohibited in Capitol Lake north of railroad trestle crossing, unless need from the Director of General Administration. n-buoyant lure restriction Aug. 1-Nov. 30.	
	TROUT Other Game Fish TROUT SALMON	June 1-July 31 June 1-Mar. 31 Aug. 1-Mar.31 July 1-Nov. 30	Min. size 8". Daily limit 5. Statewide min. size/daily limit. Min. size 14". Daily limit 2. Min. size 12". Daily limit 6. No more than 2 adults may be retained. Release COHO.	
CARLISLE LAKE (Lewis Co.)	ALL SPECIES - in	ternal combustion	engines prohibited.	
	All Game Fish SALMON	Last Sat. in AprFeb. 29 Last Sat. in AprFeb. 29	Statewide min. size/daily limit, except BASS - min. size 14". Landlocked SALMON rules apply.	
CARNEY LAKE (Pierce Co.)	ALL SPECIES - in	ternal combustion	engines prohibited.	
	All Game Fish All Game Fish SALMON SALMON	Sept. 1-Nov. 30	Statewide min. size/daily limit. Statewide min. size/daily limit. Landlocked SALMON rules apply. Landlocked SALMON rules apply.	
CARSON LAKE (Mason Co.)	All Game Fish	Last Sat. in AprOct. 31	Statewide min. size/daily limit.	
CASCADE LAKE (San Juan Co.)	All Game Fish	Last Sat. in AprOct. 31	Statewide min. size/daily limit.	
CASES POND (Pacific Co.)	Juveniles only (u	nder 15 years old)		
	All Game Fish SALMON	Last Sat. in AprNov. 30 Last Sat. in AprNov. 30		
CASTLE LAKE (Cowlitz Co.)	TROUT Other Game Fish	Year-round Year-round	Min. size 16". Daily limit 1. Selective gear rules. Statewide min. size/daily limit. Selective gear rules.	
CAVANAUGH LAKE (Skagit Co.)	All Game Fish	Year-round	Statewide min. size/daily limit. Chumming permitted.	
CHAMBERS LAKE (Pierce Co.) (within Ft. Lewis Military Reservation)	ALL SPECIES - selective gear rules, except electric motors allowed. Contact Ft. Lewis (253) 967-6277 or (253) 967-9686 for a land use permit.			
	TROUT Other Game Fish	Year-round Year-round	Catch-and-release. Statewide min. size/daily limit.	
CHAPLAIN LAKE (Snohomish Co.)	CLOSED WATERS	3		
CHEHALIS RIVER POTHOLES (adjacent to the Chehalis River south of Hwy. 12 in Grays Harbor Co., this does not include sloughs or beaver ponds)	All Game Fish	Last Sat. in AprOct. 31	Statewide min. size/daily limit.	
CLARA LAKE (Mason Co.) (formerly Don Lake)	All Game Fish	Last Sat. in AprOct. 31	Statewide min. size/daily limit.	
CLEAR LAKE (Pierce Co.)	All Game Fish SALMON		Statewide min. size/daily limit. Chumming permitted. Landlocked SALMON rules apply.	
CLEAR LAKE (Thurston Co.)	All Game Fish	Last Sat. in AprOct. 31	Statewide min. size/daily limit.	
COLDWATER LAKE (Cowlitz Co.)	Limited access available, contact National Volcanic Monument Headquarters (360) 274-2100 or (360) 274-2131 for specific information. CLOSED WATERS - all inlet and outlet streams. ALL SPECIES - selective gear rules, except electric motors allowed.			
	TROUT Other Game Fish	Year-round Year-round	Min. size 16". Daily limit 1. Statewide min. size/daily limit.	
COTTAGE LAKE (King Co.)	All Game Fish	Last Sat. in AprOct. 31	Statewide min. size/daily limit.	
COUNTY LINE PONDS (Skagit/Whatcom Co.)	CLOSED WATERS			
COWLITZ FALLS RESERVOIR		See Scanewa Lai	ke (page 58).	
CRABAPPLE LAKE (Snohomish Co.)	All Game Fish	Last Sat. in AprOct. 31	Statewide min. size/daily limit.	
CRESCENT LAKE (Pierce Co.)	All Game Fish	Last Sat. in AprOct. 31	Statewide min. size/daily limit.	

WATER	SPECIES	SEASON	ADDITIONAL RULES	
CROCKER LAKE (Jefferson Co.)	CLOSED WATERS			
CUSHMAN RESERVOIR (Mason Co.)	All Game Fish SALMON	Year-round Year-round	Statewide min. size/daily limit. Landlocked SALMON rules apply.	
DAMON LAKE (Grays Harbor Co.)	All Game Fish	June 1-Oct. 31	Statewide min. size/daily limit.	
DAVIS LAKE (Lewis Co.)	All Game Fish	Last Sat. in AprFeb. 29	Statewide min. size/daily limit.	
DE COURSEY POND (Pierce Co.)	Juveniles only (u	nder 15 years old)		
	All Game Fish SALMON	Last Sat. in AprNov. 30 Last Sat. in AprNov. 30	Statewide min. size/daily limit. Landlocked SALMON rules apply.	
DEEP LAKE (Thurston Co.)	All Game Fish	Last Sat. in AprOct. 31	Statewide min. size/daily limit.	
DEER LAKE (Mason Co.)	All Game Fish	Last Sat. in AprOct. 31	Statewide min. size/daily limit.	
DEER LAKE (Island Co.)	All Game Fish	Last Sat. in AprOct. 31	Statewide min. size/daily limit.	
DEVEREAUX LAKE (Mason Co.)	All Game Fish	Last Sat. in AprOct. 31	Statewide min. size/daily limit.	
DEVIL'S LAKE (Jefferson Co.)	All Game Fish	Last Sat. in AprOct. 31	Statewide min. size/daily limit.	
DRANO LAKE (Skamania Co.) (Little White Salmon River) downstream of markers on point of land downstream and across from Little White Salmon	ALL SPECIES - no May 1-June 30.	on-buoyant lure res	striction Aug. 1-Dec. 31. Night closure and non-buoyant lure restriction Min. size 12". Daily limit 2. Release CUTTHROAT.	
National Fish Hatchery and upstream of Hwy. 14 Bridge		Year-round May 1-June 30	Statewide min. size/daily limit. SALMON min. size 12". STEELHEAD min. size 20". Daily limit is a total of 2 SALMON and hatchery STEELHEAD. Closed Wednesdays	
	SALMON	Aug. 1-Dec. 31	through May 31. Min. size 12". Daily limit 6. No more than 2 adults may be retained.	
DUCK LAKE (Grays Harbor Co.)	CRAPPIE Other Game Fish	Year-round Year-round	No min. size. Daily limit 10. Statewide min. size/daily limit.	
EBEY LAKE (Snohomish Co.)	ALL SPECIES - fly	r fishing only. Moto	rs prohibited.	
(Little Lake)	TROUT Other Game Fish	Year-round Year-round	Min. size 18". Daily limit 1. Statewide min. size/daily limit.	
ECHO LAKE (Snohomish Co.) (Near Maltby)	All Game Fish	Last Sat. in AprOct. 31	Statewide min. size/daily limit.	
ERIE LAKE (Skagit Co.)	All Game Fish	Last Sat. in AprOct. 31	Statewide min. size/daily limit.	
FAILOR LAKE (Grays Harbor Co.)	All Game Fish	Last Sat. in AprOct. 31	Statewide min. size/daily limit.	
FAZON LAKE (Whatcom Co.)	ALL SPECIES - fis	shing from any floa	ting device prohibited Oct. 4-Jan. 15.	
	CHANNEL CATFISH Other Game Fish	Year-round Year-round	No min. size. Daily limit 2. Possession limit 2. Statewide min. size/daily limit.	
FORT BORST PARK POND (Lewis	Juveniles (under	15 years old) and	licensed adults accompanied by a juvenile only.	
Co.)	All Game Fish	Last Sat. in AprFeb. 29	Statewide min. size/daily limit.	
FORTSON MILL POND #2 (Snohomish Co.)	Juveniles only (u	nder 15 years old)).	
(Shorioniish ou.)	All Game Fish	Last Sat. in AprOct. 31	Statewide min. size/daily limit.	
FRANZ LAKE (Skamania Co.)	CLOSED WATERS	S		
GENEVA LAKE (King Co.)	All Game Fish	Last Sat. in AprOct. 31	Statewide min. size/daily limit.	
GIBBS LAKE (Jefferson Co.)	ALL SPECIES -se	lective gear rules,	except electric motors allowed.	
	TROUT Other Game Fish	Year-round Year-round	Catch-and-release. Statewide min. size/daily limit.	
GISSBURG PONDS (Snohomish Co.)	CHANNEL CATFISH Other Game Fish	Year-round Year-round	No min. size. Daily limit 2. Statewide min. size/daily limit.	

WATER	SPECIES	SEASON	ADDITIONAL RULES	
GOODWIN LAKE (Snohomish Co.)	All Game Fish	Year-round	Statewide min. size/daily limit. Chumming permitted.	
GOSS LAKE (Island Co.)	All Game Fish	Last Sat. in AprOct. 31	Statewide min. size/daily limit.	
GRANITE LAKES (Skagit Co.) (near Marblemount)	GRAYLING Other Game Fish	Year-round Year-round	Catch-and-release. Statewide min. size/daily limit.	
GRASS LAKE (Mason Co.)	All Game Fish	Last Sat. in AprOct. 31	Statewide min. size/daily limit.	
GRIZZLY LAKE (Skamania Co.)	CLOSED WATERS	3		
HANCOCK LAKE (King Co.)	CLOSED WATERS	S - all tributary strea	ams and upper 1/3 of outlet stream.	
	All Game Fish	June 1-Oct. 31	Statewide min. size/daily limit.	
HARRISON POND (Skagit Co.)	CLOSED WATERS	3		
HATCHERY LAKE (Mason Co.)	All Game Fish	Last Sat. in AprOct. 31	Statewide min. size/daily limit.	
HAVEN LAKE (Mason Co.)	All Game Fish	Last Sat. in AprOct. 31	Statewide min. size/daily limit.	
HEART LAKE (Skagit Co.) (near Anacortes)	All Game Fish	Last Sat. in AprOct. 31	Statewide min. size/daily limit.	
HEINS LAKE (Kitsap Co.)	CLOSED WATERS	3		
HEMLOCK LAKE (Skamania Co.) (Trout Creek Reservoir)	CLOSED WATERS	3		
HICKS LAKE (Thurston Co.)	All Game Fish	Last Oct in Ass. Oct. 04	Statewide min. size/daily limit.	
<u> </u>				
HORSESHOE LAKE (Clark/Cowlitz Co.)	TROUT	Year-round	Statewide min. size/daily limit, except no more than 2 over 20" may be retained.	
	Other Game Fish SALMON	Year-round Year-round	Statewide min. size/daily limit. Landlocked SALMON rules apply.	
HORSESHOE LAKE (Jefferson Co.)	TROUT Other Game Fish	Last Sat. in AprOct. 31 Last Sat. in AprOct. 31	No min. size. Daily limit 1. Selective gear rules. Statewide min. size/daily limit. Selective gear rules.	
HORSESHOE LAKE (Kitsap Co.)	All Game Fish SALMON	Last Sat. in AprOct. 31 Last Sat. in AprOct. 31	Statewide min. size/daily limit. Landlocked SALMON rules apply.	
HOWARD LAKE (Snohomish Co.)	All Game Fish	Last Sat. in AprOct. 31	Statewide min. size/daily limit.	
HOWELL LAKE (Mason Co.)	All Game Fish	Last Sat. in AprOct. 31	Statewide min. size/daily limit.	
HOZOMEEN LAKE (Whatcom Co.)	All Game Fish	July 1-Oct. 31	Statewide min. size/daily limit.	
ICEHOUSE LAKE (Skamania Co.)	TROUT	Year-round	Statewide min. size/daily limit, except no more than 2 over 20" may be retained.	
	Other Game Fish	Year-round	Statewide min. size/daily limit.	
INDIAN HEAVEN WILDERNESS LAKES (Skamania Co.)	TROUT Other Game Fish	Year-round Year-round	No min. size. Daily limit 3. Statewide min. size/daily limit.	
JACKSON LAKE (Pierce Co.)	All Game Fish	Last Sat. in AprOct. 31	Statewide min. size/daily limit.	
JENNINGS PARK POND (Snohomish Co.)	Juveniles only (u	nder 15 years old)	•	
July 200.)	All Game Fish	Last Sat. in AprOct. 31	Statewide min. size/daily limit.	
KENNEDY CREEK POND (Thurston Co.)	All Game Fish	Last Sat. in AprOct. 31	Statewide min. size/daily limit.	
KI LAKE (Snohomish Co.)	All Game Fish	Last Sat. in AprOct. 31	Statewide min. size/daily limit.	
KIDNEY LAKE (Skamania Co.)	All Game Fish	Last Sat. in AprFeb. 29	Statewide min. size/daily limit.	
KINGS LAKE BOG (King Co.)	CLOSED WATERS			
KLAUS LAKE (King Co.)	CLOSED WATERS - inlet and outlet to 1st Weyerhaeuser spur.			
	All Game Fish	Last Sat. in AprOct. 31	Statewide min. size/daily limit.	

WATER	SPECIES	SEASON	ADDITIONAL RULES	
KLINELINE POND (Clark Co.)	TROUT	Year-round	Statewide min. size/daily limit. No more than 2 over 20" may be retained.	
	Other Game Fish	Year-round	Statewide min. size/daily limit.	
KOENEMAN LAKE (Kitsap Co.) (formerly Fern Lake)	All Game Fish	Last Sat. in AprOct. 31	Catch-and-release. Selective gear rules.	
KRESS LAKE (Cowlitz Co.)	ALL SPECIES - in	ternal combustion	engines prohibited.	
	TROUT	Year-round	Statewide min. size/daily limit, except no more than 2 over 20" may be retained.	
	Other Game Fish SALMON	Year-round Year-round	Statewide min. size/daily limit. Landlocked SALMON rules apply.	
LAKE WASHINGTON SHIP CANAL		See Washington	Ship Canal, Lake (page 60).	
LANGLOIS LAKE (King Co.)	All Game Fish	Last Sat. in AprOct. 31	Statewide min. size/daily limit.	
LEWIS RIVER POWER CANAL	CLOSED WATERS	S		
(Cowlitz Co.) and old Lewis River streambed between Swift No. 1 Powerhouse and Swift No. 2 Power- house				
LIMERICK, LAKE (Mason Co.)	All Game Fish	Last Sat. in AprOct. 31	Statewide min. size/daily limit.	
LINCOLN POND (Clallam Co.)	Juveniles only (u	nder 15 years old)	<u> </u>	
	All Game Fish	Year-round	Statewide min. size/daily limit.	
	SALMON	Year-round	Landlocked SALMON rúles apply.	
LITTLE ASH LAKE (Skamania Co.)	TROUT	Year-round	Statewide min. size/daily limit, except no more than 2 over 20" may be retained.	
	Other Game Fish	Year-round	Statewide min. size/daily limit.	
LONE LAKE (Island Co.)	ALL SPECIES - Se	elective gear rules,	except motors allowed.	
	TROUT Other Game Fish	Year-round Year-round	Min. size 18". Daily limit 1. Statewide min. size/daily limit.	
LONG LAKE (Thurston Co.)	All Game Fish	Last Sat. in AprOct. 31	Statewide min. size/daily limit.	
LONG'S POND (Thurston Co.)	Juveniles only (under 15 years old).			
	All Game Fish	Year-round	Statewide min. size/daily limit.	
LOOMIS LAKE (Pacific Co.)	All Game Fish	Last Sat. in AprOct. 31	Statewide min. size/daily limit.	
LOOMIS POND (Grays Harbor Co.)	CLOSED WATERS	S		
LOST LAKE (Mason Co.)	All Game Fish	Last Sat. in AprOct. 31	Statewide min. size/daily limit.	
LOVE LAKE (Clark Co.)	CLOSED WATERS		<u> </u>	
LOWER LENA LAKE (Jefferson Co.)	CLOSED WATER	S - inlet stream from	n mouth upstream to footbridge (about 100').	
	All Game Fish	Year-round	Statewide min. size/daily limit.	
LUCAS SLOUGH (Skagit Co.)	CLOSED WATERS		,	
, , ,			0.1	
LUDLOW LAKE (Jefferson Co.)	All Game Fish	Last Sat. in AprOct. 31	roads only.	
MAGGIE LAKE (Mason Co.)	All Game Fish SALMON	Last Sat. in AprNov. 30 Last Sat. in AprOct. 31	Statewide min. size/daily limit. Landlocked SALMON rules apply.	
MARGARET LAKE (King Co.)	All Game Fish	Last Sat. in AprOct. 31	Statewide min. size/daily limit.	
MARTHA LAKE (Snohomish Co.) (Alderwood Manor)	All Game Fish	Last Sat. in AprOct. 31	Statewide min. size/daily limit.	
MAYFIELD LAKE (RESERVOIR) (Lewis Co.) from Mayfield Dam to Mossyrock Dam	TROUT Other Game Fish SALMON	Year-round Year-round Sept. 1-Dec. 31	Min. size 8". Daily limit 5. Statewide min. size/daily limit. Min. size 8". Daily limit 6. No more than 2 adults may be retained. Release wild COHO.	

WATER	SPECIES	CEACON	ADDITIONAL BULLES		
MCINTOSH LAKE (Thurston Co.)	All Game Fish	SEASON Last Sat. in AprOct. 31	ADDITIONAL RULES Statewide min. size/daily limit.		
MCLANE CREEK PONDS (Thurston	All Game Fish	·	Statewide min. size/daily limit.		
Co.)		Last Sat. III AprOct. 31	Statewide Hill. Sizerdany IIIIII.		
MCMURRAY LAKE (Skagit Co.)	All Game Fish SALMON	Last Sat. in AprOct. 31 Last Sat. in AprOct. 31	Statewide min. size/daily limit. Landlocked SALMON rules apply.		
MELBOURNE LAKE (Mason Co.)	All Game Fish	Last Sat. in AprOct. 31	Statewide min. size/daily limit.		
MERCER SLOUGH (King Co.) (tributary to Lake Washington)	CLOSED WATERS	5			
MERRILL LAKE (Cowlitz Co.)	ALL SPECIES - fly	/ fishing only. Intern	nal combustion engines prohibited.		
	TROUT Other Game Fish	Year-round Year-round	No min. size. Maximum length 12". Daily limit 2. Statewide min. size/daily limit.		
MERWIN (LAKE) RESERVOIR (Clark/Cowlitz Co.)	All Game Fish SALMON	Year-round Year-round	Statewide min. size/daily limit. Landlocked SALMON rules apply.		
MIDDLE NEMAH POND (Pacific Co.)	All Game Fish	June 1-Oct. 31	Statewide min. size/daily limit.		
MILL CREEK POND (Grays Harbor	Juveniles only (u	nder 15 years old)			
Co.)	All Game Fish	Year-round	Statewide min. size/daily limit.		
MILL POND (King Co.) (Auburn)	Juveniles only (u	nder 15 years old)			
	All Game Fish	Last Sat. in AprOct. 31	Statewide min. size/daily limit.		
MINERAL LAKE (Lewis Co.)	All Game Fish	Last Sat. in AprSept. 30	Statewide min. size/daily limit.		
MISSION LAKE (Kitsap Co.)	All Game Fish	Last Sat. in AprOct. 31	Statewide min. size/daily limit.		
MONTE CRISTO LAKE (Snohomish Co.)	All Game Fish	June 1-Oct. 31	Statewide min. size/daily limit. Selective gear rules.		
MOOSES POND (Pacific Co.)	All Game Fish	June 1-Oct. 31	Statewide min. size/daily limit.		
MUD LAKE (Mason Co.)	All Game Fish	Last Sat. in AprOct. 31	Statewide min. size/daily limit.		
MUNN LAKE (Thurston Co.)	All Game Fish	Last Sat. in AprOct. 31	Statewide min. size/daily limit.		
NEWHALEM PONDS (Whatcom Co.)	CLOSED WATERS	CLOSED WATERS			
NORTH LAKE (King Co.)	All Game Fish	Last Sat. in AprOct. 31	Statewide min. size/daily limit.		
NORTHERN STATE HOSPITAL POND	Juveniles only (u	nder 15 years old)			
(Skagit Co.)	All Game Fish	Last Sat. in AprOct. 31	Statewide min. size/daily limit.		
NORTHWESTERN RESERVOIR		See Eastside Lak	res - Special Rules (page 84).		
OHOP LAKE (Pierce Co.)	All Game Fish	Last Sat. in AprOct. 31	Statewide min. size/daily limit.		
OLD FISHING HOLE POND	Juveniles only (u	nder 15 years old)			
(King Co.) (Kent)	All Game Fish	Last Sat. in AprOct. 31	Statewide min. size/daily limit.		
OSBORNE LAKE (Mason Co.)	All Game Fish	Last Sat. in AprOct. 31	Statewide min. size/daily limit.		
OWENS POND (Pacific Co.)	All Game Fish	June 1-Oct. 31	Statewide min. size/daily limit.		
PACKWOOD LAKE (Lewis Co.)	CLOSED WATER	S - all inlet streams	and outlet stream from log boom to dam.		
	TROUT Other Game Fish	Last Sat. in AprOct. 31 Last Sat. in AprOct. 31	Min. size 10". Daily limit 5. Selective gear rules. Statewide min. size/daily limit. Selective gear rules.		
PADDEN LAKE (Whatcom Co.)	All Game Fish	Last Sat. in AprOct. 31	Statewide min. size/daily limit. Internal combustion engines prohibited.		
PANHANDLE LAKE (Mason Co.)	All Game Fish	Last Sat. in AprOct. 31	Statewide min. size/daily limit.		
		les all Statewide			

WATER	SPECIES	SEASON	ADDITIONAL RULES
PANTHER LAKE (Kitsap/Mason Co.)	All Game Fish	Last Sat. in AprOct. 31	Statewide min. size/daily limit.
PASS LAKE (Skagit Co.)	All Game Fish	Year-round	Catch-and-release and fly fishing only. Motors prohibited.
PATTISON LAKE (Thurston Co.)	All Game Fish	Last Sat. in AprOct. 31	Statewide min. size/daily limit.
PHEASANT LAKE (Jefferson Co.)	All Game Fish	Last Sat. in AprOct. 31	Statewide min. size/daily limit. Foot access only on Pope Resources land.
PHILLIPS LAKE (Mason Co.)	All Game Fish	Last Sat. in AprOct. 31	Statewide min. size/daily limit.
PINE LAKE (King Co.)	All Game Fish	Last Sat. in AprOct. 31	Statewide min. size/daily limit.
PINE LAKE (Mason Co.)	All Game Fish	Last Sat. in AprOct. 31	Statewide min. size/daily limit.
PLEASANT, LAKE (Clallam Co.)	TROUT Other Game Fish	Year-round Year-round	Min. size 8". Daily limit 5. KOKANEE - maximum length 20". Statewide min. size/daily limit.
PLUMMER LAKE (Lewis Co.)	All Game Fish	Last Sat. in AprFeb. 29	Statewide min. size/daily limit.
PORTAGE BAY (King Co.)		See Washington	Ship Canal, Lake (page 60).
PRICES LAKE (Mason Co.)	All Game Fish	Last Sat. in AprOct. 31	Catch-and-release. Selective gear rules.
PROMISED LAND POND (Grays Harbor Co.)	All Game Fish	June 1-Oct. 31	Statewide min. size/daily limit.
QUIGG LAKE - local name (Grays Harbor Co.) Located at Friends Landing, near Montesano.	TROUT Other Game Fish SALMON	June 1-Apr. 15 June 1-Apr. 15 Oct. 1-Jan. 31	Min. size 14". Daily limit 2. Statewide min. size/daily limit. Min. size 12". Daily limit 6 hatchery COHO only of which no more than 4 may be adults. Release CHINOOK, wild COHO, and CHUM.
RADAR PONDS (Pacific Co.)	All Game Fish SALMON	Year-round Year-round	Statewide min. size/daily limit. Landlocked SALMON rules apply.
RAPJOHN LAKE (Pierce Co.)	All Game Fish	Last Sat. in AprOct. 31	Statewide min. size/daily limit.
RATTLESNAKE LAKE (King Co.)	All Game Fish	Last Sat. in AprOct. 31	Statewide min size/daily limit. Selective gear rules, except electric motors allowed.
RAVENSDALE LAKE (King Co.)	TROUT Other Game Fish	Last Sat. in AprOct. 31 Last Sat. in AprOct. 31	Min. size 12". Daily limit 2. Selective gear rules. Statewide min. size/daily limit. Selective gear rules.
RIFFE LAKE (RESERVOIR) (Lewis Co.) from Mossyrock Dam to	ALL SPECIES - la	wful to fish up to ba	ase of Swofford Pond Dam.
Cowlitz Falls Dam	All Game Fish SALMON	Year-round Year-round	Statewide min. size/daily limit. Landlocked SALMON rules apply.
RILEY LAKE (Snohomish Co.)	All Game Fish	Last Sat. in AprOct. 31	Statewide min. size/daily limit.
ROBBINS LAKE (Mason Co.)	All Game Fish	Last Sat. in AprOct. 31	Statewide min. size/daily limit.
ROSE LAKE (Mason Co.)	All Game Fish	Last Sat. in AprOct. 31	Statewide min. size/daily limit.
ROSS LAKE (RESERVOIR) (Whatcom Co.)	The following tribu upstream the distations), RUBY CRE	taries to ROSS LAI nce indicated: BIG EK - entire stream.	except motors allowed. KE are CLOSED from the closed water markers near their mouths BEAVER CREEK - 1/4 mile (see special Big Beaver Creek regula- All other tributaries - 1 mile.
	TROUT Other Game Fish	July 1-Oct. 31 July 1-Oct. 31	Min. size 13". Daily limit 3. Statewide min. size/daily limit.
SALMON BAY		See Washington	Ship Canal, Lake. (page 60).
SAMISH, LAKE (Whatcom Co.)	CUTTHROAT Other Game Fish	Year-round Year-round	Min. size 14". Daily limit 2. Statewide min. size/daily limit.
SAMMAMISH, LAKE (King Co.)	Waters within 100	yards of the mouth	of Issaquah Creek are CLOSED to SALMON fishing.
	TROUT Other Game Fish	Year-round Year-round	Statewide min. size/daily limit, except no more than 2 over 14" may be retained. Release all STEELHEAD or RAINBOW TROUT over 20" Dec. 1-June 30. CLOSED to fishing for KOKANEE. Statewide min. size/daily limit.
	SALMON	Aug. 16-Nov. 30	Min. size 12". Daily limit 2. Release SOCKEYE.

WATER	SPECIES	SEASON	ADDITIONAL RULES
SANDYSHORE LAKE (Jefferson Co.)	All Game Fish	Last Sat. in AprOct. 31	
,		·	roads only.
SATSOP LAKES (Grays Harbor Co.)	All Game Fish	Last Sat. in AprOct. 31	Statewide min. size/daily limit.
SAWYER, LAKE (King Co.)	All Game Fish	Year-round	Statewide min. size/daily limit. Chumming permitted.
SCANEWA LAKE (Lewis Co.) (Cowlitz Falls Reservoir)	The upstream bour Rd. The upstream kayak launch, appr	ndary of the reservo boundary of the res oximately 1.5 miles	oir in the Cowlitz arm is the posted Lewis County P.U.D. sign on Peters ervoir in the Cispus arm is the posted markers at the Lewis Co. P.U.D. upstream from the confluence of the Cowlitz and Cispus arms.
	TROUT Other Game Fish SALMON	June 1-Feb. 29 June 1-Feb. 29 June 1-Feb. 29	Min. size 8". Daily limit 5. Release CUTTHROAT. Statewide min. size/daily limit. Min. size 8". Daily limit 6. No more than 2 adults may be retained. Release wild CHINOOK June 1-July 31. Release wild COHO.
SERENE LAKE (Snohomish Co.)	All Game Fish	Last Sat. in AprOct. 31	Statewide min. size/daily limit.
SHADY LAKE (King Co.)	TROUT Other Game Fish	June 1-Oct. 31 June 1-Oct. 31	No min. size. Daily limit 5. No more than 1 over 14" may be retained. Statewide min. size/daily limit.
SHANNON LAKE (Skagit Co.)	TROUT Other Game Fish	Last Sat. in AprOct. 31 Last Sat. in AprOct. 31	Min. size 6". Max. size 18". Daily limit 5. Statewide min. size/daily limit. Chumming permitted.
SHERWOOD CREEK MILL POND (Mason Co.)	TROUT Other Game Fish	June 1-Oct. 31 June 1-Oct. 31	Min. size 14". Daily limit 2. Statewide min. size/daily limit.
SHOE LAKE (Mason Co.)	All Game Fish	Last Sat. in AprOct. 31	Statewide min. size/daily limit.
SHYE LAKE (Grays Harbor Co.)	All Game Fish	June 1-Oct. 31	Statewide min. size/daily limit.
SILENT LAKE (Jefferson Co.)	All Game Fish	Last Sat. in AprOct. 31	Statewide min. size/daily limit. Internal combustion engines prohibited.
SILVER LAKE (Pierce Co.)	All Game Fish	Last Sat. in AprOct. 31	Statewide min. size/daily limit.
SILVER LAKE (Whatcom Co.)	All Game Fish	Last Sat. in AprOct. 31	Statewide min. size/daily limit.
SIXTEEN LAKE (Skagit Co.)	All Game Fish	Last Sat. in AprOct. 31	Statewide min. size/daily limit.
SKOOKUMCHUCK RESERVOIR (Thurston Co.)	TROUT Other Game Fish	June 1-Oct. 31 June 1-Oct. 31	Min. size 12". Daily limit 2. Statewide min. size/daily limit.
SOUTH BEND MILL POND	Juveniles only (u	nder 15 years old)	
(Pacific Co.)	All Game Fish	Year-round	Statewide min. size/daily limit.
SPADA LAKE (RESERVOIR) (Snohomish Co.)	CLOSED WATERS ALL SPECIES - Se		except electric motors allowed.
	TROUT Other Game Fish		Daily limit 5. Maximum length 12". Statewide min. size/daily limit.
SPANAWAY LAKE and outlet (Pierce Co.) downstream to the dam (approximately 800')	All Game Fish	Year-round	Statewide min. size/daily limit.
SPIRIT LAKE (Skamania Co.)	CLOSED WATERS	3	
SQUALICUM LAKE (Whatcom Co.)	ALL SPECIES - fly	fishing only. Motor	rs prohibited.
	TROUT Other Game Fish	Year-round Year-round	No min. size. Daily limit 2. Statewide min. size/daily limit.
STEEL LAKE (King Co.)	All Game Fish	Last Sat. in AprOct. 31	Statewide min. size/daily limit.
STEVENS, LAKE (Snohomish Co.)	KOKANEE Other Game Fish	Year-round Year-round	No min. size. Daily limit 10. Chumming permitted. KOKANEE not included in TROUT daily limit. Statewide min. size/daily limit.
STEVES LAKE (Mason Co.)	All Game Fish	Last Sat. in AprOct. 31	Statewide min. size/daily limit.
STICKNEY LAKE (Snohomish Co.)	All Game Fish	Last Sat. in AprOct. 31	Statewide min. size/daily limit.
		les all Statewide	

WATER	SPECIES	SEASON	ADDITIONAL RULES
STORM LAKE (Snohomish Co.)	All Game Fish	Last Sat. in AprOct. 31	Statewide min. size/daily limit.
STUMP LAKE (Mason Co.)	All Game Fish	Last Sat. in AprOct. 31	Statewide min. size/daily limit. Internal combustion engines prohibited.
SUMMIT LAKE (Thurston Co.)	All Game Fish	Last Sat. in AprOct. 31	Statewide min. size/daily limit.
SUTHERLAND LAKE (Clallam Co.)	All Game Fish	Year-round	Statewide min. size/daily limit. Chumming permitted.
SWANS MILL POND (King Co.)	All Game Fish	June 1-Oct. 31	Statewide min. size/daily limit.
SWIFT RESERVOIR (Skamania Co.) from dam to markers approximately 3/8 mile below Eagle Cliff Bridge	All Game Fish SALMON		Statewide min. size/daily limit. Landlocked SALMON rules apply.
from markers approximately 3/8 mile below Eagle Cliff Bridge to bridge	All Game Fish	Last Sat. in AprOct. 31	Statewide min. size/daily limit. Selective gear rules except motors allowed.
	SALMON	·	Landlocked SALMON rules apply.
SWOFFORD POND (Lewis Co.)	All Game Fish	Year-round	Statewide min. size/daily limit. Internal combustion engines prohibited.
TANWAX LAKE (Pierce Co.)	All Game Fish	Last Sat. in AprOct. 31	Statewide min. size/daily limit.
TAPPS LAKE (RESERVOIR) (Pierce Co.) and intake canal (open area includes intake canal to within 400' of screen at Dingle Basin)	All Game Fish	Year-round	Statewide min. size/daily limit.
TARBOO LAKE (Jefferson Co.)	All Game Fish	Last Sat. in AprNov. 30	
	SALMON	Last Sat. in AprNov. 30	prohibited. Landlocked SALMON rules apply. Internal combustion engines prohibited.
TEAL LAKE (Jefferson Co.)	All Game Fish	Last Sat. in AprOct. 31	Statewide min. size/daily limit. Internal combustion engines prohibited.
TENAS LAKE (Mason Co.)	All Game Fish	Last Sat. in AprOct. 31	Statewide min. size/daily limit.
TENNANT LAKE (Whatcom Co.)	All Game Fish	Year-round	Statewide min. size/daily limit. Fishing from any floating device prohibited Oct. 4-Jan. 15.
TERRELL, LAKE (Whatcom Co.)	All Game Fish	Year-round	Statewide min. size/daily limit. Fishing from any floating device except a dock prohibited the first Saturday after Labor Day through the following Friday and Oct. 1-Jan. 15.
TIGER LAKE (Kitsap/Mason Co.)	All Game Fish	Last Sat. in AprOct. 31	Statewide min. size/daily limit.
TOAD LAKE (Whatcom Co.)	All Game Fish	Last Sat. in AprOct. 31	Statewide min. size/daily limit.
TUNNEL LAKE (Skamania Co.)	TROUT	Year-round	Statewide min. size/daily limit. No more than 2 over 20"
	Other Game Fish	Year-round	may be retained. Statewide min. size/daily limit.
TWIN LAKE (Jefferson Co.)	All Game Fish	Last Sat. in AprOct. 31	Statewide min. size/daily limit. Foot access only on Pope Resources land.
U LAKE (Mason Co.)	All Game Fish	Last Sat. in AprOct. 31	Statewide min. size/daily limit.
UNION, LAKE (King Co.)		See Washington	Ship Canal, Lake (page 60).
VANCE CREEK POND #1 (Grays Harbor Co.)	Juveniles, (under reduced fee licen		niors, (over 70 years old) and person with disabilities with a
	All Game Fish SALMON	Last Sat. in AprNov. 30 Last Sat. in AprNov. 30	Statewide min. size/daily limit. Landlocked SALMON rules apply.
VANCE CREEK POND #2 (Grays Harbor Co.)	All Game Fish SALMON		Statewide min. size/daily limit. Landlocked SALMON rules apply.
VANCOUVER LAKE (Clark Co.) and all other waters west of Burlington-Northern Railroad from Columbia River	CLOSED WATERS the channel exit Ap		flushing channel and the lake shoreline 400 ft. east and west from
drawbridge near Vancouver down- stream to Lewis River	TROUT Other Game Fish	Year-round Year-round	Min. size 12". Daily limit 2. Chumming permitted. Statewide min. size/daily limit.

WATER	SPECIES	SEASON	ADDITIONAL RULES	
VOGLER LAKE (Skagit Co.)	All Game Fish		Catch-and-release. Fly fishing only.	
WAGNER LAKE (Snohomish Co.)	All Game Fish	Last Sat. in AprOct. 31	Statewide min. size/daily limit.	
WALKER LAKE (King Co.)	All Game Fish	Last Sat. in AprOct. 31	Statewide min. size/daily limit.	
WALUPT LAKE (Lewis Co.)		S - all inlet streams elective gear rules,	except motors allowed.	
	TROUT Other Game Fish		Min. size 10". Daily limit 5. Statewide min. size/daily limit.	
WAPATO LAKE (Pierce Co.)	Juveniles only (u	nder 15 years old)).	
	All Game Fish	Year-round	Statewide min. size/daily limit.	
WARD LAKE (Thurston Co.)	All Game Fish	·	Statewide min. size/daily limit.	
WASHINGTON, LAKE, (King Co.) including that portion of Sammamish River from 68th Ave. NE Bridge downstream	15" and over are S CLOSED to fishing	OCKEYE SALMON	vice within 100 yards either side of floating bridges.	
	TROUT Other Game Fish	Year-round	Min. size 12" Mar 1-June 30 and no min. size July 1-Feb. 29. Daily limit 5. Release all STEELHEAD and RAINBOW TROUT over 20" Dec. 1- June 30. Statewide min. size/daily limit.	
month of the Liver 500 Deliver at			<u> </u>	
north of the Hwy. 520 Bridge and east of the Montlake Bridge only	SALMON	Sept. 16-Oct. 31	Min. size 12". Daily limit 2 COHO only.	
WASHINGTON SHIP CANAL, LAKE (King Co.) (including Lake Union, Portage Bay, and Salmon Bay) waters east of a north-south line 400' west of the Chittenden Locks to the MontLake Bridge	line 400' east of the eastern end of the northern wing wall of Chittenden Locks (see Marine Area 10 for rules west of this area). In the Lake Washington Ship Canal KOKANEE/SOCKEYE less than 15" in ler are KOKANEE while those 15" and over are SOCKEYE SALMON.			
	TROUT Other Game Fish	Year-round Year-round	Min size 12" Mar. 1-June 30. and no min. size July 1-Feb. 29. Daily limit 5. Release all STEELHEAD and RAINBOW TROUT over 20" Dec. 1- June 30. Statewide min. size/daily limit.	
WAUGHOP LAKE (Pierce Co.)	All Game Fish	Year-round	Statewide min. size/daily limit.	
NAME OF THE PARTY	SALMON	Year-round	Landlocked SALMON rúles apply.	
WHATCOM, LAKE (Whatcom Co.) (See DOH Fish Consumption	CLOSED WATERS - all tributaries and that portion of Lake Whatcom between Electric Ave. Bridge and outlet dam.			
Advisories, page 22)	All Game Fish	Last Sat. in AprOct. 31	Statewide min. size/daily limit. CLOSED to fishing for CUTTHROAT.	
WILDBERRY LAKE (Mason Co.)	All Game Fish	Last Sat. in AprOct. 31	Statewide min. size/daily limit.	
WILDCAT LAKE (Kitsap Co.)	All Game Fish	Last Sat. in AprOct. 31	Statewide min. size/daily limit.	
WILDERNESS LAKE (King Co.)	All Game Fish SALMON		Statewide min. size/daily limit. Landlocked SALMON rules apply.	
WILLAME LAKE (Lewis Co.)	TROUT Other Game Fish	Last Sat. in AprOct. 31 Last Sat. in AprOct. 31	Min. size 15". Daily limit 2. Selective gear rules. Statewide min. size/daily limit. Selective gear rules.	
WOOD LAKE (Mason Co.)	All Game Fish	Last Sat. in AprOct. 31	Statewide min. size/daily limit.	
WOOTEN LAKE (Mason Co.)	All Game Fish	Last Sat. in AprOct. 31	Statewide min. size/daily limit.	
WYE LAKE (Kitsap Co.)	All Game Fish	Last Sat. in AprOct. 31	Statewide min. size/daily limit.	
WYNOOCHEE RESERVOIR (Grays Harbor Co.)	TROUT Other Game Fish SALMON	June 1-Oct. 31 June 1-Oct. 31 June 1-Oct. 31	Min. size 12". Daily limit 2. Statewide min. size/daily limit. Landlocked SALMON rules apply.	
YALE RESERVOIR (Cowlitz Co.)	TROUT KOKANEE Other Game Fish	Year-round Year-round Year-round	No min. size. Daily limit 5. No min. size. Daily limit 16. KOKANEE not included in TROUT daily limit. Statewide min. size/daily limit.	

Unlisted Westside Lakes with Access Areas

Lakes with this icon have access areas - in most, but not all cases, this includes a boat launch.



Clear Lake (Skagit Co.)

Desire, Lake (King Co.)

Diablo Lake (Whatcom Co.) Dolloff Lake (King Co.) Echo Lake (SR 99) (King Co.) Fenwick Lake (King Co.) Fish Lake (King Co.) Flowing Lake (Snohomish Co.) Fontal Lake (Snohomish Co.) Green Lake (King Co.) Hart Lake (Pierce Co.) Holm Lake (King Co.) Hummel Lake (San Juan Co.) Isabella Lake (Mason Co.) Island Lake (Mason Co.) Jackson Lake (Pierce Co.) Ketchum Lake (Snohomish Co.) Killaney Lake (King Co.) Kitsap Lake (Kitsap Co.)

Lacamas Lake (Clark Co.) Lake Twelve (King Co.) Lawrence Lake (Thurston Co.) Leland Lake (Jefferson Co.) Loma Lake (Snohomish Co.) Long Lake (Kitsap Co.) Lost Lake (Snohomish Co.) Lower Lake Cushman (Mason Co.) Martha Lake (Warm Beach) (Snohomish Co.) Mason Lake (Mason Co.) Meridian Lake (King Co.) Morton Lake (King Co.) Nahwatzel Lake (Mason Co.) Offut Lake (Thurston Co.) Panther Lake (King Co.) Phantom Lake (King Co.)

Round Lake (Clark Co.)
Saint Clair Lake (Thurston Co.)
Sauger Lake (King Co.)
Shadow Lake (King Co.)
Shoecraft Lake (Snohomish Co.)
Silver Lake (Snohomish Co.)
Silver Lake (Cowlitz Co.)
Spencer Lake (Mason Co.)
Sportsman's Lake (San Juan Co.)
Spring Lake (King Co.)
Tee Lake (Mason Co.)
Trail's End Lake (Mason Co.)
Twin Lakes (Snohomish Co.)
Whitman Lake (Pierce Co.)
Wiser Lake (Whatcom Co.)

WATER	SPECIES	SEASON	ADDITIONAL RULES	
AHTANUM CREEK (Yakima Co.) including North Fork and Middle Fork	Shellneck Creek (k Ahtanum Creek from Grey Rock Trailhead Bridge crossing to	
	All Game Fish	June 1-Oct. 31	Statewide min. size/daily limit. Selective gear rules.	
AMERICAN RIVER (Yakima Co.)	All Game Fish	June 1-Oct. 31	Statewide min. size/daily limit. Selective gear rules.	
ASOTIN CREEK (Asotin Co.) from mouth to forks	CLOSED WATERS - all tributaries including George and Charlie Creek. Lawful to fish up to the base of Headgate Dam.			
	TROUT Other Game Fish	June 1-Oct. 31 June 1-Oct. 31	Min. size 8". Daily limit 2. CLOSED to fishing for STEELHEAD. Statewide min. size/daily limit.	
NORTH FORK, from mouth to USFS boundary	CLOSED to fishing	g for STEELHEAD.		
con o soundary	TROUT Other Game Fish	June 1-Oct. 31 June 1-Oct. 31	Min. size 8". Daily limit 2. Selective gear rules. Statewide min. size/daily limit. Selective gear rules.	
NORTH FORK (and all tributaries from USFS boundary upstream), South Fork and all tributaries	CLOSED WATER	S		
BACHELOR CREEK (Yakima Co.)	TROUT Other Game Fish	Year-round Year-round	No min. size. Daily limit 5. Statewide min. size/daily limit.	
BEAR CREEK (Yakima Co.) tributary to SOUTH FORK Tieton River	CLOSED WATER	S - from mouth to fa	alls (about 3/4 mile).	
300 THE ORK HEIGH RIVE	All Game Fish	June 1-Oct. 31	Statewide min. size/daily limit.	
BENTON COUNTY RIVERS, STREAMS, AND BEAVER PONDS (except Yakima River and Columbia River)	All Game Fish	Year-round	Statewide min. size/daily limit.	
BIG WHITE SALMON RIVER		See White Salmo	on River (page 75).	
BIRD CREEK (Klickitat Co.)	TROUT Other Game Fish	June 1-Oct. 31 June 1-Oct. 31	Min. size 8". Daily limit 5. Statewide min. size/daily limit.	
BLOCKHOUSE CREEK (Klickitat Co.)	TROUT Other Game Fish	June 1-Oct. 31 June 1-Oct. 31	Min. size 8". Daily limit 5. Statewide min. size/daily limit.	
BLOODGOOD CREEK (Klickitat Co.)	TROUT Other Game Fish	June 1-Oct. 31 June 1-Oct. 31	Min. size 8". Daily limit 5. Statewide min. size/daily limit.	
BOBCAT CREEK (Adams Co.)	All Game Fish	Apr. 1-Sept. 30	Statewide min. size/daily limit.	
BOWMAN CREEK (Klickitat Co.)	TROUT Other Game Fish	June 1-Oct. 31 June 1-Oct. 31	Min. size 8". Daily limit 5. Statewide min. size/daily limit.	
BOX CANYON CREEK (Kittitas Co.) mouth to USFS Road #4930 bridge	CLOSED WATER (20' high visible fro	S - from mouth (Kaom road).	chess Reservoir) upstream approximately 2 miles to the waterfall	
	All Game Fish	June 1-Oct. 31	Statewide min. size/daily limit. Selective gear rules.	
BROWNS CREEK (Pend Oreille Co.)	All Game Fish	June1-Oct. 31	Statewide min. size/daily limit. Fly fishing only.	
BUCKSKIN CREEK (Yakima Co.) and tributaries	CLOSED WATER	S - from mouth to t	he west boundary of Suntides Golf Course.	
BUMPING RIVER (Yakima Co.) from mouth to Bumping Reservoir	Lawful to fish to	base of Bumping	Dam.	
mounto bumping Neservoii	All Game Fish WHITEFISH	June 1-Oct. 31 Dec. 1-Mar. 31	Statewide min. size/daily limit. Selective gear rules. No min. size. Daily limit 15 WHITEFISH only. Only 1 single hook 3/16" or smaller measured point to shank (size # 14) may be used.	
BUTTERMILK CREEK (Okanogan Co.) including East and West Forks	CLOSED WATERS			
CALISPELL CREEK (Pend Oreille Co.) (also known as Calispell River) from mouth to Calispell Lake	All Game Fish	Year-round	Statewide min. size/daily limit.	
from Calispell Lake upstream	All Game Fish	June 1-Oct. 31	Statewide min. size/daily limit. Selective gear rules.	

WATER	SPECIES	SEASON	ADDITIONAL RULES		
CEDAR CREEK (Okanogan Co.) (tributary to Early Winters Creek) from mouth to Cedar Falls	CLOSED WATERS				
CHELAN HATCHERY CREEK (Chelan Co.)	CLOSED WATERS				
CHELAN, LAKE TRIBUTARIES (Chelan Co.) from mouths upstream 1 mile, except Stehekin River	All Game Fish	Aug. 1-Sept. 30	Statewide min. size/daily limit. Selective gear rules. Release wild CUTTHROAT.		
CHELAN RIVER (Chelan Co.) from the railroad bridge to Lake Chelan Dam	CLOSED WATER	S			
CHEWUCH RIVER (Chewack River) (Okanogan Co.) from mouth to Eight Mile Creek	All Game Fish WHITEFISH	June 1-Sept. 30 Dec. 1-Mar. 31	Catch-and-release. Selective gear rules. No min. size. Daily limit 15 WHITEFISH only. Only 1 single hook 3/16" or smaller measured point to shank (size #14) may be used.		
from Eight Mile Creek to Pasayten wilderness Boundary	All Game Fish WHITEFISH	Apr. 1-Nov. 30 Dec. 1-Mar. 31	CLOSED WATERS No min. size. Daily limit 15 WHITEFISH only. Only 1 single hook 3/16" or smaller measured point to shank (size #14) may be used.		
CHIWAUKUM CREEK (Chelan Co.) from mouth to Fool Hen Creek	CLOSED WATER	CLOSED WATERS			
CHIWAWA RIVER (Chelan Co.) from mouth to Buck Creek	CLOSED WATER	CLOSED WATERS			
CLE ELUM RIVER (Kittitas Co.) from mouth to Cle Elum Dam	Lawful to fish to	base of Cle Elum	Dam.		
modul to die Lium Dam	All Game Fish WHITEFISH	June 1-Oct. 31 Dec. 1-Mar. 31	Statewide min. size/daily limit. Selective gear rules. No min. size. Daily limit 15 WHITEFISH only. Only 1 single hook 3/16" or smaller measured point to shank (size #14) may be used.		
from Cle Elum Lake to Hyas Lake	All Game Fish	June 1-Oct. 31	Statewide min. size/daily limit. Selective gear rules.		
COLUMBIA BASIN HATCHERY	Juveniles (under	15 years old) and	person with disabilities with a reduced fee license only.		
CREEK (Grant Co.) from the hatchery outflow to its confluence with the mainstem	All Game Fish	Year-round	Statewide min. size/daily limit.		
mainstem Hatchery Creek (excluding the batchery cutflow) unstraom	Juveniles and lic	ensed adults acco	mpanied by a juvenile only.		
ing the hatchery outflow) upstream of confluence with Rocky Coulee Wasteway	All Game Fish	Year-round	Statewide min. size/daily limit.		

COLUMBIA RIVER – where the river coincides with the boundary between Washington and Oregon, the license of either state is valid. Anglers must comply with the laws of the state in which they are fishing. An angler licensed only in Oregon may not fish on the Washington shore or in Washington sloughs or tributaries. An angler fishing the Columbia River is restricted to one daily limit even if licensed by both states. Anglers may fish with either a saltwater, freshwater, or combination license in the waters of the Columbia River between a line from Rocky Point on the Washington shore to Tongue Point on the Oregon shore and the Buoy 10 line described below. For STURGEON rules in the Columbia River tributaries, see rules for adjoining mainstem waters.

from a true north and south line (magnetic 338° N) through Buoy 10 (Buoy 10 line) to Rocky Point/ Tongue Point line

(continued on next page)

Fishing from North Jetty is open 7 days a week when Marine Area 1 or Buoy 10 areas are open for SALMON. Barbed hooks allowed. The daily limit and minimum size restrictions follow the most liberal regulations of either of these areas.

· ·		
TROUT WALLEYE	Aug. 1-Mar. 31 Year-round	Min. size 12". Daily limit 2. Release wild CUTTHROAT. No min. size. Daily limit 10. No more than 5 over 18" and no more than 1 over 24" may be retained.
BASS CHANNEL CATFISH	Year-round Year-round	No min. size. Daily İimit 5. No more than 3 over 15" may be retained. No min. size. No daily limit.
Other Game Fish SALMON	Year-round Aug. 1-Aug. 15	Statewide min. size/daily limit. CHINOOK - min. size 24". COHO - min. size 16". Daily limit 2. No more than 1 CHINOOK may be retained. Release SOCKEYE,
SALMON	Aug. 16-Sept. 30	CHUM and wild COHO. CHINOOK - min. size 24". COHO - min. size 16". Daily limit 3. No more than 1 CHINOOK may be retained. Release SOCKEYE,
SALMON	Oct. 1-Dec. 31	CHUM and wild COHO. Min. size 12". Daily limit 6. No more than 3 adults may be retained of which no more than 1 may be an adult CHINOOK. Release
SALMON	Jan. 1-Mar. 31	SOCKEYE, CHUM, and wild COHO. Min. size 12". Daily limit 6. No more than 2 adults may be retained. Release SOCKEYE, CHUM, wild COHO and wild CHINOOK.
STURGEON STURGEON STURGEON SHAD EULACHON	May 1-July 9 July 10-Sept. 30 Oct. 1-Apr. 30 May 16-Mar. 31 CLOSED	Min. size 42". Max. size 60". Daily limit 1 (See page 64)*. Catch-and-release (See page 64)*. Min. size 42". Max. size 60". Daily limit 1 (See page 64)*. No min. size. No daily limit. Tributaries also CLOSED.

WATER	SPECIES	SEASON	ADDITIONAL RULES	
COLUMBIA RIVER (cont.) from Rocky Point/Tongue Point line to I-5 Bridge	TROUT WALLEYE BASS CHANNEL CATFISH Other Game Fish SALMON	May 16-Mar. 31 Year-round Year-round Year-round Year-round May 16-July 31	Min. size 12". Daily limit 2. Release wild CUTTHROAT. No min. size. Daily limit 10. No more than 5 over 18" and no more than 1 over 24" may be retained. No min. size. Daily limit 5. No more than 3 over 15" may be retained. No min. size. No daily limit. Statewide min. size/daily limit. Min. size 12". Daily limit 6. CHINOOK jacks only. Release wild	
	SALMON SHAD EULACHON	Aug. 1-Mar. 31 May 16-Mar. 31 CLOSED	CHINOOK. Min. size 12". Daily limit 6. No more than 2 adults may be retained. Release SOCKEYE, CHUM and wild COHO. Release wild CHINOOK Jan. 1-Mar. 31. No min. size. No daily limit. Tributaries also CLOSED.	
	Downstream from	n the Wauna powe	rline crossing at RM 40 near Cathlamet.	
	STURGEON STURGEON STURGEON	May 1-July 9 July 10-Sept. 30 Oct. 1-Apr. 30	Min. size 42". Max. size 60". Daily limit 1 (See below)*. Catch-and-release. * (See below) Min. size 42". Max. size 60". Daily limit 1 (See below)*.	
	Upstream from th	e Wauna powerlin	e crossing at RM 40 near Cathlamet.	
	STURGEON STURGEON	May 1-June 30 July 1-Apr. 30	Catch-and-release (See below)*. Min. size 42". Max. size 60". Daily limit 1 (See below)*.	
from I-5 Bridge to Bonneville Dam	CLOSED WATERS - at Bonneville Dam between the upstream line of Bonneville Dam and a point 600' below the fish ladder at new Bonneville Dam Powerhouse. CLOSED to angling inside the south navigation lock at Bonneville Dam from a marker on the westernmost point of Robins Island to a marker on the Oregon mainland shore.			
	TROUT WALLEYE BASS CHANNEL CATFISH Other Game Fish	June 16-Mar. 31 Year-round Year-round Year-round Year-round	Min. size 12". Daily limit 2. Release wild CUTTHROAT. No min. size. Daily limit 10. No more than 5 over 18" and no more than 1 over 24" may be retained. No min. size. Daily limit 5. No more than 3 over 15" may be retained. No min. size. No daily limit. Statewide min. size/daily limit.	
	CLOSED to fishing	for SALMON from	Beacon Rock to Bonneville Dam Nov. 1-Dec. 31.	
	SALMON	June 16-July 31 Aug. 1-Dec. 31	Min. size 12". Daily limit 6. CHINOOK jacks only. Release wild CHINOOK. Min. size 12". Daily limit 6. No more than 2 adults may be retained. Release SOCKEYE, CHUM and wild COHO.	
	CLOSED to fishing from a floating device for STURGEON from Beacon Rock to Bonneville Dam May 1-July 15. STURGEON fishing is CLOSED on the Washington mainland shore from Bonneville Dam downstream to a boundary marker about 4,000' downstream from the fish ladder at the new Bonneville Dam Powerhouse south to the downstream end of Cascade Island and across to the Oregon angling boundary on Bradford Island (about 850' downstream from fish ladder). From Bonneville Dam to a line from the Hamilton Island boat ramp to an Oregon boundary marker on Robins Island it is unlawful to fish for STURGEON except with hand-casted lines from shore. It is also unlawful to use a floating device to set line for STURGEON.			
	STURGEON STURGEON SHAD EULACHON	May 1-June 30 July 1-Apr. 30 May 16-Mar. 31 CLOSED	Catch-and-release (See below)*. Min. size 42". Max. size 60". Daily limit 1 (See below)*. No min. size. No daily limit. Tributaries also CLOSED.	

It is **anticipated** that only catch-and-release fishing for STURGEON will be allowed starting July 10 for the COLUMBIA RIVER and its tributaries downstream of the Wauna powerline crossing at RM40 near Cathlamet dependent upon reaching the 18,000 STURGEON harvest guideline. The COLUMBIA RIVER and its tributaries above the Wauna powerline crossing may switch to catch-and-release only by mid-March 2004. **Call the Fishing Hotline (360) 902-2500 or (360) 902-2700 for updates and verification.**

from Bonneville Dam to The Dalles
Dam

CLOSED WATERS - waters within 1/4 mile of the USFWS Spring Creek Hatchery grounds between posted
markers located 1/4 mile on either side of the fish ladder entrance; at The Dalles between the upstream
line of The Dalles Dam to the upstream side of the Interstate (Hwy. 197) Bridge, except fishing is permitted up
to the navigation lock wall on the Washington shore.

ALL SPECIES - night closure and non-buoyant lure restriction Aug. 1-Oct. 15.						
TROUT WALLEYE	June 16-Mar. 31 Year-round	Min. size 12". Daily limit 2. No min. size. Daily limit 10. No more than 5 over 18" and no more than 1 over 24" may be retained.				
BASS CHANNEL CATFISH Other Game Fish	Year-round Year-round Year-round	No min. size. Daily limit 5. No more than 3 over 15" may be retained. No min. size. No daily limit.				
SALMON	June 16-July 31	Statewide min. size/daily limit. Min. size 12". Daily limit 6 CHINOOK jacks only. Release wild CHINOOK.				
SALMON	Aug. 1-Dec. 31	Min. size 12". Daily limit 6. No more than 2 adults may be retained. Release SOCKEYE and CHUM.				
STURGEON STURGEON	Jan. 1-Aug. 31 Sept. 1-Dec. 31	Min. size 42". Max. size 60". Daily limit 1. Catch-and-release.				

(continued on next page)

WATER	SPECIES	SEASON	ADDITIONAL RULES	
COLUMBIA RIVER (cont.) from the Dalles Dam to McNary Dam	CLOSED WATER: approximately 300 entrance from the \ downstream to a lin	S - at John Day Da O' downstream, exce Washington shore. In the across the river fr	m between the upstream line of John Day Dam to markers ept that fishing is permitted up to 400' below the fishway ext McNary Dam between the upstream line of McNary Dam om the red and white marker on the Oregon shore on a line the wingwall of the boat lock near the Washington shore.	
	TROUT WALLEYE	June 16-Mar. 31 Year-round	Min. size 12". Daily limit 2. No min. size. Daily limit 10. No more than 5 over 18" and no more than	
	BASS CHANNEL CATFISH Other Game Fish SALMON	Year-round Year-round Year-round June 16-July 31	1 over 24" may be retained. No min. size. Daily limit 5. No more than 3 over 15" may be retained. No min. size. No daily limit. Statewide min. size/daily limit. Min. size 12". Daily limit 6 CHINOOK jacks only. Release wild CHINOOK.	
	SALMON STURGEON STURGEON	Aug. 1-Dec. 31 Jan. 1-Aug. 31	Min. size 12". Daily limit 6. No more than 2 adults may be retained. Release SOCKEYE and CHUM. Min. size 48". Max. size 60". Daily limit 1. Catch-and-release.	
		Sept. 1-Dec. 31		
from McNary Dam to Hwy. 395 Bridge at Pasco	TROUT WALLEYE	June 16-Mar. 31 Year-round	Min. size 12". Daily limit 2. No min. size. Daily limit 10. No more than 5 over 18" and no more	
	BASS CHANNEL CATFISH Other Game Fish SALMON	Year-round Year-round Year-round June 16-July 31	than 1 over 24" may be retained. No min. size. Daily limit 5. No more than 3 over 15" may be retained. No min. size. No daily limit. Statewide min. size/daily limit. Min. size 12". Daily limit 6 CHINOOK jacks only. Release wild CHINOOK.	
	SALMON	Aug. 1-Dec. 31	Min. size 12". Daily limit 6. No more than 2 adults may be retained. Release SOCKEYE and CHUM.	
	STURGEON	Year-round	Min. size 48". Max. size 60". Daily limit 1.	
from Hwy. 395 Bridge at Pasco to Old Hanford townsite wooden powerline towers (See Ringold Area Bank Fishery below)	Release all STEELHEAD with a radio-tag wire protruding from the mouth, or with a disk tag attached near the dorsal fin. CLOSED WATERS - within a 400' radius of the Columbia Irrigation District (CID) fish barrier at the mouth of the CID wasteway at Columbia Park.			
	BASS CHANNEL CATFISH Other Game Fish SALMON STEELHEAD STURGEON	Year-round Year-round Year-round Aug. 16-Dec. 31 Oct. 1-Mar. 31 Year-round	No min. size. Daily limit 5. No more than 3 over 15" may be retained. No min. size. No daily limit. Statewide min. size/daily limit. Min. size 12". Daily limit 6. No more than 2 adults may be retained. Min. size 20". Daily limit 2 STEELHEAD only. Only steelhead with both adipose fin clipped and ventral fin clipped may be retained. Min. size 48". Max. size 60". Daily limit 1.	
	Ringold Area Bank Fishery - Waters of Columbia River adjacent to Ringold Hatchery from WDFW markers 1/4 mile downstream of the Ringold wasteway outlet to WDFW markers 1/2 mile upstream of Spring Creek. Only the hatchery side of the river is open. Bank fishing only.			
	STEELHEAD	Apr. 1-Apr. 15	Min. size 20". Daily limit 2 STEELHEAD only. Only steelhead with both adipose fin clipped and ventral fin clipped may be retained.	
from the Old Hanford townsite wooden powerline towers to Vernita Bridge	TROUT BASS CHANNEL CATFISH Other Game Fish SALMON STURGEON	CLOSED Feb. 1-Oct. 22 Feb. 1-Oct. 22 Feb. 1-Oct. 22 Aug. 16-Oct. 22 June 16-Oct. 22	No min. size. Daily limit 5. No more than 3 over 15" may be retained. No min. size. No daily limit. Statewide min. size/daily limit. Min. size 12". Daily limit 6. No more than 2 adults may be retained. Min. size 48". Max. size 60". Daily limit 1.	
from Vernita Bridge to Priest Rapids Dam	CLOSED WATERS - at Jackson (Moran) Creek: all waters of the Priest Rapids Hatchery system on the Columbia River, extending to mid-stream Columbia River between boundary markers locate upstream and 400' downstream of the mouth. CLOSED WATERS - at Priest Rapids Dam between the upstream line of the dam downstream to the boundary markers 650' below the fish lace			
	TROUT BASS CHANNEL CATFISH Other Game Fish SALMON STURGEON	CLOSED Year-round Year-round Year-round Aug. 16-Oct. 22 Year-round	No min. size. Daily limit 5. No more than 3 over 15" may be retained. No min. size. No daily limit. Statewide min. size/daily limit. Min. size 12". Daily limit 6. No more than 2 adults may be retained. Min. size 48". Max. size 60". Daily limit 1.	
from Priest Rapids Dam to Rocky Reach Dam	750' downstream of	of east fish ladder an ock Island Dam betv	n between the upstream line of the dam to boundary markers Id 500' downstream of west fish ladder. CLOSED WATERS - at Rocky ween the upstream line of the dam to boundary markers 400'	
	TROUT Other Game Fish STURGEON	CLOSED Year-round Year-round	Statewide min. size/daily limit. Catch-and-release.	
(continued on next page)			Rules (nages 17, 21-22) remain in effect 65	

WATER	SPECIES	SEASON	ADDITIONAL RULES	
COLUMBIA RIVER (cont.) from Rocky Reach Dam to Chief Joseph Dam	The Columbia River above Chief Joseph Dam is listed in the Eastside Lakes section as Rufus Wo Above Grand Coulee Dam it is listed as Roosevelt Lake. CLOSED WATERS - at Wells Dam between the upstream line of Wells Dam to boundary mark below the spawning channel discharge (on Chelan Co. side) and fish ladder (on Douglas Co. s Chief Joseph Dam CLOSED to fishing from the Okanogan Co. shore between the dam and the 17 Bridge. CLOSED to fishing from a floating device downstream of Chief Joseph Dam from the boundary marker to the Corps of Engineers safety zone marker.			
	TROUT Other Game Fish STURGEON	CLOSED Year-round Year-round	Statewide min. size/daily limit. Catch-and-release.	
COLVILLE RIVER (Stevens Co.) from mouth to bridge at town of Valley	TROUT WALLEYE Other Game Fish STURGEON	Year-round Year-round Year-round CLOSED	Min. size 8". Daily limit 5. No more than 2 BROWN TROUT may be retained Oct. 1-Nov. 30. No min. size. Daily limit 5. No more than 1 over 18" may be retained. Statewide min. size/daily limit.	
from Valley upstream and tributaries	All Game Fish	June 1-Oct. 31	Statewide min. size/daily limit. Selective gear rules.	
COOPER RIVER (Kittitas Co.) mouth to Cooper Lake	All Game Fish	June 1-Oct. 31	Statewide min. size/daily limit. Selective gear rules.	
COTTONWOOD CREEK (Lincoln Co.)	All Game Fish	Year-round	Statewide min. size/daily limit.	
COWICHE CREEK (Yakima Co.)	All Game Fish	June 1-Oct. 31	Statewide min. size/daily limit. Selective gear rules.	
COYOTE CREEK (Adams Co.)	All Game Fish	Apr. 1-Sept. 30	Statewide min. size/daily limit.	
CRAB CREEK (Grant and Adams Co.) from Hwy. 26 to Morgan Lake Rd. in Section 36	All Game Fish	Mar. 1-Sept. 30	Statewide min. size/daily limit.	
from Morgan Lake Rd. in Section 36 to O'Sullivan Dam (including Marsh Units I and II impoundments)	CLOSED WATERS			
CRAB CREEK (Grant/Lincoln Co.) and tributaries	March 1-May 31 in shoreline markers	the following area	k 3/4" or less measured point to shank may be used from s: 1) From Grant. Co. Rd 7 downstream to the fountain buoy and am of the Alder St. Fill, and 2) from Moses Lake outlets (spillways) outlet streams.	
	All Game Fish	Year-round	Statewide min. size/daily limit.	
DEEP CREEK (Yakima Co.) (tributary to Bumping Lake)	CLOSED WATERS junction of USFS F	S - mouth to secon Rds. 1800 and 1808	d bridge crossing on USFS Rd. 1808 (approximately 3.7 miles from 8).	
DE ROUX CREEK (Kittitas Co.) tributary to North Fork Teanaway River	All Game Fish	June 1-Oct. 31	Statewide min. size/daily limit. Selective gear rules.	
EARLY WINTERS CREEK (Okanogan Co.)	CLOSED WATERS	5		
ENTIAT RIVER (Chelan Co.) from mouth (Hwy. 97 Bridge) to Entiat Falls	CLOSED WATERS Downstream from	S Apr. 1-Nov. 30. Hwy. 97 Columbia	River rules apply (see above).	
	WHITEFISH	Dec. 1-Mar. 31	No min. size. Daily limit 15 WHITEFISH only. Only 1 single hook 3/16" or smaller measured point to shank (size #14) may be used.	
GOAT CREEK (Okanogan Co.)	CLOSED WATERS			
GOLD CREEK, GOLD CREEK POND, AND OUTLET CHANNEL (Kittitas Co.) (tributary to Keechelus Lake)	CLOSED WATERS			
GOLD CREEK (Okanogan Co.) from mouth to confluence with North Fork	CLOSED WATERS	S		
GOOSE CREEK (Lincoln Co.) within the city limits of Wilbur	Juveniles (under	15 years old) and	person with disabilities with a reduced fee license only.	
	All Game Fish	Year-round	Statewide min. size/daily limit.	
		les. all Statewide		

WATER	SPECIES	SEASON	ADDITIONAL RULES
GRANDE RONDE RIVER (Asotin Co.) from mouth to County Rd. Bridge (about 2-1/2 miles upstream)	TROUT Other Game Fish	Year-round Year-round	Min. size 10". Daily limit 2. Release all STEELHEAD. Selective gear rules Sept. 1-May 31. Statewide min. size/daily limit. Selective gear rules Sept. 1-May 31.
from County Rd. Bridge to Oregon state line and all tributaries	All Game Fish WHITEFISH STEELHEAD	June 1-Oct. 31 Nov. 1-Apr. 15 Nov. 1-Apr. 15	Statewide min. size/daily limit. Selective gear rules. No min. size. Daily limit 15 WHITEFISH only. Barbless hooks required. Tributaries CLOSED to fishing for WHITEFISH. Min. size 20". Daily limit 2 hatchery STEELHEAD. Barbless hooks required. Tributaries CLOSED to fishing for STEELHEAD.
GRANITE CREEK (Pend Oreille Co.) and all tributaries	CLOSED WATERS	S	
HARVEY CREEK (Pend Oreille Co.)	CLOSED WATERS	S - from mouth to E	Bridge 4830 on county road (about 1-1/2 miles).
(tributary to Sullivan Lake)	All Game Fish	June 1-Oct. 31	Statewide min. size/daily limit. Selective gear rules.
HAWK CREEK (Lincoln Co.) and tributaries upstream of the Falls at Hawk Creek Campground	All Game Fish	Year-round	Statewide min. size/daily limit.
HAYS CREEK (Adams Co.)	All Game Fish	Apr. 1-Sept. 30	Statewide min. size/daily limit.
ICICLE RIVER (Creek) (Chelan Co.) from mouth to Leavenworth National Fish Hatchery rack	CLOSED WATERS	S	
from Leavenworth National Fish Hatchery rack to Leland Creek	All Game Fish	June 1-Oct. 31	Statewide min. size/daily limit. Selective gear rules.
INDIAN CREEK (Yakima Co.)	CLOSED WATERS about 2.5 miles on	S - from Rimrock R trail #1105 from th	leservoir upstream 5.75 miles to the impassable waterfall located e end of Indian Creek Rd. (USFS Rd #1308).
	EASTERN BROOK TROUT	June 1-Oct. 31	No min. size. No daily limit. EASTERN BROOK TROUT do not count
	All Other TROUT Other Game Fish		as part of the TROUT daily limit. Min. size 8". Daily limit 2. Statewide min. size/daily limit.
INGALLS CREEK (Chelan Co.)	CLOSED WATERS	S - mouth to Alpine	Lakes wilderness boundary.
JASMINE CREEK (Okanogan Co.)	Juveniles only (u	nder 15 years old)).
	All Game Fish	Year-round	Statewide min. size/daily limit.
JEWITT CREEK (Klickitat Co.)	Juveniles only (u	nder 15 years old)).
	TROUT Other Game Fish	June 1-Oct. 31 June 1-Oct. 31	No min. size. Daily limit 5. Statewide min. size/daily limit.
KACHESS RIVER (Kittitas Co.)	Mineral Creek.	S - from Kachess Rase of Kachess Dar	Reservoir to the impassible 50-60' waterfall about 1/2 mile upstream of m.
	All Game Fish	June 1-Oct. 31	Statewide min. size/daily limit. Selective gear rules.
KALISPELL CREEK and all tributaries (Pend Oreille Co.)	All Game Fish	Last Sat. in AprOct. 31	Statewide min. size/daily limit. Selective gear rules.
KETTLE RIVER (Ferry/Stevens Co.) from Barstow Bridge upstream	TROUT WHITEFISH Other Game Fish	Year-round Year-round Year-round	Min. size 12". Daily limit 2, except catch-and-release Nov. 1-May 31. Selective gear rules June 1-Oct. 31. No min. size. Daily limit 15 WHITEFISH only. Only one single hook 3/16" measured point to shank (size #14) may be used Nov. 1-May. 31. Statewide min. size/daily limit, except catch-and-release rules Nov. 1-May 31. Selective gear rules Jun 1Oct. 31.
VI IOVITAT DIVED ///iodidat On Victoria	STURGEON	CLOSED	·
KLICKITAT RIVER (Klickitat Co.) from mouth to 400' upstream from #5 fishway	ALL SPECIES - ni restriction Aug. 1-J	ight closure and no	Bridge to 400' upstream from #5 fishway. n-buoyant lure restriction May 1-May 30. Non-buoyant lure
	TROUT Other Game Fish SALMON SALMON &	June 1-Nov. 30 June 1-Nov. 30 June 1-Jan. 31 May 1-May 31	Min. size 12". Daily limit 2. Statewide min. size/daily limit. Min. size 12". Daily limit 6. No more than 2 adults may be retained. SALMON - Min. size 12". STEELHEAD - Min. size 20". Daily limit 2
	STEELHEAD		SALMÓN or hatchery STEELHEAD. Open Mondays, Wednésdays and Saturdays only.

WATER	SPECIES	SEASON	ADDITIONAL RULES
KLICKITAT RIVER (cont.) from 400' upstream from #5 fishway to boundary markers above Klickitat Salmon Hatchery	above hatchery.		markers below Klickitat Salmon Hatchery to boundary markers
	TROUT Other Game Fish WHITEFISH	June 1-Nov. 30 June 1-Nov. 30 Dec. 1-Mar. 31	Min. size 12". Daily limit 2. Statewide min. size/daily limit. No min. size. Daily limit 15 WHITEFISH only. Only 1 single hook 3/16" or smaller measured point to shank (size #14) may be used.
	SALMON SALMON	June 1 - July 31 Aug. 1-Nov. 30	Min. size 12". Daily limit 6 JACKS only. Min. size 12". Daily limit 6. No more than 2 adults may be retained. Release CHINOOK Nov. 1-Nov. 30.
from boundary markers above	CLOSED WATERS	S - from the Yakam	a Reservation boundary upstream, and all tributaries.
Klickitat Salmón Hatchery upstream	TROUT Other Game Fish WHITEFISH	June 1-Nov. 30 June 1-Nov. 30 Dec. 1-Mar. 31	Min. size 12". Daily limit 2. Statewide min. size/daily limit. No min. size. Daily limit 15 WHITEFISH only. Only 1 single hook 3/16" or smaller measured point to shank (size #14) may be used.
LAKE CREEK (Okanogan Co.) from mouth to Black Lake	CLOSED WATERS	5	
from Black Lake to Three Pong Creek	All Game Fish	June 1-Oct. 31	Statewide min. size/daily limit. Selective gear rules.
LATAH (HANGMAN) CREEK (Spokane Co.)	All Game Fish	Year-round	Statewide min. size/daily limit.
LITTLE KLICKITAT RIVER (Klickitat Co.) within Goldendale city limits	Juveniles under 1	5 years old only.	
oo.) within obtainable only infines	TROUT Other Game Fish		No min. size. Daily limit 5. Statewide min. size/daily limit.
LITTLE NACHES RIVER (Yakima Co.)	All Game Fish	June 1-Oct. 31	Statewide min. size/daily limit. Selective gear rules.
LITTLE PEND OREILLE RIVER (Stevens Co.) from the Little Pend Oreille wildlife Refuge boundary about 1 mile downstream from the refuge headquarters office to Crystal falls	EASTERN BROOK TROUT Other Game Fish	June 1-Oct. 31 June 1-Oct. 31	No min. size. Daily limit 5. Selective gear rules. Catch-and-release. Selective gear rules.
LITTLE SPOKANE RIVER (Spokane Co.) from mouth to SR 291 Bridge	All Game Fish	Year-round	Statewide min. size/daily limit.
from SR 291 Bridge to West Branch	All Game Fish WHITEFISH	Last Sat. in AprOct. 31 Dec. 1-Mar. 31	Statewide min. size/daily limit. No min. size. Daily limit 15 WHITEFISH only. Only 1 single hook 3/16" or smaller measured point to shank (size #14) may be used.
upstream of West Branch	CLOSED WATERS	S - from inlet to Cha	ain lake upstream 1/4 mile to the railroad crossing culvert.
	All Game Fish	June 1-Oct. 31	Statewide min. size/daily limit. KOKANEE must be released upstream of the bridge at Fridegar Road, including the waters of Chain Lake.
LITTLE WENATCHEE RIVER (Chelan Co.) from Lake Wenatchee to the falls below U.S. Forest Service Rd. 6700 Bridge at Riverside Campground	CLOSED WATERS	5	
LOST RIVER (Okanogan Co.) from mouth to Monument Creek	CLOSED WATERS	S	
from Monument Creek to outlet of Cougar Lake	TROUT Dolly Varden/bull trout	June 1-Oct. 31 June 1-Oct. 31	Min. size 14". Daily limit 2. Selective gear rules. Min. size 14". May be retained as part of the TROUT daily limit. Selective gear rules.
	Other Game Fish	June 1-Oct. 31	Statewide min. size/daily limit. Selective gear rules.
MAD RIVER (Chelan Co.)	CLOSED WATERS - from mouth to Jimmy Creek.		
MERCER CREEK (Kittitas Co.) that portion within Ellensburg city limits	Juveniles only (u	nder 15 years old)	
position maint Entripology atty infino	TROUT Other Game Fish	June 1-Oct. 31 June 1-Oct. 31	No min. size. Daily limit 5. Statewide min. size/daily limit.
METHOW RIVER (Okanogan Co.) from mouth (Hwy. 97 Bridge) to Gold Creek	Downstream of Hw CLOSED WATERS	vy. 97 bridge, Colur S - Apr. 1-Nov. 30	mbia River rules apply (See page 66).
	WHITEFISH	Dec. 1-Mar. 31	No min. size. Daily limit 15 WHITEFISH only. Only 1 single hook 3/16" or smaller measured point to shank (size #14) may be used.
			Pulos (pages 17, 21, 22) remain in effect

WATER	SPECIES	SEASON	ADDITIONAL RULES
METHOW RIVER (cont.)from Gold Creek to Weeman Bridge (8 miles upstream from Winthrop)	All Game Fish WHITEFISH	June 1-Sept. 30 Dec. 1-Mar. 31	Catch-and-release. Selective gear rules. No min. size. Daily limit 15 WHITEFISH only. Only 1 single hook 3/16" or smaller measured point to shank (size #14) may be used.
from Weeman Bridge to the falls	CLOSED WATER	S - Apr. 1-Nov. 30	
above Brush Creek	WHITEFISH	Dec. 1-Mar. 31	No min. size. Daily limit 15 WHITEFISH only. Only 1 single hook 3/16" or smaller measured point to shank (size #14) may be used.
METHOW RIVER TRIBUTARIES not listed in Special Rules (Okanogan Co.)	ALL SPECIES - Se	elective gear rules.	
istoa in Opeolari vales (Okariogan Go.)	TROUT Other Game Fish	June 1-Oct. 31 June 1-Oct. 31	Min. size 8". Max. size 20". CLOSED to fishing for STEELHEAD. Statewide min. size/daily limit.
MILL CREEK (Chelan Co.) tributary to Nason Creek	CLOSED WATERS	S	
MILL CREEK (Walla Walla Co.) from mouth to Roosevelt St. Bridge within city	CLOSED WATERS Walla Walla.	S - from concrete c	hannel at 9th Ave. Bridge to Roosevelt St. Bridge, within city limits of
limits of Walla Walla	All Game Fish STEELHEAD	June 1-Aug. 31 Sept. 1-Apr.15	Statewide min. size/daily limit. Min. size 20". Daily limit 2 hatchery STEELHEAD only. Barbless hooks required.
from Roosevelt St. Bridge upstream	CLOSED WATER	S - all tributaries.	
	All Game Fish	June 1-Oct. 31	Statewide min. size/daily limit. Selective gear rules. CLOSED to fishing for STEELHEAD.
MINERAL CREEK (Kittitas Co.) (tributary to upper Kachess River)	CLOSED WATER	S - from mouth to w	rilderness boundary.
NACHES RIVER (Yakima Co.) from mouth to confluence with Tieton River	TROUT Other Game Fish WHITEFISH	June 1-Oct. 31 June 1-Oct. 31 Dec. 1-Mar. 31	Min. size 12". Daily limit 2. Max. size 20". Selective gear rules. Statewide min. size/daily limit. Selective gear rules. No min. size. Daily limit 15 WHITEFISH only. Only 1 single hook 3/16" or smaller measured point to shank (size #14) may be used.
from confluence with Tieton River to Rattlesnake Creek	TROUT Other Game Fish WHITEFISH	June 1-Oct. 31 June 1-Oct. 31 Dec. 1-Mar. 31	Catch-and-release. Selective gear rules. Statewide min. size/daily limit. Selective gear rules. No min. size. Daily limit 15 WHITEFISH only. Only 1 single hook 3/16" or smaller measured point to shank (size #14) may be used.
from Rattlesnake Creek upstream	TROUT Other Game Fish WHITEFISH	June 1-Oct. 31 June 1-Oct. 31 Dec. 1-Mar. 31	Min. size 12". Daily limit 2. Max. size 20". Selective gear rules. Statewide min. size/daily limit. Selective gear rules. No min. size. Daily limit 15 WHITEFISH only. Only 1 single hook 3/16" or smaller measured point to shank (size #14) may be used.
NAENUM CREEK (Kittitas Co.)	All Game Fish	June 1-Oct. 31	Statewide min. size/daily limit. Selective gear rules.
NAPEEQUA RIVER (Chelan Co.) mouth to Twin Lakes Creek	CLOSED WATERS	S	
NASON CREEK (Chelan Co.) from mouth to Smith Brook	CLOSED WATERS	S	
from Smith Brook to Stevens Creek	All Game Fish	June 1-Oct. 31	Statewide min. size/daily limit. Selective gear rules.
NEGRO CREEK (Lincoln Co.) from the mouth at Sprague Lake to the town of Sprague	All Game Fish	Year-round	Statewide min. size/daily limit.
NEGRO CREEK (Whitman Co.)	All Game Fish	Last Sat. in AprJuly 15	Statewide min. size/daily limit.
OKANOGAN RIVER (Okanogan Co.) from mouth to highway bridge at Malott	TROUT Other Game Fish	CLOSED Year-round	Statewide min. size/daily limit.
upstream of the highway bridge at	CLOSED WATER	S - from Zosel Dam	downstream to 1/4 mile below the railroad trestle.
Malott	TROUT Other Game Fish	CLOSED June 1-Aug. 31	Statewide min. size/daily limit.
OUTLET CREEK (Klickitat Co.)	TROUT Other Game Fish	June 1-Oct. 31 June 1-Oct. 31	Min. size 8". Daily limit 5. Statewide min. size/daily limit.

WATER	SPECIES	SEASON	ADDITIONAL RULES	
PALOUSE RIVER and tributaries Whitman Co.) except Rock Creek	All Game Fish	Year-round	Statewide min. size/daily limit.	
PANTHER CREEK (Chelan Co.)	CLOSED WATER	S		
PATAHA CREEK (Garfield Co.) from mouth to Pomeroy city limits	All Game Fish	June 1-Oct. 31	Statewide min. size/daily limit.	
within the city limits of Pomeroy	Juveniles only (u	nder 15 years old).	
	All Game Fish	June 1-Oct. 31	Statewide min. size/daily limit.	
upstream from city limits of Pomeroy	All Game Fish	June 1-Oct. 31	Statewide min. size/daily limit. Selective gear rules.	
PEND OREILLE RIVER (Pend Oreille Co.)	WDFW and Kalisp CLOSED WATER	el tribal licenses re S - all sloughs with	equired to fish Calispel Slough. in the boundaries of the Kalispel Reservation, except Calispel Slough.	
	All Game Fish	Year-round	Statewide min. size/daily limit.	
PESHASTIN CREEK (Chelan Co.) mouth to Ruby Creek	CLOSED WATER	S		
RATTLESNAKE CREEK (Yakima Co.)	All Game Fish	June 1-Oct. 31	Catch-and-release. Selective gear rules.	
RINGOLD SPRINGS CREEK (Franklin Co.) (Hatchery Creek)	CLOSED WATER	S		
ROCK CREEK (Adams/Whitman Co.) mouth to Endicott Road	All Game Fish	Year-round	Statewide min. size/daily limit.	
from Endicott Road to the bridge on George Knott Road at Revere	All Game Fish	June 1-Oct. 31	Catch-and-release. Selective gear rules.	
upstream of George Knott Road	All Game Fish	Year-round	Statewide min. size/daily limit.	
ROCKY FORD CREEK AND PONDS (Grant Co.)	All Game Fish	Year-round	Catch-and-release and fly fishing only. Fishing from bank only (no wading).	
ROOSEVELT LAKE TRIBUTARIES between Grand Coulee Dam and State Hwy. 25 Bridge at Northport - except Barnaby Creek, Nancy Creek and tributaries listed elsewhere in Special Rules	TROUT Other Game Fish STURGEON	June 1-Oct. 31 June 1-Oct. 31 CLOSED	No min. size.". Daily limit 5. Statewide min. size/daily limit.	
RUFUS WOODS LAKE TRIBS (Douglas/Okanogan Co.)	All Game Fish STURGEON	June 1-Oct. 31 CLOSED	Statewide min. size/daily limit.	
SALMON CREEK (Okanogan Co.)	CLOSED WATER	S		
SALMON CREEK, NORTH FORK (Okanogan Co.)	All Game Fish	June 1-Oct. 31	Statewide min. size/daily limit. Selective gear rules.	
SALMON CREEK, WEST FORK (Okanogan Co.) from mouth to South Fork	All Game Fish	June 1-Oct. 31	Statewide min. size/daily limit. Selective gear rules.	
SAN POIL RIVER (Ferry Co.)	CLOSED to fishing contact the Colville	g for STURGEON. e Confederated Trib	When fishing within the boundaries of the Colville Indian Reservation per for tribal permits and regulations, call (509) 634-4711.	
SHELLNECK CREEK (Yakima Co.)	CLOSED WATER	S		
SHERMAN CREEK (Ferry Co.) from mouth at Roosevelt Lake to 400'	CLOSED WATERS - from hatchery boat dock to 400' upstream of hatchery water diversion dam.			
upstream of hatchery water diversion dam	All Game Fish	Dec. 1-Aug. 31	Statewide min. size/daily limit.	
SIMILKAMEEN RIVER (Okanogan Co.) from mouth to Enloe Dam	CLOSED WATER	S - Apr. 1-Nov. 30		
	WHITEFISH	Dec. 1-Mar. 31	No min. size. Daily limit 15 WHITEFISH only. Only 1 single hook 3/16" or smaller measured point to shank (size #14) may be used.	
from Enloe Dam to Canadian border	All Game Fish WHITEFISH	June 1-Oct. 31 Dec. 1-Mar. 31	Statewide min. size/daily limit. No min. size. Daily limit 15 WHITEFISH only. Only 1 single hook 3/16" or smaller measured point to shank (size #14) may be used.	

MATER	CDECIES	CEACON	ADDITIONAL DILLEC	
WATER	SPECIES	SEASON	ADDITIONAL RULES Statewide min. circ/doily limit. Selective goor rules	
SINLAHEKIN CREEK (Okanogan Co.) from Palmer Lake to Cecile Creek bridge		June 1-Aug. 31 Dec. 1-Mar. 31	Statewide min. size/daily limit. Selective gear rules. No min. size. Daily limit 15 WHITEFISH only. Only 1 single hook 3/16" or smaller measured point to shank (size #14) may be used.	
SNAKE RIVER - where the river coincides with the boundary between Washington and Idaho, the license of either state is valid. Angler must comply with the laws of the state issuing the license. An angler licensed only in Idaho may not fish on the Washington shore or in Washing sloughs or tributaries. An angler fishing is restricted to one daily limit even if licensed by both states.				
	entrance at Lyons Granite Dam: and	Ferry Hatchery; wit within an area 1.20	e base of any dam; within a 400' radius around the fish ladder thin a 200' radius upstream of the fish ladder exit above Lower 00' downstream from the base of the west lock gate at Little Goose River and 100' out into the river from said river bank.	
	TROUT BASS CHANNEL CATFISH WALLEYE Other Game Fish STURGEON	June 16-Mar. 31 Year-round Year-round Year-round Year-round Year-round	Min. size 10". Daily limit 6. No more than 2 over 20" may be retained. Barbless hooks required when fishing for STEELHEAD. Release all STEELHEAD June 16-Aug. 31. No min. size. Daily limit 5. No more than 3 over 15" may be retained. No min. size. No daily limit Min. size 18". Daily limit 5. No more than 1 over 24" may be retained. Statewide min. size/daily limit. Min. size 48". Max. size 60". Daily limit 1. Catch-and-release for all STURGEON in waters upstream of Lower Granite Dam (includes all tributaries of the Snake River above this point). For STURGEON rules in Snake River tributaries, see rules for adjoining mainstem waters.	
SPOKANE RIVER (Spokane Co.) from mouth (SR 25 Bridge) to Seven Mile Bridge, except Long Lake, formed by Long Lake Dam (see also Long Lake, page 83)	TROUT WALLEYE Other Game Fish SALMON STURGEON	Year-round June 1-Mar. 31 Year-round Year-round CLOSED	Min. size 8". Daily limit 5. No more than 2 over 20" may be retained. No min. size. Daily limit 5. No more than 1 over 18" may be retained. Statewide min. size/daily limit. Statewide min. size/daily limit. Landlocked SALMON rules apply.	
from Seven Mile Bridge to Monroe Street Dam	TROUT Other Game Fish SALMON STURGEON	Year-round Year-round Year-round CLOSED	Min. size 8". Daily limit 1. Release all wild TROUT (only RAINBOW TROUT with missing adipose fin may be possessed. There must be a healed scar in the location of the missing fin) Selective gear rules. Statewide min. size/daily limit. Selective gear rules. Statewide min. size/daily limit. Landlocked SALMON rules apply.	
from Monroe Street Dam to Upriver Dam	All Game Fish SALMON	Year-round Year-round	Statewide min. size/daily limit. Landlocked SALMON rules apply.	
from Upriver Dam to Idaho state boundary (See DOH Fish Consump- tion Advisories, page 22)	All Game Fish SALMON	June 1-Oct. 31 June 1-Oct. 31	Catch-and-release. Selective gear rules, except motors allowed. Catch-and-release. Selective gear rules, except motors allowed.	
SPRING CREEK (Klickitat Co.)	TROUT Other Game Fish	June 1-Oct. 31 June 1-Oct. 31	Min. size 8". Daily limit 5. Statewide min. size/daily limit.	
STEHEKIN RIVER (Chelan Co.) from mouth to Agnes Creek	All Game Fish TROUT Other Game Fish	Mar. 1-June 30 July 1-Oct. 31 July 1-Oct. 31	Catch-and-release. Selective gear rules. Min. size 15". Daily limit 2. Release CUTTHROAT. Selective gear rules. Statewide min. size/daily limit. Selective gear rules.	
SULLIVAN CREEK (Pend Oreille Co.) from Mill Pond upstream	All Game Fish	June 1-Oct. 31	Statewide min. size/daily limit. Selective gear rules.	
SWAUK CREEK (Kittitas Co.)	All Game Fish	June 1-Oct. 31	Statewide min. size/daily limit. Selective gear rules.	
TANEUM CREEK (Kittitas Co.)	All Game Fish	June 1-Oct. 31	Statewide min. size/daily limit. Selective gear rules.	
TEANAWAY RIVER (Kittitas Co.) including North Fork	All Game Fish	June 1-Oct. 31	Statewide min. size/daily limit. Selective gear rules.	
TIETON RIVER (Yakima Co.)	Lawful to fish to ba	se of Tieton (Rimro	ock) Dam.	
	All Game Fish WHITEFISH	June 1-Oct. 31 Dec. 1-Mar. 31	Statewide min. size/daily limit. Selective gear rules. No min. size. Daily limit 15 WHITEFISH only. Only 1 single hook 3/16" or smaller measured point to shank (size #14) may be used.	
TIETON RIVER, NORTH FORK	CLOSED WATER	S - the spillway cha	annel and within 400' of Clear Lake Dam.	
(Yakima Co.) from Rimrock Lake to Clear Lake Dam	All Game Fish	June 1-Aug. 15	Statewide min. size/daily limit.	
TIETON RIVER, SOUTH FORK (Yakima Co.)	CLOSED WATER	S - from mouth to b	oridge on USFS Rd. 1070 (approximately 12.5 miles).	
			Pulse (negge 47, 24, 22) remain in effect	

	0050150	0510011	ADDITIONAL DUE TO
WATER TOUCHET RIVER (Columbia/Walla	All Game Fish	SEASON June 1-Oct. 31	ADDITIONAL RULES Statewide min. size/daily limit.
Walla Co.) from mouth to the confluence of NORTH and SOUTH FORKS	STEELHEAD BROWN TROUT	Nov. 1-Apr. 15	Min. size 20". Daily limit 2 hatchery STEELHEAD and BROWN TROUT combined. Barbless hooks required. No min. size. Daily limit 2 Hatchery STEELHEAD and BROWN TROUT combined. Barbless hooks required.
NORTH FORK mouth to Spangler Creek	CLOSED WATER	S - all tributaries.	
Greek	STEELHEAD Other Game Fish	CLOSED June 1-Oct. 31	Statewide min. size/daily limit. Selective gear rules.
NORTH FORK above Spangler Creek	CLOSED WATER	S - all tributaries.	
Oleek	STEELHEAD Other Game Fish	CLOSED June 1-Aug. 31	Statewide min. size/daily limit. Selective gear rules.
WOLF FORK from the mouth to Coates Creek and Robinson Fork	CLOSED WATER	S - all tributaries.	
Goales Greek and Robinson Fork	STEELHEAD Other Game Fish	CLOSED June 1-Oct. 31	Statewide min. size/daily limit. Selective gear rules.
WOLF FORK above Coates Creek	CLOSED WATER	S - all tributaries.	
	STEELHEAD Other Game Fish	CLOSED June 1-Aug. 31	Statewide min. size/daily limit. Selective gear rules.
SOUTH FORK mouth to Griffin Fork	STEELHEAD Other Game Fish	CLOSED June 1-Oct. 31	Statewide min. size/daily limit. Selective gear rules.
SOUTH FORK above Griffin Fork	CLOSED WATER	S - all tributaries.	
	STEELHEAD Other Game Fish	CLOSED June 1-Aug. 31	Statewide min. size/daily limit. Selective gear rules.
TUCANNON RIVER (Columbia/Garfield Co.) from mouth to Cummings Bridge	CLOSED WATERS - all tributaries.		
Co.) Hom mount to Cuminings Bridge	All Game Fish	June 1-Oct. 31	Statewide min. size/daily limit. Selective gear rules upstream of
	STEELHEAD	Nov. 1-Apr. 15	Turner Rd. bridge at Marengo. Min. size 20". Daily limit 2 hatchery STEELHEAD only. Barbless
	WHITEFISH	Nov. 1-Apr. 15	hooks required. No min. size. Daily limit 15 WHITEFISH only. Barbless hooks required.
from Cummings Bridge upstream	CLOSED WATERS - all tributaries and mainstem from Cummings Bridge upstream to 500' above the Rainbow Lake intake and from Cow Camp Bridge upstream.		
	STEELHEAD Other Game Fish		Statewide min. size/daily limit. Selective gear rules.
TWISP RIVER (Okanogan Co.) from mouth to War Creek	All Game Fish	June 1-Sept. 30	Catch-and-release. Selective gear rules.
from War Creek to South Fork Twisp River	CLOSED WATER	S	
UMTANUM CREEK (Kittitas Co.)	All Game Fish	June 1-Oct. 31	Statewide min. size/daily limit. Selective gear rules.
UNION CREEK (Yakima Co.)	CLOSED WATERS - from mouth to falls (about 1/4 mile).		
	All Game Fish	June 1-Oct. 31	Statewide min. size/daily limit.
WALLA WALLA RIVER (Walla Walla Co.) from mouth to Touchet River	TROUT Other Game Fish	June 1-Mar. 31 Year-round	Min. size 8". Daily limit 2. Barbless hooks required for STEELHEAD. Statewide min. size/daily limit.
from Touchet River to Oregon state boundary and all tributaries, except Mill Creek and Touchet River	All Game Fish STEELHEAD	June 1-Oct. 31 Nov. 1-Apr. 15	Statewide min. size/daily limit. Statewide min. size/daily limit. Hatchery STEELHEAD only. Barbless hooks required. All tributaries CLOSED to fishing for STEELHEAD.
WENAHA RIVER tributaries in Washington	All Game Fish	June 1-Aug. 31	Statewide min. size/daily limit.
WENATCHEE RIVER (Chelan Co.) from mouth to Lake Wenatchee	CLOSED WATER	S	
from mouth to Hwy. 2 Bridge at Leavenworth	WHITEFISH	Dec. 1-Mar. 31	No min. size. Daily limit 15 WHITEFISH only. Only 1 single hook 3/16" or smaller measured point to shank (size #14) may be used.
		loc all Statewide	

WATER	SPECIES	SEASON	ADDITIONAL RULES	
WHITE RIVER (Chelan Co.) from	CLOSED WATERS		ADDITIONAL NOLLO	
mouth to White River Falls	OLOGED WATERO			
WHITE SALMON RIVER (Klickitat/ Skamania Co.) from markers on the east and west shores and when buoys	ALL SPECIES - non-buoyant lure restriction Aug. 1-Dec. 31. Bank fishing only downstream from the Hwy 14 Bridge.			
are in place southerly to the buoy and east-west between the buoys to the	TROUT Other Game Fish	July 1-Mar. 31 July 1-Mar. 31	Min. size 14". Daily limit 2. Statewide min. size/daily limit.	
powerhouse	SALMON & STEELHEAD SALMON	Apr. 1-June 30 July 1-Mar. 31	SALMON - Min. size 12". STEELHEAD - min. size 20". Daily limit is a total of 2 SALMON or hatchery STEELHEAD. Min. size 12". Daily limit 6 of which no more than 2 adults may be retained. Release CHINOOK Oct. 1-Dec. 31 from posted markers 1/2 mile upstream of the Hwy. 14 bridge upstream.	
from the powerhouse to Northwest- ern (Condit) Dam	CLOSED WATER	S - from Northwest	ern Dam downstream 400'.	
em (Condit) Dam	TROUT Other Game Fish	Nov. 16-Apr. 30 Nov. 16-Apr. 30	Min. size 14". Daily limit 2. Statewide min. size/daily limit.	
	SALMON & STEELHEAD	Apr. 1-June 15	Min. size 12". Daily limit is a total of 2 SALMON or hatchery STEELHEAD	
	SALMON	Nov. 16-Mar. 31	SALMON - Min. size 12". STEELHEAD - min. size 20". Daily limit 6 of which no more than 2 adults may be retained. Release CHINOOK Nov. 16-Dec. 31.	
from gas pipeline crossing above Northwestern Lake upstream to Gilmer Creek	TROUT Other Game Fish	June 1-Oct. 31 June 1-Oct. 31	Min. size 12". Daily limit 2. Selective gear rules. Statewide min. size/daily limit. Selective gear rules.	
WIDE HOLLOW CREEK (Yakima Co.)	TROUT Other Game Fish	June 1-Oct. 31 June 1-Oct. 31	No min. size. Daily limit 5. Statewide min. size/daily limit.	
WILSON CREEK (Kittitas Co.)	Juveniles only (u	nder 15 years old)).	
(2 branches within Ellensburg city limits)	TROUT Other Game Fish	Year-round Year-round	No min. size. Daily limit 5. Statewide min. size/daily limit.	
WOLF CREEK (Okanogan Co.) mouth to South Fork	CLOSED WATERS			
YAKIMA RIVER (Yakima Co.) entire river, including tributaries and drains	Downstream of Hw	vy. 240 Bridge Colu	umbia River rules apply (See page 65).	
(See DOH Fish Consumption advisories, page 22)	TROUT		CLOSED to fishing for STEELHEAD.	
from mouth (Hwy. 240 Bridge) to Prosser Dam	ALL SPECIES - non-buoyant lure restriction and night closure Sept. 16-Oct. 31. Chumming permitted. CLOSED WATERS - from Prosser Dam downstream 400'.			
	TROUT BASS	June 1-Mar. 31 Year-round	Min. size 12". Max. size 20" Daily limit 2. No daily limit. Only BASS less than 12" or greater than 17" may be retained of which no more than 1 may be over 17".	
	Other Game Fish SALMON	Year-round Sept. 16-Oct. 31	No min. size. No daily limit. Statewide min. size/daily limit. Min. size 12". Daily limit 6. No more than 2 adults may be retained.	
from Prosser Dam to Hwy. 223 Bridge	TROUT BASS	June 1-Mar. 31 Year-round	Min. size 12". Max. size 20". Daily limit 2. No daily limit. Only BASS less than 12" or greater than 17" may be retained of which no more than 1 may beover 17".	
	Other Game Fish	Year-round	Statewide min. size/daily limit.	
from Hwy 223 Bridge to 3500 feet below Roza Dam	CLOSED WATERS - from Yakima AveTerrace Heights Bridge in Yakima upstream 400'.			
BOOW NOZA DAITI	TROUT Other Game Fish	June 1-Mar. 31 Year-round	Min. size 12". Max. size 20". Daily limit 2. Statewide min. size/daily limit.	
from 3500 feet below Roza Dam to Roza Dam	CLOSED WATERS - from Roza Dam downstream 400'.			
Noza Dam	WHITEFISH	Dec. 1-Mar. 31	No min. size. Daily limit 15 WHITEFISH only. Only 1 single hook 3/16" or smaller measured point to shank (size #14) may be used.	
from Roza Dam to Easton Dam	allowed from the U	JS Bureau of Recla	am downstream 400'. Fishing from floating devices with motors imation restricted areas signs at Roza Dam upstream to the boat a (approximately 1/2 mile).	
	TROUT Other Game Fish	Year-round Year-round	Catch-and-release. Selective gear rules. Statewide min. size/daily limit. Selective gear rules, except bait and 1 single hook 3/16" or smaller measured point to shank (size #14) may be used for WHITEFISH only Dec. 1-Feb. 29.	
(continued on next page)	d in the Special Bu		·	

WATER	SPECIES	SEASON	ADDITIONAL RULES
YAKIMA RIVER (cont.) from head of Easton Lake to Keechelus Dam	Lawful to fish to base of Keechelus Dam.		
		Year-round	No min. size. No daily limit. Catch-and-release. Statewide min. size/daily limit. Selective gear rules, except bait and 1 single hook 3/15" or smaller measured point to shank (size #14) may be used for WHITEFISH only Dec. 1-Feb. 29.

WATER	SPECIES	SEASON	ADDITIONAL RULES
AENEAS LAKE (Okanogan Co.)	ALL SPECIES - fly	fishing only. Motors	s prohibited.
	TROUT Other Game Fish	Last Sat. in AprOct. 31 Last Sat. in AprOct. 31	No min. size. Daily limit 1. Statewide min. size/daily limit.
ALKALI LAKE (Grant Co.)	CRAPPIE BLUEGILL Other Game Fish	Year-round Year-round Year-round	No min. size. No daily limit. No more than 5 over 8" may be retained. No min. size. No daily limit. No more than 5 over 6" may be retained. Statewide min. size/daily limit.
ALTA LAKE (Okanogan Co.)	All Game Fish	Last Sat. in AprSept. 30	Statewide min. size/daily limit.
AMBER LAKE (Spokane Co.)	ALL SPECIES - se	lective gear rules, e	xcept electric motors allowed.
	TROUT Other Game Fish All Game Fish All Game Fish		Min. size 14". Daily limit 2. RAINBOW TROUT with missing adipose fin must be released. Statewide min. size/daily limit. Catch-and-release. Catch-and-release.
BADGER LAKE (Spokane Co.)	All Game Fish	Last Sat. in AprSept. 30	Statewide min. size/daily limit.
BANKS LAKE (Grant Co.)	YELLOW PERCH Other Game Fish		No min. size. Daily limit 25. Statewide min. size/daily limit.
BAYLEY LAKE (Stevens Co.)	CLOSED WATERS ALL SPECIES - fly	3 - inlet stream. fishing only. Motors	prohibited.
	TROUT Other Game Fish All Game Fish	Last Sat. in AprJuly 4 Last Sat. in AprJuly 4 July 5-Oct. 31	Min. size 14". Daily limit 1. Statewide min. size/daily limit. Catch-and-release.
BC MILL POND (Stevens Co.)	All Game Fish	Last Sat. in AprOct. 31	Statewide min. size/daily limit.
BEAR LAKE (Spokane Co.)	Juveniles (under disability with a re	15 years old), lice educed fee licens	nsed adults accompanied by a juvenile, and persons with a e only.
	All Game Fish	Year-round	Statewide min. size/daily limit.
BEAVER LAKE (Columbia Co.)	All Game Fish	Mar. 1-Oct. 31	Statewide min. size/daily limit. Fishing from any floating device prohibited.
BEDA LAKE (Grant Co.)	TROUT Other Game Fish	Year-round Year-round	No min. size. Daily limit 1. Selective gear rules. Statewide min. size/daily limit. Selective gear rules.
BEEHIVE (LAKE) RESERVOIR (Chelan Co.)	All Game Fish	Last Sat. in AprOct. 31	Statewide min. size/daily limit. Catch and release and selective gear rules July 5-Oct. 31.
BENNINGTON, LAKE (Walla Walla Co.) (formerly Mill Creek Reservoir)	All Game Fish	Year-round	Statewide min. size/daily limit. Internal combustion engines prohibited.
BIG FOUR LAKE (Columbia Co.)	ALL SPECIES - fly	fishing only. Fishin	g from any floating device prohibited.
	TROUT Other Game Fish	Mar. 1-Oct. 31 Mar. 1-Oct. 31	No min. size. Daily limit 2. Statewide min. size/daily limit.
BIG MEADOW LAKE (Pend Oreille Co.)	All Game Fish	Last Sat. in AprOct. 31	Statewide min. size/daily limit.
BIG TWIN LAKE (Okanogan Co.)	TROUT	Last Sat. in AprOct. 31	No min. size. Daily limit 1. Selective gear rules, except electric motors allowed.
	Other Game Fish	Last Sat. in AprOct. 31	
BLACK LAKE (Chelan Co.) (Lower Wheeler Reservoir)	All Game Fish	Last Sat. in AprOct. 31	Statewide min. size/daily limit. Catch-and-release and selective gear rules July 5-Oct. 31.
BLACK LAKE (Okanogan Co.)	All Game Fish	Year-round	Statewide min. size/daily limit. Selective gear rules.
BLACK LAKE (Stevens Co.)	All Game Fish	Last Sat. in AprOct. 31	Statewide min. size/daily limit.
BLUE LAKE (Columbia Co.)	All Game Fish	Mar. 1-Oct. 31	Statewide min. size/daily limit. Fishing from any floating device prohibited.
BLUE LAKE (Grant Co.)	All Game Fish	Last Sat. in AprSept. 30	Statewide min. size/daily limit.

	0050150	251221	ADDITIONAL DUE TO
WATER BLUE LAKE (Okanogan Co.) (Sinlahekin	SPECIES	SEASON	ADDITIONAL RULES No min. size. Daily limit 1. Selective gear rules, except electric
Creek)	Other Game Fish		motors allowed. Statewide min. size/daily limit. Selective gear rules, except electric motors allowed.
BLUE LAKE (Okanogan Co.) (near Wannacut Lake)	TROUT	Last Sat. in AprOct. 31	No min. size. Daily limit 1. Selective gear rules, except electric motors allowed.
wainacat Lake)	Other Game Fish	Last Sat. in AprOct. 31	
BOBCAT CREEK PONDS (Adams Co.)	All Game Fish	Apr. 1-Sept. 30	Statewide min. size/daily limit.
BONAPARTE LAKE (Okanogan Co.)	TROUT Other Game Fish	Year-round Year-round	No min. size. Daily limit 5. No more than 1 over 20" may be retained. Statewide min. size/daily limit.
BROOKIES LAKES (Grant Co.)	TROUT Other Game Fish	Year-round Year-round	No min. size. Daily limit 1. Selective gear rules. Statewide min. size/daily limit. Selective gear rules.
BROWNS LAKE (Pend Oreille Co.)	TROUT	Last Sat. in AprOct. 31	No min. size. Daily limit 5. No more than 1 over 11" may be retained. Fly fishing only. Motors prohibited.
	Other Game Fish	Last Sat. in AprOct. 31	Statewide min. size/daily limit. Fly fishing only. Motors prohibited.
BUMPING LAKE (RESERVOIR) (Yakima Co.)	ALL SPECIES - cl	humming permitted	
(Takillia Co.)	TROUT KOKANEE	Year-round Year-round	No min. size. Daily limit 5. No min. size. Daily limit 16. KOKANEE not included in TROUT daily limit.
	Other Game Fish	Year-round	Statewide min. size/daily limit.
BURBANK SLOUGH (Walla Walla Co.)	All Game Fish	Year-round	Statewide min. size/daily limit. Fishing from any floating device prohibited.
BURKE LAKE (Grant Co.)	All Game Fish	Mar. 1-July 31	Statewide min. size/daily limit.
CALDWELL LAKE (Pend Oreille Co.)	TROUT Other Game Fish		Min size 12". Daily limit 2. Internal combustion engines prohibited. Statewide min. size/daily limit. Internal combustion engines prohibited.
CALICHE LAKE, LOWER (Grant Co.)	All Game Fish	Mar. 1-July 31	Statewide min. size/daily limit.
CALICHE LAKE, UPPER (Grant Co.)	All Game Fish	Mar. 1-July 31	Statewide min. size/daily limit.
CALICHE LAKE, WEST (Grant Co.)	All Game Fish	Mar. 1-July 31	Statewide min. size/daily limit.
CAMPBELL LAKE (Okanogan Co.)	All Game Fish All Game Fish	Sept. 1-Mar. 31 Apr. 1-Aug. 31	Statewide min. size/daily limit. Catch-and-release. Selective gear rules.
CARL'S LAKE (Pend Oreille Co.)	All Game Fish	Last Sat. in AprOct. 31	Statewide min. size/daily limit.
CASCADE LAKE (Grant Co.)	All Game Fish	Mar. 1-July 31	Statewide min. size/daily limit.
CATTAIL LAKE (Grant Co.)	All Game Fish	Apr. 1-Sept. 30	Statewide min. size/daily limit.
CEDAR LAKE (Stevens Co.)	All Game Fish	Last Sat. in AprOct. 31	Statewide min. size/daily limit.
CHAIN LAKE (Pend Oreille Co.	All Game Fish	Last Sat. in AprOct. 31	Statewide min. size/daily limit. KOKANEE must be released.
CHAPMAN LAKE (Spokane Co.)	ALL SPECIES - cl	humming permitted	
	TROUT KOKANEE	Last Sat. in AprOct. 31 Last Sat. in AprOct. 31	No min. size. Daily limit 5. No min. size. Daily limit 10. KOKANEE not included in TROUT daily limit.
	Other Game Fish	Last Sat. in AprOct. 31	Statewide min. size/daily limit.
CHELAN, LAKE (Chelan Co.) south of a line between Purple	CLOSED WATER:	S - within 400' of the	mouths of all tributaries.
Point (at Stehekin) and Painted Rocks to Chelan Dam	TROUT LAKE TROUT	Year-round Year-round	No min. size. Daily limit 5. Release wild CUTTHROAT. No min. size. No daily limit. LAKE TROUT (MACKINAW) are not included in the TROUT daily limit.
	KOKANEE	Year-round	No min. size. Daily limit 5. KOKANEE are not included in the TROUT
	BURBOT Other Game Fish SALMON	Year-round Year-round May 1-May 31	daily limit. No min. size. Daily limit 5. One set line with up to 5 hooks allowed. Statewide min. size/daily limit. Min size 15". Daily limit 1.
(continued on next page)			

WATER	SPECIES	SEASON	ADDITIONAL RULES
CHELAN, LAKE (Chelan Co.) (cont.) north of a line between Purple Point (at Stehekin) and Painted Rocks	TROUT LAKE TROUT KOKANEE	Aug. 1-Mar. 31 Aug. 1-Mar. 31 Aug. 1-Mar. 31	No min. size. Daily limit 5. Release wild CUTTHROAT. No min. size. No daily limit. LAKE TROUT (MACKINAW) are not included in the TROUT daily limit. No min. size. Daily limit 5. KOKANEE are not included in the TROUT
Stehekin Painted Root	BURBOT Other Game Fish	Aug. 1-Mar. 31 Aug. 1-Mar. 31	daily limit. No min. size. Daily limit 5. No set line with up to 5 hooks allowed. Statewide min. size/daily limit.
	SALMON	CLOSED	Sacras 5 <u>-</u> 5 ca.,
Twenty-five Mile Creek Fields Point Manson Chelan			
CHOPAKA LAKE (Okanogan Co.)	TROUT Other Game Fish	Last Sat. in AprOct. 31 Last Sat. in AprOct. 31	No min. size. Daily limit 1. Fly fishing only. Motors prohibited. Statewide min. size/daily limit. Fly fishing only. Motors prohibited.
CLEAR LAKE (Chelan Co.)	All Game Fish	Last Sat. in AprOct. 31	Statewide min. size/daily limit. Catch-and-release and selective gear rules July 5-Oct. 31.
CLEAR LAKE (Spokane Co.)	All Game Fish	Last Sat. in AprOct. 31	Statewide min. size/daily limit.
CLE ELUM LAKE (RESERVOIR) (Kittitas Co.)	TROUT KOKANEE	Year-round Year-round	Min size 12". Daily limit 2. No min. size. Daily limit 16. KOKANEE not included in TROUTdaily limit.
	BURBOT Other Game Fish	Year-round Year-round	No min. size. Daily limit 5. One set line with up to 5 hooks allowed. Statewide min. size/daily limit.
CLIFF LAKE (Grant Co.)	All Game Fish	Mar. 1-July 31	Statewide min. size/daily limit.
COFFEEPOT LAKE (Lincoln Co.)	ALL SPECIES - se	elective gear rules,	except motors allowed.
	TROUT BASS CRAPPIE Other Game Fish	Mar. 1-Sept. 15 Mar. 1-Sept. 15 Mar. 1-Sept. 15 Mar. 1-Sept. 15	No min. size. Daily limit 2. No min. size. Max. size 14". Daily limit 2. No min. size. Daily limit 10. Statewide min. size/daily limit.
COLUMBIA PARK POND (Benton Co.)	Juveniles (under	15 years old) and	person with disabilities with a reduced fee license only.
	All Game Fish	Year-round	No min. size. Daily limit is a total of 5 game fish.
CONCONULLY LAKE (Okanogan Co.)	All Game Fish	Last Sat. in AprOct. 31	Statewide min. size/daily limit.
CONCONULLY RESERVOIR (Okanogan Co.)	All Game Fish	Last Sat. in AprOct. 31	Statewide min. size/daily limit.
CONGER POND (Pend Oreille Co.)	All Game Fish	Last Sat. in AprOct. 31	Statewide min. size/daily limit.
CONNER LAKE (Okanogan Co)	All Game Fish	Last Sat. in AprOct. 31	Statewide min. size/daily limit.
COOT LAKE (Grant Co.)	All Game Fish	Apr. 1-Sept. 30	Statewide min. size/daily limit.
COUGAR LAKE (Okanogan Co.) (near Winthrop)	All Game Fish	Sept. 1-Mar. 31	Statewide min. size/daily limit.
COYOTE CREEK PONDS (Adams Co.)	All Game Fish	Apr. 1-Sept. 30	Statewide min. size/daily limit.
CRAWFISH LAKE (Okanogan Co.)	All Game Fish	Last Sat. in AprOct. 31	Statewide min. size/daily limit. Internal combustion engines prohibited.
CRESCENT LAKE (Pend Oreille Co.)	All Game Fish	Last Sat. in AprOct. 31	Statewide min. size/daily limit.
CRYSTAL LAKE (Grant Co.)	All Game Fish	Mar. 1-July 31	Statewide min. size/daily limit.
CUP LAKE (Grant Co.)	All Game Fish	Mar. 1-July 31	Statewide min. size/daily limit.
CURL LAKE (Columbia Co.)	All Game Fish	Last Sat. in AprOct. 31	Statewide min. size/daily limit. Fishing from any floating device prohibited.
DAVIS LAKE (Ferry Co.)	All Game Fish	Last Sat. in AprOct. 31	Statewide min. size/daily limit.
DAVIS LAKE (Okanogan Co.)	All Game Fish All Game Fish	Sept. 1-Mar. 31 Apr. 1-Aug. 31	Statewide min. size/daily limit. Catch-and-release. Selective gear rules, except electric motors allowed

WATER	SPECIES	SEASON	ADDITIONAL RULES
DAVIS LAKE (Pend Oreille Co.)	All Game Fish	Last Sat. in AprOct. 31	Statewide min. size/daily limit.
DAYTON POND (Columbia Co.)	Juveniles only (ur	nder 15 years old).	
	All Game Fish	Year-round	Statewide min. size/daily limit.
DEADMAN LAKE (Adams Co.)	All Game Fish	Apr. 1-Sept. 30	Statewide min. size/daily limit.
DEEP LAKE (Grant Co.)	All Game Fish	Last Sat. in AprSept. 30	Statewide min. size/daily limit.
DEEP LAKE (Stevens Co.)	All Game Fish	Last Sat. in AprOct. 31	Statewide min. size/daily limit.
DEER LAKE (Columbia Co.)	All Game Fish	Mar. 1-Oct. 31	Statewide min. size/daily limit. Fishing from any floating device prohibited.
DEER LAKE (Lincoln Co.) (Deer Springs)	All Game Fish	Last Sat. in AprSept. 30	Statewide min. size/daily limit.
DEER LAKE (Stevens Co.)	TROUT Other Game Fish	Last Sat. in AprOct. 31 Last Sat. in AprOct. 31	No min. size. Daily limit 5. No more than 2 over 20" may be retained. Statewide min. size/daily limit.
DIAMOND LAKE (Pend Oreille Co.)	All Game Fish	Last Sat. in AprOct. 31	Statewide min. size/daily limit.
DOT LAKE (Grant Co.)	All Game Fish	Mar. 1-July 31	Statewide min. size/daily limit.
DOWNS LAKE (Lincoln/Spokane Co.)	All Game Fish	Last Sat. in AprSept. 30	Statewide min. size/daily limit.
DRY FALLS LAKE (Grant Co.)	TROUT Other Game Fish	Apr. 1-Nov. 30 Apr. 1-Nov. 30	No min. size. Daily limit 1. Selective gear rules. Statewide min. size/daily limit. Selective gear rules.
DUSTY LAKE (Grant Co.)	All Game Fish	Mar. 1-July 31	Statewide min. size/daily limit.
EASTON LAKE (Kittitas Co.)	TROUT Other Game Fish	May 25-Oct. 31 May 25-Oct. 31	Min size 8". Daily limit 5. No more than 2 TROUT other than EASTERN BROOK TROUT may be retained. No minimum size for BROOK TROUT. Statewide min. size/daily limit.
EIGHTMILE LAKE (Chelan Co.)	TROUT Other Game Fish	Year-round Year-round	No min. size. Daily limit 5. No more than 2 LAKE TROUT (MACKINAW) may be retained. Statewide min. size/daily limit.
ELBOW LAKE (Stevens Co.)	All Game Fish	Last Sat. in AprOct. 31	Statewide min. size/daily limit.
ELL LAKE (Okanogan Co.)	TROUT Other Game Fish	Last Sat. in AprOct. 31 Last Sat. in AprOct. 31	No min. size. Daily limit 1. Selective gear rules. Statewide min. size/daily limit. Selective gear rules.
ELLEN LAKE (Ferry Co.)	All Game Fish	Last Sat. in AprOct. 31	Statewide min. size/daily limit.
EMPIRE LAKE (Ferry Co.)	All Game Fish	Last Sat. in AprOct. 31	Statewide min. size/daily limit.
ENCHANTMENT PARK PONDS (Chelan Co.)	Juveniles only (ur	nder 15 years old).	
(Gridian Go.)	All Game Fish	Year-round	Statewide min. size/daily limit.
FAN LAKE (Pend Oreille Co.)	All Game Fish	Last Sat. in AprSept. 30	Statewide min. size/daily limit. Internal combustion engines prohibited.
FIO RITO LAKES (Kittitas Co.)	All Game Fish	Year-round	Statewide min. size/daily limit. Internal combustion engines prohibited.
FISH LAKE (Chelan Co.)	TROUT Other Game Fish	Year-round Year-round	No min. size. Daily limit 5. No more than 2 over 15" may be retained. Statewide min. size/daily limit.
FISH LAKE (Ferry Co.)	All Game Fish	Last Sat. in AprOct. 31	Statewide min. size/daily limit.
FISH LAKE (Okanogan Co.)	All Game Fish	Last Sat. in AprOct. 31	Statewide min. size/daily limit.
FISH LAKE (Spokane Co.)	All Game Fish	Last Sat. in AprSept. 30	Statewide min. size/daily limit. Internal combustion engines prohibited.
FISHHOOK POND (Walla Walla Co.)	All Game Fish	Mar. 1-Oct. 31	Statewide min. size/daily limit. Fishing from any floating device prohibited.
FISHTRAP LAKE (Lincoln/Spokane Co.)	All Game Fish	Last Sat. in AprSept. 30	Statewide min. size/daily limit.

WATER	SPECIES	SEASON	ADDITIONAL RULES
FORDE LAKE (Okanogan Co.)	All Game Fish	Last Sat. in AprOct. 31	Statewide min. size/daily limit.
FOURTH OF JULY LAKE	ALL SPECIES - I	nternal combustion	engines prohibited.
(Adams/Lincoln Co.)	TROUT Other Game Fish	Dec. 1-Mar. 31 Dec. 1-Mar. 31	No min. size. Daily limit 5. No more than 2 over 14" may be retained. Statewide min. size/daily limit.
FRATER LAKE (Pend Oreille Co.)	All Game Fish	Last Sat. in AprOct. 31	Statewide min. size/daily limit.
FRENCHMAN HILLS LAKE (Grant Co.)	All Game Fish	Feb. 1-Sept. 30	Statewide min. size/daily limit.
GADWALL LAKE (Grant Co.)	All Game Fish	Apr. 1-Sept. 30	Statewide min. size/daily limit.
GARFIELD JUVENILE POND (Whitman Co.)	Juveniles only (u	nder 15 years old).	
(William Co.)	All Game Fish	Year-round	Statewide min. size/daily limit.
GEORGE LAKE (Grant Co.)	All Game Fish	Mar. 1-July 31	Statewide min. size/daily limit.
GILLETTE LAKE (Stevens Co.)	All Game Fish	Last Sat. in AprOct. 31	Statewide min. size/daily limit.
GOLD CREEK POND (Kittitas Co.)	CLOSED WATERS	3	
GREEN LAKE (Okanogan Co.)	All Game Fish All Game Fish	Dec. 1-Mar. 31 Apr. 1-Nov. 30	Statewide min. size/daily limit. Catch-and-release. Selective gear rules, except electric motors allowed.
GREEN LAKE, LOWER (Okanogan Co.)	All Game Fish All Game Fish	Dec. 1-Mar. 31 Apr. 1-Nov. 30	Statewide min. size/daily limit. Catch-and-release. Selective gear rules.
GRIMES LAKE (Douglas Co.)	TROUT	June 1-Aug. 31	No min. size. Daily limit 1. Selective gear rules, except electric motors allowed.
	Other Game Fish	June 1-Aug. 31	Statewide min. size/daily limit. Selective gear rules, except electric motors allowed.
HALFMOON LAKE (Adams Co.)	All Game Fish	Apr. 1-Sept. 30	Statewide min. size/daily limit.
HALFMOON LAKE (Pend Oreille Co.)	All Game Fish	Last Sat. in AprOct. 31	Statewide min. size/daily limit.
HAMPTON LAKE, LOWER (Grant Co.)	All Game Fish	Apr. 1-Sept. 30	Statewide min. size/daily limit. Internal combustion engines prohibited.
HAMPTON LAKE, UPPER (Grant Co.)	All Game Fish	Apr. 1-Sept. 30	Statewide min. size/daily limit. Internal combustion engines prohibited.
HATCH LAKE (Stevens Co.)	All Game Fish	Dec. 1-Mar. 31	Statewide min. size/daily limit.
HAYS CREEK PONDS (Adams Co.)	All Game Fish	Apr. 1-Sept. 30	Statewide min. size/daily limit.
HEADGATE POND (Asotin Co.)	Juveniles only (u reduced fee licens	nder 15 years old) se only.	, seniors (over 70 years old) and person with disabilities with a
	All Game Fish	Last Sat. in AprOct. 31	Statewide min. size/daily limit.
HEN LAKE (Grant Co.)	All Game Fish	Apr. 1-Sept. 30	Statewide min. size/daily limit.
HERITAGE LAKE (Stevens Co.)	All Game Fish	Last Sat. in AprOct. 31	Statewide min. size/daily limit.
HERMAN LAKE (Adams Co.)	All Game Fish	Apr. 1-Sept. 30	Statewide min. size/daily limit.
HOG CANYON LAKE (Spokane Co.)	TROUT Other Game Fish	Dec. 1-Mar. 31 Dec. 1-Mar. 31	No min. size. Daily limit 5. No more than 2 over 14" may be retained. Statewide min. size/daily limit.
HOMESTEAD LAKE (Grant Co.)	TROUT Other Game Fish	Year-round Year-round	No min. size. Daily limit 1. Selective gear rules. Statewide min. size/daily limit.
HORSESHOE LAKE (Pend Oreille Co.)	TROUT KOKANEE Other Game Fish	Last Sat. in AprOct. 31	No min. size. Daily limit 5. No min. size. Daily limit 5. KOKANEE not included in TROUT daily limit. Statewide min. size/daily limit.
HORSETHIEF LAKE (Klickitat Co.)	All Game Fish	Last Sat. in AprOct. 31	Statewide min. size/daily limit.
HOURGLASS LAKE (Grant Co.)	All Game Fish	Apr. 1-Sept. 30	Statewide min. size/daily limit.
		-	

···			
WATER HUFF LAKE (Pend Oreille Co.)	SPECIES CLOSED WATERS	SEASON	ADDITIONAL RULES
, ,			
HUTCHINSON LAKE (Adams Co.)	All Game Fish	Apr. 1-Sept. 30	Statewide min. size/daily limit. Internal combustion engines prohibited.
I-82 PONDS (1-7) (Yakima Co.)	All Game Fish	Year-round	Statewide min. size/daily limit. Internal combustion engines prohibited.
JAMESON LAKE (Douglas Co.)	All Game Fish All Game Fish	Last Sat. in AprJuly 4 Oct. 1-Oct. 31	Statewide min. size/daily limit. Statewide min. size/daily limit.
JEFFERSON PARK POND (Walla Walla Co.)	Juveniles only (u	nder 15 years old).	
(vvalia vvalia Co.)	All Game Fish	Year-round	Statewide min. size/daily limit.
JUMP-OFF JOE LAKE (Stevens Co.)	All Game Fish	Last Sat. in AprOct. 31	Statewide min. size/daily limit.
KACHESS LAKE (RESERVOIR) (Kittitas Co.)	ALL SPECIES - cl	numming permitted	
(rumas co.)	TROUT KOKANEE	Year-round Year-round	Min size 12". Daily limit 2. No min. size. Daily limit 16. KOKANEE not included in TROUT daily limit.
	BURBOT Other Game Fish	Year-round Year-round	No min. size. Daily limit 5. One set line with up to 5 hooks allowed. Statewide min. size/daily limit.
KEECHELUS LAKE (RESERVOIR)	ALL SPECIES - ch	numming permitted	
(Kittitas Co.)	TROUT KOKANEE	Year-round Year-round	Min size 12". Daily limit 2. No min. size. Daily limit 16. KOKANEE not included in TROUT daily
	BURBOT Other Game Fish	Year-round Year-round	limit. No min. size. Daily limit 5. One set line with up to 5 hooks allowed. Statewide min. size/daily limit.
KINGS LAKE (Pend Oreille Co.) and all tributaries	CLOSED WATERS	5	
KIWANIS POND (Kittitas Co.)	Juveniles (under	15 years old) and	person with disabilities with a reduced fee license only.
	All Game Fish	Year-round	Statewide min. size/daily limit.
LEADER LAKE (Okanogan Co.)	All Game Fish	Last Sat. in AprSept. 30	Statewide min. size/daily limit.
LEDBETTER LAKE (Pend Oreille Co.)	All Game Fish	Last Sat. in AprOct. 31	Statewide min. size/daily limit.
LEDKING LAKE (Pend Oreille Co.)	All Game Fish	Last Sat. in AprOct. 31	Statewide min. size/daily limit.
LEECH LAKE (Yakima Co.) (White Pass area)	TROUT Other Game Fish	Year-round Year-round	No min. size. Daily limit 5. No more than 2 over 12" may be retained. Fly fishing only. Motors prohibited. Statewide min. size/daily limit. Fly fishing only. Motors prohibited.
LEMNA LAKE (Grant Co.)	All Game Fish	Apr. 1-Sept. 30	Statewide min. size/daily limit.
LENICE LAKE (Grant Co.)	TROUT Other Game Fish	Mar. 1-Nov. 30 Mar. 1-Nov. 30	No min. size. Daily limit 1. Selective gear rules. Statewide min. size/daily limit. Selective gear rules.
LENORE LAKE (Grant Co.)	end of lake) and are	3 - area within 200 y ea approximately 10	rard radius of trash rack leading to the irrigation pumping station (south 0 yards beyond the mouth of inlet stream to State Hwy.17.
	All Game Fish TROUT	Mar. 1-May 31 June 1-Nov. 30	Catch-and-release. Selective gear rules, except electric motors allowed. No min. size. Daily limit 1. See selective gear rules, except electric motors allowed.
	Other Game Fish	June 1-Nov. 30	See statewide species rules and selective gear rules, except electric motors allowed.
LEO LAKE (Pend Oreille Co.)	All Game Fish	Last Sat. in AprOct. 31	Statewide min. size/daily limit.
LIBERTY LAKE (Spokane Co.)	All Game Fish	Last Sat. in AprSept. 30	Statewide min. size/daily limit.
LILLY LAKE (Chelan Co.)	All Game Fish	Last Sat. in AprOct. 31	Statewide min. size/daily limit. Catch-and-release and selective gear rules July 5-Oct. 31.
LIONS PARK POND (Walla Walla Co.)	Juveniles only (u	nder 15 years old)	
(College Place)	All Game Fish	Year-round	Statewide min. size/daily limit.

WATER	SPECIES	SEASON	ADDITIONAL RULES
LITTLE LOST LAKE (Pend Oreille Co.)	All Game Fish	Last Sat. in AprOct. 31	Statewide min. size/daily limit.
LITTLE TWIN LAKE (Stevens Co.)	All Game Fish	Last Sat. in AprOct. 31	Statewide min. size/daily limit.
LITTLE TWIN LAKE (Okanogan Co.)	All Game Fish All Game Fish	Dec. 1-Mar. 31 Apr. 1-Nov. 30	Statewide min. size/daily limit. Catch-and-release. Selective gear rules.
LONG LAKE (Ferry Co.)	All Game Fish	Last Sat. in AprOct. 31	Statewide min. size/daily limit. Fly fishing only. Motors prohibited.
LONG LAKE (Okanogan Co.)	All Game Fish	Last Sat. in AprSept. 30	Statewide min. size/daily limit.
LONG LAKE (Spokane Co.) (Lake Spokane)	BASS Other Game Fish	Year-round Year-round	Catch-and-release May 1-June 30. Statewide min. size/daily limit. (See also Spokane River, page 73)
LOON LAKE (Stevens Co.)	TROUT KOKANEE	Last Sat. in AprOct. 31 Last Sat. in AprOct. 31	No min. size. Daily limit 5. No more than 2 over 20" may be retained. No min. size. Daily limit 10. KOKANEE not included in TROUT daily limit.
	Other Game Fish	Last Sat. in AprOct. 31	Statewide min. size/daily limit.
LOST LAKE (Okanogan Co.)	All Game Fish	Year-round	Statewide min. size/daily limit. Internal combustion engines prohibited.
LOWER GOOSE LAKE (Adams Co.)	CRAPPIE BLUEGILL Other Game Fish	Year-round Year-round Year-round	No min. size. No daily limit. No more than 5 over 8" may be retained. No min. size. No daily limit. No more than 5 over 6" may be retained. Statewide min. size/daily limit.
LYLE LAKE (Adams Co.)	All Game Fish	Apr. 1-Sept. 30	Statewide min. size/daily limit.
MARSHALL LAKE (Pend Oreille Co.)	All Game Fish	Last Sat. in AprOct. 31	Statewide min. size/daily limit.
MARTHA LAKE (Grant Co.)	All Game Fish	Mar. 1-July 31	Statewide min. size/daily limit.
MATTOON LAKE (Kitittas Co.)	All Game Fish	Year-round	Statewide min. size/daily limit. Internal combustion engines prohibited.
MCCABE POND (Kittitas Co.)	All Game Fish	Year-round	No min. size. Daily limit 5. Daily limit is for all species combined. Fishing from any floating device prohibited.
MCDOWELL LAKE (Stevens Co.)	All Game Fish	Last Sat. in AprOct. 31	Catch-and-release. Fly fishing only. Motors prohibited.
MCMANAMAN LAKE (Adams Co.)	All Game Fish	Apr. 1-Sept. 30	Statewide min. size/daily limit.
MEDICAL LAKE (Spokane Co.)	TROUT Other Game Fish	Last Sat. in AprSept. 30 Last Sat. in AprSept. 30	Min. size 14". Daily limit 2. Selective gear rules. Statewide min. size/daily limit. Selective gear rules.
MEDICAL LAKE, WEST (Spokane Co.)	All Game Fish	Last Sat. in AprSept. 30	Statewide min. size/daily limit.
MERRITT LAKE (Chelan Co.)	TROUT Other Game Fish	Year-round Year-round	No min. size. Daily limit 16. Statewide min. size/daily limit.
MERRY LAKE (Grant Co.)	TROUT Other Game Fish	Mar. 1-Nov. 30 Mar. 1-Nov. 30	No min. size. Daily limit 1. Selective gear rules. Statewide min. size/daily limit. Selective gear rules.
MILL CREEK RESERVOIR		See Bennington,	Lake (page 77).
MILL POND (Pend Oreille Co.)	All Game Fish	Last Sat. in AprOct. 31	Statewide min. size/daily limit.
MIRROR LAKE (Grant Co.)	All Game Fish	Last Sat. in AprSept. 30	Statewide min. size/daily limit.
MORAN SLOUGH (Grant Co.) (including inlet and outlet streams)	CLOSED WATERS	3	
MORGAN LAKE (Adams Co.)	All Game Fish	Apr. 1-Sept. 30	Statewide min. size/daily limit.
MOSES LAKE (Grant Co.)	BASS BLUEGILL CRAPPIE WALLEYE Other Game Fish	Year-round Year-round Year-round Year-round Year-round	No min. size. Daily limit 5. No more than 3 over 15" may be retained. Min size 8". Daily limit 5. Min. size 10". Daily limit 5. Min. size 18". Daily limit 5. Min size 18". Daily limit 5. No more than 1 over 24" may be retained. Statewide min. size/daily limit.
MUD LAKE (Yakima Co.)	TROUT Other Game Fish	Year-round Year-round	No min. size. Daily limit 1. Selective gear rules. Statewide min. size/daily limit. Selective gear rules.
MUDGET LAKE (Stevens Co.)	All Game Fish	Last Sat. in AprOct. 31	Statewide min. size/daily limit.

WATER	SPECIES	SEASON	ADDITIONAL RULES
MUSKEGON LAKE (Pend Oreille Co.)	TROUT	Last Sat. in AprOct. 31	No min. size. Daily limit 2. Selective gear rules.
	Other Game Fish	Last Sat. in AprOct. 31	Statewide min. size/daily limit. Selective gear rules.
MYRON LAKE (Yakima Co.)	TROUT Other Game Fish	Year-round Year-round	No min. size. Daily limit 1. Selective gear rules. Statewide min. size/daily limit. Selective gear rules.
MYSTIC LAKE (Pend Oreille Co.)	All Game Fish	Last Sat. in AprOct. 31	Statewide min. size/daily limit.
NANEUM POND (Kittitas Co.)	Juveniles only (u	nder 15 years old).	
	All Game Fish	Year-round	Statewide min. size/daily limit.
NILE LAKE (Pend Oreille Co.)	All Game Fish	Last Sat. in AprOct. 31	Statewide min. size/daily limit.
NO NAME LAKE (Pend Oreille Co.)	All Game Fish	Last Sat. in AprOct. 31	Statewide min. size/daily limit.
NORTH ELTON POND (Yakima Co.)	ALL SPECIES - In	ternal combustion	engines prohibited.
	TROUT Other Game Fish	Dec. 1-Mar. 31 Dec. 1-Mar. 31	No min. size. Daily limit 2. Statewide min. size/daily limit.
NORTH POTHOLES RESERVE PONDS (Grant Co.)	All Game Fish	Feb. 1-day before opening waterfowl season	Statewide min. size/daily limit. Fishing from any floating device except float tubes is prohibited.
NORTH SILVER LAKE (Spokane Co.)	ALL SPECIES - S	Selective gear rules	
	TROUT Other Game Fish All Game Fish	Mar. 1-Sept. 30 Mar. 1-Sept. 30 Nov. 1-Dec. 31	Min. size 14". Daily limit 2. Release TROUT with clipped adipose fin. Statewide min. size/daily limit. Catch-and-release.
NORTHWESTERN RESERVOIR (Klickitat/Skamania Co.)	All Game Fish	Last Sat. in AprFeb. 29	Statewide min. size/daily limit.
NUNNALLY LAKE (Grant Co.)	CLOSED WATERS	6 - outlet stream of N	Nunnally Lake.
	TROUT Other Game Fish	Mar. 1-Nov. 30 Mar. 1-Nov. 30	No min. size. Daily limit 1. Selective gear rules. Statewide min. size/daily limit. Selective gear rules.
PALMER LAKE (Okanogan Co.)	BURBOT Other Game Fish	Year-round Year-round	No min. size. Daily limit 5. One set line with up to 5 hooks allowed. Statewide min. size/daily limit.
PAMPA POND (Whitman Co.)	All Game Fish	Mar. 1-Sept. 30	Statewide min. size/daily limit. Fishing from any floating device prohibited.
PARA-JUVENILE LAKE (Grant/Adams Co.)	Juveniles only (u	nder 15 years old).	
(GranivAdams Co.)	All Game Fish	Apr. 1-Sept. 30	Statewide min. size/daily limit.
PARK LAKE (Grant Co.)	All Game Fish	Last Sat. in AprSept. 30	Statewide min. size/daily limit.
PARKER LAKE (Pend Oreille Co.)	All Game Fish	Last Sat. in AprOct. 31	Statewide min. size/daily limit.
PATTERSON LAKE (Okanogan Co.)	All Game Fish	Last Sat. in AprOct. 31	Statewide min. size/daily limit.
PEARRYGIN LAKE (Okanogan Co.)	All Game Fish	Last Sat. in AprSept. 30	Statewide min. size/daily limit.
PERCH LAKE (Grant Co.)	All Game Fish	Last Sat. in AprSept. 30	Statewide min. size/daily limit.
PETIT LAKE (Pend Oreille Co.)	All Game Fish	Last Sat. in AprOct. 31	Statewide min. size/daily limit. Internal combustion engines prohibited.
PHALON LAKE (Stevens Co.)	CLOSED WATERS	3	
PHILLIPS LAKE (Stevens Co.)	All Game Fish	Last Sat. in AprOct. 31	Statewide min. size/daily limit.
PILLAR LAKE (Grant Co.)	All Game Fish	Apr. 1-Sept. 30	Statewide min. size/daily limit.
PIT LAKE (Douglas Co.)	Juveniles only (u	nder 15 years old)	
	All Game Fish	Year-round	Statewide min. size/daily limit.
POACHER LAKE (Grant Co.)	All Game Fish	Apr. 1-Sept. 30	Statewide min. size/daily limit.

WATER	SPECIES	SEASON	ADDITIONAL RULES
POTHOLES RESERVOIR (Grant Co.)	BLUEGILL CRAPPIE YELLOW PERCH Other Game Fish	Year-round Year-round Year-round Year-round	No min. size. No more than 25 BLUEGILL and CRAPPIE combined. No min. size. No more than 25 BLUEGILL and CRAPPIE combined. No min. size. Daily limit 25. Statewide min. size/daily limit.
POTTER'S POND (Stevens Co.)	All Game Fish	Last Sat. in AprOct. 31	Statewide min. size/daily limit.
QUAIL LAKE (Adams Co.)	All Game Fish	Year-round	Catch-and-release. Fly fishing only. Motors prohibited.
QUARRY POND (Walla Walla Co.)	All Game Fish	Year-round	Statewide min. size/daily limit. Fishing from a floating device prohibited.
QUINCY LAKE (Grant Co.)	All Game Fish	Mar. 1-July 31	Statewide min. size/daily limit.
RAILROAD POND (Franklin Co.) (near Mesa)	TROUT Other Game Fish	Year-round Year-round	No min. size. Daily limit 2. Selective gear rules. Statewide min. size/daily limit. Selective gear rules.
RAINBOW LAKE (Columbia Co.)	All Game Fish	Mar. 1-Oct. 31	Statewide min. size/daily limit. Fishing from a floating device prohibited.
RAT LAKE (Okanogan Co.)	All Game Fish All Game Fish	Dec. 1-Mar. 31 Apr. 1-Nov. 30	Statewide min. size/daily limit. Catch-and-release. Selective gear rules, except electric motors allowed.
REFLECTION POND (Okanogan Co.)	All Game Fish	Last Sat. in AprOct. 31	Statewide min. size/daily limit.
RENNER LAKE (Ferry Co.)	All Game Fish	Last Sat. in AprOct. 31	Statewide min. size/daily limit.
RIGLEY LAKE (Stevens Co.)	TROUT Other Game Fish	Last Sat. in AprOct. 31 Last Sat. in AprOct. 31	Min. size 14". Daily limit 2. Selective gear rules. Statewide min. size/daily limit. Selective gear rules.
RIMROCK LAKE (RESERVOIR) (Yakima Co.)	ALL SPECIES - ch	numming permitted	
(Tanilla Co.)	TROUT KOKANEE Other Game Fish	Year-round Year-round Year-round	No min. size. Daily limit 5. No min. size. Daily limit 16. KOKANEE not included in TROUT daily limit. Statewide min. size/daily limit.
ROCKY LAKE (Stevens Co.)	All Game Fish	Last Sat. in AprOct. 31	Statewide min. size/daily limit. Catch-and-release and selective gear rules June 1-Oct. 31.
ROOSEVELT LAKE (Columbia River from Grand Coulee Dam to U.SCanadian border) including Hawk Creek downstream of the falls at the Hawk Creek Campground, San Poil arm, the Spokane arm downstream SR 25 Bridge and Kettle arm downstream of Barstow Bridge (see also Hawk Creek, Kettle River, San Poil River, Spokane River and Roosevelt Lake tributaries) (See DOH Fish Consumption Advisories, page 22)	San Poil arm upstrr Feb. 1-May 31. Ket TROUT WALLEYE Other Game Fish KOKANEE SALMON STURGEON	eam from the outlet ttle Arm upstream to Year-round Year-round Year-round Year-round Year-round CLOSED	of French Johns Lake is CLOSED to fishing for Game Fish Barstow Bridge is CLOSED to fishing for Game Fish Apr. 1-May 31. No min. size. Daily limit 5. No more than 2 over 20" may be retained. No min. size. Daily limit 5. No more than 1 over 18" may be retained. Statewide min. size/daily limit. No min. size. Daily limit 2. KOKANEE not included in TROUT daily limit. Landlocked SALMON rules apply.
ROUND LAKE (Okanogan Co.)	All Game Fish	Last Sat. in AprSept. 30	Statewide min. size/daily limit.
ROWLAND LAKES (Klickitat Co.)	All Game Fish	Last Sat. in AprFeb. 29	Statewide min. size/daily limit.
ROYAL LAKE AND ROYAL SLOUGH (Adams Co.) (including Marsh Unit 4 impoundments)	CLOSED WATERS	3	
RUFUS WOODS LAKE (Douglas/ Okanogan Co.)	TROUT Other Game Fish STURGEON	Year-round Year-round CLOSED	No min. size. Daily limit 2. Statewide min. size/daily limit.
SACHEEN LAKE (Pend Oreille Co.)	All Game Fish	Last Sat. in AprOct. 31	Statewide min. size/daily limit.
SADDLE MOUNTAIN LAKE (Grant Co.)	CLOSED WATERS	3	
SAGO LAKE (Grant Co.)	All Game Fish	Apr. 1-Sept. 30	Statewide min. size/daily limit.
SARGE HUBBARD PARK POND	Juveniles (under	15 years old) and	person with disabilities with a reduced fee license only.
(Yakima Co.)	All Game Fish	Year-round	Statewide min. size/daily limit.
·			

	SPECIES	SEASON	ADDITIONAL RULES
SCHAEFER LAKE (Chelan Co.)	TROUT Other Game Fish	Year-round Year-round	No min. size. Daily limit 16. Statewide min. size/daily limit.
SHERRY LAKE (Stevens Co.)	All Game Fish	Last Sat. in AprOct. 31	Statewide min. size/daily limit.
SHINER LAKE (Adams Co.)	All Game Fish	Apr. 1-Sept. 30	Statewide min. size/daily limit. Internal combustion engines prohibited.
SHOVELER LAKE (Grant Co.)	All Game Fish	Apr. 1-Sept. 30	Statewide min. size/daily limit.
SIDLEY LAKE (Okanogan Co.)	TROUT Other Game Fish	Year-round Year-round	No min. size. Daily limit 2. Statewide min. size/daily limit.
SILVERNAIL LAKE (Okanogan Co.)	Juveniles only (ur	nder 15 years old).	
	All Game Fish	Year-round	Statewide min. size/daily limit.
SKOOKUM LAKE, NORTH (Pend Oreille Co.)	All Game Fish	Last Sat. in AprOct. 31	Statewide min. size/daily limit.
SKOOKUM LAKE, SOUTH (Pend Oreille Co.)	All Game Fish	Last Sat. in AprOct. 31	Statewide min. size/daily limit.
SNIPE LAKE (Grant Co.)	All Game Fish	Apr. 1-Sept. 30	Statewide min. size/daily limit.
SPEARFISH LAKE (Klickitat Co.)	All Game Fish	Last Sat. in AprFeb. 29	Statewide min. size/daily limit.
SPECTACLE LAKE (Okanogan Co.)	All Game Fish	Mar. 1-July 31	Statewide min. size/daily limit.
SPRAGUE LAKE (Adams/Lincoln Co.)	CLOSED WATERS edge of the reeds to	S - Those waters of Danekas Rd. Sept	Cow Creek and the marsh at the SW end of the lake from the lakeside i. 16-June 30.
	All Game Fish	Year-round	Statewide min. size/daily limit.
SPRING LAKE (Columbia Co.)	All Game Fish	Mar. 1-Oct. 31	Statewide min. size/daily limit. Fishing from a floating device prohibited.
SPRING LAKES (near Quincy) (Grant Co.)	All Game Fish	Mar. 1-July 31	Statewide min. size/daily limit.
STAN COFFIN LAKE (Grant Co.)	BASS Other Game Fish	Year-round Year-round	Catch-and-release. Statewide min. size/daily limit.
STARVATION LAKE (Stevens Co.)	All Game Fish	Last Sat. in AprOct. 31	Statewide min. size/daily limit. Catch-and-release and selective gear rules June 1-Oct. 31.
STRATFORD/BROOKLAKE (Grant Co.) All Game Fish	Feb. 1-Sept. 30	Statewide min. size/daily limit.
SUMMIT LAKE (Stevens Co.)	All Game Fish	Last Sat. in AprOct. 31	Statewide min. size/daily limit.
SWAN LAKE (Ferry Co.)	All Game Fish	Last Sat. in AprOct. 31	Statewide min. size/daily limit.
TEAL LAKE NORTH (Grant Co.)	All Game Fish	Apr. 1-Sept. 30	Statewide min. size/daily limit.
TEAL LAKE SOUTH (Grant Co.)	All Game Fish	Apr. 1-Sept. 30	Statewide min. size/daily limit.
THOMAS LAKE (Stevens Co.)	All Game Fish	Last Sat. in AprOct. 31	Statewide min. size/daily limit.
THREAD LAKE (Adams Co.)	All Game Fish	Apr. 1-Sept. 30	Statewide min. size/daily limit.
TRAPPER LAKE (Chelan Co.)	TROUT Other Game Fish	Year-round Year-round	No min. size. Daily limit 2. Statewide min. size/daily limit.
TROUT LAKE (Ferry Co.)	All Game Fish	Last Sat. in AprOct. 31	Statewide min. size/daily limit.
TROUT LAKE (Klickitat Co.) (tributary to White Salmon River)	All Game Fish	June 1-Oct. 31	Statewide min. size/daily limit.
TUCQUALA LAKE (Kittitas Co.)	All Game Fish	June 1-Oct. 31	Statewide min. size/daily limit.
TWIN LAKES (Chelan Co.) and tributaries and outlet stream to junction with the Napeequa River	CLOSED WATERS	5	

WATER	SPECIES	SEASON	ADDITIONAL RULES
UPPER WHEELER RESERVOIR (Chelan Co.)	CLOSED WATERS	S	
VANES LAKE (Pend Oreille Co.)	All Game Fish	Last Sat. in AprOct. 31	Statewide min. size/daily limit.
VIC MEYERS (RAINBOW) LAKE (Grant Co.)	All Game Fish	Last Sat. in AprSept. 30	Statewide min. size/daily limit.
WAITTS LAKE (Stevens Co.)	All Game Fish	Last Sat. in AprFeb. 29	Statewide min. size/daily limit.
WANNACUT LAKE (Okanogan Co.)	All Game Fish	Last Sat. in AprOct. 31	Statewide min. size/daily limit.
WAPATO LAKE (Chelan Co.)	TROUT Other Game Fish		No min. size. Daily limit 5, except catch-and-release Aug. 1-Oct. 31. Selective gear rules Aug. 1-Oct. 31, except internal combustion engines allowed. Statewide min. size/daily limit.
WARD LAKE (Ferry Co.)	All Game Fish	Last Sat. in AprOct. 31	Statewide min. size/daily limit.
WARDEN LAKE (Grant Co.)	All Game Fish	Last Sat. in AprSept. 30	Statewide min. size/daily limit.
WARDEN LAKE, SOUTH (Grant Co.)	All Game Fish	Last Sat. in AprSept. 30	Statewide min. size/daily limit.
WASHBURN ISLAND POND (Okanogan Co.)	All Game Fish	Apr. 1-Sept. 30	Statewide min. size/daily limit. Internal combustion engines prohibited.
WASHBURN LAKE (Okanogan Co.)	TROUT Other Game Fish	Last Sat. in AprOct. 31 Last Sat. in AprOct. 31	No min. size. Daily limit 2. Statewide min. size/daily limit.
WATSON LAKE (Columbia Co.)	All Game Fish	Mar. 1-Oct. 31	Statewide min. size/daily limit. Fishing from any floating device prohibited.
WENAS LAKE (Yakima Co.)	TROUT Other Game Fish	Year-round Year-round	No min. size. Daily limit 5. No more than 2 may be BROWN TROUT. Statewide min. size/daily limit.
WENATCHEE, LAKE (Chelan Co.)	KOKANEE/SOCKI released.	EYE under 16" are k	KOKANEE; those 16" and over are SOCKEYE SALMON and must be
	TROUT Other Game Fish	Year-round Year-round	Min size 12". Daily limit 2. Release KOKANEE under 16". Statewide min. size/daily limit.
WIDGEON LAKE (Grant Co.)	All Game Fish	Apr. 1-Sept. 30	Statewide min. size/daily limit.
WILLIAMS LAKE (Spokane Co.)	All Game Fish	Last Sat. in AprSept. 30	Statewide min. size/daily limit.
WILLIAMS LAKE (Stevens Co.)	All Game Fish	Dec. 1-Mar. 31	Statewide min. size/daily limit.
WINCHESTER WASTEWAY (Grant Co.) that portion within Winchester Game Reserve	All Game Fish	Feb. 1-Sept. 30	Statewide min. size/daily limit.
YAKIMA SPORTSMEN'S PARK	Juveniles only (u	nder 15 years old).	
PONDS (Yakima Co.)	All Game Fish	Year-round	Statewide min. size/daily limit.
YOKUM LAKE (Pend Oreille Co.)	All Game Fish	Last Sat. in AprOct. 31	Statewide min. size/daily limit.

Unlisted Eastside Lakes with Access Areas



Lakes with this icon have access areas - in most, but not all cases this includes a boat launch.

Billy Clapp Lake (Grant Co.)
Canal Lake (Grant Co.)
Clark Pond (Franklin Co.)
Clear Lake (Yakima Co.)
Corral Lake (Grant Co.)

Cougar Lake (near Winthrop - Okanogan Co.) Eloika Lake (Spokane Co.) Evergreen Reservoir (Grant Co.) Giffin Lake (Yakima Co.)
Goose Lake, Upper (Grant Co.)
Heart Lake (Grant Co.)
Lavendar Lake (Kittitas Co.)
Long Lake (Grant Co.)
Mattoon Lake (Kittitas Co.)
Mesa Lake (Franklin Co.)
Newman Lake (Spokane Co.)

Priest Rapids Reservoir Rock Lake (Whitman Co.) Rowland Lake (Klickitat Co.) Roses Lake (Chelan Co.) Rotary Lake (Yakima Co.) Silver Lake (Spokane Co.) Wanapum Reservoir (Grant Co.) Whitestone Lake (Okanogan Co.) Windmill Lake (Grant Co.)

Marine Area Rules

1 • • • • • • • Season and Daily Hours:

Fishing for fin fish is CLOSED in marine waters unless a season is specifically authorized for a species under the Marine Area Rules. During an open season, marine waters are open 24 hours per day, except as noted for night closures.

2 • • • • • • • Quota Management:

SALMON, HALIBUT and some SHELLFISH are managed by quotas in many marine areas. These fisheries close when the quotas have been taken. Closures will be announced to local news media and included in the Fishing Hotline and Shellfish Rule Change Hotline messages.

NOTE: Emergency rules may occur throughout the year and will supersede the rules contained in this pamphlet. Changes can be found by contacting the WDFW Fishing Hotline, the Shellfish Rule Change Hotline, statewide customer service, and are also available on the WDFW website. (See contact information on page 5.)

Rules listed below are General Rules. Specific Area Rules are listed by area.

Species Rules

STEELHEAD may be caught and released until the daily limit is retained. If a fish has swallowed the hook or is hooked in the gill, eye, or tongue, it should be kept if legal to do so.

DOLLY VARDEN/BULL TROUT - CLOSED

SALMON - Barbless hooks only, except barbed hooks may be used while fishing from the Columbia River North Jetty. Only single hooks and a hand-held rod and line may be used in Areas 1-4. Multiple point hooks and hand-held lines are legal in other saltwater areas. Minimum size for CHINOOK in Areas 1-4 is 26", in Areas 5-13, 22", except in the Hoodsport Hatchery Zone. Minimum size for COHO in Areas 1-4 is 16" except in Area 2-1 after Aug. 15 and Area 2-2 after Aug. 31, the minimum size is 12" for all SALMON. Other areas and species no minimum size.

STURGEON - Single barbless hooks are required. Lures are not allowed.

HALIBUT - Hook and line angling and spearfishing only. A hand-held line is permitted. Only one line with up to two hooks may be used. HALIBUT may be shot while landing with a gaff or dip net. May not be landed in a port closed to HALIBUT fishing except halibut lawfully caught in Canada; fisher must have Canadian license.

BOTTOMFISH, TUNA, AND MACKEREL - Hook and line angling, spearfishing, and bow and arrow fishing only.

FORAGE FISH - Forage fish jig or forage fish dip net only. Only one dip net may be used at a time. Gear must be held by the rigid handle at all times and may not be used from a vessel while under power. Holders of disability license may use a forage fish dip net with a hand-operated gate.

Jig gear may have up to three treble hooks or nine single hooks, not to exceed 3/8" between point and shank. While fishing for food fish in Areas 5-13, a second line using forage fish jig gear may be used to fish for forage fish.

Species Rules

ROCKFISH - You may not land YELLOWEYE rockfish into any port in Marine Areas 1-13. You may not land CANARY rockfish into any port in Marine Areas 1-13 unless the adjacent waters are open to retention of CANARY rockfish and a landing may not exceed the allowable catch from the adjacent waters.

Tackle/Gear Rules

HOOK AND LINE ANGLING - Unless noted differently, only one line with up to 2 hooks are allowed. Barbless hooks only for all species in Marine Areas 5-13, except forage fish jig gear.

ALL FISHING GEAR - Must be kept in immediate control and gear may not be left unattended while fishing.

LANDING A FISH - A club or dipnet (landing net) may be used to assist landing a legal fish taken by legal gear. A gaff may only be used to land a legally hooked halibut, tuna, or dogfish shark which will be retained.

DOWNRIGGERS - May be used with a line if the line releases from the downrigger while playing and landing the fish.

RODHOLDERS - May be used; the rod must be easily removed without delay; rod may be left in the holder while playing the fish.

ELECTRIC REELS - May be used if designed for sport fishing and attached to a fishing rod.

SPEARFISHING - The diver must be swimming or floating in the water while spearfishing. The use of explosives or bullets attached to the spear ("bang sticks") is prohibited.

Possession Limits

MARINE AREAS 1-6: Fishers aboard a boat may only possess one daily limit of fish or SHELLFISH in fresh form.

SALMON - Two daily limits of fresh SALMON. An additional 40 pounds of salmon may be possessed in a frozen or processed form.

TROUT - Two daily limits of hatchery steelhead. Annual limit 30.

STURGEON - Two daily limits in any form. Annual limit 10.

BOTTOMFISH - Two daily limits in any form.

HALIBUT - Two daily limits in any form, except only one limit while aboard the fishing vessel.

TUNA AND MACKEREL - No possession limit.

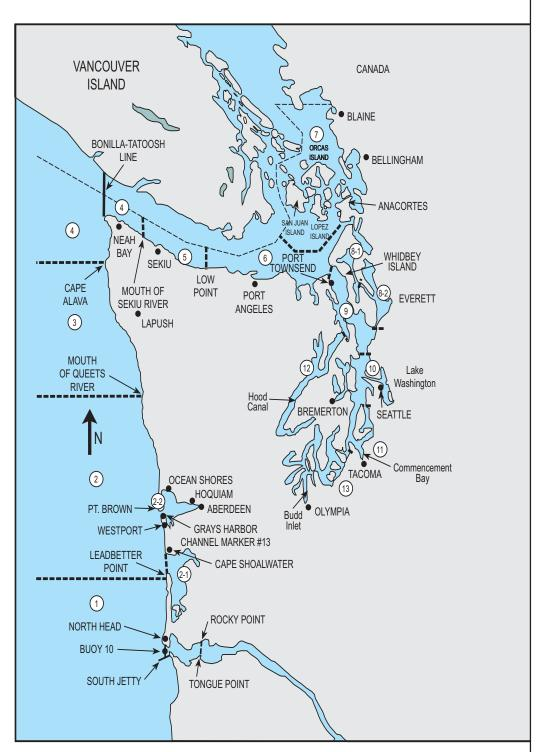
SHELLFISH - One daily limit of fresh SHELLFISH. Additional SHELLFISH may be possessed in a frozen or processed form. See page 118 for Shellfish/Seaweed rules and page 119 for the shellfish health advisory.

FORAGE FISH (HERRING, ANCHOVIES, SARDINES, SAND LANCE and SMELT) - Two daily limits in fresh form. Additional forage fish may be possessed in frozen or processed form.

OTHER MARINE FISH - One daily limit in any form.

In areas where a saltwater license is valid, each isher aboard a vessel may continue to deploy angling gear or shellfish gear until the daily limit of food fish and SHELLFISH for all licensed and juvenile anglers aboard has been achieved.

Marine Area Definitions and Codes



AREA DEFINITIONS AND CODES

- ILWACO west of the Buoy 10 line at the Columbia River mouth, north to Leadbetter Point.
- WESTPORT-OCEAN SHORES from Leadbetter Point north to the Queets River, excluding Willapa Bay and Grays Harbor.
- 2-1. WILLAPA BAY east of a line from Leadbetter Point to Cape Shoalwater.
- 2-2. GRAYS HARBOR east of a line from the tip of the North Jetty to exposed end of the South Jetty.
- LAPUSH from the Queets River north to Cape Alava.
- NEAH BAY from Cape Alava north and inside Juan de Fuca Strait to the Sekiu River.
- SEKIU AND PILLAR POINT from mouth of the Sekiu River east to Low Point, mouth of the Lyre River.
- EAST JUAN DE FUCA STRAIT from Low Point east to the Partridge
 Point Point Wilson line north to the
 line from Trial Island (near Victoria
 B.C.) Vessel Traffic Separation
 Buoy "R" Smith Island to the
 Lawson Reef Buoy to Northwest
 Island to the Initiative 77 marker on
 Fidalgo Island.
- SAN JUAN ISLANDS all marine waters north of the Trial Island line described under Area 6 to the United States-Canada boundary.
- 8-1. DECEPTION PASS, HOPE ISLAND, AND SKAGIT BAY from West Point to Reservation Head eastward through Deception Pass, including all waters of Swinomish Slough and Skagit Bay, and the portion of Saratoga Passage north and west of a line from East Point Light to light on Camano Island (Saratoga Pass Light #4FI Red 4 Sec.).
- 8-2. PORTS SUSAN AND GARDNER east of East Point Light-Camano Island Light line (described in 8-1 above) and north of the Possession Point-Shipwreck line (described in 9 below).
- ADMIRALTY INLET all waters inside and south of the Partridge Point - Point Wilson line, south and west of a line from Possession Point 110° true to shipwreck, north of the Hood Canal Bridge, and north of the Apple Cove Point-Edwards Point line.
- SEATTLE-BREMERTON AREAsouth from the Apple Cove Point-Edwards Point line to a line projected true east- west through the north tip of Vashon Island.
- TACOMA-VASHON ISLAND south from a line projected true east
 west through the north tip of Vashon
 Island to the Tacoma Narrows Bridge.
- 12. HOOD CANAL all waters south of the Hood Canal Bridge.
- SOUTH PUGET SOUND all waters south of Tacoma Narrows Bridge.

Salmon Identification

OCEAN PHASE

Chinook Salmon

Large black spots on back, dorsal fin, and both the upper and lower lobes of the tail. Dark mouth with a black gum line. Average size scales. Silver pigment on the tail. Prominent teeth.



Coho Salmon

Black spots on back with a few spots on the upper portion of the tail. White mouth with a white gum line and dark tongue. Average size scales. Silver pigment on the tail.



Chum Salmon

No prominent spots on back or tail (small speckles may be present). White mouth with a white gum line and dark tongue. Large scales. Caudal peduncle (tail base) is slender. Silver pigment on the tail.



Pink Salmon

Generally large black spots on back and heavy oval shaped black blotches on the upper and lower lobes of the tail. White mouth with a black gum line and tongue. Very small scales. No silver pigment on the tail. Flexible (rubbery) lower jaw.



Sockeye Salmon

No prominent spots on back or tail (small speckles may be present). White mouth with a white gum line and dark tongue. Average size scales. Prominent gold-colored eyes. No silver pigment on the tail. Small teeth.



Chinook Salmon

Chinook Salmon do not display the conspicuous morphological changes of pink, chum and sockeye salmon during the spawning stage. Typically, Pacific salmon turn from the silvery bright ocean coloration to a darker color as they approach spawning. Chinook are often the largest of the Pacific salmon, and the large size is characteristic in mature fish.



Coho Salmon

In mature male coho salmon, the upper jaw forms an elongated hooked snout and the teeth become greatly enlarged. The spawning color of the male is generally brighter than that of the female and is characterized by the dorsal surface and head turning bluish-green. The sides of the males develop a broad red streak. In females, the jaws also elongate but the development is much less extreme than of the males.



Chum Salmon

Chum salmon display characteristic olive-green and purple (calico) vertical bars on the sides of the body as they approach the spawning phase. Both males and females develop hooked noses and large canine-like teeth, although the males characteristics are



Pink Salmon

As male pink salmon begin to enter the spawning phase, they develop a prominent hump in front of the dorsal fin like that of the male sockeye salmon. Males develop a characteristic elongated snout and large teeth. Body color in both males and females darkens from a bright silvery appearance to a pale slate, brownish, or greenish-gray on the back and sides and a pale whitish color below. Small, oblong irregular black spots are present on the back and sides, and on the dorsal and tail



Sockeye Salmon

Sockeye salmon turn bright red on their body, and olive-green on the head as they begin to enter the spawning phase of their life. Males of this species develop a prominent hump in front of the dorsal fin. Also, the male's snout becomes elogated and canine-like teeth grow out of the receding gums. Females undergo distinct color change but retain their body shape.

Atlantic Salmon





Male Atlantic salmon


Female Atlantic salmon

Atlantic salmon have large black spots on the gill covers and back, with rarely any spots on the tail fin. Their scales are large, there is no red stripe along the lateral line and they have 8-10 anal fin rays. Atlantic salmon may be taken from marine waters during any open salmon season, and from anadromous (not landlocked) freshwater during any open salmon or trout season. Anglers may not, however, continue to fish for Atlantic salmon after a daily limit of another species of salmon has been retained. In landlocked lakes, Atlantic salmon may be taken as part of the trout daily limit. Seasons and size limits in place for trout apply to Atlantic salmon in landlocked lakes. Opportunities to harvest Atlantic salmon beyond those listed in the pamphlet will be announced to the news media and carried on WDFW's recreational fishing hotline.

Coho and Chinook Salmon Identification



Coho salmon have black spots on back with a few spots on the upper portion of the tail, and a white mouth with a white gum line and dark tongue.






Chinook have <u>large</u> <u>black spots on back</u>, <u>dorsal fin</u>, and both the <u>upper and lower lobes</u> <u>of the tail</u>, and a dark mouth with a <u>black gum line</u>.



Wild/Hatchery Identification

In order to provide salmon & steelhead fishing opportunities, WDFW and the Tribes have marked salmon & steelhead by clipping the adipose fin (a small fatty fin directly behind the dorsal fin). In areas designated "release wild <insert fish name>", fin clipped salmon & steelhead are the only fish that may be retained. The picture to the right shows a wild coho salmon and a fin clipped or hatchery coho salmon. Please be careful in releasing wild fish—they are your fishing future! For tips on the best way to release fish, please see page 7.



Hatchery coho Adipose fin has been clipped – leaving a healed scar in its place.

Wild coho Intact adipose fin.

Marine Fish Identification



Yelloweye Rockfish

Orange-red to yellow body color, bright yellow eye, fins may be tinged with black. Also called rasphead rockfish and red snapper. A large rockfish.



Canary Rockfish

Bright orange or yellow body, mottled with grey. Fins are orange without black tinge. Three stripes across the head.



Black Rockfish

Body black or grey in color. Two fins on back. Also called seabass and black bass.



Quillback Rockfish

Body brown with yellow mottling. High fin on back with yellow mottling. May have freckles on head and throat. Spines on head.



Copper Rockfish

Body variable in color with light colored stripe along the rear. Two fins on back.



Pacific Cod

Brown to grey body with lighter mottling. Three fins on back and a large "whisker" under lower jaw. Also called true cod and grey cod.



Walleye Pollock

Body brown with mottling. Three fins on back. The "whisker" under lower jaw is absent or very small.



Pacific Hake

Body dark or silver grey becoming silvery below. Two fins on back, the second being deeply notched. Black inside of mouth. Large mouth with sharp teeth. Also called whiting.



Cabezon

Body olive green to grey with lighter mottling. Two fins on back. Flaplike cirrus on head. Small teeth.



Lingcod

Body dark brown, grey or green with mottling on sides. A single long fin on back with only one notch. Large mouth with large teeth. Can reach five feet in length.

Marine Area 1 - Ilwaco

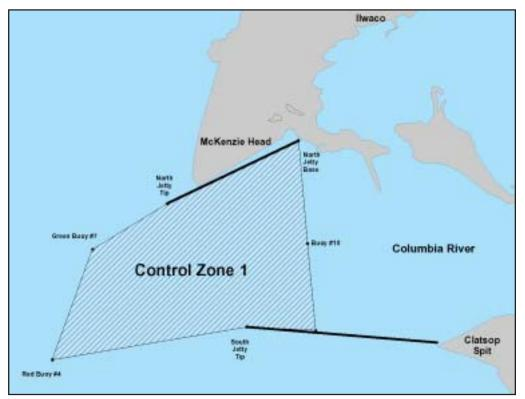
(West of the Buoy 10 line at the Columbia River mouth, north to Leadbetter Point.)

SPECIES	SEASON	ADDITIONAL RULES
SALMON - ENTIRE AREA	June 29-Sept. 30 Open Sundays through Thursdays ONLY.	CHINOOK - min. size 26". COHO - min. size 16". Other SALMON species - no min. size. Daily limit 2 (combined). No more than 1 CHINOOK may be retained. Release wild COHO. See Control Zone 1 closure below. Season may close earlier if overall quota of 112,500 hatchery COHO or CHINOOK guideline is attained.
TROUT	Year-round	Catch-and-release except up to 2 hatchery STEELHEAD may be retained.
STURGEON	Year-round	Min. size 42". Max. size 60". Daily limit 1.
ALBACORE TUNA, MACKEREL	Year-round	No min. size. No daily limit.
HERRING, SMELT, ANCHOVY, SARDINE AND SAND LANCE	Year-round	No min. size. Daily limit 10 lbs. all species combined. All SMELT caught must be kept and count toward the daily limit.
PACIFIC HALIBUT	May 1-Sept. 30	Min. size 32". Daily limit 1. Daily limit is the first HALIBUT 32" or greater caught. Season may close earlier if quota is attained.
BOTTOMFISH	Daily limit is 15 BOTTOM	FISH regardless of species, subject to individual limits shown below.
LINGCOD	Mar. 16-Oct. 15	Min. size 24". Daily limit 2.
SURFPERCH	Year-round	No min. size. Daily limit 15. No limit for SHINER PERCH.
ROCKFISH	Year-round	No min. size. Daily limit 10. No more than 1 CANARY may be retained. No YELLOWEYE may be retained.
ALL OTHER BOTTOMFISH	Year-round	No min. size. Daily limit is 15 BOTTOMFISH, regardless of species.

Control Zone 1: An area at the Columbia River mouth bounded on the west by a line running northeast/southwest between the red lighted Buoy #4 (46°13'35"N/124°06'50" W) and the green lighted Buoy #7 (46°15'09"N/ 124°06'16" W; on the east by the Buoy #10 line which bears north/south at 357° true from the south jetty at 46°14'00" N/ 124°03'07" W to its intersection with the 124°03′07" W to its intersection with the north jetty; on the north by a line running northeast/southwest between the green lighted Buoy #7 to the tip of the north jetty (46°14′48" N/124°05′20" W) and then along the north jetty to the point of intersection with the Buoy #10 line; and no the courth by a line runging portheast/ on the south by a line running northeast/ southwest between the red lighted Buoy #4 and the tip of the south jetty (46°14'03" N/124°04'05" W) and then along the south jetty to the point of intersection with the Buoy #10 line is closed to salmon angling at all times except open to fishing from the north jetty when adjacent waters north of the Control Zone are open to salmon angling or the Buoy 10 fishery is open.

Buoy 10 season: See Columbia River listing in Eastside Rivers-Special Rules section (page 63).

Buoy 10 Line: is defined as a true north and south line projected through Buoy 10, which marks the channel leading into the Columbia River at its mouth (a line from the Lewis and Clark Interpretive Center atop Cape Disappointment Rock through Buoy 10 to the South Jetty).



Columbia River North Jetty: The jetty is open to SALMON fishing 7 days a week when the Buoy 10 or the Marine Area 1 SALMON fishery is open. Barbed hooks allowed. Daily limit and minimum size restrictions follow the most liberal regulations of either area.

Reciprocity Rules: When angling in the Pacific Ocean within 3 miles of shore between Cape Falcon, Oregon and Leadbetter Point, Washington, either a Washington or an Oregon fishing license is valid.

Marine Area 2 - Westport - Ocean Shores

Marine Area 2-1 (Willapa Bay) and Marine Area 2-2 (Grays Harbor)

Marine Area 2 Definition: from Leadbetter Point north to the Queets River, excluding Willapa Bay and Grays Harbor.

Marine Area 2-1 Definition: east of a line from Cape Shoalwater to Leadbetter Point.

Marine Area 2-2 Definition: east of a line from the tip of the North Jetty to exposed end of the South Jetty.

SPECIES	SEASON	ADDITIONAL RULES
SALMON - AREA 2	June 22-Sept. 14 Open Sundays through Thursdays ONLY.	CHINOOK - min. size 26". COHO - min. size 16". Other SALMON species - no min. size. Daily limit 2 (combined). No more than 1 CHINOOK may be retained. Release wild COHO. Season may close earlier if quota of 83,250 hatchery COHO or CHINOOK guideline is attained. Grays Harbor Control Zone CLOSED beginning Aug. 16.
AREA 2-1 (east of a line from Cape Shoalwater to Leadbetter Pt.)	June 22-Aug. 15	Open concurrent with the ocean (Area 2) when the adjacent ocean area is open for SALMON. Area 2 rules apply.
G. (Gamaio) to 250025000 1 1,	Aug. 16-Jan. 31	All SALMON species - Min. size 12". Daily limit 6. No more than 2 adults may be retained. Single barbless hooks required.
AREA 2-2 (west of the Buoy 13 line)	June 22-Aug. 15	Open concurrent with the ocean (Area 2) when the adjacent ocean area is open for SALMON. Area 2 rules apply.
	Aug. 16-Sept. 15	CLOSED.
AREA 2-2 (east of the Buoy 13 line)	June 22-Sept. 15	CLOSED.
(east of the buoy 13 line)	Sept. 16-Nov. 30	Min. size 12". Daily limit 6 (combined). No more than 2 adults may be retained. Release adult CHINOOK. Single barbless hooks required.
Westport Boat Basin and Ocean Shores Boat Basin-	Aug. 16-Jan. 31	Min. size 12". Daily limit 6 (combined). No more than 4 adults may be retained. Barbed hooks allowed. Night closure and non-buoyant lure restriction.
TROUT	Year-round	Catch-and-release except up to 2 hatchery STEELHEAD may be retained.
STURGEON	Year-round	Min. size 42". Max. size 60". Daily limit 1.
ALBACORE TUNA, MACKEREL	Year-round	No min. size. No daily limit.
HERRING, SMELT, ANCHOVY, SARDINE AND SAND LANCE	Year-round	No min. size. Daily limit 10 lbs all species combined. All SMELT caught must be kept and count toward the daily limit.
PACIFIC HALIBUT	May 1-quota	No min. size. Daily limit 1.
	Open Sundays through Thursdays ONLY. See Special HALIBUT Fishery below.	
BOTTOMFISH	Daily limit is 15 BOTTOMFISH regardless of species, subject to individual limits shown below.	
LINGCOD	Mar. 16-Oct. 15	Min. size 24". Daily limit 2.
SURFPERCH	Year-round	No min. size. Daily limit 15. No limit for SHINER PERCH.
ROCKFISH	Year-round	No min. size. Daily limit 10. No more than 1 CANARY may be retained. No YELLOWEYE may be retained.
ALL OTHER BOTTOMFISH	Year-round	No min. size. Daily limit is 15 BOTTOMFISH, regardless of species.

Grays Harbor Control Zone: An area at the entrance to Grays Harbor bounded by a line from the lighthouse 1 mile south of the south jetty to buoy #2 to buoy #3 to the tip of the north jetty to the tip of the exposed end of the south jetty.

Buoy 13 Line: A line drawn true north-south through Buoy 13 near the entrance of Grays Harbor.

Westport Boat Basin: A portion of Grays Harbor lying inside the boat basin breakwater and inside lines drawn from lighted day markers 10 to 11 and 1 to 2.

NOTE: In areas 2-1 and 2-2, anglers may use either a freshwater, saltwater, or combination license.

Special HALIBUT Fishery: Those waters from the Queets River south to 47°00'00"N and east of 124°40'00"W longitude are open to HALIBUT fishing 7 days a week during open season.

Marine Area 3 - LaPush

(From the Queets River north to Cape Alava.)

SPECIES	SEASON	ADDITIONAL RULES
SALMON - ENTIRE AREA	June 22- Sept. 14	CHINOOK - min. size 26". COHO - min. size 16". Other SALMON species - no min. size. Daily limit 2 (combined), plus 1 additional PINK. No more than 1 CHINOOK may be retained. Release wild COHO. Season may close earlier if sub-quota of 5,750 hatchery COHO or CHINOOK guideline is attained.
LaPush Late Season Area (see below)	Sept. 20-Oct. 5	CHINOOK - min. size 26". COHO - min. size 16". Other SALMON species - no min. size. Daily limit 2 (combined). No more than 1 CHINOOK may be retained. Release wild COHO. Season may close earlier if overall quota of 5,850 hatchery COHO or CHINOOK guideline is attained.
TROUT	Year-round	Catch-and-release except up to 2 hatchery STEELHEAD may be retained.
STURGEON	Year-round	Min size 42". Max. size 60". Daily limit 1.
ALBACORE TUNA, MACKEREL	Year-round	No min size. No daily limit.
HERRING, SMELT, ANCHOVY, SARDINE AND SAND LANCE	Year-round	No min size. Daily limit 10 lbs all species combined. All SMELT caught must be kept and count toward the daily limit.
PACIFIC HALIBUT	May 1-quota	No min. size. Daily limit 1. Note closure area below.
	Open Tuesdays through Saturdays ONLY.	
	June 18-quota	No min size. Daily limit 1. Note closure area below.
	Open Tuesdays through Saturdays ONLY.	
BOTTOMFISH	Daily limit is 15 BOTTOMF Note BOTTOMFISH Closu	FISH regardless of species, subject to individual limits shown below. ure Area below.
LINGCOD	Mar. 16-Oct. 15	Min size 24. Daily limit 2.
SURFPERCH	Year-round	No min size. Daily limit 15. No limit for SHINER PERCH.
ROCKFISH	Year-round	No min size. Daily limit 10. No more than 1 CANARY may be retained. No YELLOWEYE may be retained.
ALL OTHER BOTTOMFISH	Year-round	No min size. Daily limit is 15 BOTTOMFISH, regardless of species.

LaPush Late Season Area - Inside area defined by a line from Teahwhit Head northwesterly to "Q" buoy to Cake Rock then true east to the shoreline. Same season and rules as Marine Area 3 entire area except Sept. 20-Oct. 5 (see above).

HALIBUT and BOTTOMFISH Closure Area: Fishing for HALIBUT and BOTTOMFISH is closed and anglers may not fish for SALMON with BOTTOMFISH aboard in the area described below:

The closed area is an eastward facing "C" beginning at 48°18' N latitude, 125°18'W longitude and continuing to 48°18' N latitude, 124°59'W longitude, then to 48°11' N latitude, 124°59'W longitude, then to 48°11' N latitude, 125°11'W longitude, then to 48°01' N latitude, 125°11'W longitude, then to 48°04' N latitude, 125°11'W longitude, then to 48°04' N latitude, 125°19'W longitude, then to 48°00' N latitude, 124°59'W longitude, then to 48°00' N latitude, 124°59'W longitude, and back to the point of origin.

Halibut Albacore **Pacific Herring**

Size: up to 50"

Color: steel-blue on back; silver below. Look for: long sabre-like pectoral fin.

Size: up to 10"

Color: silver with blue-green tint above. **Look for:** deeply forked tail and lack of adipose fin.

Size: up to 6'

Color: white on one side; brown-gray on the other. Look for: large mouth and slightly forked tail.

Marine Area 4 - Neah Bay

(From Cape Alava north and inside Juan de Fuca Strait to the Sekiu River.)

SPECIES	SEASON	ADDITIONAL RULES
SALMON - ENTIRE AREA	June 22-Sept. 14	CHINOOK - min. size 26". COHO - min. size. 16". Other SALMON species - no min. size. Daily limit 2 (combined), plus 1 additional PINK. No more than 1 CHINOOK may be retained. East of the Bonilla-Tatoosh line: CHINOOK retention allowed July 1-July 31 only, and east of a true north-south line through Sail Rock CLOSED to SALMON fishing July 1-July 31. See Kydaka Point Closure below. Release wild COHO. Release CHUM Aug 1-Sept. 14. Season may close earlier if quota of 23,400 hatchery COHO or CHINOOK guideline is attained.
TROUT	Year-round	Catch-and-release except up to 2 hatchery STEELHEAD may be retained.
STURGEON	Year-round	Min size 42". Max. size 60". Daily limit 1.
ALBACORE TUNA, MACKEREL	Year-round	No min. size. No daily limit.
HERRING, SMELT, ANCHOVY, SARDINE AND SAND LANCE	Year-round	No min size. Daily limit 10 lbs all species combined. All SMELT caught must be kept and count toward the daily limit. For SMELT: East of the Bonilla-Tatoosh line - jig gear may be used 7 days a week. Dipnets may be used 8:00 a.m. Fridays through 8:00 a.m. Wednesdays. West of the Bonilla-Tatoosh line - dipnets and jigs may be used 7 days a week.
PACIFIC HALIBUT	May 1-quota	No min. size. Daily limit 1. Note closure area below.
	Open Tuesdays through Saturdays ONLY.	
	June 18-quota	No min. size. Daily limit 1. Note closure area below.
	Open Tuesdays through Saturdays ONLY.	
BOTTOMFISH	Daily limit is 15 BOTTOMF Note BOTTOMFISH Closu	FISH regardless of species, subject to individual limits shown below. ure Area below.
LINGCOD	Apr. 16-Oct. 15	Min. size 24". Daily limit 2.
SURFPERCH	Year-round	No min. size. Daily limit 15. No limit for SHINER PERCH.
ROCKFISH	Year-round	No min. size. Daily limit 10. No more than 1 CANARY may be retained. No YELLOWEYE may be retained.
CABEZON east of Bonilla-Tatoosh Line west of Bonilla-Tatoosh Line	Year-round Year-round	No min. size. Daily limit 2. No min. size. Daily limit is 15 fish in the aggregate.
WOLF-EEL	CLOSED	
ALL OTHER BOTTOMFISH	Year-round	No min. size. Daily limit is 15 BOTTOMFISH, regardless of species.

Bonilla-Tatoosh Line: A line running from the western end of Cape Flattery to Tatoosh Island Lighthouse to the buoy adjacent to Duntze Rock, then in a straight line to Bonilla Point on Vancouver Island.

Kydaka Point Closure: Waters south of a line from Kydaka Point westerly approximately 4 miles to Shipwreck Point are closed to fishing for SALMON July 1-Sept 30.

HALIBUT and BOTTOMFISH Closure Area: Fishing for HALIBUT and BOTTOMFISH is closed and anglers may not fish for SALMON with BOTTOMFISH aboard in the area described below:

The closed area is an eastward facing "C" beginning at 48°18'N latitude, 125°18'W longitude and continuing to 48°18'N latitude, 124°59'W longitude, then to 48°11'N latitude, 124°59'W longitude, then to 48°04'N latitude, 125°11'W longitude, then to 48°04'N latitude, 125°11'W longitude, then to 48°04'N latitude, 124°59'W longitude, then to 48°00'N latitude, 124°59'W longitude, then to 48°00'N latitude, 124°59'W longitude, then to

48°00'N latitude, 125°18'W longitude, and back to the point of origin.


WDFW Tagging
The Department of Fish and Wildlife has released millions of CHINOOK and COHO salmon with microscopic coded-wire tags implanted in their heads. At one time, these fish also had their adipose fins removed. However adipose fin removal is now used to indicate hatchery-origin CHINOOK and COHO. The missing adipose fin no longer is a marker for coded-wire tagged SALMON. WDFW samplers carry equipment to detect tags and will be collecting only the heads that actually carry a tag.

Marine Area 5 - Sekiu and Pillar Point

(From mouth of the Sekiu River east to Low Point, mouth of the Lyre River.)

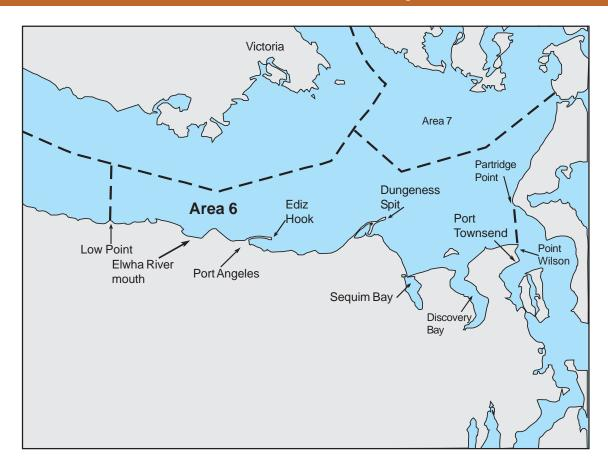
SPECIES	SEASON	ADDITIONAL RULES
SALMON - ENTIRE AREA	July 1-July 4	No min. size. Daily limit 2 (combined). Release CHINOOK, wild COHO, and CHUM.
(CHINOOK Selective Fishery)	July 5-July 31	CHINOOK - min. size 22". Other SALMON species - no min. size. Daily limit 2 (combined). Release wild CHINOOK, wild COHO, and CHUM. Any SALMON to be released may not be brought on board a vessel. Hatchery CHINOOK retention may close earlier if an overall quota of 3,500 CHINOOK is attained. See Kydaka Point Closure below.
(CHINOOK Selective Fishery)	Aug. 1-Aug. 14	CHINOOK - min. size 22". Other SALMON species - no min. size. Daily limit 4 (combined). No more than 2 CHINOOK and COHO in total may be retained. Release wild CHINOOK, wild COHO, and CHUM. Any SALMON to be released may not be brought on board a vessel. Hatchery CHINOOK retention may close earlier if an overall quota of 3,500 CHINOOK is attained. See Kydaka Point Closure below.
	Aug. 15-Aug. 31	No min. size. Daily limit 4 (combined). No more than 2 COHO may be retained. Release CHINOOK, wild COHO, and CHUM. See Kydaka Point Closure below.
	Sept. 1-Sept. 30	No min. size. Daily limit 2 (combined). Release CHINOOK, wild COHO, and CHUM. See Kydaka Point Closure below.
	Nov. 1-Nov. 30	CHINOOK - min. size 22". Other SALMON species - no min. size. Daily limit 2 (combined). No more than 1 CHINOOK may be retained.
	Feb 14-Apr. 10	CHINOOK - min. size 22". Other SALMON species - no min. size. Daily limit 1.
TROUT	Year-round	Catch-and-release except up to 2 hatchery STEELHEAD may be retained.
STURGEON	Year-round	Min. size 42". Max. size 60". Daily limit 1.
ALBACORE TUNA, MACKEREL	Year-round	No min. size. No daily limit.
HERRING, SMELT, ANCHOVY, SARDINE AND SAND LANCE	Year-round	No min. size. Daily limit 10 lbs all species combined. All SMELT caught must be kept and count toward the daily limit. For SMELT: Jig gear may be used 7 days a week. Dipnets may be used 8:00 a.m. Fridays through 8:00 a.m. Wednesdays.
PACIFIC HALIBUT	May 22-Aug 1	No min. size. Daily limit 1.
	OPEN Thursdays through Mondays ONLY.	
BOTTOMFISH	Daily limit is 15 BOTTOMF	FISH regardless of species, subject to individual limits shown below.
LINGCOD	May 1-June 15	Hook and line season only. Min size 26". Max. size 40". Daily limit 1.
	May 21-June 15	Spearfishing season only. No min. size. Daily limit 1 fish any size. Divers only.
SURFPERCH	Year-round	No min. size. Daily limit 10. No limit for SHINER PERCH.
ROCKFISH	Year-round	No min. size. Daily limit 1. May 1-Sept. 30 in the area west of Slip Point only - daily limit 3, of which only 1 may be other than a black rockfish. No YELLOWEYE or CANARY rockfish may be retained.
PACIFIC COD, POLLOCK, HAKE	Year-round	No min. size. Daily limit 2 of each species.
CABEZON	May 1-Nov. 30	No min. size. Daily limit 2.
WOLF-EEL, 6-GILL SHARK	CLOSED	
ALL OTHER BOTTOMFISH	Year-round	No min. size. Daily limit is 15 BOTTOMFISH, regardless of species.
ALL OTHER FISH	Year-round	No min. size. Daily limit 2 of each species. Sculpins not listed in the BOTTOMFISH definition count as 1 species.

Kydaka Point Closure: Waters south of a line from Kydaka Point westerly approximately 4 miles to Shipwreck Point are closed to fishing for SALMON July 1-Sept 30.



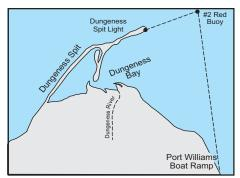
The department is tagging sixgill sharks to learn more about their behavior and abundance. The tags are colored disks about the size of a quarter. If you see or catch a tagged six-gill shark in Washington waters, please report the color and tag number by calling (360) 902-2825. These phones are available 24 hours per day.

Marine Area 6 Map

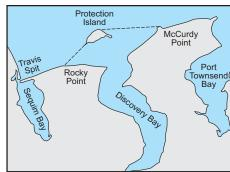




Port Angeles Harbor Closure and Shrimp District: Waters of Port Angeles Harbor west of a line from the tip of Ediz Hook to the ITT Rayonier Dock.



Dungeness Bay Fishery and Closure: Waters of Dungeness Bay inside of a line from Dungeness Spit Lighthouse to the #2 Red Buoy, then to the Port Williams boat ramp. Open to fishing for COHO SALMON only Oct. 1-Oct. 31, daily limit 2. CLOSED to fishing for SALMON at all other times.



Sequim Bay Shrimp District:

All waters of Sequim Bay south of a line projected west from tip of Travis Spit on the Miller Peninsula. CLOSED to fishing for SHRIMP.

Discovery Bay Shrimp District:

Waters south of a line from McCurdy Point on the Quimper Peninsula to the northern tip of Protection Island then from the western end of Protection Island to Rocky Point on the Miller Peninsula and all waters of Discovery Bay.

*CLOSURES:

Dungeness Bay Fishery and Closure: Waters of Dungeness Bay inside of a line from Dungeness Spit Lighthouse to the #2 Red Buoy, then to the Port Williams boat ramp. OPEN to fishing for COHO SALMON only Oct. 1-Oct. 31. CLOSED to fishing for SALMON at all other times.

Freshwater Bay Closure: Waters south of a line from Angeles Point westerly approximately 4 miles to Observatory Point are closed to ALL fishing July 1-Aug 31.

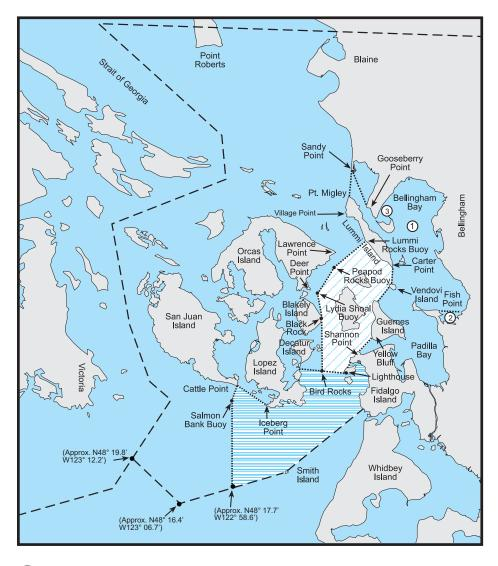
Port Angeles Harbor Closure: Waters of Port Angeles Harbor west of a line from the tip of Ediz Hook to the ITT Rayonier Dock are closed to fishing for SALMON July 1-Aug. 31.

Marine Area 6 - East Juan de Fuca Strait

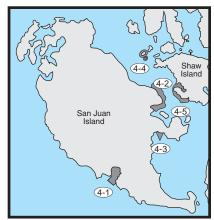
(From Low Point east to the Partridge Point – Point Wilson line north to the line from Trial Island (near Victoria B.C.) – Vessel Traffic Separation Buoy "R" – Smith Island to the Lawson Reef Buoy to Northwest Island to the Initiative 77 marker on Fidalgo Island.)

SPECIES	SEASON	ADDITIONAL RULES
SALMON - ENTIRE AREA	July 1-July 4	No min. size. Daily limit 2 (combined). Release CHINOOK, wild COHO, and CHUM.
		See closures, page 98*.
(CHINOOK Selective Fishery) West of a true north/south line through the #2 Buoy immediately east of Ediz Hook	July 5-July 31	CHINOOK - min. size 22". Other SALMON species - no min. size. Daily limit 2 (combined). Release wild CHINOOK, wild COHO, and CHUM. Any SALMON to be released may not be brought on board a vessel. Hatchery CHINOOK retention may close earlier if an overall quota of 3,500 CHINOOK is attained. See closures, page 98*.
	Aug. 1-Aug. 14	CHINOOK - min. size 22". Other SALMON species - no min. size. Daily limit 4 (combined). No more than 2 COHO and CHINOOK in total may be retained. Release wild CHINOOK, wild COHO, and CHUM. Any SALMON to be released may not be brought on board a vessel. Hatchery CHINOOK retention may close earlier if an overall quota of 3,500 CHINOOK is attained. See closures, page 98*.
(CHINOOK Release Area) East of a true north/south line through the #2 Buoy immediately east of Ediz Hook	July 5-July 31	No min. size. Daily limit 2 (combined). Release <u>all</u> CHINOOK, wild COHO, and CHUM. Any SALMON to be released may not be brought on board a vessel. See closures, page 98*.
inimodatory east of Ediz Floor	Aug. 1-Aug. 14	No min. size. Daily limit 4 (combined). No more than 2 COHO may be retained. Release <u>all</u> CHINOOK, wild COHO, and CHUM. Any SALMON to be released may not be brought on board a vessel. See closures, page 98*.
SALMON - ENTIRE AREA	Aug. 15-Aug. 31	No min. size. Daily limit 4 (combined). No more than 2 COHO may be retained. Release CHINOOK, wild COHO, and CHUM. See closures, page 98*.
	Sept. 1- Sept. 30	No min. size. Daily limit 2 (combined). Release CHINOOK, wild COHO, and CHUM. See closures, page 98*.
	Nov. 1-Nov. 30	CHINOOK - min. size 22". Other SALMON species - no min. size. Daily limit 2 (combined). No more than 1 CHINOOK may be retained. See closures, page 98*.
	Feb. 14-Apr. 10	CHINOOK - min. size 22". Other SALMON species - no min. size. Daily limit 1. See closures, page 98*.
Dungeness Bay Fishery (see p. 98)	Oct. 1-Oct. 31	No min. size. Daily limit 2 COHO only.
TROUT	Year-round	Catch-and-release except up to 2 hatchery STEELHEAD may be retained. See Freshwater Bay Closure, page 98*.
STURGEON	Year-round	Min. size 42". Max. size 60". Daily limit 1.
ALBACORE TUNA, MACKEREL	Year-round	No min. size. No daily limit.
HERRING, SMELT, ANCHOVY, SARDINE AND SAND LANCE	Year-round	No min. size. Daily limit 10 lbs all species combined. All SMELT caught must be kept and count toward the daily limit. HERRING - CLOSED Jan. 16-Apr. 15 south of a line from Ediz Hook to Partridge Point. For SMELT: Jig gear may be used 7 days a week. Dipnets may be used 8:00 a.m. Fridays through 8:00 a.m. Wednesdays.
PACIFIC HALIBUT	May 8-July 18	No min. size. Daily limit 1. See Freshwater Bay Closure, page 98*.
	Open Thursdays through Mondays ONLY.	
BOTTOMFISH	Daily limit is 15 BOTTOMF See Freshwater Bay Clos	ISH regardless of species, subject to individual limits shown below. sure, page 98*.
LINGCOD	May 1-June 15	Hook and line season only. Min size 26". Max. size 40". Daily limit 1.
	May 21-June 15	Spearfishing season only. No min. size. Daily limit 1 fish any size. Divers only.
SURFPERCH	Year-round	No min. size. Daily limit 10. No limit for SHINER PERCH.
ROCKFISH	Year-round	No min. size. Daily limit 1. No YELLOWEYE or CANARY rockfish may be retained.
PACIFIC COD, POLLOCK, HAKE	Year-round	No min. size. Daily limit 2 of each species.
CABEZON	May 1-Nov. 30	No min. size. Daily limit 2.
WOLF-EEL, 6-GILL SHARK	CLOSED	
ALL OTHER BOTTOMFISH	Year-round	No min. size. Daily limit is 15 BOTTOMFISH, regardless of species.
ALL OTHER FISH	Year-round	No min. size. Daily limit 2 of each species. Sculpins not listed in the BOTTOMFISH definition count as 1 species. See Freshwater Bay Closure , page 98* .

Marine Area 7 Map



- Bellingham Bay Closure and Fishery:
 Waters of Bellingham, Samish, and Padilla bays south and east of a line from Gooseberry Pt. to Sandy Pt. to Pt. Migley, from Carter Pt. to north tip of Vendovi Island to Clark Pt., and true west from Yellow Bluff (southwest corner of Guemes Island) to Yellow Bluff Reef Range Marker to Washington State Dept. of Transportation Ferry terminal dock east of Shannon Pt. and north of the railroad bridges at Swinomish Slough CLOSED to fishing for SALMON July 1-Aug. 15. Same rules as Marine Area 7 ENTIRE AREA Nov. 1-Mar. 31.
- Samish Bay Closure: Waters of Samish Bay lying south of a line running true east from Fish Point - CLOSED to fishing for SALMON July 1-Oct. 15.
- 3 Lummi Indian Reservation: Some Indian reservations or portions thereof may be closed to non-Indian fishing and/or access. Be sure to contact the tribal office at (360) 384-1489 for necessary permits and rules.



San Juan Island Marine Preserve

- False Bay: The tidelands and bedlands of False Bay on San Juan Island, including all University of Washington (UW)-owned tidelands beginning at a marker 400' east of the east entrance of False Bay and extending to the entrance of False Bay, all UW-owned tidelands and bedlands within a line beginning at the UW marker on the shore at the east entrance of False Bay, projected 500 yards offshore, then northwest to a point 500 yards offshore along a line projected from a UW marker on the shore at the west side of a small peninsula at the west entrance of False Bay, then to shore along the line to the marker, and all UW-owned tidelands west of the marker to a UW marker 600' west of the small peninsula.
- 4-2 **Friday Harbor:** Those tidelands and bedlands adjacent to San Juan Island within a line beginning on the shore 500 yards west of Point Caution, then 500 yards offshore, then south and east following the shoreline to the intersection with a line projected from a UW marker located 100' north of the north entrance of the floating breakwater of the Port of Friday Harbor and projected toward Reid Rock Buoy, then along the line to shore on San Juan Island.
- 4-3 Argyle Lagoon: Those UW-owned tidelands and all bedlands enclosed by the inner spit of Argyle Lagoon on San Juan Island.
- (4-4) Yellow and Low Islands: All tidelands and bedlands within 300 yards of Yellow Island and 300 yards of Low Island.
- 4-5 **Shaw Island:** Those tidelands and bedlands within a line beginning at a UW marker on the shore at Hicks Bay 122° 58' 15" west longitude, then due south 500 yards, then north and west at a distance of 500 yards from shore to the intersection with a line projected 261° true from a UW marker on the shore of Parks Bay, which passes just south of the unnamed island at the north end of Parks Bay, then along the line to the shore of Shaw Island, including all tidelands and bedlands of Parks Bay south of the line.

Marine Area 7 - San Juan Islands

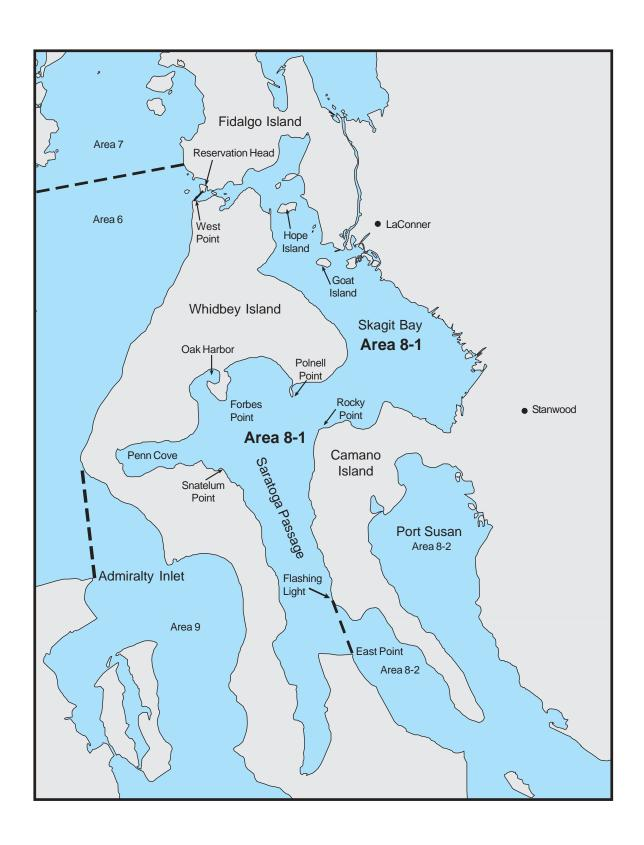
(All marine waters north of the Trial Island line described under Area 6 to the United States-Canada boundary.)

SPECIES	SEASON	ADDITIONAL RULES
SALMON - ENTIRE AREA	July 1-July 31	CHINOOK - min. size 22". Other SALMON species - no min. size. Daily limit 2 (combined). No more than 1 CHINOOK may be retained. See <u>July</u> Rosario Strait/ Eastern Strait of Juan de Fuca Closure below. See Bellingham Bay Closure and Fishery on previous page.
	Aug. 1-Sept. 30	CHINOOK - min. size 22". Other SALMON species - no min. size. Daily limit 4 (combined). No more than 1 CHINOOK may be retained. No more than 2 CHINOOK and COHO in total may be retained. Release wild COHO, and CHUM. See AugSept Rosario Strait/ Eastern Strait of Juan de Fuca Closure below. See Bellingham Bay Closure and Fishery, and Samish Bay Closure on previous page.
	Oct. 1-Oct. 31	No min. size. Daily limit 2 (combined). Release CHINOOK. See Bellingham Bay Closure and Fishery, and Samish Bay Closure on previous page.
	Nov. 1-Nov. 30	CHINOOK - min. size 22". Other SALMON species - no min. size. Daily limit 2 (combined). No more than 1 CHINOOK may be retained as part of daily limit.
	Feb. 1-Mar. 31	CHINOOK - min. size 22". Other SALMON species - no min. size. Daily limit 1.
Bellingham Bay Fishery (see below)	Aug. 16-Oct. 31	CHINOOK - min. size 22". Other SALMON species - no min. size. Daily limit 4 (combined). No more than 2 CHINOOK may be retained as part of daily limit. See Samish Bay Closure on previous page.
TROUT	Year-round	Catch-and-release except up to 2 hatchery STEELHEAD may be retained.
STURGEON	Year-round	Min. size 42". Max. size. 60". Daily limit 1.
ALBACORE TUNA, MACKEREL	Year-round	No min. size. No daily limit.
HERRING, SMELT, ANCHOVY, SARDINE AND SAND LANCE	Year-round	No min. size. Daily limit 10 lbs all species combined. All SMELT caught must be kept and count toward the daily limit. HERRING - CLOSED year-round north of a line from Sandy Point to Patos Island to the Canadian border. For SMELT: Jig gear may be used 7 days a week. Dipnets may be used 8:00 a.m. Fridays through 8:00 a.m. Wednesdays.
PACIFIC HALIBUT	May 8-July 18	No min. size. Daily limit 1.
	Open Thursdays through Mondays ONLY.	
BOTTOMFISH	Daily limit is 15 BOTTOMF	FISH regardless of species, subject to individual limits shown below.
LINGCOD	May 1-June 15	Hook and line season ONLY. Min size 26". Max. size 40". Daily limit 1.
	May 21-June 15	Spearfishing season ONLY. No min. size. Daily limit 1 fish any size. Divers only.
SURFPERCH	Year-round	No min. size. Daily limit 10. No limit for SHINER PERCH.
ROCKFISH	Year-round	No min. size. Daily limit 1. No YELLOWEYE or CANARY rockfish may be retained.
PACIFIC COD, POLLOCK, HAKE	Year-round	No min. size. Daily limit 2 of each species.
WOLF-EEL, 6-GILLSHARK	CLOSED	
CABEZON	May 1-Nov. 30	No min. size. Daily limit 2.
ALL OTHER BOTTOMFISH	Year-round	No min. size. Daily limit is 15 BOTTOMFISH, regardless of species.
ALL OTHER FISH	Year-round	No min. size. Daily limit 2 of each species. Sculpins not listed in the BOTTOMFISH definition count as 1 species.

July Rosario Strait/Eastern Strait of Juan de Fuca Closure: Waters of Area 7 in Rosario Strait and the eastern portion of the Strait of Juan de Fuca southerly and easterly of a line running from Sandy Point to Point Migley on Lummi Island, and following the westerly shore of Lummi Island to a line running through Lummi Rocks Buoy to Peapod Rocks Buoy, then south southwest to Lydia Shoal Buoy, then southerly to Black, Rock, then southerly to the eastern most point on James Island, then southerly to Bird Rocks, then westerly to the southernmost point on Decatur Island, then southerly across Lopez Pass to Lopez Island and following the shore of Lopez Island southerly and westerly to Iceberg Point, then from Iceberg Point to Cattle Point, then south southwest to the Salmon Bank Buoy, and then true south from Salmon Bank Buoy to the Area 7 boundary - CLOSED to fishing for SALMON July 1-July 31.

Aug.-Sept. Rosario Strait/Eastern Strait of Juan de Fuca Closure: Waters of Area 7 in Rosario Strait and the eastern portion of the Strait of Juan de Fuca southerly of a line running true south from the westernmost point on Fidalgo Head to Burrows Island, then westerly and southerly along the shore of Burrows Island to the Burrows Island Lighthouse, then westerly to Bird Rocks, then westerly from Bird Rocks to the southernmost point on Decatur Island, then southerly across Lopez Pass to Lopez Island and following the shore of Lopez Island southerly and westerly to Iceberg Point, then from Iceberg Point to Cattle Point, then south southwest to the Salmon Bank Buoy, and then true south from the Salmon Bank Buoy to the Area 7 boundary - CLOSED to fishing for SALMON Aug. 1-Sept. 30.

Marine Area 8-1 Map



Marine Area 8-1 - Deception Pass, Hope Island, and Skagit Bay


(From West Point to Reservation Head eastward through Deception Pass, including all waters of Swinomish Slough and Skagit Bay, and the portion of Saratoga Passage north and west of a line from East Point Light to light on Camano Island (Saratoga Pass Light #4FI Red 4 Sec.))

SPECIES	SEASON	ADDITIONAL RULES
SALMON - ENTIRE AREA	Aug. 1-Sept. 30	No min. size. Daily limit 4 (combined). No more than 2 COHO and CHUM in total may be retained. Release CHINOOK.
	Oct. 1-Oct. 31	No min. size. Daily limit 2 (combined). Release CHINOOK.
	Nov. 1-Nov. 30	CHINOOK - min. size 22". Other SALMON species - no min. size. Daily limit 2 (combined). No more than 1 CHINOOK may be retained.
	Feb. 1-Mar. 31	CHINOOK - min. size 22". Other SALMON species - no min. size. Daily limit 1.
TROUT	Year-round	Catch-and-release except up to 2 hatchery STEELHEAD may be retained.
STURGEON	Year-round	Min. size 42". Max. size 60". Daily limit 1.
ALBACORE TUNA, MACKEREL	Year-round	No min. size. No daily limit.
HERRING, SMELT, ANCHOVY, SARDINE AND SAND LANCE	Year-round	No min. size. Daily limit 10 lbs all species combined. All SMELT caught must be kept and count toward the daily limit. For SMELT: Jig gear may be used 7 days a week. Dipnets may be used 8:00 a.m. Fridays through 8:00 a.m. Wednesdays.
PACIFIC HALIBUT	May 8-July 18	No min. size. Daily limit 1.
	Open Thursdays through Mondays ONLY.	
BOTTOMFISH	Daily limit is 15 BOTTOMF	ISH regardless of species, subject to individual limits shown below.
LINGCOD	May 1-June 15	Hook and line season ONLY. Min size 26". Max. size 40". Daily limit 1.
	May 21-June 15	Spearfishing season ONLY. No min. size. Daily limit 1 fish any size. Divers only.
SURFPERCH	Year-round	No min. size. Daily limit 10. No limit for SHINER PERCH.
ROCKFISH	Year-round	No min. size. Daily limit 1. No YELLOWEYE or CANARY rockfish may be retained.
PACIFIC COD, POLLOCK, HAKE, WOLF-EEL, 6-GILL SHARK	CLOSED	
CABEZON	May 1-Nov. 30	No min. size. Daily limit 2.
ALL OTHER BOTTOMFISH	Year-round	No min. size. Daily limit is 15 BOTTOMFISH, regardless of species.
ALL OTHER FISH	Year-round	No min. size. Daily limit 2 of each species. Sculpins not listed in the BOTTOMFISH definition count as 1 species.





- Collect tag, if tag cannot be collected then get tag number and description
- Collect scales and carefully measure fish length
- Record location, date, species, gear, sex, and weight
- Remove if present a data tag implanted in body cavity





Tags color is red and white \$ Special \$ CASH REWARD for return of an undamaged data tag

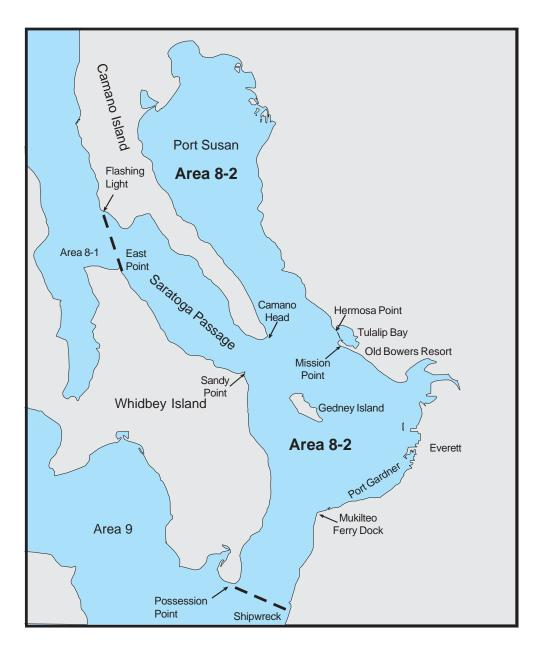
Website: http://www.fish.washington.edu/research/highseas/

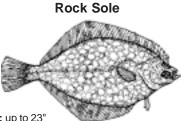
 Scrape off scales from these areas on both sides of the fish and place the scales into a folded piece of paper.

Send to High Seas Salmon Research Program
University of Washington
Box 355020
Seattle, WA 98195-5020

For details call: (206) 543-1101 e-mail: kwmyers@u.washington.edu

Marine Area 8-2 Map





Color: white on one side; other side varies in color

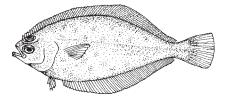
Look for: lateral line arches above the pectoral fin.

Surf Smelt



Size: up to 8"

Color: silver with a stripe along the side. **Look for:** small adipose fin and stripe on the side.



Sanddab

Size: up to 16"

Color: one side is off-white; other side is brown

with mottling.

Look for: left-eyed fish.

Marine Area 8-2 - Port Susan and Port Gardner

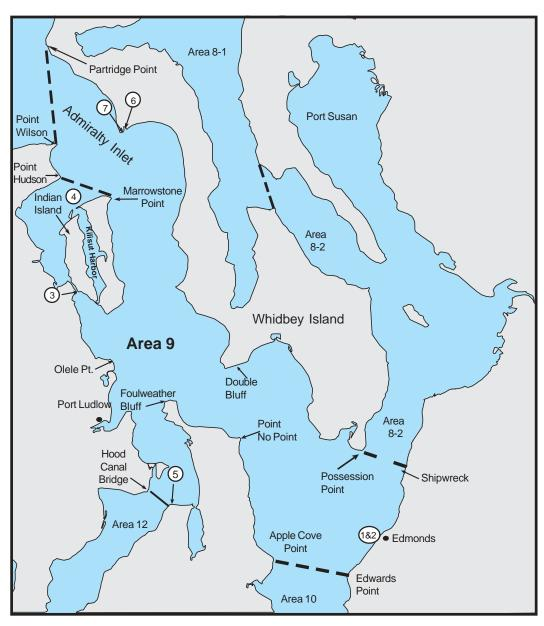
(East of East Point Light-Camano Island Light line (described in Area 8-1) and north of the Possession Point-Shipwreck line.)

SPECIES	SEASON	ADDITIONAL RULES
SALMON - ENTIRE AREA	Aug. 1-Sept. 30	No min. size. Daily limit 4 (combined). No more than 2 COHO and CHUM in total may be retained. Release CHINOOK. See Tulalip Terminal Area Fishery and Tulalip Bay Closure below.
	Oct. 1-Oct. 31	No min. size. Daily limit 2 (combined). Release CHINOOK. See Tulalip Bay Closure below.
	Nov. 1-Nov. 30	CHINOOK - min. size 22". Other SALMON species - no min. size. Daily limit 2 (combined). No more than 1 CHINOOK may be retained. See Tulalip Bay Closure below.
	Feb. 14-Apr. 10	CHINOOK - min. size 22". Other SALMON species - no min. size. Daily limit 1. See Tulalip Bay Closure below.
Tulalip Terminal Area Fishery (see below)	July 4-Sept. 29 Open 12:01 a.m. Friday through 11:59 a.m. Monday of each week.	CHINOOK - min. size 22". Other SALMON species - no min. size. Daily limit 2 (combined). See Tulalip Bay Closure below.
TROUT	Year-round	Catch-and-release except up to 2 hatchery STEELHEAD may be retained.
STURGEON	Year-round	Min size 42". Max. size 60". Daily limit 1.
ALBACORE TUNA, MACKEREL	Year-round	No min. size. No daily limit.
HERRING, SMELT, ANCHOVY, SARDINE AND SAND LANCE	Year-round	No min. size. Daily limit 10 lbs all species combined. All SMELT caught must be kept and count toward the daily limit. For SMELT: Jig gear may be used 7 days a week. Dip nets may be used 8:00 a.m. Fridays through 8:00 a.m. Wednesdays.
PACIFIC HALIBUT	May 8-July 18	No min. size. Daily limit 1.
	Open Thursdays through Mondays ONLY.	
BOTTOMFISH	Daily limit is 15 BOTTOMF	ISH regardless of species, subject to individual limits shown below.
LINGCOD	May 1-June 15	Hook and line season ONLY. Min size 26". Max. size 40". Daily limit 1.
	May 21-June 15	Spearfishing season ONLY. No min. size. Daily limit 1 fish any size. Divers only.
SURFPERCH	Year-round	No min. size. Daily limit 10. No limit for SHINER PERCH.
ROCKFISH	Year-round	No min. size. Daily limit 1. No YELLOWEYE or CANARY rockfish may be retained.
PACIFIC COD, POLLOCK, HAKE, WOLF-EEL, 6-GILL SHARK	CLOSED	
CABEZON	May 1-Nov. 30	No min. size. Daily limit 2.
ALL OTHER BOTTOMFISH	Year-round	No min. size. Daily limit is 15 BOTTOMFISH, regardless of species.
ALL OTHER FISH	Year-round	No min. size. Daily limit 2 of each species. Sculpins not listed in the BOTTOMFISH definition count as 1 species.

Tulalip Bay Closure: Closed to fishing for SALMON east of a line from Mission Point to Hermosa Point.

Tulalip Terminal Area Fishery: Waters adjacent to Tulalip Bay west of a line from Mission Point to Hermosa Point, and within 2000' from shore between the pilings at Old Bower's Resort (on the south) to the fishing boundary marker located approximately 1.4 miles northwest of Hermosa Point (on the north). Same rules as Marine Area 8-2 - ENTIRE AREA, except July 4-Sept. 29 (see above).

Marine Area 9 Map



- (1) Edmonds Public Fishing Pier: Waters inside a line from the boundary marker on the north breakwater to the southernmost marker buoy; then to the northernmost marker buoy; then to the north end of the city of Edmonds public beach CLOSED to fishing for food fish and to the harvest of SHELLFISH except when fishing from the pier.
- (2) Brackett's Landing Shoreline Sanctuary: Bedlands and tidelands owned by the city of Edmonds at Brackett's Landing Shoreline Sanctuary and the water column above them including all of the area known as Edmonds Underwater Park CLOSED to all harvest.
- (3) Port Townsend Ship Canal/Portage Canal: Tidelands on the eastern shore of the canal between Port Townsend Bay and Oak Bay.
- Port Townsend Shrimp District: All waters of Port Townsend Bay south and west of a line from Marrowstone Point to Point Hudson, including Kilisut Harbor.
- 5) Hood Canal Bridge Fishing Pontoon
- (6) Keystone Conservation Area: All waters, bedlands and tidelands from Extreme High Water (EHW) out to 600' offshore of EHW that are located between the jetty at Keystone Harbor and the eastern side of the old military wharf (located east of the jetty) CLOSED to all harvest.
- (7) Admiralty Head Marine Preserve: All waters and bedlands below the Extreme Low Water starting at the extreme low tide line at 48° 9.46'N, 122° 40.88'W at the sign (in Fort Casey State Park), extending 400 yards offshore and northward parallel to the beach for 0.6 nautical miles. CLOSED to all harvest except sea urchins and sea cucumbers.

Marine Area 9 - Admiralty Inlet

(All waters inside and south of the Partridge Point – Point Wilson line, south and west of a line from Possession Point 110° true to shipwreck, north of the Hood Canal Bridge, and north of the Apple Cove Point-Edwards Point line.)

SPECIES	SEASON	ge, and north of the Apple Cove Point-Edwards Point line.) ADDITIONAL RULES
SALMON - ENTIRE AREA	July 16-July 31	No min. size. Daily limit 2 (combined). Release CHINOOK.
Stement Entrace	Aug. 1-Aug. 31	No min. size. Daily limit 4 (combined). No more than 2 COHO may be retained. Release CHINOOK and CHUM.
	Sept. 1-Sept. 30	No min. size. Daily limit 2 (combined). Release CHINOOK and CHUM.
	Oct. 1-Oct. 31	No min. size. Daily limit 2 (combined). Release CHINOOK.
	Nov. 1-Nov. 30	CHINOOK - min. size 22". Other SALMON species - no min. size. Daily limit 2 (combined). No more than 1 CHINOOK may be retained.
	Feb. 1-Apr. 15	CHINOOK - min. size 22". Other SALMON species - no min. size. Daily limit 1.
Hood Canal Bridge Fishing Pontoon (Record "Area 9" on Catch Record Card for SALMON caught from Hood Canal Bridge Fishing Pontoon.)	Year-round	CHINOOK - min. size 22". Other SALMON species - no min. size. Daily limit 2 (combined). No more than 1 CHINOOK may be retained. Release CHINOOK July 1-Aug. 31 and CHUM Aug. 1-Oct. 15.
Edmonds Public Fishing Pier	Year-round	CHINOOK - min. size 22". Other SALMON species - no min. size. Daily limit 2 (combined). No more than 1 CHINOOK may be retained. Release CHUM Aug. 1-Sept. 30.
TROUT	Year-round	Catch-and-release except up to 2 hatchery STEELHEAD may be retained.
STURGEON	Year-round	Min. size 42". Max. size 60". Daily limit 1.
ALBACORE TUNA, MACKEREL	Year-round	No min. size. No daily limit.
HERRING, SMELT, ANCHOVY, SARDINE AND SAND LANCE	Year-round	No min. size. Daily limit 10 lbs species combined. All SMELT caught must be kept and count toward the daily limit. For SMELT: Jig gear may be used 7 days a week. Dipnets may be used 8:00 a.m. Fridays through 8:00 a.m. Wednesdays.
PACIFIC HALIBUT	May 8-July 18	No min. size. Daily limit 1.
	Open Thursdays through Mondays ONLY.	
BOTTOMFISH	Daily limit is 15 BOTTOMF	FISH regardless of species, subject to individual limits shown below.
LINGCOD	May 1-June 15	Hook and line season ONLY. Min size 26". Max. size 40". Daily limit 1.
	May 21-June 15	Spearfishing season ONLY. No min. size. Daily limit 1 fish any size. Divers only.
SURFPERCH	Year-round	No min. size. Daily limit 10. No limit for SHINER PERCH.
ROCKFISH	Year-round	No min. size. Daily limit 1. No YELLOWEYE or CANARY rockfish may be retained.
PACIFIC COD, POLLOCK, HAKE, WOLF-EEL, 6-GILL SHARK	CLOSED	
CABEZON	May 1-Nov. 30	No min. size. Daily limit 2.
ALL OTHER BOTTOMFISH	Year-round	No min. size. Daily limit is 15 BOTTOMFISH, regardless of species.
ALL OTHER FISH	Year-round	No min. size. Daily limit 2 of each species. Sculpins not listed in the BOTTOMFISH definition count as 1 species.

Striped Perch



Size: up to 15"
Color: blue stripes on back.
Look for: bright color pattern.

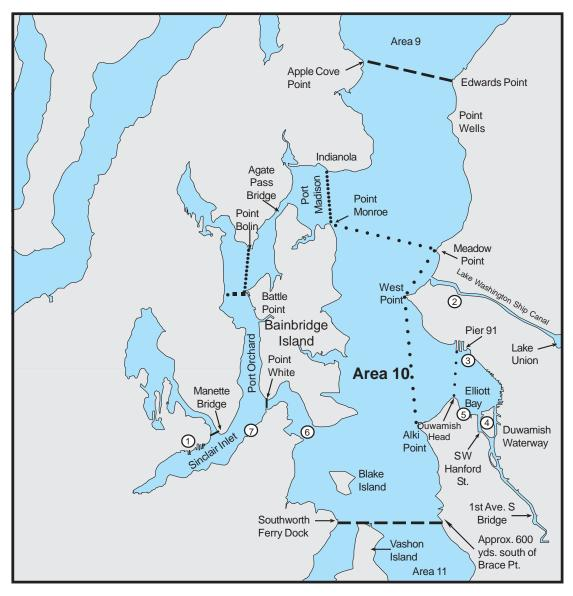
Pile Perch



Size: up to 17" Color: dusky to silvery gray.

Look for: deeply forked tail and dark spot on gill cover.

Marine Area 10 Map



- 1 Puget Sound Naval Shipyard at Bremerton: All waters within 150' of the pier head line CLOSED to fishing for food fish at all times.
- (2) Chittenden Locks Closure: Waters between Chittenden Locks and the Burlington Northern Railroad bridge CLOSED to fishing. It is illegal to fish for FOOD FISH east of a line which is parallel to the Burlington Northern Railroad Bridge and approximately 175' west of the bridge, and which runs through the wooden piling tower structure near the south shore (west of the Chittenden Locks).
- (3) Elliott Bay Public Fishing Pier: Waters within 100 yards of the Elliott Bay Public Fishing Pier CLOSED to fishing for food fish and the harvest of SHELLFISH except when fishing from the pier.
- (4) Duwamish Waterways Special Rules: a) Downstream from the 1st Avenue South Bridge to an east-west line through SW Hanford St. on Harbor Island July 1-Oct. 31 night closure, non-buoyant lure restriction, and unlawful to use forage fish jig gear. b) Waters of the East Duwamish Waterway between a line projected east along the path of SW Hanford Island and a line projected east from the south tip of Harbor Island July 1-Oct. 31 terminal gear restricted to bait suspended above the bottom from a float.
- **Seacrest Pier**
- (6) Orchard Rocks Conservation Area: Waters and bedlands of Rich Passage within a 400 yard radius of Orchard Rocks CLOSED to all harvest. Closure does not affect privately owned fish in net pens and the harvest of clams, oysters and mussels by tideland owners and their families.
- Waterman Pier

See DOH Fish Consumption advisories for Dyes Inlet (Ostrich Bay), Eagle Harbor, King County, Manchester State Park and Sinclair Inlet, page 22.

Marine Area 10 - Seattle/Bremerton Area

(From the Apple Cove Point-Edwards Point to a line projected true east-west through the north tip of Vashon Island)

SPECIES	SEASON	ADDITIONAL RULES
SALMON - ENTIRE AREA	June 16-June 30	Catch-and-release. Open only north of a line from Point Monroe to Meadow Point. SALMON may not be brought on board a vessel.
	July 1-Oct. 31	No min. size. Daily limit 2 (combined). Release CHINOOK. Release CHUM Aug. 1-Sept. 15. See Shilshole Bay, and Elliott Bay closures below. See Inner Elliott Bay Fishery and Sinclair Inlet Fishery below. Duwamish Waterways Special Rules apply (see previous page).
	Nov. 1-Nov. 30	CHINOOK - min. size 22". Other SALMON species - no min. size. Daily limit 2 (combined). No more than 1 CHINOOK may be retained.
	Dec. 16-Feb. 29	CHINOOK - min. size 22". Other SALMON species - no min. size. Daily limit 1. See Agate Pass Closure below .
Inner Elliott Bay Fishery (see below)	July 11-Aug. 17	CHINOOK - min. size 22". Other SALMON species - no min. size. Daily limit 2
(See Below)	Open Fridays, Saturdays and Sundays ONLY.	(combined). Release CHUM Aug. 1-Sept. 15. See Elliott Bay closure below. Duwamish Waterways Special Rules apply (see previous page).
Sinclair Inlet Fishery (see below)	July 1-Sept. 30	CHINOOK - min. size 22". Other SALMON species - no min. size. Daily limit 2 (combined). Release CHUM Aug. 1-Sept. 15.
Elliott Bay Fishing Pier at Terminal 86, Seacrest Pier, Waterman Pier, Bremerton Boardwalk, Illahee State Park Pier	Year-round	CHINOOK - min. size 22". Other SALMON species - no min. size. Daily limit 2 (combined). No more than 1 CHINOOK may be retained. Release CHUM Aug. 1-Sept. 15.
TROUT	Year-round	Catch-and-release except up to 2 hatchery STEELHEAD may be retained.
STURGEON	Year-round	Min. size 42". Max. size 60". Daily limit 1.
ALBACORE TUNA, MACKEREL	Year-round	No min. size. No daily limit.
HERRING, SMELT, ANCHOVY, SARDINE AND SAND LANCE	Year-round	No min. size. Daily limit 10 lbs all species combined. All SMELT caught must be kept and count toward the daily limit. For SMELT: Jig gear may be used 7 days a week. Dipnets may be used 8:00 a.m. Fridays through 8:00 a.m. Wednesdays.
PACIFIC HALIBUT	May 8-July 18	No min. size. Daily limit 1.
	Open Thursdays through Mondays ONLY.	
BOTTOMFISH	Daily limit is 15 BOTTOMF	ISH regardless of species, subject to individual limits shown below.
LINGCOD	May 1-June 15	Hook and line season ONLY. Min size 26". Max. size 40". Daily limit 1.
	May 21-June 15	Spearfishing season ONLY. No min. size. Daily limit 1 fish any size. Divers only.
SURFPERCH	Year-round	No min. size. Daily limit 10. No limit for SHINER PERCH.
ROCKFISH	Year-round	No min. size. Daily limit 1. No YELLOWEYE or CANARY rockfish may be retained.
PACIFIC COD, POLLOCK, HAKE, WOLF-EEL, 6-GILL SHARK	CLOSED	
CABEZON	May 1-Nov. 30	No min. size. Daily limit 2.
ALL OTHER BOTTOMFISH	Year-round	No min. size. Daily limit is 15 BOTTOMFISH, regardless of species.
ALL OTHER FISH	Year-round	No min. size. Daily limit 2 of each species. Sculpins not listed in the BOTTOMFISH definition count as 1 species.

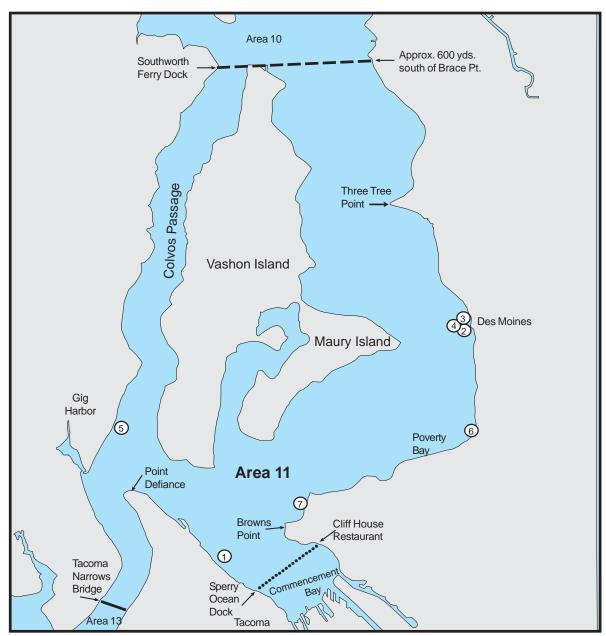
Agate Pass Closure: Waters west of a line from Pt. Monroe to Indianola and east of a line from Pt. Bolin to Battle Pt. - CLOSED to all fishing Jan. 1-Mar. 31.

Shilshole Bay Closure: Waters of Shilshole Bay southeast of a line from Meadow Point to West Point - CLOSED to fishing for SALMON July 1-Aug. 31. Elliott Bay Closure: Waters of Elliott Bay east of a line from West Point to Alki Point, including the Duwamish Waterways upstream to the 1st Avenue South Bridge - CLOSED to fishing for SALMON July 1-Aug. 31, except Inner Elliott Bay Fishery (see above). Marine Area 10 - ENTIRE AREA rules apply at all other times.

Inner Elliott Bay Fishery Area: Waters east of a line from Pier 91 to Duwamish Head. Same rules as Marine Area 10 - ENTIRE AREA except July 1-Aug. 31.

Sinclair Inlet Fishery Area: Waters of Sinclair Inlet and Port Orchard south of the Manette Bridge in Bremerton, south of a line drawn true west from Battle Point, and west of a line drawn true south from Point White. Same rules as Marine Area 10 - ENTIRE AREA except July 1-Sept. 15 (see above).

Marine Area 11 Map



- 1 Les Davis Fishing Pier: Waters within 100 yards of the Les Davis Fishing Pier CLOSED to fishing for food fish and to the harvest of SHELLFISH except when fishing from the pier.
- 2 Des Moines Fishing Pier: Waters within 100 yards of the Des Moines Public Fishing Pier CLOSED to fishing for food fish and to the harvest of SHELLFISH except when fishing from the pier.
- (3) City of Des Moines Park Conservation Area: CLOSED to all harvest.
- 4 South 239th Street Park Conservation Area: CLOSED to all harvest.
- (5) Colvos Passage Marine Preserve: Area enclosed by a line starting at extreme low water 300 ft. SW of the southern boundary of Sunrise County Park, Pierce Co. (latitude 47° 20.9' N) due east 300 ft., then southwesterly paralleling the shoreline for 500 ft., then west to the extreme low water line then northeasterly along extreme low water line to point of origin CLOSED to all harvest except SALMON trolling allowed.
- 6 Redondo Pier
- 7 Dash Pt. Dock

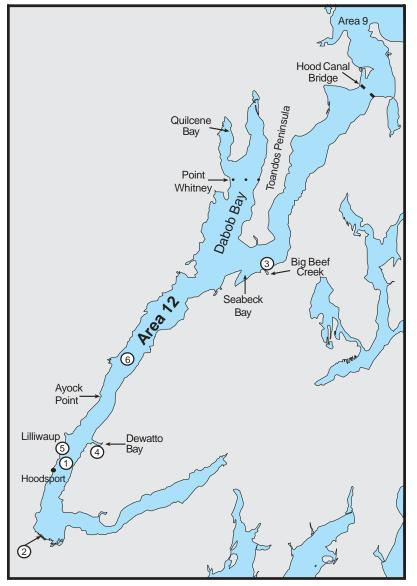
Marine Area 11 - Tacoma-Vashon Island

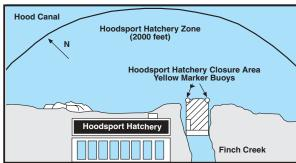
(From the north tip of Vashon Island to the Tacoma Narrows Bridge.)

SPECIES	SEASON	ADDITIONAL RULES
SALMON - ENTIRE AREA	June 1-Oct. 31	CHINOOK - min. size 22". Other SALMON species - no min. size. Daily limit 2 (combined). See Commencement Bay Closure below.
	Nov. 1-Dec. 31	CHINOOK - min. size 22". Other SALMON species - no min. size. Daily limit 2 (combined). No more than 1 CHINOOK may be retained.
	Feb. 14-Apr. 10	CHINOOK - min. size 22". Other SALMON species - no min. size. Daily limit 1.
Dash Point Dock, Les Davis Pier, Des Moines Pier, Redondo Pier, Point Defiance Boathouse Dock	Year-round	CHINOOK - min. size 22". Other SALMON species - no min. size. Daily limit 2 (combined). No more than 1 CHINOOK may be retained.
TROUT	Year-round	Catch-and-release except up to 2 hatchery STEELHEAD may be retained.
STURGEON	Year-round	Min. size 42". Max. size 60". Daily limit 1.
ALBACORE TUNA, MACKEREL	Year-round	No min. size. No daily limit.
HERRING, SMELT, ANCHOVY, SARDINE AND SAND LANCE	Year-round	No min. size. Daily limit 10 lbs all species combined. All SMELT caught must be kept and count toward the daily limit. For SMELT: Jig gear may be used 7 days a week. Dipnets may be used 8:00 a.m. Fridays through 8:00 a.m. Wednesdays.
PACIFIC HALIBUT	May 8-July 18	No min. size. Daily limit 1.
	Open Thursdays through Mondays ONLY.	
BOTTOMFISH	Daily limit is 15 BOTTOMF	ISH regardless of species, subject to individual limits shown below.
LINGCOD	May 1-June 15	Hook and line season ONLY. Min size 26". Max. size 40". Daily limit 1.
	May 21-June 15	Spearfishing season ONLY. No min. size. Daily limit 1 fish any size. Divers only.
SURFPERCH	Year-round	No min. size. Daily limit 10. No limit for SHINER PERCH.
ROCKFISH	Year-round	No min. size. Daily limit 1. No YELLOWEYE or CANARY rockfish may be retained.
PACIFIC COD, POLLOCK, HAKE, WOLF-EEL, 6-GILL SHARK	CLOSED	
CABEZON	May 1-Nov. 30	No min. size. Daily limit 2.
ALL OTHER BOTTOMFISH	Year-round	No min. size. Daily limit is 15 BOTTOMFISH, regardless of species.
ALL OTHER FISH	Year-round	No min. size. Daily limit 2 of each species. Sculpins not listed in the BOTTOMFISH definition count as 1 species.

Commencement Bay Closure: Waters east of a line bearing 215° true (195° 30' magnetic) from the Cliff House Restaurant on north shore (approximate position N 47° 17' 51", W 122° 25' 54") through Sperry Ocean Dock (approximate position N 47° 16' 26", W 122° 27' 22") - CLOSED to fishing for SALMON June 1-July 31. Marine Area 11 - ENTIRE AREA rules apply at all other times. See DOH Fish Consumption Advisory on page 22.

Marine Area 12 Map





Hoodsport Hatchery Zone: Waters within a 2000' arc seaward of the yellow marker buoys at the mouth of Finch Creek OPEN to fishing for SALMON as listed on page 40. Same rules as Marine Area 12 - ENTIRE AREA except July 1-Dec. 31 (see next page).

Hoodsport Hatchery Closure: All waters between 2 yellow buoys at the mouth of Finch Creek and the hatchery weir (walkway); and all waters within the channel created by Finch Creek on exposed tidelands and fishing from any part of the Hoodsport Hatchery structure - CLOSED to fishing year-round.

Hood Canal Shrimp District: All waters of Hood Canal south of the Hood Canal floating bridge.

- (1) Sund Rock Conservation Area: Waters and bedlands enclosed by a line originating at the shore of Hood Canal, at the mouth of Sund Creek (47°26.4' N, 123°7.1' W), then due east to 123°6.9' W, then due south to 47°26' N, then due west until it intersects the beach, then north along the ordinary high water line to the point of origin, including all of the underwater feature known as Sund Rock CLOSED to all harvest except tideland owners and their families may still harvest CLAMS, OYSTERS and MUSSELS from their property.
- (2) Enetai Hatchery Outfall Closure: Waters within 100 yards of the Enetai Hatchery outfall CLOSED year-round to fishing for food fish.
- (3) Big Beef Closure: Waters within 100 feet of the Seabeck Hwy. NW Big Beef Creek Bridge CLOSED to fishing for food fish Aug. 1-Nov. 30.
- (4) West Dewatto (DNR Beach 44A): On the southwest entrance to Dewatto Bay on the east shore of Hood Canal.
- (5) Octopus Hole Conservation Area: Waters and bedlands of Hood Canal from shore to 200 yards due east in an area starting at latitude 47°26'40" N (the first bulkhead south of the sign for Octopus Hole) and extending north 1/3 of a mile to 47°27'01" N are CLOSED to harvest year-round, except within 100 feet of the high water mark.
- (6) Waketickeh Creek Conservation Area: Waters and bedlands from Waketickeh Creek (located 1,000 yards NE of Cummings Pt.) out perpendicular to shore 500 yards then parallel to shore northeast 1700 yards, then back to shore along a line perpendicular to shore, excluding the area within 100 feet of ordinary high water CLOSED to all harvest except that tideland owners and their families may still harvest CLAMS, OYSTERS, and MUSSELS from their property.

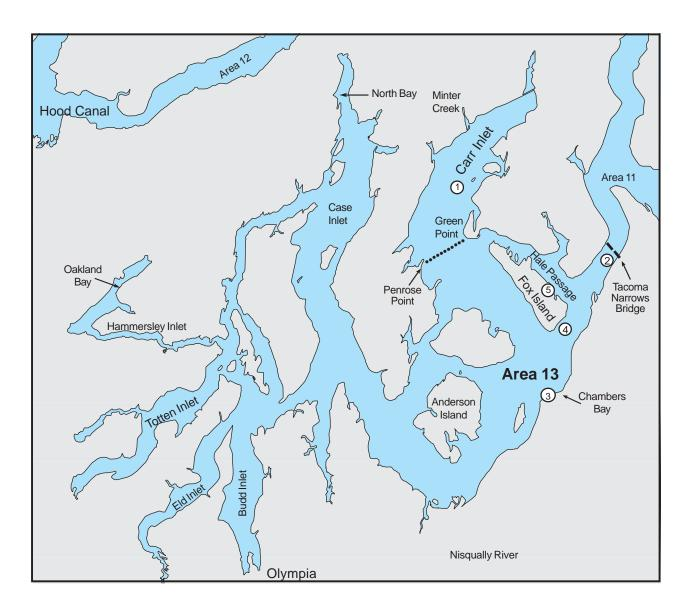
Marine Area 12 - Hood Canal

(All waters south of the Hood Canal Bridge)

SPECIES	SEASON	ADDITIONAL RULES
SALMON South of Ayock Point	July 1-Oct. 15	CHINOOK - min. size 22". Other SALMON species - no min. size. Daily limit 4 (combined). No more than 2 CHINOOK may be retained. Release CHUM.
North of Ayock Point	Sept. 1-Oct. 15	No min. size. Daily limit 4 COHO only. See Quilcene/Dabob Bay Fishery below.
ENTIRE AREA	Oct. 16-Dec. 31	CHINOOK - min. size 22". Other SALMON species - no min. size. Daily limit 4 (combined). No more than 1 CHINOOK may be retained.
	Feb. 14-Apr. 10	CHINOOK - min. size 22". Other SALMON species - no min. size. Daily limit 1.
Hoodsport Hatchery Zone (see previous page)	July 1-Dec. 31	No min. size. Daily limit 4 (combined). No more than 2 CHINOOK over 24" may be retained. Release CHUM July 1-Oct. 15. Night closure.
Quilcene/Dabob Bay Fishery (see below)	Aug. 16-Oct. 15	No min. size. Daily limit 4 COHO only.
Hood Canal Bridge Fishing Pontoon		See listing under Marine Area 9, page 107.
TROUT	Year-round	Catch-and-release except up to 2 hatchery STEELHEAD may be retained.
STURGEON	Year-round	Min. size 42". Max size 60". Daily limit 1.
ALBACORE TUNA, MACKEREL	Year-round	No min. size. No daily limit.
HERRING, SMELT, ANCHOVY, SARDINE AND SAND LANCE	Year-round	No min. size. Daily limit 10 lbs all species combined. ALL SMELT caught must be kep and count toward the daily limit. For SMELT: Jig gear may be used 7 days a week. Dipnets may be used 8:00 a.m. Fridays through 8:00 a.m. Wednesdays.
PACIFIC HALIBUT	May 8-July 18 Open Thursdays through Mondays ONLY.	No min. size. Daily limit 1.
BOTTOMFISH	Daily limit is 15 BOTTOMF	ISH regardless of species, subject to individual limits shown below.
LINGCOD	May 1-June 15	Hook and line season ONLY. Min size 26". Max. size 40". Daily limit 1.
	May 21-June 15	Spearfishing season ONLY. No min. size. Daily limit 1 fish any size. Divers only.
SURFPERCH	Year-round	No min. size. Daily limit 10. No limit for SHINER PERCH.
ROCKFISH	Year-round	No min. size. Daily limit 1. No YELLOWEYE or CANARY rockfish may be retained.
PACIFIC COD, POLLOCK, HAKE, WOLF-EEL, 6-GILL SHARK	CLOSED	
CABEZON	May 1-Nov. 30	No min. size. Daily limit 2.
ALL OTHER BOTTOMFISH	Year-round	No min. size. Daily limit is 15 BOTTOMFISH, regardless of species.
ALL OTHER FISH	Year-round	No min. size. Daily limit 2 of each species. Sculpins not listed in the BOTTOMFISH definition count as 1 species.

Quilcene/Dabob Bay Salmon Fishery Area: Waters north of a true east line from Point Whitney to the Toandos Peninsula. Same rules as Marine Area 12 - ENTIRE AREA, except open Aug. 16-Oct. 15, no min. size, daily limit 4 COHO only.

Marine Area 13 Map

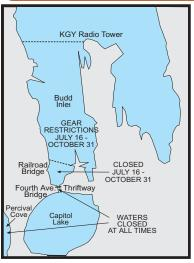


- (1) Carr Inlet Shrimp District: Waters of Carr Inlet north of a line projected from Penrose Point to Green Point CLOSED to fishing for SHRIMP year-round.
- 2 Titlow Beach Marine Preserve: All waters due west from the southern end of the Tacoma Outboard Association building near the boat launch ramp to the outer harbor line, then south following the outer harbor line to a line due west from the old ferry landing dock at the 6th Ave. extention then following the line to the high water line then to the point of origin CLOSED to the harvesting of FISH, SHELLFISH, and WILDLIFE, except SALMON fishing, using lures only, is permitted from shore or non-motorized craft.
- (3) Saltar's Point Conservation Area: Tidelands owned by the town of Steilacoom at Saltar's Point Beach located between Montgomery Street and Martin Street, and the water column above these tidelands CLOSED to all harvest.
- 4 Fox Island Public Fishing Pier
- (5) Zee's Reef Marine Preserve: Waters and bedlands beginning at the extreme low water line on the northeast side of Fox Island at 47°14.56' N, 122°35.98' N, then 0.5 nautical mile northwesterly along the externe low water line to 47°14.96' N, 122°36.37' W, then northeast to the 85' contour line, southeast along 85' contour, then southeast along the 85' depth contour to a point on a due northeast-southwest line through the point of origin then southwest to the point of origin-CLOSED to all harvest except for fly fishing for SALMON allowed.

Marine Area 13 - South Puget Sound

(All waters south of Tacoma Narrows Bridge)

SPECIES	SEASON	ADDITIONAL RULES
SALMON	May 1-May 31	CHINOOK - min. size 22". Other SALMON species - no min. size. Daily limit 2 (combined). No more than 1 CHINOOK may be retained. See Carr Inlet Closures below.
	July 1-Oct. 31	CHINOOK - min. size 22". Other SALMON species - no min. size. Daily limit 2 (combined). Release wild COHO. See Carr Inlet and Budd Inlet closures below.
	Nov. 1-Dec. 31	CHINOOK - min. size 22". Other SALMON species - no min. size. Daily limit 2 (combined). No more than 1 CHINOOK may be retained.
	Jan. 1-Apr. 30	CHINOOK - min. size 22". Other SALMON species - no min. size. Daily limit 1. See Carl Inlet Closures below.
Fox Island Public Fishing Pier	Year-round	CHINOOK - min. size 22". Other SALMON species - no min. size. Daily limit 2 (combined). No more than 1 CHINOOK may be retained. Release wild COHO July 1-Oct. 31.
TROUT	Year-round	Catch-and-release except up to 2 hatchery STEELHEAD may be retained.
STURGEON	Year-round	MIn. size 42". Max. size 60". Daily limit 1.
ALBACORE TUNA, MACKEREL	Year-round	No min. size. No daily limit.
HERRING, SMELT, ANCHOVY, SARDINE AND SAND LANCE	Year-round	No min. size. Daily limit 10 lbs all species combined. All SMELT caught must be kept and count toward the daily limit. For SMELT: Jig gear may be used 7 days a week. Dipnets may be used 8:00 a.m. Fridays through 8:00 a.m. Wednesdays.
PACIFIC HALIBUT	May 8-July 18	No min. size. Daily limit 1.
	Open Thursdays through Mondays ONLY.	
BOTTOMFISH	Daily limit is 15 BOTTOMF	FISH regardless of species, subject to individual limits shown below.
LINGCOD	May 1-June 15	Hook and line season ONLY. Min size 26". Max. size 40". Daily limit 1.
	May 21-June 15	Spearfishing season ONLY. No min. size. Daily limit 1 fish any size. Divers only.
SURFPERCH	Year-round	No min. size. Daily limit 10. No limit for SHINER PERCH.
ROCKFISH	Year-round	No min. size. Daily limit 1. No YELLOWEYE or CANARY rockfish may be retained.
PACIFIC COD, POLLOCK, HAKE, WOLF-EEL, 6-GILL SHARK	CLOSED	
CABEZON	May 1-Nov. 30	No min. size. Daily limit 2.
ALL OTHER BOTTOMFISH	Year-round	No min. size. Daily limit is 15 BOTTOMFISH, regardless of species.
ALL OTHER FISH	Year-round	No min. size. Daily limit 2 of each species. Sculpins not listed in the BOTTOMFISH definition count as 1 species.

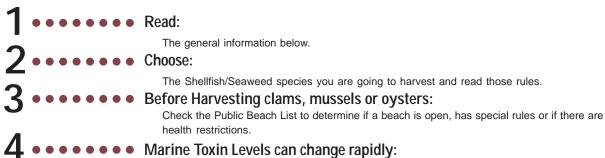


Carr Inlet Closures: Waters north of a line from Penrose Point to Green Point - CLOSED to fishing for SALMON April 16-July 31, except open only to fly fishing for hatchery COHO July 1-July 31. Daily limit 2. Release wild COHO. Waters at Minter Creek mouth within 1,000' of outer oyster stakes continue CLOSED to fishing for SALMON July 1-Sept. 30.

Budd Inlet Closure: Waters of Budd Inlet at Olympia south of the Fourth Ave. Bridge are CLOSED year-round; and all contiguous waters between the Fourth Ave. Bridge and a line from the northwest corner of the Thriftway Market building to a point 100 yards north of the railroad bridge located on the western side of the inlet - CLOSED to fishing for SALMON and BOTTOMFISH July 16-Oct. 31.

Waters of Budd Inlet south of a line projected true west from the KGY Radio Station Tower to the western shore of the inlet and north of a line from the northwest corner of the Thriftway Market building to a point 100 yards north of the railroad bridge located on the western side of the inlet, night closure and non-buoyant lure restriction in effect July 16-Oct. 31.

Shellfish/Seaweed Rules



Contact the Department of Health Marine Biotoxin Hotline 1-800-562-5632 or check the Internet www.doh.wa.gov/ehp/sf/biotoxin.htm. Do not harvest in any area listed as closed on the Biotoxin Hotline, also avoid taking other shellfish which eat clams (such as moon snails or hairy tritons).

NOTE: Emergency rules may occur throughout the year and will supersede the rules contained in this pamphlet. Changes can be found by contacting the WDFW Fishing Hotline, the Shellfish Rule Change Hotline, statewide customer service, and are also available on the WDFW website. (See contact information on page 5.)

Safe Handling **Practices**

- · Water color does not indicate shellfish safetv.
- · Rinse your catch in salt (not fresh) water. Quickly cool your catch on ice or in a refrigerator and cook as soon as possible.
- · Wash all seaweed before eating.
- Cook shellfish adequately before eating. This does not destroy biotoxins, but can help prevent illness caused by naturally occurring bacteria or bacteria caused by
- Cooking, rinsing, or freezing does not destroy biotoxins. CRAB can also concentrate biotoxins in their internal organs. Clean crabs before cooking. Eat only the meat. Eating shellfish with high concentrations of biotoxins may cause illness or death!

Shellfish Enhancement

Some beaches have increased harvest opportunity as a result of WDFW enhancement activities. If a beach is open for CLAMS, MUSSELS or OYSTERS, harvest is encouraged within these areas, which are marked with signs attached to yellow posts (see Intertidal Enhancement below Beach List on page 121).

Possession Limit

One daily limit in fresh form. Additional shellfish may be possessed in frozen or processed form.

Marine Toxins & **Pollution**

SHELLFISH or SEAWEED may be contaminated from exposure to bacteria. biotoxins, viruses, or chemicals. Consumption of contaminated SHELLFISH or SEAWEED can pose a health risk to humans. Two potential biotoxins are Paralytic Shellfish Poisoning (PSP) also called "red tide" and Amnesic Shellfish Poisoning (ASP). PSP becomes a problem when clams, oysters, scallops, mussels, or other shellfish consume and concentrate a microscopic algae which contains a potentially lethal biotoxin. Symptoms include numbness of the tongue and lips and tingling in the extremities and fingertips. This may be followed by loss of muscular control and difficulty in breathing. Amnesic Shellfish Poisoning (ASP) results when shellfish concentrate a different biotoxin called domoic acid. Symptoms of ASP include abdominal cramps, diarrhea, vomiting, disorientation, dizziness, and memory loss. If any of these symptoms occur after eating shellfish, get immediate medical attention. See DOH advisory, page 22.

icense

A Shellfish/Seaweed License is required for all SHELLFISH (except crawfish) and SEAWEED harvest and must be displayed on the outside of clothing during shellfish harvest and transport. A license is not required for unclassified marine invertebrates even though daily limits exist. A catch record card is required to fish for Dungeness crab. (See License Requirements, pages 10-11). Everyone claiming catch must actively participate in the harvesting unless they possess a designated harvester card.

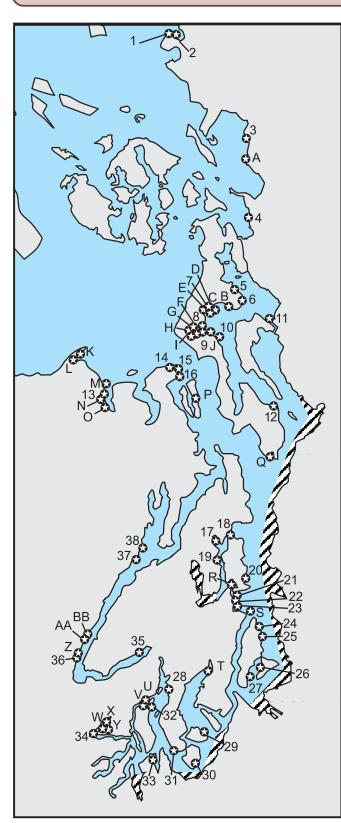
Tideland Ownership

Most Puget Sound, Hood Canal, Grays Harbor and Willapa Bay beaches are privately owned. SHELLFISH/SEAWEED may not be taken from private beaches without the owner's or lessee's permission. When harvesting from public beaches, remain within the public beach boundaries. Private tideland owners and lessees, and members of their immediate family (grandparents, parents, spouse, siblings, children, and grandchildren) are exempt from personal use daily limits and shellfish licenses when taking CLAMS, OYSTERS, and MUSSELS harvested for their own personal use from their own tidelands. Daily limits apply for all other shellfish, all other people, and all other beaches. Everyone harvesting shellfish in excess of the daily limit for presumed commercial purposes needs a shellfish certification from the Department of Health (see RCW 69.30.010(8)). Tideland owners should contact Fish and Wildlife Enforcement or the Department of Health for specific rules.

For all Shellfish Species, see Marine Area maps for closures pertaining to the following areas: San Juan Islands Marine Preserve (Area 7); Edmonds Public Fishing Pier, Brackett's Landing Shoreline Sanctuary, Keystone Conservation Area, and Admiralty Head Marine Preserve (Area 9); Elliot Bay Public Fishing Pier, Orchard Rocks Conservation Area, and Eagle Harbor (Area 10); Des Moines Fishing Pier, Les Davis Fishing Pier, Colvos Passage Marine Preserve, City of Des Moines Park, and South 239th Street Park (Area 11); Sund Rock Conservation Area, Waketickeh Creek Conservation Area and Octopus Hole Conservation Area (Area 12); and Saltar's Point Conservation Area, Titlow Beach Marine Preserve and Zees Reef Marine Preserve (Area 13).

Health Restrictions/Clams, Oysters and Mussels

Before harvesting shellfish check the PSP hotline (1-800-562-5632), on the internet http://www.doh.wa.gov/ehp/sf/biotoxin.htm/ or with the Department of Health at (360) 236-3350. If you need further assistance, contact the county health department.



The Department of Health (DOH) has harvest advisories on the following beaches. An advisory is placed on beaches that MAY be subject to periodic contamination from pollution sources or intersect polluted areas. Check the DOH website for details or contact the county health department prior to harvesting these beaches.

- arrabee State Park (north end)
- WINAS Crescent Harbor
- WINAS-Maylor Point E (North End)
- Oak Harbor County Park
- WINAS-Maylor Pt W (inside Oak Harbor)
- East San de Fuca
- San de Fuca West Penn Cove (N Penn Cove)
- Madrona (Penn Cove)
- Long Point
- Dungeness National Wildlife Refuge
- Cline Spit
- DNR-411A North Sequim Bay State Park
- I. J. K. L. M. N. O. P. Q. R. S. T. U. V. Sequim Bay State Park Mystery Bay State Park
- Scatchet Head
- Point White
- Blake Island State Park (east side)
- DNR-34
- Jarrell Cove
- North Chapman Cove
- Northeast Chapman Cove Southeast Chapman Cove
- North Hoodsport Hatchery
- South Lilliwaup
- Lilliwaup State Park

DNR 426 (not shown) west of Port Angeles on the Strait of Juan de

These areas and all beaches in the following list are CLOSED by the Department of Health:

On the Strait of Juan de Fuca - Port Angeles Harbor and Port Angeles Coast Guard. All beaches within the (cross-hatched) areas.

All beaches around ferry docks.

- Semiahmoo County Park
- Semiahmoo Marina
- Chuckanut Bay- NE section
- Bay View State Park
- DNR-144 (Sleeper)
- DNR-142 (Strawberry Pt.)
- Oak Harbor Beach Park
- Monroe Landing (Penn Cove Park)
- Coupeville
- 10 Harrington Lagoon
- West Pass Access
- 12 Sunrise Beach (Langley Seawall)
- 13 Pitship Point
- 14 North Beach County Park
- 15 South Point Wilson
- 16 North Point Hudson
- 17 Liberty Bay
- 18 Suquamish (Old Man House)
- 19 Brownsville (northside)

- 20 Eagle Harbor
- 21 Fort Ward State Park
- 22 Manchester State Park
- 23 Little Clam Bay
- 24 DNR-85
- 25 Unnamed
- 26 Dockton County Park
- 27 DNR-79
- 28 DNR-18
- 29 McNeil Island
- 30 South Oro Bay
- 31 Taylor Bay
- South Dougall Point
- 33 Woodard Bay
- Walker County Park
- 35 Belfair State Park
- 36 Hoodsport
- 37 Pleasant Harbor State Park
- 38 Dosewallips SP (south end)

Public Beach List - Special Rules

The following pages list public beaches with special rules because of resource needs and/or restrictions on harvest due to health concerns. If a beach is not listed, it is open for recreational harvest year-round unless closed by emergency rule or marine toxins/PSP levels. Not all public beaches have been evaluated by the State Department of Health, so the health risk of an unlisted beach may not be known. If you have questions about safety on any beach, call the local county health department or the State Health Department at (360) 236-3350. In addition, local health departments may have posted beaches within their jurisdiction that are not listed here - look for warning signs. See Marine Area maps for beach locations, marine preserves and conservation areas.

Specific Closures

For all Shellfish Species, see Marine Area maps for closures pertaining to the following areas: San Juan Islands Marine Preserve (Area 7); Edmonds Public Fishing Pier, Brackett's Landing Shoreline Sanctuary, Keystone Conservation Area, and Admiralty Head Marine Preserve (Area 9); Elliott Bay Public Fishing Pier and Orchard Rocks Conservation Area; Des Moines Fishing Pier, Les Davis Fishing Pier, Colvos Passage Marine Preserve, City of Des Moines Park, and South 239th Street Park (Area 11); Sund Rock Conservation Area, Waketickeh Creek Conservation Area and Octopus Hole Conservation Area (Area 12); and Saltar's Point Conservation Area, Titlow Beach Marine Preserve and Zees Reef Marine Preserve (Area 13).

DEAGUNAME	CLAM/MUSSEL		ADDITIONAL DILLEG	
BEACH NAME	SEASON	SEASON	ADDITIONAL RULES	
Ala Spit	CLOSED	0.00=5		
Brown Point (DNR 57-B)	Jan. 1-Apr. 15	CLOSED		
Cama Beach State Park	CLOSED	CLOSED		
Camano Island State Park	CLOSED			
Cline Spit	CLOSED			
Cutts Island State Park	Jan. 1-June 15			
Dabob Bay	All state-owned tidelands in Dabob Bay north of a line drawn from Camp Harmony to Lindsay's Beach are			
			the entire year except as follows: State-owned tidelands from a row of tires	
			nately 2,000' to a second row of tires and state-owned tidelands beginning	
	approximately 3/4	4 mile north of Ca	mp Harmony extending approximately 1,200' north; state-owned tidelands from	
			tely north of the community of Lindsay's Beach north to a line immediately	
	north of Broadsp	it (identified by ma	arkers and signs) are open year-round. Boat access only.	
Dosewallips State Park	Mar. 1-May 31	Mar. 1-Dec. 31	Open only in area defined by boundary markers and posted signs.	
Duckabush	Mar. 1-Dec. 31	Mar. 1-Dec. 31	All state-owned tidelands on the west shore of Hood Canal from Quatsap	
			Point to the south end of the Duckabush River flats.	
Dungeness Spit and National	May 15-Sept. 30			
Wildlife Refuge Tidelands				
Eagle Creek	June 1-July 15	Year-round		
Fort Flagler State Park	Apr. 1-May 15		Including that portion of the spit west of the Park boundary (Rat	
			Island).	
Freeland County Park	Jan. 1-June 30			
Frye Cove County Park	Jan. 1-May 31			
Garrison Bay/British Camp		All tidelands of Guss Island, and all state and federally owned tidelands at British Camp (San Juan County)		
	between the National Park Service dinghy dock and the southern park boundary, are closed to clam harvest			
	,	ands north of the	dinghy dock to Bell Point are open year-round.	
Gertrude Island	CLOSED		All tidelands closed entire year.	
Hope Island State Park	Apr. 1-Apr. 30		Located in South Puget Sound.	
Illahee State Park	CLOSED	May 1-June 30		
Kayak Point County Park	CLOSED		Open to harvest of mussels all year.	
Kitsap Memorial State Park	May 15-June 15	May 15-July 15		
Kopachuck State Park	June 1-July 31	Mar. 1-July 31		
Mukilteo State Park	CLOSED			
Mystery Bay State Park	Oct. 1-Apr. 30	Oct. 1-Apr. 30	Health closure May 1-Sept. 30. See previous page.	
Nahcotta Tidelands	CLOSED	Year-round	Open only in the area defined by boundary markers and posted signs.	
North Bay	All state-owned tidelands in North Bay (Case Inlet) north of a line drawn southwest from Rocky Point to the			
	north end of Rea	ch Island then du	e west to the mainland are closed to the harvest of clams and oysters year-	
	round except state-owned tidelands on the east side of North Bay north of the power transmission line and			
	south of the pow	er transmission lin	nes 1600 ft. are open year-round.	
Oak Bay County Park	June 1-June 15			
Oyster Reserves,	State-owned oyst	ter reserves are o	closed to the harvest of clams and oysters except - Case Inlet: State-	
state-owned			of North Bay north of the power transmission lines and south 1600 feet from	
			re open. Oakland Bay: State-owned tidelands on the north and northeast	
	,		between state markers are open to clam and oyster harvest year-round.	
	Willapa Bay: Diamond Point on the northwest side of Long Island between reserve monuments 39-41, and			
	Pinnacle Rock on the southwest side of Long Island between reserve monuments 58-59 are open year-round to			
	clams and oyste		de of Long Island between reserve monuments 30-33 are open year-round to	

Public Beach List - Special Rules

BEACH NAME	CLAM/MUSSEL SEASON	OYSTER SEASON	ADDITIONAL RULES
Pacific Ocean beaches	Nov. 1-Mar. 31	Nov. 1-Mar. 31	Closed Apr. 1-Oct. 31 (unless listed otherwise) because of PSP
			(except razor clams).
Penrose Point State Park	Apr. 1-Apr. 30	Apr. 1-Apr. 30	
Pitt Island	CLOSED		All tidelands closed entire year.
Point Whitney Lagoon	May 1-May 15	Year-round	
Point Whitney Tidelands	Apr. 1-Apr. 30	Year-round	Excluding Point Whitney Lagoon.
Port Townsend Ship Canal/ Portage Canal	Jan. 1-Apr. 30		See Marine Area 9 map, page 106.
Potlatch DNR Tidelands	CLOSED		
Potlatch East	CLOSED	Apr. 1-June 30	
Potlatch State Park	CLOSED	Apr. 1-June 30	
Purdy Spit County Park	CLOSED		Southern shore of the spit, from the boat ramp east to the bridge is closed.
Quilcene Bay WDFW	Apr. 1-Dec. 31	Apr. 1-Dec. 31	All state-owned tidelands in Quilcene Bay north of a line drawn from the
Tidelands			Quilcene Boat Haven to Fisherman's Point are closed, except those state
			owned tidelands on the west side of the bay, north of the Quilcene Boat Haven are open Apr. 1- Dec. 31. Open from official sunrise to official sunset.
			Clam min. size 1-1/4".
Rendsland Creek	Jan. 1-May 31	Year-round	Old 11 111111. 5126 1-1/4 .
Scenic Beach State Park	Apr. 16-June 15	Apr. 16-July 30	
Seguim Bay State Park	May 1-June 15		Health closure Sept. 1-Sept. 15 from the wooden bulkhead south
, ,	,		of the boat launch south to the park boundary. See ** below.
Shine Tidelands State Park	Jan. 1-May 15		
Skagit Bay	Year-round		East of a line from Browns Point to Swinomish Slough entrance: Bonus limit:
			20 lbs. of eastern softshell clams in the shell in addition to regular hardshell/
Courtle to discrete to to a	OL OOFD	Va an named	softshell clam limit. (Health restriction at Jensen access.)
South Indian Island County Park	CLOSED	Year-round	And adjacent tidelands.
Spencer Spit State Park	Mar. 1-July 31		No natural production of oysters.
Triton Cove Tidelands	July 15-Sept. 15	Year-round	no natural production of dysters.
Triton Cove State Park	Apr. 1-June 30	Apr. 1-June 30	
Twanoh State Park	CLOSED	Year-round	
West Dewatto (DNR 44A)	Jan. 1-May 31	Year-round	See Marine Area 12 map, page 114.
Willapa Bay	Year-round	Year-round	Bonus limit: 24 cockles in addition to the regular hardshell/softshell clam limit.
			See Oyster Reserves, state-owned and Nahcotta Tidelands.
WINAS-Maylor Point - East			access. Contact John Phillips, Naval Air Station (360) 257-8873 or
Walfa Bassasifu Otata B			access requirements.
Wolfe Property State Park	Jan. 1-May 15	Jan. 1-May 15	From 7 Sisters Rd. north to the spit connecting Hood Head to the mainland.

^{**} State Department of Health may recommend periods of no harvest of CLAMS, OYSTERS and MUSSELS due to pollution—contact the local health department in the county in which the beach is located or the Department of Health at (360) 236-3350 before harvesting.

Intertidal Shellfish Enhancement Program



WDFW shellfish program has planted several public beaches with oysters, clams and geoducks to increase harvest opportunity. The planted areas are identified on the beach by yellow colored fiberglass posts bearing signs as pictured at the left. When the beach is open, harvest is encouraged within the areas marked by these posts. The following planted beaches should provide good opportunity for the listed shellfish:

DNR 24 - Oysters DNR 44A West Dewatto - Oysters Eagle Creek - Oysters Freeland CP - Clams Frye Cove CP - Oysters Illahee SP - Oysters Kopachuck SP - Oysters/Geoducks Mystery Bay SP - Oysters North Bay Reserves East - Oysters Penn Cove Tidelands - Oysters Penrose SP - Oysters Point Whitney Lagoon - Clams Point Whitney Tidelands - Clams Potlatch SP - Oysters Potlatch East SP - Oysters Rendsland Creek - Oysters Sequim Bay SP - Oysters/Geoducks Shine Tidelands SP - Clams/Geoducks Tolmie SP - Oysters/Geoducks Twanoh SP - Oysters Wolfe Property SP - Oysters

Common Intertidal Shellfish

Pacific Razor Clam

Siligua patula

Grows to 6"; fragile, thin elongated shells are covered with shiny, tan laquer-like skin coating the shell. Found only on Pacific coastal beaches.

OCEAN RAZOR CLAM BEACH DESCRIPTIONS

Long Beach: from North Head to Leadbetter Point (includes Seaview, Cranberry, Klipsan, Ocean Park and Oysterville).

Twin Harbors: Cape Shoalwater to the Grays Harbor South Jetty (includes North Cove, Grayland, and Westport).

Copalis: Grays Harbor North Jetty to the Copalis River (includes Ocean Shores, Oyhut, Ocean City, and Copalis).

Mocrocks: Copalis River to the southern boundary of the Quinault Indian Nation (includes Iron Springs, Roosevelt, Pacific Beach, and Moclips).

Kalaloch: Olympic National Park South Beach Campground to Brown's Point (just south of Olympic National Park Beach Trail #3).

PERMANENT RAZOR CLAM RESERVE CLOSURES

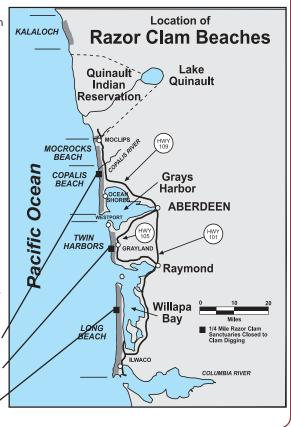
(Areas marked with posts and signs)

Razor clam sanctuaries (Reserves) are 1/4 mile sections of coastal ocean beaches located on three beach areas that are used to assist in the management of the razor clam resource. The three areas are marked with metal posts and are signed to designate a "no digging" area. The three areas are:

Copalis Beach - from a point 4/10 of a mile south of the Ocean City approach (2nd Ave.) and extending south for 1/4 mile.

Twin Harbors Reserve - from the middle of the County Line Road approach south for 1/4 mile

Long Beach Reserve - beginning 2.7 miles north of the Oysterville approach and extending north for 1/4 mile.

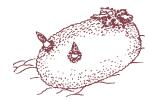


Selected Unclassified Marine Invertebrates



Moon Snail

The Moon Snail inhabits clean sandy beaches protected from heavy surf, and fairly protected beaches where the sand is mixed with mud, from intertidal to deep water. It is one the the largest snails on our coast. Its light brown shell is about 4 3/4" in height and made up almost entirely of one great whorl.



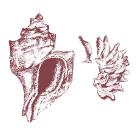
Sea Lemon Nudibranch

Common in the low intertidal zone on moist rocks, in tidepools, and on pilings. This is one of the largest and most conspicuous nudibranchs, usually 2 1/2" long. Sea Lemons are bright yellow or orange in color with black, peppery dots. They have horn-like antennae at the front end and feathery gills near the rear end.



Opalescent Nudibranch

Found in a variety of habitats; on rocky shores among seaweeds, in eelgrass beds, dock pilings, mud flats, and in kelp. This beautiful nudibranch is white with orange or red streaks, and a blue line, like a neon light, decorates each side. Generally about 1 1/2" long.



Oyster Drill Snail and Egg Case

The shell is about 1 1/2" with ornate ridges commonly attached to clam and oyster shells. Egg cases are yellow to reddish. A voracious predator of marine bivalves. Do <u>not</u> transport from one beach to another.


Common Intertidal Shellfish

These four species have a 1 1/2" minimum size limit, unless otherwise noted on the public beach list.



Manila littleneck clam Tapes philippinarum

Native littleneck clam Protothaca staminea



Cockle clam
Clinocardium nuttallii



Butter clam Saxidomus giganteus

Average size is 1-2", up to 2 1/2". Oblong shell has concentric and radiating lines. May have colored, patterned shells. Siphon tips are split. Found to 4" below surface.

Average size is 1-2", up to 2 1/2". Rounded shell has concentric and radiating lines. Found 6-10" below surface.

Prominent, evenly-spaced ridges which fan out from the hinge. Mottled, light brown. Can grow to 5". Found just below surface.

Average size is 3-4", up to 6". Shells are usually chalky-white with no radiating ridges. The siphon can be pulled into its shell. Usually found 12-18" below surface.

(Not to scale)



Horse clam
Tresus capax (shown)
Tresus nuttallii (not shown)

below surface.

leather-like flap on the tip. Found 1-2 feet

n) shown)

Large, can be up to 8". Shell is chalky-white with yellow-brown patches of "skin". The siphon can't be pulled into shell and has a

(Eastern) Softshell clam Mya arenaria

Can grow to 6". Shells are soft, chalky-white with a rough irregular surface. Shell is rounded at the foot end, pointed at the siphon end. Found to 18" below surface.


Heavy, oblong shell, rounded at one end. Appears cut-off at the other. The siphon can't be retracted. Found 2-3 feet below surface. Can weigh up to 10 lbs.

Geoduck clam

Panopea abrupta



Irregular, chalky-white shell. Often found in groups attached to one another or a solid object.



Mussel
Mytilus trossulus (shown)
Mytilus galloprovincialis (not shown)

Grows to 3-6". Oblong, blue-black or brown shells. Attaches to solid objects by fine threads.

Shellfish/Seaweed Species Rules

	SPECIES	SEASON	ADDITIONAL RULES
ABALONE			
ALL AREAS	PINTO	CLOSED	Surveys show a continued decline in numbers of all size abalone. The closure is necessary to allow regeneration of stocks.
Clams can be dug by h	nand or hand-operated fo	rk, pick, rake, or	Call Marine Biotoxins Hotline before harvesting: 1-800-562-5632. shovel. Each digger must use a separate container. Digging equipment may belease push any undersized clams into the refilled hole.
SALTWATER PUBLIC BEACHES	GEODUCKS	Year-round except as noted on the	No min. size. Daily limit first 3 dug. Do not attempt to capture a geoduck by thrusting any instrument through its neck. It is unlawful to possess only the neck of a geoduck.
SALTWATER PUBLIC BEACHES PUBLIC BEACHES	HORSE CLAMS ALL SPECIES	Beach List	No min. size. Daily limit first 7 dug. Daily limit 40 clams OR 10 lbs. in the shell, whichever comes first, all species combined. For species with a minimum size, measure across longest distance of shell.
	NATIVE LITTLENECK MANILAS BUTTERS COCKLES EASTERN SOFTSHELLS		Min. size 1 1/2". Min. size 1 1/2". Min. size 1 1/2". Min. size 1 1/2". No min. size. Must be retained regardless of size or condition.
	MACOMAS ALL OTHER NATIVE MARINE CLAMS	,	No min. size. No min. size.
ALL FRESH WATER AREAS	Bonus limits: See Willa	apa Bay and Ska CLOSED	ngit Bay on Beach List, page 121.
RAZOR CLAM	S		
COASTAL BEACHES	ALL SPECIES	TO BE ANNOUNCED	No min. size. Daily limit first 15 dug regardless of size or condition. Each limit must be in a separate container.
 May only be taken by 	v hand, hand-operated sl	hovel or tube wi	th a minimum outside diameter of A" (A" v 2" if elliptical)
 All clams dug are pa It is illegal to drive all extreme upper limit of The person with a 	irt of digger's limit - you r ny vehicle, land an airpla of the hard sand area). F a disability for whom	may not return and ne, or lead or ri Pressure from we razor clams are	th a minimum outside diameter of 4" (4" x 3" if elliptical). ny razor clams to the beach or water. de a horse on razor clam beds (westerly of a line 150 feet waterward of the eight of vehicles and digging action of horses' hooves cause clam mortality. e being dug must be in line of sight of the designated harvester or d the person with a disability must be licensed.
 All clams dug are pa It is illegal to drive a extreme upper limit o The person with a within 1/4 mile of 	irt of digger's limit - you r ny vehicle, land an airpla of the hard sand area). F a disability for whom	may not return an ane, or lead or ri Pressure from we razor clams aru the digger an	ny razor clams to the beach or water. de a horse on razor clam beds (westerly of a line 150 feet waterward of the eight of vehicles and digging action of horses' hooves cause clam mortality. e being dug must be in line of sight of the designated harvester or d the person with a disability must be licensed.
 All clams dug are pa It is illegal to drive a extreme upper limit o The person with a within 1/4 mile of 	nt of digger's limit - you r ny vehicle, land an airpla of the hard sand area). F a disability for whom the digging site. Both	may not return an ane, or lead or ri Pressure from we razor clams aru the digger an	ny razor clams to the beach or water. de a horse on razor clam beds (westerly of a line 150 feet waterward of the eight of vehicles and digging action of horses' hooves cause clam mortality. e being dug must be in line of sight of the designated harvester or d the person with a disability must be licensed.
 All clams dug are pa It is illegal to drive an extreme upper limit of The person with a within 1/4 mile of CRAB See followin 	nt of digger's limit - you r ny vehicle, land an airpla of the hard sand area). F a disability for whom the digging site. Both	may not return an ane, or lead or ri Pressure from we razor clams aru the digger an	ny razor clams to the beach or water. de a horse on razor clam beds (westerly of a line 150 feet waterward of the eight of vehicles and digging action of horses' hooves cause clam mortality. e being dug must be in line of sight of the designated harvester or d the person with a disability must be licensed.
 All clams dug are pa It is illegal to drive all extreme upper limit of The person with a within 1/4 mile of CRAB See followin	art of digger's limit - you r ny vehicle, land an airpla of the hard sand area). F a disability for whom the digging site. Both ag pages for crab harves	nay not return and ane, or lead or right of lead or right of ressure from we razor clams are the digger and the digger and the digger rules and gear rules are 1st Mon. in May-Oct. 31	ny razor clams to the beach or water. de a horse on razor clam beds (westerly of a line 150 feet waterward of the eight of vehicles and digging action of horses' hooves cause clam mortality. de being dug must be in line of sight of the designated harvester or designated that the person with a disability must be licensed. Min. size 3-1/4" from tip of rostrum (nose)- to tip of tail. Daily limit 10 lbs in she All females with eggs or young attached must be immediately returned to the
All clams dug are pa It is illegal to drive all extreme upper limit of The person with a within 1/4 mile of CRAB See followin CRAWFISH ALL WATERS GOOSE BARN PUGET SOUND PUBLIC	rit of digger's limit - you r ny vehicle, land an airpla of the hard sand area). F a disability for whom the digging site. Both ng pages for crab harves CRAWFISH	nay not return and ane, or lead or right of lead or right of ressure from we razor clams are the digger and the digger and the digger rules and gear rules are 1st Mon. in May-Oct. 31	ny razor clams to the beach or water. de a horse on razor clam beds (westerly of a line 150 feet waterward of the eight of vehicles and digging action of horses' hooves cause clam mortality. e being dug must be in line of sight of the designated harvester or d the person with a disability must be licensed. Min. size 3-1/4" from tip of rostrum (nose)- to tip of tail. Daily limit 10 lbs in she All females with eggs or young attached must be immediately returned to the water unharmed. No Shellfish/Seaweed license is required. See gear rules.
All clams dug are pa It is illegal to drive all extreme upper limit of The person with a within 1/4 mile of CRAB See followin CRAWFISH ALL WATERS GOOSE BARN PUGET SOUND PUBLIC BEACHES PACIFIC OCEAN BEACHES (outside	rit of digger's limit - you r ny vehicle, land an airpla of the hard sand area). Fa a disability for whom the digging site. Both g pages for crab harves CRAWFISH	nay not return and ane, or lead or ribressure from we razor clams and the digger and the dignored and the digger and the digger and the digger and the digge	ny razor clams to the beach or water. de a horse on razor clam beds (westerly of a line 150 feet waterward of the eight of vehicles and digging action of horses' hooves cause clam mortality. e being dug must be in line of sight of the designated harvester or d the person with a disability must be licensed. Min. size 3-1/4" from tip of rostrum (nose)- to tip of tail. Daily limit 10 lbs in she All females with eggs or young attached must be immediately returned to the water unharmed. No Shellfish/Seaweed license is required. See gear rules. lotline before harvesting: 1-800-562-5632.
All clams dug are pa It is illegal to drive all extreme upper limit of The person with a within 1/4 mile of CRAB See followin CRAWFISH ALL WATERS GOOSE BARN PUGET SOUND PUBLIC BEACHES PACIFIC OCEAN BEACHES (outside Olympic National Park)	rit of digger's limit - you r ny vehicle, land an airpla of the hard sand area). Fa a disability for whom the digging site. Both g pages for crab harves CRAWFISH	nay not return an ane, or lead or ricressure from we razor clams are the digger and the digger a	ny razor clams to the beach or water. de a horse on razor clam beds (westerly of a line 150 feet waterward of the eight of vehicles and digging action of horses' hooves cause clam mortality. e being dug must be in line of sight of the designated harvester or d the person with a disability must be licensed. Min. size 3-1/4" from tip of rostrum (nose)- to tip of tail. Daily limit 10 lbs in she All females with eggs or young attached must be immediately returned to the water unharmed. No Shellfish/Seaweed license is required. See gear rules. No min. size. Daily limit 10 lbs whole or 5 lbs. barnacle stalks No min. size. Daily limit 10 lbs. whole or 5 lbs. barnacle stalks.
All clams dug are pa It is illegal to drive all extreme upper limit of The person with a within 1/4 mile of CRAB See followin CRAWFISH ALL WATERS GOOSE BARN PUGET SOUND PUBLIC BEACHES PACHES (outside Olympic National Park) MUSSELS Call PUGET SOUND	rit of digger's limit - you r ny vehicle, land an airpla of the hard sand area). Fa a disability for whom the digging site. Both g pages for crab harves CRAWFISH	nay not return and ane, or lead or ribressure from we razor clams are the digger and the dignored and the digger and the digger and the digger and the digge	ny razor clams to the beach or water. de a horse on razor clam beds (westerly of a line 150 feet waterward of the eight of vehicles and digging action of horses' hooves cause clam mortality. e being dug must be in line of sight of the designated harvester or d the person with a disability must be licensed. Min. size 3-1/4" from tip of rostrum (nose)- to tip of tail. Daily limit 10 lbs in she All females with eggs or young attached must be immediately returned to the water unharmed. No Shellfish/Seaweed license is required. See gear rules. lotline before harvesting: 1-800-562-5632. No min. size. Daily limit 10 lbs whole or 5 lbs. barnacle stalks
All clams dug are pa It is illegal to drive all extreme upper limit of The person with a within 1/4 mile of CRAB See followin CRAWFISH ALL WATERS GOOSE BARN PUGET SOUND PUBLIC BEACHES PACIFIC OCEAN BEACHES (outside Olympic National Park)	rit of digger's limit - you recover ny vehicle, land an airpla of the hard sand area). For a disability for whome the digging site. Both and pages for crab harves CRAWFISH IACLES Call Marie Marine Biotoxins Hoth ALL SPECIES	nay not return and ane, or lead or ribressure from we razor clams are the digger and the dignored and the digger and the digger and the digger and the digge	ny razor clams to the beach or water. de a horse on razor clam beds (westerly of a line 150 feet waterward of the eight of vehicles and digging action of horses' hooves cause clam mortality. e being dug must be in line of sight of the designated harvester or d the person with a disability must be licensed. Min. size 3-1/4" from tip of rostrum (nose)- to tip of tail. Daily limit 10 lbs in she All females with eggs or young attached must be immediately returned to the water unharmed. No Shellfish/Seaweed license is required. See gear rules. No min. size. Daily limit 10 lbs whole or 5 lbs. barnacle stalks No min. size. Daily limit 10 lbs. whole or 5 lbs. barnacle stalks. vesting: 1-800-562-5632. No min. size. Daily limit 10 lbs. in shell.

Shellfish/Seaweed

Shellfish/Seaweed Species Rules

AREA	SPECIES	SEASON	ADDITIONAL RULES
OCTOPUS Octop while angling with hook	ous must be caught with and line may be retaine	hands or instrui d.	ment which does not penetrate the octopus, except that octopus taken
MARINE AREAS 1-13	GIANT PACIFIC	Year-round	No min. size. Daily limit 1. NO CHEMICALS OR IRRITANTS ALLOWED.
feet. Oysters consumed	Marine Biotoxins Hotling on the beach count toons, etc.). Each harvester	ward a limit. Oys	esting: 1-800-562-5632. It is illegal to take oysters in water deeper than two ters may only be harvested by hand or with a hand-held manually operated arate container.
PUGET SOUND PUBLIC BEACHES		Year-round except as noted on the Public Beach List	Min. size 2 1/2". Daily limit 18, shucked. Oysters must be shucked on the beach. Leave shells on the same tideland and tide height where they were taken.
SAND SHRIMP			
PUBLIC BEACHES	ALLSPECIES	Year-round	No min. size. Daily limit 10 dozen. Take by hand or hand-operated suction devices.
SCALLOPS Ca	all Marine Riotovins H	otline before b	arvesting: 1-800-562-5632.
ALL WATERS	PINKAND SPINY WEATHERVANE ROCK	Year-round Year-round Year-round	No min. size. Daily limit 5 qts. or 10 lbs. in shell combined limit for both species. May be harvested only by hand or with a hand-held manually operated prying tool. Min. size 4". Daily limit 12. Measure across longest distance of the shell. No min. size. Daily limit 12. Hammers or mallets may not be used to harvest rock scallops.
SEA CUCUMB	FRS Call Marino Bi	otovine Hotling	before harvesting: 1-800-562-5632.
ALL WATERS	CALIFORNIA AND RED	Year-round	No min. size. Daily limit 25 total of both species. See Eagle Harbor Advisory on page 22. All other sea cucumbers: see unclassified marine invertebrates.
SEA URCHINS			
ALL WATERS	GREEN PURPLE RED	Year-round Year-round Year-round	No min. size. Daily limit 36. No min. size. Daily limit 18. No min. size. Daily limit 18.
	n to SEAWEED harves		AWEED harvest except Fort Flagler, Fort Ebey, and Fort Worden State -May 15 only. Titlow Beach Marine Preserve closed to all harvest. (See
ALL AREAS	ALL SPECIES	Year-round	No min. size. Daily limit 10 lbs. wet weight. Illegal to harvest any seaweed if herring eggs are attached.
SHRIMP See follo	owing pages for shrimp	harvest and gea	r rules.
SQUID			
ALL WATERS	ALL SPECIES	Year-round	No min. size. Daily limit 5 qts. or 10 lbs. Legal gear is a forage fish jig, a maximum of 4 squid lures, forage fish dip net or a hand dip net. Each harvester must have a separate container.
	seaweed license requir		ES Each harvester must have a separate container. Possession limit is one Biotoxins Hotline before harvesting: 1-800-562-5632.
ALL AREAS	MOON SNAILS NUDIBRANCHS ALL OTHERS (starfish, sand dollars, shore crabs, graceful crabs, snails, etc.)	Year-round Year-round Year-round	No min. size. Daily limit 5. No min. size. Daily limit 2. No min. size. Daily limit is total of 10.

Shellfish/Seaweed Species Rules

CRAB:

May not retain Puget Sound king crab or box crab. See Possession Rules on page 118. Must release all softshell crab (underside of shell flexes with finger pressure - see below). Fishing instruments must not penetrate the shell. Catch record card required to fish for Dungeness crab.

AREA **SPECIES SEASON** ADDITIONAL RULES

PUGET SOUND (including Hood Canal)

Fidalgo Bay - crabbing is prohibited at all times within 25 yards of the Burlington Northern Railroad Trestle.

Padilla Bay - crab gear may only be set or pulled from one hour before sunrise to one hour after sunset within 25 yards of the Burlington Northern Railroad Trestles located at the north end of Swinomish Slough.

> Dungeness Red Rock

Opening for all fishing methods dependent Min. size 6 1/4". Daily limit 6 males. on allocation and crab shell condition.

Min. size 5". Daily limit 6 either sex.

Check Shellfish Rule Change Hotline (1-866-880-5431) or website (www.wa.gov/wdfw/) before fishing.

COLUMBIA RIVER

Crab fishers may fish for crab in Oregon waters under Oregon rules and land into Washington ports of the Columbia River.

Dungeness Red Rock

Dec. 1-Sept. 15. Pots. Year-round. Other gear. Dec. 1-Sept. 15. Pots. Year-round. Other gear.

Min. size 5 3/4". Daily limit 12 males.

Min. size 5". Daily limit 6 either sex.

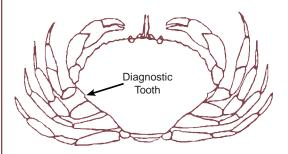
PACIFIC OCEAN (Including Grays Harbor and Willapa Bay)

Dungeness Red Rock

Dec. 1-Sept. 15. Pots. Year-round Other gear. Dec. 1-Sept. 15. Pots. Year-round Other gear. Min. size 6". Daily limit 6 males.


Min. size 5". Daily limit 6 either sex.

Pacific Graceful Crab



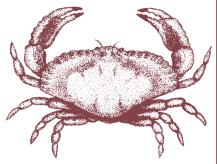
Look similar to Dungeness crabs but are small when full grown (4.5" across) and the presence of a diagnostic tooth behind the widest part of the shell.

Dungeness Crab



White-tipped claws, brownish shell

Red Rock Crab

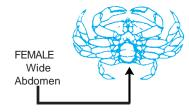


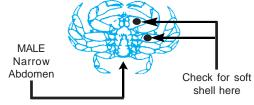
Black-tipped claws, reddish shell, shell much wider than long

Where and How to Measure for Mininum Size and Check for Shell Hardness

Caliper measurement at the widest part of the shell just in front of rear-most point or tips.







Abdomen of female and male Dungeness

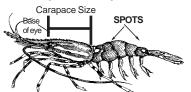
Shellfish/Seaweed Species Rules

SHRIMP (Coonstripe, Humpy, Pink, Sidestripe, Spot) All areas except Hood Canal and Port Angeles Harbor require 1 3/16" minimum carapace size for spot shrimp (see diagram below). Immediately release all sublegal spot shrimp unharmed. Each harvester must have a separate container for their catch, either in their possession or identified with their name. Shrimp heads may be removed while in the field, but must be retained (except in Hood Canal) for size verification.

Allocation closures and/or depth restrictions may be requried. For season closures and restrictions, before harvesting, check the Shellfish Rule change Hotline 1-866-880-5431 or the WDFW website: www.wa.gov/wdfw/. Also see gear rules.

AREA	SPECIES	SEASON	ADDITIONAL RULES
PUGET SOUND (except Shrimp Districts below)	SPOT SHRIMP OTHER SHRIMP	3rd Saturday in April until quota is attained or October 15. Marine Areas 8-1, 8-2, and 9 are open Thursdays through Sundays only. Marine Area 10 is open Thursdays and Saturdays only.	Min. carapace size 1 3/16". Daily limit maximum of 80 as part of 10 lb. limit of all species combined. No min. size. Daily limit 10 lbs. heads and tails.
DISCOVERY BAY SHRIMP DISTRICT (Marine Area 6 map, page 98).	SPOT SHRIMP	1st Saturday in June until quota is attained. Open Saturdays Only.	Min. carapace size 1 3/16". Daily limit maximum of 80 as part of 10 lb. limit of all species combined.
	OTHER SHRIMP	1st Saturday in June until quota is attained. Open daily.	No min. size. Daily limit 10 lbs. heads and tails.
HOOD CANAL SHRIMP DISTRICT (Marine Area 12 map, page 114).	ALL SPECIES	Season opens 9:00 a.m. third Saturday in May; details to be announced.	No min. size. Daily limit 80 shrimp.
PORT ANGELES SHRIMP DISTRICT (Marine Area 6 map,	SPOT SHRIMP	1st Saturday in June until quota is attained. Open Saturdays and Sundays only.	No min. carapace size. Daily limit maximum of 80 as part of 10 lb. limit of all species combined.
page 98).	OTHER SHRIMP	1st Saturday in June until quota is attained. Open Daily.	No min. size. Daily limit 10 lbs. heads and tails.
PORT TOWNSEND SHRIMP DISTRICT (Marine Area 9 map, page 106).	SPOT SHRIMP OTHER SHRIMP	3rd Saturday in April until quota is attained. Open Thursdays and Saturdays only. 3rd Saturday in April until quota is attained.	Min. carapace size 1 3/16". Daily limit maximum of 80 as part of 10 lb. limit of all species combined. No min. size. Daily limit 10 lbs. heads and tails.
SEQUIM BAY and	ALL SPECIES	Open Thursdays and Saturdays only. CLOSED	See Marine Area 6 map, page 98.
CARR INLET SHRIMP DISTRICTS	ALL OF LOILO	010015	See Marine Area 13 map, page 116.
PACIFIC OCEAN	ALL SPECIES	Year-round. Open Daily.	Min. carapace size of 1 3/16" for SPOT SHRIMP. No min. size for other shrimp. Daily limit 10 lbs. head and tails all species combined.

Spot Shrimp



Spot shrimp (*Pandalus platyceros*) are distinguished by four white spots on the body. All Areas, except Hood Canal and Port Angeles Harbor, have a 1 3/16" minimum carapace size limit, measured from the base of the eyestalk to the top rear edge of the carapace. Spot shrimp may reach 10" in total length.

Pink Shrimp



Pink shrimp (*Pandalus eous and P. jordani*) are small (less than 6") and uniformly pink.

Coonstripe (Dock) Shrimp



Coonstripe or dock shrimp (*Pandalus danae*) are brownish in color with brown lines and spots on the head and tail. This species may grow to 5 1/2" in length.

Coonstripe (Humpback) Shrimp



The coonstripe or humpback shrimp (*Pandalus hypsinotus*) is mottled reddish-brown with some white patches on the head and tail. This species may reach 7 1/2" in length.

Statewide Gear Rules - Crab, Shrimp and Crawfish

Caution

Sportfishing rules for crab, shrimp and crawfish are subject to change based on allocation and/or soft shell conditions. Check the Shellfish Rule Change Hotline 1-866-880-5431 or watch your local media for potential changes. See individual species listings for seasons and other harvest rules.

One star trap, one ring net, or one pot is considered one unit of gear. The maximum number of units of gear that may be fished per person is:

Puget Sound except Hood Canal: Two shrimp pots per person and no more than 4 shrimp pots may be on

board or fished by any one boat.

Two units of crab gear.

Hood CanalOne shrimp pot per person. No more than 4 shrimp pots may be on board or

fished by any one boat. Two units of crab gear.

Coastal waters: Two units total.

All freshwater areas: Two units for crawfish.

Columbia River Mouth (upstream of

Buoy 10 line):

Three units total.

Every shellfish pot, ring net, or star trap left unattended in Washington waters must have its own buoy line and a separate buoy that is permanently and legibly marked with the operator's first name, last name, and permanent address (telephone number is voluntary). Only one name and address may appear on a buoy. Buoy lines must be weighted sufficiently to prevent them from floating on the surface.

Buoys must be:

- Constructed of durable material (no bleach, antifreeze, or detergent bottles, paint cans, etc.).
- Visible on the surface at all times except during extreme tidal conditions.
- Half red and half white for crab (both colors should be displayed when in floating position). Yellow for shrimp. The personal
 marker flag and staff, if attached, may be any color.

It is illegal to pull an unattended shellfish pot, ring net, or star trap with a buoy that does not have your name on it. However, any angler may assist the person whose name is on the buoy while he or she is pulling the pot. Shrimp pots, crab pots, star traps and ring nets may not be tended from a vessel at night (one hour after sunset to one hour before sunrise).

All parts of ring nets and star traps must lie flat on the sea bottom and may not restrict free movement of crab until lifted. Shellfish pots must be covered by water at all times while being fished.

All crab, shrimp, and crawfish pots must be equipped with a biodegradable device consisting of either:

- (1) securing the pot lid hook or tiedown strap with a single loop of cord; or
- (2) sewing a 3" by 5" escape panel in the upper half of pot closed with cord; or
- (3) attaching the pot lid or one pot side (serving as a pot lid) with no more than three single loops of cord.

Cord used must be untreated 100% cotton or other natural fiber no larger than thread size 120 or 1/8". This cord, when attached as described above, must be able to rot away and allow crab, shrimp, crawfish, and fish to escape freely if the pot is lost. Minimum mesh size for crab pots is 1 1/2". All crab pots must have two 4 1/4" minimum inside diameter escape rings in the upper half of the pot, except in the Columbia River, where the minimum is 4" inside diameter. Shrimp pots must not exceed 10 ft. in perimeter, maximum height 18".

ADDITIONAL RULES FOR HOOD CANAL (Marine Area 12)

SHRIMP POT: Pots must be constructed of mesh material, except for the entrance tunnels, and must allow a 7/8" square peg to pass through each mesh without changing the shape of the mesh opening (no liners allowed). See diagram.

Tunnels must enter from the sides of the pot, and may be made of any size mesh material. The sum of the maximum tunnel widths must not exceed one-half the perimeter of the bottom of the pot.

Crab Pot Buoy (Half white, half red) Shrimp Pot Buoy (yellow) Weighted Lines Hood Canal Shrimp Pot

LOST GEAF

Do not attempt to salvage lost shellfish gear from Hood Canal without first obtaining a permit from the Department of Fish and Wildlife Enforcement Program. Call (360) 902-2936.

STATE OF WASHINGTON DEPARTMENT OF FISH AND WILDLIFE FISH PROGRAM/PAMPHLET SURVEY

600 Capitol Way North • Olympia, WA 98501-1091 Telephone (360) 902-2700 Fax: (360) 902-2183

2003/2004 SPORTFISHING PAMPHLET SURVEY

Over the past year Washington Department of Fish and Wildlife, Fish Program has been reviewing and discussing options to enhance your fishing experience and improve the sportfishing pamphlet. Our goal is to present the information in the sportfishing pamphlet in a consistent manner that is easy to understand. Minor changes have been made to this edition to create consistency and make the pamphlet easier to interpret and use by the resource enthusiast. This is only the first step in the pamphlet improvement process that we are undertaking. We are asking for your assistance in helping us with the rest of this process by participating in our Sportfishing Pamphlet Survey.

Please review the four freshwater special rules layout options below and let us know which one you like best by marking the check box and returning it to the address shown above. Please feel free to submit additional layout comments or changes to the choices below with this survey.

Option A

Use the current format as shown in this publication.

WATER	SPECIES	SEASON	ADDITIONAL RULES			
ABERNATHY CREEK (Cowitz Co.) from mouth (Hwy. 4 Bridge) to	CLOSED WATERS - from posted markers 500' below salmon hatchery upstream to Abernathy Falls.					
Abernathy Falls	TROUT Other Game Fish TROUT Other Game Fish	Nov. 1-Mar. 15	Min. size 14", Daily limit 2, CLOSED to fishing for STEELHEAD. Release wild CUTTHROAT. Statewide min. size/daily limit. Min. size 14". Daily limit 2, Release wild CUTTHROAT. Statewide min. size/daily limit.			

☐ Option B

The option below shows the same information as mentioned above, however it is presented in a text format. This option contains the freshwater rule exceptions, and some of the statewide freshwater rules. You are still required to determine which statewide freshwater rules are not mentioned and use those along with the statewide freshwater rules. (See sample layout below.)

ABERNATHY CREEK (Cowlitz Co.) from mouth (Hwy. 4 Bridge) to Abernathy Falls.

CLOSED WATERS – from posted markers 500" below salmon hatchery upstream to Abernathy Falls.

TROUT - Open June 1 - Aug. 31, minimum size 14", daily limit 2. Release wild CUTTHROAT. CLOSED to fishing for STEELHEAD.

OTHER GAME FISH - Open June 1 - Aug. 31, statewide minimum size and daily limit.

TROUT - Open Nov. 1 - Mar. 15, minimum size 14", daily limit 2. Release wild CUTTHROAT.

OTHER GAME FISH - Open Nov. 1 - Mar. 15, statewide minimum size and daily limit.

☐ Option C

This option lists <u>only the exceptions to the statewide freshwater rules</u>. You still use the statewide freshwater rules and the statewide freshwater species rules, however you do <u>not</u> have to determine which rules are duplicated because <u>only</u> the exceptions are listed in this layout option. These freshwater rule exceptions override the statewide freshwater rules, and the remaining statewide freshwater rules apply. (See sample layout below.)

WESTSIDE RIVERS SPECIAL RULES

WATER	SPECIES	EXCEPTIONS TO STATEWIDE RULES	
ABERNATHY CREE	K		
(Cowlitz Co.)	tz Co.) CLOSED WATERS – from posted markers 500' below salmon hatchery		
from mouth (Hwy. 4	mouth (Hwy. 4 upstream to Abernathy Falls.		
Bridge) to Abernathy			
Falls.			
	TROUT	Open June 1 – Aug. 31. Minimum size 14". Release wild CUTTHROAT. CLOSED to fishing for STEELHEAD.	
	OTHER GAME FISH	Open June 1 – Aug. 31.	
7	TROUT	Open Nov. 1 - Mar. 15. Minimum size 14". Release wild CUTTHROAT.	
	OTHER GAME FISH	Open Nov. 1 - Mar. 15.	

☐ Option D

Your ideas and comments.



Buy your license over the internet (fishhunt.dfw.wa.gov) and you can support the efforts of the Washington Wildlife Federation (WWF) and the many nonprofit groups that have united to provide outdoor recreation events and conservation education for youth. Take the opportunity to make a difference with a tax-deductible donation to these organizations and help pass on outdoor skills and ethics through the Department's Outdoor Recreation Partnerships Initiative - - "Go Play Outside." Soon you will also be able to contribute at any license dealer outlet terminal or while purchasing licenses by phone (1-866-246-9453) or you can contact WWF directly (360-705-1903). Want to know more about the Youth Outdoor Recreation Education Donation concept or the "Go Play Outside" Partnership Agreement between WDFW and WWF? Check out the "Go Play Outside" webpage (www.wa.gov/wdfw/gpo/).



Get on the mailing list today for information about outdoor skills training workshops for women!

www.washingtonoutdoorwomen.org/ or call (425) 455-1986

Sportfish of Washington CD-ROM

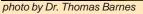
This narrated, guided tour leads viewers through the anadromous, freshwater and saltwater sport fish offerings in Washington state. Included are life histories, habital requirements, where to find

various species, and tips on how to catch them. Additional bonus documents are also included in Adobe Portable Document Format.™

Works with Windows ™ or MacIntosh ™ computers.

\$5 each, plus \$.40 sales tax (sales tax not required for shipping to non-Washington addresses). Shipping is \$1.25 for up to three CD's. To avoid shipping charges, purchase directly from WDFW's license counter at the Natural Resources Building: 1111 Washington Street SE, Olympia WA. For mail orders write to: WDFW License Division, 600 Capitol Way North, Olympia WA 98501-1091. Make checks payable to WDFW. Please do not send cash through the mail.







When you buy Personalized License Plates, you help protect Washington's spectacular wildlife diversity.

Over 90% of the purchase and the entire renewal fee supports the conservation and management of our fish and wildlife resources.

For information on Washington's fish and wildlife: www.wa.gov/wdfw/

For more information contact your local vehicle licensing office or the Washington State Department of Licensing at (360) 902-3770.

For an electronic application: www.wa.gov/dol/



