



State of Washington Department of Fish and Wildlife

# **Approvals**

This document represents the current state of Information Technology (IT) for the Washington Department of Fish and Wildlife (WDFW) through the state fiscal year ending June 30, 2008.

WDFW Director Jeff Koenings, PhD, certified in a letter to the Information Services Board (ISB) dated August 14, 2008, that the annual IT portfolio update has been completed. A copy of the letter is included in Section 6 of this document, in accordance with portfolio management standards published by the ISB.

## Introduction



**Jeff Koenings, PhD.**Director, Washington
Department of Fish and Wildlife

I am pleased to present the 2008 Information Technology Portfolio, which provides an updated summary of the information technology (IT) investments of the Washington Department of Fish and Wildlife (WDFW).

IT helps WDFW fulfill its mission of protecting, restoring and enhancing fish and wildlife and their habitats, while providing sustainable and wildlife-related recreational and commercial opportunities.

At WDFW, we rely on IT for e-government purposes ranging from online recreational license applications to access to cougar sighting and fish catch information. We use IT internally, too, to manage scientific information, track employee activity among a variety of funding sources, and effectively communicate with our field staff from over a hundred different work locations throughout the state.

In the pages that follow you will find information on current and future technology initiatives, such as our agency migration to Microsoft Windows Vista, messaging, and file and print services. You'll also find capsule summaries of ongoing IT projects, including our microcomputer lease program, hydraulic project management system (HPMS), contracts and project system (CAPS), and more.

On behalf of the employees of the Washington Department of Fish and Wildlife, I encourage you to enjoy the contents of this update to our IT Portfolio and extend a personal invitation for you to visit our agency Web site at <a href="http://wdfw.wa.gov">http://wdfw.wa.gov</a>.

Jeff P. Koenings, PhD., Director Washington Department of Fish and Wildlife August 2008



# **Illustrations, Graphs and Photographs**

Number	Description	Page			
none	Jeff Koenings, PhD., WDFW Director	iii			
none	WDFW logo	iii			
Fig. 1-1	Information technology helps WDFW to safely and effectively				
	communicate key concepts of hunter safety to the public.				
Fig. 1-2	The WDFW 2009-15 Strategic Plan affirms the agency's reliance on IT to	1-3			
-	meet its goals and objectives.				
Fig. 1-3	WDFW resource technicians use IT to obtain clam measurements.	1-5			
Fig. 1-4	The Sierra study helps provide IT architecture strategic direction.				
Fig. 1-5	WDFW technicians give a "thumbs up" to the Microsoft migration project.				
Fig. 1-6	WDFW IT Infrastructure at a glance	1-11			
Fig. 1-7	WDFW Computer Fleet: quantity and ownership FY02-11	1-11			
Fig. 1-8	WDFW Staff With Inside Washington Access	1-13			
Fig. 1-9	WDFW Staffing Effort: FY08 central vs. program IT FTEs	1-15			
Fig. 1-10	WDFW IT Staffing by Activity: FY08 actual FTEs	1-15			
Fig. 1-11	WDFW Staffing and Microcomputer Investments	1-16			
Fig. 1-12	WDFW IT Services logo	1-17			
none	WDFW IT Services organizational structure (page 1)	1-19			
none	WDFW IT Services organizational structure (page 2)	1-20			
Fig. 1-13	FY08 WDFW IT Staffing: FTE comparison: IT to non-IT	1-21			
Fig. 1-14	WDFW IT Staffing FY02-11	1-21			
Fig. 1-15	Professional Development Costs: FY08 training effort	1-22			
Fig. 1-16	FY08 Hardware and Software: purchases, maintenance, and leases	1-22			
Fig. 1-17	FY08 Hardware and Software Expenditures (by major category)	1-23			
Fig. 1-18	FY08 WDFW IT vs. non-IT: effect on operating budget	1-23			
Fig. 1-19	FY08 WDFW IT Expenditures by Category	1-24			
Fig. 1-20	FY08 WDFW IT Expenditures: comparison to agency operating budget	1-25			
Fig. 1-21	WDFW Enforcement officers release a radio collar-wearing cougar at a	1-26			
	remote Eastern Washington location.				
Fig. 1-22	A number of committees help shape WDFW IT policy.	1-30			
Fig. 2-1	WDFW Enforcement Chief Bruce Bjork presents award to Dan Annis.	2-4			
Fig. 3-1	The WDFW Internet site is a popular destination for Web-enabled citizens	3-13			
	and prospective visitors to Washington state.				
Fig. 3-2	The WILD system helps improve public service and access.	3-14			
Fig. 3-3	HWS version 2 incorporates many improvements.	3-14			
Fig. 3-4	The recreational razor clam season fills Washington beaches with licensed	3-22			
	diggers.				
Fig. 3-5	Info-Cop provides Enforcement staff with fast, accurate data.	3-27			
Fig. 3-6	EARS provides a convenient way for WDFW Enforcement officers to	3-31			
	report their activities.				
Fig. 3-7	Spotted owl (Strix occidentalis)	3-44			
Fig. 3-8	Drainage culvert projects are one type of activity contained in the HPMS	3-46			
	database.				
Fig. 3-9	Mobile computer mounted in vehicle of WDFW Enforcement officer.	3-56			

# **Contents**

	Approvals	ii
	Introduction	iii
	Illustrations, Graphs and Photographs	iv
	Contents	<i>v</i>
	Credits	inside back cover
1.	Agency Portfolio Overview	
	A. Purpose	
	B. Convergence of Business Mission and IT Vision	
	C. IT Plans, Proposals and Acquisition Process	
	D. Overview of Infrastructure	
	E. Analysis	
	F. Challenges and Opportunities	
	G. Solutions: Current and Future IT Investments	
	H. Prioritization Process	1-30
2.	Agency Strategic Business Plan	2-1
	A. Introduction	
	B. Mission Statement	2-2
	C. Legislative Declaration	2-2
	D. Department Goals and Objectives	2-3
3.	Agency Technology Infrastructure	3-1
	A. Current and Projected IT Budget	3-1
	B. IT Personnel	3-2
	C. Personal and Workgroup Computing	3-2
	D. Geographic Information System (GIS) Resources	3-6
	E. Security and Disaster Recovery/Business Resumption Plans	3-12
	F. Public Access	
	G. Application (Systems) Information	
	H. Database Information	3-39
4.	Technology Investment/Project Summaries	4-1
5.	Planned Investments/Projects	5-1
6.	Annual Certification	6-1
		······································
Aŗ	ppendices A. WDFW 2009-2015 Strategic Plan	Δ_1
	B. GIS Significant Geo-Datasets	
	D. GIS SIGNITIONIN GOO DUNGOOD	D-1

2008	Inform	nation	<b>Techr</b>	nol	ogy	Port	folio
Nash	ninaton	Depar	tment	of	Fish	and	Wildlife

(this page intentionally blank)

## 1. Overview

## A. Purpose

This document, the 2008 Information Technology Portfolio, identifies and updates the investments in information technology (IT) held by the Washington Department of Fish and Wildlife (WDFW). Adjustments to the agency IT investment portfolio occur throughout the course of the fiscal year in the areas of hardware. software, network



**Figure 1-1.** Information technology helps WDFW to safely and effectively communicate key concepts of hunter safety to the public. (*Photo credit: Laser Shot, Inc.*)

infrastructure, maintenance, and staffing.

The Department of Information Services (DIS) defines an IT Portfolio as a "compilation of information about an agency's investments in its IT infrastructure. The information is organized to show how these investments support the agency's mission and programs and to demonstrate the relationships among current and planned investments. The portfolio enhances the ability of key decision-makers to assess the probable impact of investments on an agency's programs and infrastructure, as well as on the overall state IT infrastructure."

Accordingly, the purpose of this document is to allow the WDFW to manage its IT investments in the same manner as one would manage other investments, like financial instruments such as stocks or bonds, and real estate. The department recognizes the business value of IT in allowing it to meet its mandated mission of providing sound stewardship of fish and wildlife.

This Portfolio demonstrates the value of IT investments to senior managers in order to prepare them and other stakeholders to make important IT investment decisions. Those stakeholders include Division and Regional managers, the Corporate Data Oversight Committee (CDOC), the Executive Management Team, the Director/Deputy Director, the Fish and Wildlife Commission, DIS management and staff, the Information Services Board, and members of the Legislature.

WDFW will conduct an annual assessment of this IT Portfolio in conjunction with the biennial and supplemental budget process and make revisions as necessary during the year. The annual assessment will allow WDFW management the opportunity to review:

- WDFW's IT Portfolio
- IT infrastructure changes, investments/projects, and operations
- Relationships between IT investments and the agency's vision, mission, strategies, and programs
- Business process changes that affect the agency's use of IT or plans for IT

In order to present the most up-to-date record of information technology in use at WDFW, we consider the IT Portfolio a "living document." The Portfolio is subject to interim updates throughout the year. The most current version will be published on our Internet website at: <a href="http://wdfw.wa.gov/depinfo/it/index.htm">http://wdfw.wa.gov/depinfo/it/index.htm</a>.

As the Portfolio is updated, it serves as a tool to show the amount and location of IT investments, as well as to help define the capabilities, limitations, and benefits of the investment in terms of meeting agency business needs.

The WDFW IT Portfolio begins with an overview, followed by additional sections that provide detailed information on the IT infrastructure, technology investment/project summaries, planned investments/projects, and technology investment/project reviews. Among other things, this document:

- Discloses links among agency strategies, business plans and IT investments;
- Facilitates analysis of the risks associated with IT investments and helps ensure that appropriate risk mitigation strategies are adopted; and
- Provides a baseline for agency performance reporting.

Where possible, WDFW investments in IT have been compared with other organizations.

The Information Technology Portfolio is produced in order to document current status and chart a technology direction for the WDFW. In order to set this course, the Department established the following as objectives for the portfolio and the IT planning process:

- To communicate a technology vision to employees.
- To provide a basis to integrate information resources.

- To ensure that funds are spent wisely on information technology.
- To provide systems to support WDFW's internal and external customer base.

## B. Convergence of Business Mission and IT Vision

The WDFW published its 2009-2015 Strategic Plan in June, 2008. The document is incorporated herein as Appendix A. It is also available as a separate, online document at <a href="http://wdfw.wa.gov/depinfo/2009-2015strategic\_plan.htm">http://wdfw.wa.gov/depinfo/2009-2015strategic\_plan.htm</a>.

For historical perspective, the 2008 Strategic Plan is also available on the WDFW web site. <a href="http://wdfw.wa.gov/depinfo/budget/2007-009">http://wdfw.wa.gov/depinfo/budget/2007-009</a> strategic plan budget submittal.htm

#### MISSION STATEMENT

The Washington Department of Fish and Wildlife serves Washington's citizens by protecting, restoring and enhancing fish and wildlife and their habitats, while providing sustainable and wildlife-related recreational and commercial opportunities.




Figure 1-2. The WDFW 2009-15 Strategic Plan affirms the agency's reliance on information technology to meet its goals and objectives.

In pursuit of this mission, WDFW will strive to achieve the following goals:

- Achieve healthy, diverse and sustainable fish and wildlife populations.
- Ensure sustainable fish and wildlife opportunities for social and economic benefit.
- Ensure effective use of current and future financial resources in order to meet the needs of the state's fish and wildlife resource for the benefit of the public.
- Implement processes that produce sound and professional decisions, cultivate public involvement and build public confidence and agency credibility.
- Promote development and responsible use of sound, objective science to inform decision-making.
- Create an environment that nurtures professionalism, accountability, enthusiasm and dedication in order to attract, develop and retain a workforce that can successfully carry out the mandate of the department.

## 1. Synopsis of Strategies to Achieve the Mission

To achieve these goals, WDFW will use good science to manage fish and wildlife populations, protect habitats, and influence decision-making processes. The Department will work with customers, internal and external, to identify sustainable recreational and commercial opportunities, and to develop partnerships that assist in achieving the WDFW's mission. Operational excellence will be based on modern and efficient business practices and the infrastructure to support them.

## 2. Alignment of Current IT Investments with Business Objectives

WDFW continually engages in assessment of the agency's IT investments and direction. The IT strategy is an integral part of the overall agency strategic plan. Modifications to the WDFW IT strategic direction are driven by agency business needs, but also by overall state government IT policy and statewide systems directions. In this way, WDFW's IT strategy supports agency business needs and is consistent with the overall state strategic direction.

The WDFW's current IT investments are focused on providing the operational support needed for resource and business management goals and objectives. The areas of IT investments include:

- Supporting and extending electronic communications.
- Providing information access for internal and external customers.
- Improving administrative business management and office support systems.
- Supporting resource data management and providing decision-making support applications.

The aggregated investments provide significant support for carrying out the Department's mission.

## 3. The Role of IT in Helping WDFW Meet Its Goals

IT plays an important role in assisting the WDFW to meet its goals and objectives. IT provides the electronic communications infrastructure, and the tools to effectively manage and make available data resources. The tools, methods, and infrastructure provided by IT enable the agency to move forward in key areas. These success factors were recognized by the ISSP as building blocks for the future.

 Tools for effective management of fish and wildlife based on science

> IT provides a data management environment, tools to analyze data, and methods to access data that promote a science-based resource management strategy.



**Figure 1-3.** WDFW resource technicians use a laptop computer to automate the entering of clam measurement data from a digital caliper and scale. (Dale Gombert)

Business application systems that promote efficient processes and opportunities

IT provides applications such as the Washington Interactive License Database (WILD), Licenses and Fish Tickets (LIFT), and Hydraulic Project Management System (HPMS) that enable agency resource management, business, and regulatory processes.

 Communications and information access systems that promote partnerships and consistency with state standards

IT provides electronic messaging systems, Intranet content for employees, and Internet Web content that communicates the agency message to the public.

• Viewing IT as an agency asset to implement internal business strategies

IT provides support services, data management, and applications to support the agency drive to achieve internal operational excellence.

#### 4. Future Needs for IT Investments

The following IT areas will need investment attention to improve support for the agency mission:

 Improved access, including remote access, to state and agency internal networks

As the agency continues to develop web-enabled applications, improvements in access to the agency network will be needed for all remote office personnel. State government systems continue to assume that all state employees have network connectivity.

Better network access facilitates improved communications and provides opportunities for more efficient, unified business support processes. Expanded use of remote network access technology such as digital cellular access is needed.

• Participation in state Enterprise Architecture Initiatives

WDFW has committed to pursuing changes in its IT architecture to align with common state systems, as illustrated by the current move to Exchange email and Enterprise Active Directory. These changes will provide benefits in system integration, identity management, multiagency projects, and statewide system development. WDFW is also active in state Enterprise Architecture policy development.

• Network and server infrastructure improvements

Infrastructure replacement and improvements will continue as business needs for better network performance drive the use of technical advances in the networking field. WDFW expects to expand and upgrade network connections to field offices in cooperation with DIS. Continued replacement of obsolete servers and network gear is also required to maintain normal agency services. WDFW has switched to a server



*Figure 1-4.* The *Sierra study* helps provide IT architecture strategic direction through 2009.

leasing strategy through DIS to ensure that servers are replaced on a regular cycle.

## • Improved desktop systems management practices

WDFW will continue its effective strategies for replacement of desktop computing systems and remote management of desktop software, to insure that all employees have the



**Figure 1-5.** WDFW technicians give a "thumbs up" to the Microsoft migration project that includes Microsoft Windows Vista on the desktop, Office 2007 productivity suite, an email conversion to Microsoft Outlook, and joining the state Enterprise Active Directory forest.

computer tools to communicate and perform their job. The current migration to Microsoft Vista and Office 2007 requires increased funding to fully implement practices that maintain desktop software and automate desktop management.

• New, more effective applications to support agency needs

Modern applications, including Web-based tools, will be implemented to improve administrative business processes and replace manual methods. A few remaining legacy applications are in need of a replacement plan.

Improved access to, and integration of data

Public stakeholders and clients will benefit from better access to agency data resources. WDFW is currently building a completely new and improved web site to enhance the flow of information in both directions.

Fish and wildlife resource management and enforcement needs internally would be better served by improved access to data, and by using Web-based systems and GIS tools to service users statewide. New systems and access tools such as Sharepoint will provide the necessary linkage to ensure that information is available across all programs.

## C. IT Plans, Proposals, and Acquisition Process

## 1. Review of IT Plans, Proposals and Acquisitions

WDFW views the IT Portfolio as the blueprint for its IT planning. Proposals and acquisitions must support activities included in the Portfolio. Major systems plans and proposals are reviewed at the executive management level. Budget and acquisition proposals follow established policies and procedures set forth by DIS, OFM, and the WDFW Divisions of Financial Services and Information Technology Services within the Business Services Program.

## 2. Acquisition Process

The acquisition process used by WDFW provides competition and accountability for purchases and expenditures and adheres to the provisions of the Information Technology Investment Policy. Acquisitions for small systems improvements and upgrades follow existing procedures from OFM, DIS, and the WDFW Divisions of Financial Services and Information Technology Services within the Business Services Program. WDFW makes active use of DIS Master Agreements for technology services, GA IT contractor lists for consultant services, and has entered into a lease agreement with DIS to refresh its microcomputer fleet.

#### 3. Adherence to Standards

WDFW adheres to state technical standards for IT. As standards change and new standards come into play, WDFW has proven a willingness and ability to change its standards to remain in compliance.

An historical example is the former WDFW Prime minicomputer, which could not be made POSIX compliant to meet new state technical standards. WDFW replaced the Prime with UNIX servers and migrated our legacy applications to the new platform, in order to comply with the state standard.

A more recent example involves the de facto standard of the Microsoft Office desktop productivity suite. In order to be more compatible with other state government entities and the general public, WDFW decided to abandon its internal standard of Corel Office (WordPerfect). The migration to Microsoft Office was completed in June 2003.

WDFW retained Sierra Systems to perform an independent review of its IT software and hardware architecture in fall 2004. The results from the Sierra study continue to be used as a planning tool to guide the direction of future information technology improvements in the coming biennia. WDFW has initiated

communications with the new Enterprise Architect at DIS to ensure that the future architecture direction is consistent with state standards and principles.

## 4. Complaint and Protest Standards

WDFW adheres to state complaint and protest procedures as outlined in the IT Investment Policy and Standards documents. Prior to execution, all contracts and agreements entered into by WDFW undergo a review by the agency Contracts Office, including a review as to form by the Office of the Attorney General.

2008 Information Technology Portfolio						
Washing	ton Department of Fish and Wildlife					
1 Overvi	ΔW.					

(this page intentionally blank)

## D. Overview of Infrastructure

The information that follows is a summary of WDFW's technology infrastructure for the 12-month fiscal period ending June 30, 2008. For detailed information, please refer to section 3.

## 1. Personal Computer Hardware

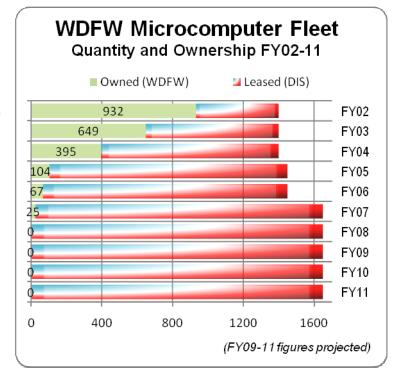
WDFW has 1650 systems in its microcomputer fleet. Most agency microcomputers are equipped with Intel processors, ranging from Pentium 4 2.66 GHz to Intel E6550 Core 2 Duo 2.33 GHz systems.

# WDFW IT Infrastructure At A Glance As of 6/30/08 1551 Permanent FTEs 51.6 Central IT FTEs 33.3 Program IT FTEs 1650 Microcomputers 60 Network servers

**Figure 1-6.** Summary of WDFW IT infrastructure.

For FY08, WDFW continues its leasing of microcomputer equipment from the Department of **Information Services** (DIS). Started in 2001, the lease program has allowed WDFW to systematically replace its existing, agency-owned, systems. The leased fleet is refreshed over a 42-month cycle. Similar lease programs are in place at the Washington Departments of Transportation,

**Employment** 



*Figure 1-7.* By the end of FY08, WDFW is leasing all 1650 systems in its microcomputer fleet from DIS.

Security, and Social and Health Services.

Prior to the DIS lease agreement, WDFW acquired PCs via conventional purchase methods without regard to a systematic, planned replacement strategy. This piece-meal purchase practice led to great disparity among its microcomputer investment, in terms of brand, processor platform, operating system, and age of systems to support.

FY08 saw the continuation of an increasing trend of WDFW computer users moving away from desktop systems and replacing them with leased notebook microcomputers. These *desktop replacement* systems make good business sense for employees who spend much of their work time out in the field or at multiple sites during the work week. As of June 30, 2008, notebooks accounted for 30% (498 systems) of the leased microcomputer total, compared with 27% (408 systems) in FY07.

## 2. Personal Computer Software

## a. Operating System

WDFW is in a state of transition. The current microcomputer standard is *Microsoft Windows 2000/XP Professional* (desktop) and *Windows XP Professional* (notebook). Windows 2000 systems are being replaced with new leased systems running Windows XP via the agency's technology refresh initiative.

WDFW notebook systems are predominantly equipped with Windows XP Professional, in order to take advantage of the personal firewall and wi-fi network capabilities built into the operating system.

Beginning in early FY09, WDFW will migrate to *Microsoft Windows Vista Enterprise* as its agency microcomputer operating system standard. The migration to Vista will be combined with the transition to Enterprise Active Directory and Microsoft Exchange email services.

## b. Office Productivity

Here again, WDFW is in a transitory phase. *Microsoft Office* 2000/2003 *Professional* is the current agency standard office productivity suite. This software allows WDFW to be more compatible with other government agencies. All new and leased microcomputer systems are licensed for use with Microsoft Office.

WDFW has entered into a Microsoft Enterprise Licensing agreement and will upgrade all desktop systems to *Microsoft Office Enterprise 2007*.

The migration effort is already underway. During FY08, selected "power users" within the agency were invited to participate in an early adopter program and begin using Microsoft Office 2007.

Beginning in early FY09, WDFW will use a phased approach to move the entire agency to Office Enterprise 2007. The migration effort also includes replacement of the existing agency *Novell GroupWise* email client with *Microsoft Outlook* 2007.

#### c. Other

Other PC software standards include Frisk Software's *F-Prot Antivirus for Windows*, the Microsoft *Internet Explorer* web browser and the *WinZip* file archival/extraction utility.

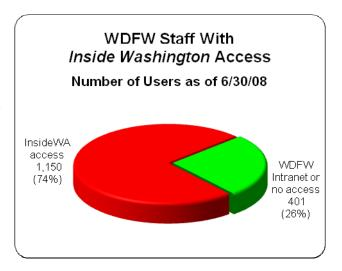
In FY09, WDFW will replace its desktop anti-malware standard with *Microsoft Forefront*.

#### 3. Networks

Including direct and virtual private network connections, nearly all permanent employees -- as well as some temporary staff -- utilize some form of agency network access.

#### a. Agency Network

The WDFW network connects personnel in 17 facilities (six buildings in the greater Olympia area, nine buildings in the Regional Offices, and two District Offices). In FY03, WDFW began a project to replace traditional frame relay Wide Area Network (WAN) links between these sites with new technology. Working with NoaNet,



**Figure 1-8.** Despite having over 100 agency work locations distributed throughout the state, most WDFW employees have access to *Inside Washington* and/or the agency Intranet.

private vendors, and DIS, WDFW has implemented a high speed integrated Ethernet LAN connecting the Regional Offices into the Olympia LAN.

High-speed network links are now in place at all six WDFW Regional Offices. Connection speeds to these sites have increased from a WAN speed of 768 kbps to LAN speeds of 10 to 100 mbps. A similar transition will take several years to complete for all major field offices.

#### b. VPN

The WDFW Virtual Private Network (VPN) allows remote staff to connect to the agency WAN via the Internet on an ad-hoc basis. Sufficient licenses exist to allow all agency staff to utilize the VPN. Approximately 400 agency users are field staff who use the VPN as their primary method to access the WDFW WAN.

#### c. Servers

WDFW currently utilizes Intel-based servers with Novell NetWare to provide authentication, storage, directory, email, and Intranet services. Beginning in FY08, and continuing into FY09, WDFW is replacing Novell Directory Services and Novell GroupWise email with Microsoft products. WDFW will join the statewide forest using Enterprise Active Directory services and will also use the DIS Managed Exchange email service. These changes will reduce the number of Novell servers substantially, with only a few remaining at the end of the project. A net reduction of 23 servers in the WDFW server fleet is expected over the next two years.

Sun servers running the Sun Solaris operating system are used for legacy database and Web applications.

A migration to Microsoft SQL server has begun, which will decrease the WDFW Sun server investment in favor of Intel-based systems running Microsoft Windows Server.

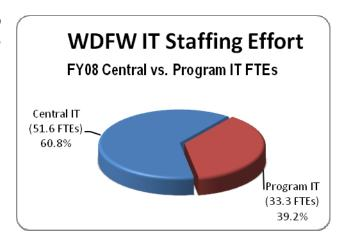
WDFW also continues its use of Novell SuSE Linux, in accordance with the server platform recommendations of the Sierra study. These are primarily used as web servers and as the web services tier for web-enabled applications.

Funding was approved for the 2007-09 biennial period that will enable WDFW to migrate to Microsoft Active Directory and Exchange email services. This project will align WDFW network and email platform with the de facto standards of other large Washington state agencies. More information is available in Section 4 (see IT Enabling Project, WDFW Computer Systems Architecture).

## 4. Staffing

In FY08, WDFW devoted 84.9 full-time equivalents (FTEs) to the administration, development and support of its IT investment. Of this number, 33.3 FTEs are organizationally located in resource programs and divisions across the agency.

The remaining 51.6 FTEs are located in the WDFW central Information Technology Services (ITS) office within the Operations unit of the Office of the Director.



**Figure 1-9.** Thirty-nine percent of WDFW's IT staff are located outside the central IT Services organization.

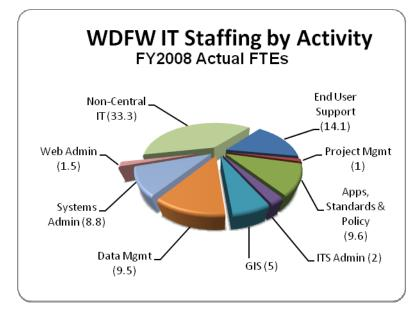


Figure 1-10. WDFW information technology covers a wide array of functions and activities.

ITS is composed of eight functional work units: ITS Administration; Applications, Standards and Policy; End User Support (EUS); Geographic Information Systems (GIS); Data Management; Project Management; Systems Administration; and Web Administration.

Agency web site administration functions were moved from central ITS to the WDFW Public Affairs Office in February of 2008. The 1.5 FTEs shown in Figure 1-9 reflects the 1.5 FTE web administration effort while the unit was still under the central IT Services umbrella.

• Administration (2 FTEs) - This unit provides overall administration and support of agency IT. The positions include the Secretary and agency Chief Information Officer (CIO).

End User Support (14.1 FTEs) – This unit maintains and supports microcomputers and office productivity software statewide. Functions performed within EUS include unit administration (1 FTE), specialized support and audit (1 FTE), Eastern WA support (2 FTEs), off-campus support (1 FTE), NRB support manager (0.9 FTE), and program support/Help Desk (7.9 FTEs). In addition to permanent staff, temporary and community college work-study students performed an additional 0.3 FTE of EUS activity.

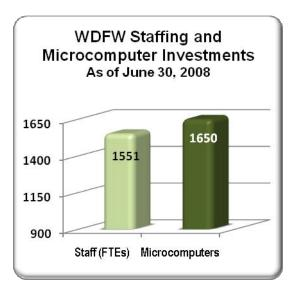


Figure 1-11. WDFW End User Support technicians support 1650 leased microcomputers, as well as software and peripherals used by over 1550 employees.

- Geographic Information Systems (5 FTEs) This unit performs agency "corporate data" GIS data administration, data access application development and maintenance, and fulfillment of corporate data requests from the public.
- Data Management (9.5 FTEs) This unit includes the functions of the agency data custodian/unit manager (1 FTE), resource statistics (1 FTE), HPA data custodian (1 FTE), license data manager (1.1 FTE), fish ticket scanning support (1 FTE), financial services IT support (1 FTE), and data entry section (3.4 FTEs).
- Project Management (1 FTE) This position provides oversight of major development projects, such as the Hydraulic Permit Management System (HPMS) and the Contracts and Projects System (CAPS). More information about these applications is located in section 3G.
- Systems Administration (8.9 FTEs) This unit provides Wide Area Network (WAN) and telco administration and support for the agency. Functions performed include unit management (0.9 FTE), UNIX server and network backup administration (2 FTE), email administration (1 FTE), Novell network/WAN (2 FTEs), VPN and Windows server administration (1 FTE), and telco/voicemail/cabling support (2 FTEs).

- Web Site Administration (1.5 FTEs) This unit provides web site administration, editing, and graphics support for the agency Internet and Intranet sites. An additional 1.5 FTE staffing effort is included within Non-Central IT, due to these positions moving to the WDFW Public Affairs Office, effective February, 2008.
- Applications, Standards and Policy (9.6 FTEs) Functions performed by this unit include unit management (1 FTE); development, maintenance, and oversight of new and existing applications (5.6 FTEs), database administration (1 FTE), data administration (1 FTE), and IT security/data policy development (1 FTE).

The mission of the centralized Information Technology Services (ITS) unit is Leading and Powering Information Technology for Fish and Wildlife with Quality Service and Solutions.

Organizational charts and value statements for the Office of the Director – Operations, Information Technology Services unit, appear on the pages that follow.



Figure 1-12. WDFW IT Services logo.



## **WDFW Information Technology Services (ITS)**

Mission: Leading and Powering Information Technology for Fish and Wildlife with Quality Service and Solutions



## **Shared Values and Operating Principles**

#### **ITS Customer Service**

We will provide responsive, knowledgeable, and accurate service.

We will be available and attentive to our customers.

We will respect the customer and provide courteous service.

We will learn and understand the customer's needs.

We will seek to educate our customers and encourage feedback.

We will communicate effectively and establish rapport with our customers.

## **ITS Technology Solutions**

Our technical solutions will link and empower WDFW staff.

We will provide professional and knowledgeable advice and expertise.

Our service and solutions will foster partnerships and accomplish agency goals.

We will provide accessible, reliable and supportable systems.

We will provide responsive and effective systems management.

We will provide a safe and effective computing environment for conducting agency business.

#### **Enabling ITS Staff**

We will trust staff to make decisions within their area of expertise and level of responsibility.

We will create a pleasant and enjoyable work environment.

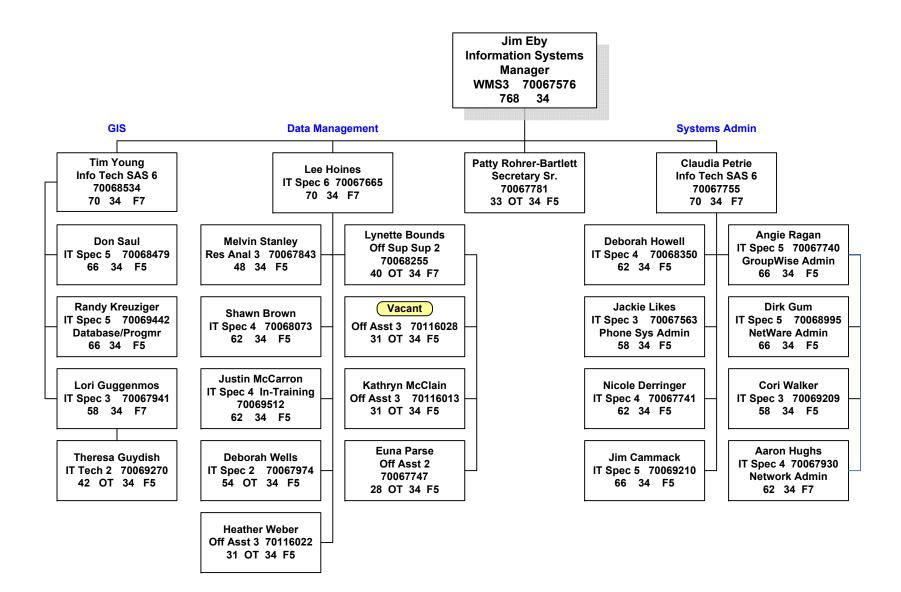
We will seek opportunities for job cross-training and assignment rotation.

We will learn the business of other agency programs.

We will strive for continuous improvement in staff skills and expertise.

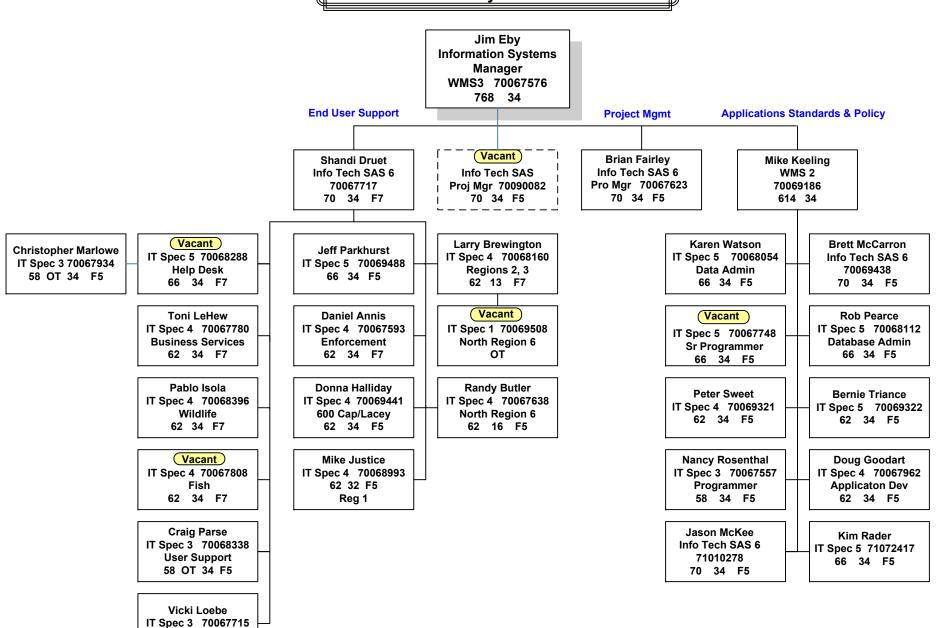
## Department of Fish and Wildlife

Director's Office - Operations
Information Technology Services
July 2008



## Department of Fish and Wildlife

Director's Office - Operations
Information Technology Services
July 2008



58 OT 34 F5

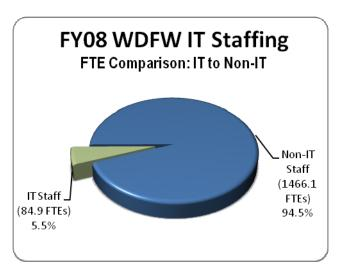
## E. Analysis

## 1. Agency IT Staffing Effort

The state fiscal year 2008 (FY08) staffing authority for WDFW was 1551 full-time equivalents (FTEs).

The total FY08 agency IT staffing effort, 84. 9 FTEs, accounted for 5.5% of WDFW's total FY08 staffing authority – an increase of 0.4% from FY07.

The projected FY09 agency IT staffing level is 85.8 FTEs, a decrease of 1.3 FTEs for central IT Services (ITS)

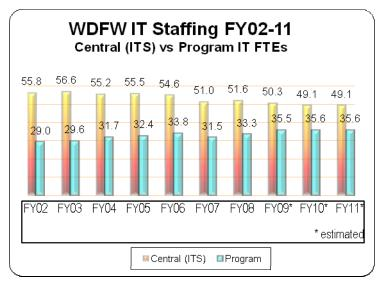


**Figure 1-13.** Employees performing IT functions accounted for 5.5% of WDFW's total staffing effort in FY08.

and a projected increase of 2.2 FTEs in resource program IT activity. The projected ITS staffing decrease is largely due to a vacant position in the End User Support section that is affected by the Governor's hiring freeze. Resource

program staff increases are primarily due to filling positions requiring GIS expertise.

Figure 1-14 illustrates that staffing levels within central ITS have fallen from fiscal years 2002 through 2011. Program (distributed) IT staffing levels have increased by over six FTEs during the same period.



*Figure 1-14.* WDFW's central IT staffing effort (yellow/red shading)) has decreased over time, while IT staffing in the resource programs (cyan) has increased over the same period.

## 2. Agency IT Training

FY08 WDFW professional development (training) costs for all employees totaled \$324,000. This equates to an average expenditure of \$209 per agency FTE.

FY08 professional development costs (exclusive of travel) for IT staff, however, totaled \$8,300 during the same period. IT staff training costs average out to \$161 per IT FTE.



**Figure 1-15.** Professional development and training for IT staff was slightly more than 4% of overall agency training costs in FY08.

The IT portion accounts for 4.4% of the total amount expended for agency training, as compared to 8.2% in FY87.

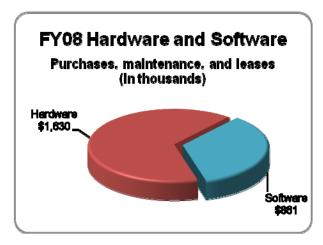
Professional development costs include a mix of hands-on classroom training, conferences and seminars from private sector organizations, and online sources, such as the *e-Learning* training provided through the state Department of Personnel.

Training costs are expected to rise in FY09, as IT staff receive additional training to continue implementation of the Enterprise Architecture Migration project (see section 4).

# 3. Hardware and Software Purchases

WDFW spent \$2.49 million on IT software and hardware purchases, maintenance and leases during FY08.

Hardware expenditures of \$1.63 million include systems and peripherals such as printers and scanners; capture devices such as portable data loggers and Personal Data Assistants (PDAs); and costs to continue

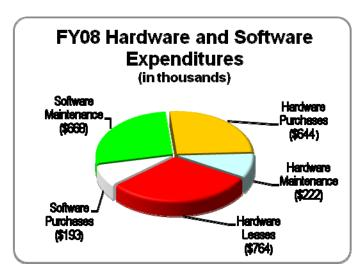


**Figure 1-16.** WDFW hardware and software costs totaled nearly \$2.5 million in FY08.

implementation of the Sierra study, such as replacements of servers, hubs and switches, and their associated maintenance costs.

The hardware total also includes \$764,300 in lease payments made to the Department of Information Services (DIS) for continuation of the WDFW microcomputer refresh program. Lease costs are expected to remain fairly constant in future fiscal periods, so long as PC acquisition costs remain stable.

FY08 purchases of software and software maintenance totaled \$860,800. Included in this



**Figure 1-17.** Breakdown of WDFW fiscal year 2008 hardware and software expenditures by category (includes Microsoft migration expenditures funded by the statewide Technology Pool).

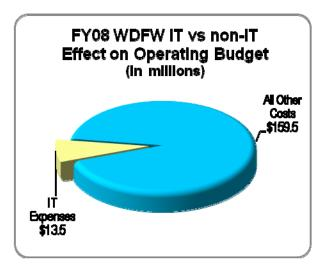
figure are enterprise software licenses for Microsoft Office 2007, Active Directory, and Forefront security products – all part of the Microsoft Migration initiative funded by the statewide Technology Pool.

Figure 1-17 provides a visual summary of hardware and software expenditures for FY08.

## 4. Total Agency IT Expenditures

Agency IT expenditures totaled \$13.5 million for the fiscal year ending June 30, 2008 (FY08). This equates to 7.8% of the \$173,035,000 FY08 agency operating budget.

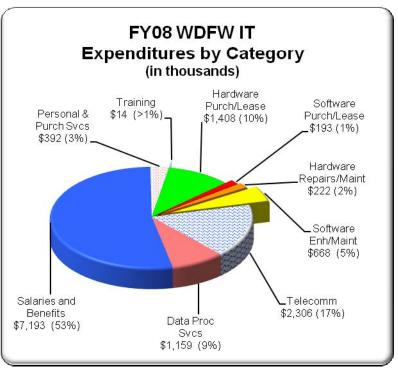
The FY08 WDFW IT effort was up from FY07 (6.8% of the \$174 million total agency operating budget), primarily due to gearing up for the Microsoft migration effort.



**Figure 1-18.** FY08 WDFW IT costs total 7.8% of the \$173 million agency operating

Total agency IT spending – as a percentage of the total agency operating budget – ranged from a low of 6.8% in FY07 to 8.4% in FY06.

The three largest FY08 IT expenditure components were salaries and benefits (53%); telecommunications (17%); and data processing services (9%). Salaries and benefits include



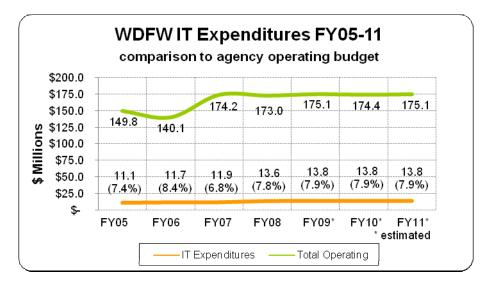
*Figure 1-19.* FY08 WDFW IT expenditures breakdown by major category.

the 3.2% pay raise granted by the state legislature during the 2007 session. Telecommunications include landline and cell telephone service, as well as leased data line and Internet service provider charges. Data processing services include charges paid to DIS for WDFW use of the statewide financial system.

A breakdown of the major expenditure components for FY08 agency IT appears in Figure 1-19.

FY09 agency IT expenditures are expected to be slightly higher than FY08, due to increased costs associated with the migration to Enterprise Active Directory and hosted email services from DIS. Anticipated IT costs will be nearly eight per cent of the WDFW annual operating budget for fiscal years 2009 through 11.

A comparison of IT spending and agency-level operating budgets for fiscal years 2005-2011 appears in Figure 1-20.



**Figure 1-20.** WDFW IT spending comparison to total agency operating budget for fiscal years 2005 through 2011 (FY09-11 estimated).

## F. Challenges and Opportunities

WDFW has opportunities to meet challenges in information technology with innovative solutions.

 Dealing with a geographically dispersed organization is a significant technology problem, and can be addressed by enhancing and expanding web-based methods and applications. The integration and expansion of remote access technologies, including VPN,



**Figure 1-21.** WDFW Enforcement officers release a radio collar-wearing cougar at a remote Eastern Washington location.

cellular data, and wireless, can make a significant difference in dealing with geographic span, but include support and security challenges.

- The agency is still faced with a significant task of upgrading administrative business systems in many areas. WDFW continues to exploit new web technologies, and the wide-ranging e-government initiatives happening in other state agencies. WDFW has the opportunity to make a significant contribution to the e-government solutions in Washington.
- Providing adequate IT support and expertise for WDFW given the rapidity of technological changes and limited fiscal resources is a challenge. The change to Microsoft Outlook, Vista, and Office 2007 in the current biennium will tax the ability of IT staff to assist users in adjusting to new software.
- During the 2007-09 biennium, WDFW is migrating its current solutions to new systems based on common state IT architectures. Infrastructure change of the magnitude required has many risks, demands close management, and requires significant investment. Funding provided by the statewide Technology Pool will allow WDFW to join the statewide forest and migrate from Novell GroupWise email to the Microsoft Exchange de facto statewide standard. This will benefit WDFW in the long term by allowing it to be more closely aligned with other agencies.

## G. Solutions: Current and Future IT Investments

#### 1. Current IT Investments

#### a. Capital Programs Management

WDFW operates a fleet of over 1,000 vehicles and assorted heavy equipment, and has real property assets valued at over \$2 billion. The current approach of using VMTS (see sections 3.G.8 and 3.H.14), Voyager, EPIC, and manual accounting systems may not meet the Governor's executive order 05-01 or the recommendations of a Captial Programs review process. WDFW has selected a vendor, TERO Consulting, to provide Asset and Fleet Management services. WDFW will continue to implement the system for fleet management, facility management, work orders, and project management in FY08.

## b. Hydraulic Project Approvals

By state statute, any citizen, organization, or government must obtain an HPA before beginning a project within state waters. WDFW completed the development of Release 2 of the Hydraulic Project Management System (HPMS) to automate the review and issuance of HPAs. Funding for FY09 from internal sources is being used to develop a public data access tool. Future development is conceptual and will be related to the IPRMT project (see e. below).

#### c. Recreational License Sales System

The agency currently sells recreational licenses to the public with an automated license sales system known as WILD (Washington Interactive Licensing Database). Outdoor Central is the current system vendor. The WILD system development and operating costs are funded through transaction fees paid by system users. The main license sales and associated functions are in production. The system changes and grows in response to Legislative mandates and business needs.

## d. Information Technology Strategic Direction – IT Systems Architecture

WDFW received legislative funding of \$1.38M for a migration to Microsoft Active Directory and Exchange email. These changes will bring the agency into alignment with the rest of state government. During FY09, WDFW will continue implementation of Active Directory, join the state Enterprise Forest, and migrate to the DIS managed Exchange service. WDFW also initiated a Microsoft Enterprise Agreement to ensure software compatibility and viability.

## e. Integrated Project Review and Mitigation Tools

The Legislature funded work in the 2007-09 biennium on the Integrated Project Review and Mitigation Tools project (IPRMT). This project is sponsored by the Governor's Office of Regulatory Assistance. IPRMT is an interagency toolset that will facilitate integrated review of projects that require environmental permits, such as the WDFW Hydraulic Project Approval (HPA). In FY08, WDFW participated with other agencies to integrate permitting business rules and develop a system pilot. Testing and limited implementation will occur in FY09.

#### 2. Planned IT Investments

a. Capital Programs Management

WDFW expects to continue the automation of business functions in Capital Programs in FY2009. The current approach is based on guidance from the Capital Program Action Plan (Sept. 1, 2007), available from the WDFW Capital Programs office.

#### b. Recreational Licenses

The operation of the WILD system will continue through the 2008-11 period. However, continued demand for changes will make WILD a dynamic system requiring constant attention for the remaining life of the system. The contract with Outdoor Central runs through January 2011.

c. Information Technology Strategic Direction – IT Systems Architecture

As described under Current Projects, WDFW will replace Novell e-Directory with Microsoft Active Directory, and replace Novell GroupWise with Microsoft Exchange by the end of FY09. These changes are consistent with the State Enterprise Architecture direction. Other WDFW architecture changes may follow in the next biennium, depending on success and funding availability.

WDFW also is addressing the aging department server and network infrastructure. A major portion of the server fleet and the network gear have been replaced in the 2007-09 biennium. WDFW will need to continue to replace obsolete servers and network infrastructure in 2009-11.

#### d. Licenses and Fish Tickets (LIFT)

The LIFT System, built in the 99-01 biennium, manages commercial licenses and fish tickets for commercial fishing. The client/server base (PowerBuilder) of LIFT is not included in the agency's architecture direction and is not web enabled. During the 05-07 biennium WDFW conducted internal scoping and requirements discussions. In FY2008 work on systems design was initiated. No legislative funding request is currently planned. Given the mission critical status of LIFT, an action plan using internal developer resources continues to be the main option for an incremental replacement of LIFT. Internal developer staff are limited.

## e. Integrated Project Review and Mitigation Tools

The Integrated Project Review and Mitigation Tools project (IPRMT) project is sponsored by the Governor's Office of Regulatory Assistance. Work in 2007-09 has included the business process integration for multiple agencies permitting activities. In FY09 limited implementation and testing will continue. Plans in 2009-11 include system expansion, IT system integration, and interagency permit application review. These activities are contingent on additional funding. These changes may lead to the need for a major revision of the WDFW Hydraulic Project Management System.

## f. Statewide GIS Hydro Data Integration

WDFW, Ecology, and DNR have major business needs for GIS data layers and analysis, in particular a GIS layer representing surface water or hydro. While the business needs are interdependent, the three agencies, for historical reasons, have three different GIS hydro datasets. A pilot effort to integrate all of the business functions in a shared hydro layer has been completed, laying the foundation for a single common hydro layer. Ecology is currently taking the lead to sponsor a request for funding to create the shared hydro layer for the Puget Sound region in 2009-11.

## H. Prioritization Process

The Executive Management Team (EMT) functions as the department's IT policy setting body. The agency Information Systems Manager, working with the Deputy Director-Operations, prepares issues for consideration by the EMT. The Information Technology Technical Committee, comprised of the top information systems experts in the agency, provides technical advice and staff work for the EMT.

The Corporate Data Oversight Committee (CDOC) is responsible for the coordination of natural resource data across program lines. Membership is composed of the agency IT Manager and the Chief Scientists for the Fish, Wildlife, and Habitat programs. CDOC promotes integrated data management in support of sciencebased management strategy.

Figure 1-22 provides a pictorial representation of the various WDFW committees and their roles in establishing, reviewing, and prioritizing agency IT policy.

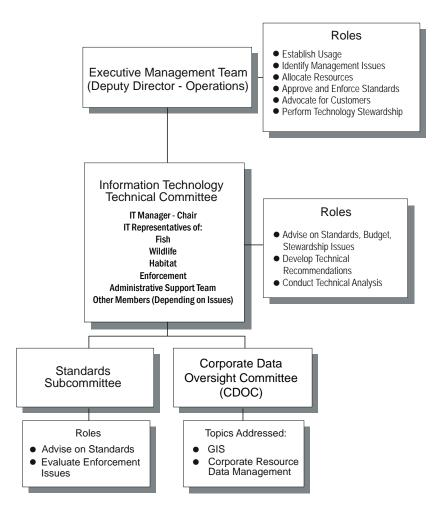


Figure 1-22. A number of committees help shape WDFW IT policy.

# 2. Agency Strategic Business Plan

The WDFW published its 2009-2015 Strategic Plan in June, 2008. The document is incorporated herein as Appendix A. It is also available as a separate, online document at <a href="http://wdfw.wa.gov/depinfo/2009-2015strategic\_plan.htm">http://wdfw.wa.gov/depinfo/2009-2015strategic\_plan.htm</a>.

The 2008 Strategic Plan is also available on the WDFW web site. http://wdfw.wa.gov/depinfo/budget/2007-2009\_strategic\_plan\_budget\_submittal.htm

### A. Introduction

The Washington Department of Fish and Wildlife (WDFW) is dedicated to preserving, protecting, perpetuating and managing the state's fish and wildlife resources. We do this by applying an underlying conservation ethic to our work while providing commercial and recreational opportunities that result in economic benefits to local communities and the citizens of Washington state. Our much-treasured quality of life in the Pacific Northwest depends on healthy and thriving fish and wildlife populations. As the steward of these resources, WDFW is committed to continue building a solid and sustainable foundation that supports both resource and human needs now and in the future. To fulfill this commitment and achieve our mission, WDFW will continue to:

- ❖ Identify, seek funding and fix ailing facilities and infrastructure.
- Focus on developing partnerships with other agencies and organizations, tribes and citizens that make us effective and efficient.
- Educate youth and adults to foster a stewardship ethic toward fish and wildlife.
- Seek policy support and stable funding to manage the increased demands placed on fish and wildlife resources in the state.

To help achieve these goals in increasingly challenging times, the department has undergone several administrative changes. The Washington Fish and Wildlife Commission is providing more oversight and playing a key role in setting department policy and direction.

WDFW's executive leadership team has also expanded from a one-deputy to a two-deputy structure to sharpen responsibilities and promote the changes that are necessary to increase the effectiveness of the department. The new positions, which report to the director, include the deputy director of Resource Policy and the deputy director of Operations. As members of the leadership team, they are accountable for department performance at all levels.

### B. Mission Statement

The Washington Department of Fish and Wildlife serves Washington's citizens by protecting, restoring and enhancing fish and wildlife and their habitats, while providing sustainable and wildlife-related recreational and commercial opportunities.

# C. Legislative Declaration

As defined in Chapter 77 RCW, WDFW is Washington's principal agency on species protection and conservation.

### Legislative mandate (RCW 77.04.012):

"Wildlife, fish, and shellfish are the property of the state. The commission, director, and the department shall preserve, protect, perpetuate, and manage the wildlife and food fish, game fish, and shellfish in state waters and offshore waters.

The department shall conserve the wildlife and food fish, game fish, and shellfish resources in a manner that does not impair the resource. In a manner consistent with this goal, the department shall seek to maintain the economic well-being and stability of the fishing industry in the state.

The department shall promote orderly fisheries and shall enhance and improve recreational and commercial fishing in this state.

The commission may authorize the taking of wildlife, food fish, game fish, and shellfish only at times or places, or in manners or quantities, as in the judgment of the commission does not impair the supply of these resources.

The commission shall attempt to maximize the public recreational game fishing and hunting opportunities of all citizens, including juvenile, disabled, and senior citizens.

Recognizing that the management of our state wildlife, food fish, game fish, and shellfish resources depends heavily on the assistance of volunteers, the department shall work cooperatively with volunteer groups and individuals to achieve the goals of this title to the greatest extent possible.

Nothing in this title shall be construed to infringe on the right of a private property owner to control the owner's private property."

# D. Department Goals and Objectives

To achieve its mission, WDFW will continue to focus its activities on the following six goals (for detailed information, including specific activities, strategies, and performance measures, please refer to pages 13-36 of <u>Appendix A</u>):

### Goal I: Fish and Wildlife

Achieve healthy, diverse and sustainable fish and wildlife populations.

- Protect and restore wild fish populations.
- Protect state waters by managing aquatic invasive species.
- Protect and perpetuate wildlife species through sound wildlife management.
- Protect and restore habitat and ecosystem functions.
- Improve regulatory permitting processes and outcomes.

### Goal II: Public Benefit

Ensure sustainable fish and wildlife opportunities for social and economic benefit.

• Protect and promote commercial and recreational wildlife-related opportunities.

### **Goal III: Funding**

Ensure effective use of current and future financial resources in order to meet the needs of the state's fish and wildlife resource for the benefit of the public.

- Continue the Capital Project Improvement Process.
- Stabilize the Wildlife Account

### **Goal IV: Outreach**

Implement processes that produce sound and professional decisions, cultivate public involvement and build public confidence and agency credibility.

• Improve public involvement and appreciation of fish and wildlife.

### Goal V: Science

Promote development and responsible use of sound, objective science to inform decision-making.

• Use the best-available science.

## **Goal VI: Employee Competence**

Create an environment that nurtures professionalism, accountability, enthusiasm and dedication in order to attract, develop and retain a workforce that can successfully carry out the mandate of the department.

- Hire and promote the best candidates.
- Provide a safe and healthful work environment.



Figure 2-1. WDFW Enforcement Chief Bruce Bjork (left) presents IT specialist Dan Annis with the Chief's Coin. Bjork created the award to show appreciation for exemplary work or special achievements.

(Photo credit: Jeff Parkhurst)

# 3. Agency Technology Infrastructure

# A. Current and Projected IT Budget

The IT expenses and budget figures shown here reflect the entire agency, not just the Information Technology Services Division of the Business Services Program. All information is as of June 30 of the applicable fiscal year, unless otherwise noted.

FY07-08 totals are actuals, rounded to the nearest hundred; FY09-11 figures are estimated.

Reporting Period	Total Agency IT Expenditures	Hardware Purchases and/or Leases	Software Purchases and/or Leases	Hardware Repairs and Maintenance	Software Enhancements and Maintenance
FY07 (Actual)	\$11,850,200	\$1,228,200	\$118,700	\$106,300	\$339,300
FY08 (Actual)	\$13,554,600	\$1,407,800	\$193,200	\$221,900	\$667,600
FY09 (Projected)	\$13,737,300	\$1,200,000	\$149,000	\$150,000	\$667,600
FY10 (Projected)	\$13,801,700	\$1,200,000	\$120,000	\$150,000	\$667,600
FY11 (Projected)	\$13,768,400	\$1,200,000	\$120,000	\$150,000	\$517,600

Reporting Period	Telecommunications (Object EB, less GA Mail)	Data Processing Services (Object EL)	Other Major IT Expenses (Purpose)
FY07 (Actual)	\$2,505,600	\$1,032,200	None
FY08 (Actual)	\$2,305,700	\$1,159,400	None
FY09 (Projected)	\$2,414,900	\$1,284,200	None
FY10 (Projected)	\$2,487,300	\$1,402,700	None
FY11 (Projected)	\$2,561,900	\$1,444,800	None

### B. IT Personnel

The information below is as of the state fiscal year ending June 30, 2008 (FY2008); FY09-11 figures are estimated.

Reporting Period	Total Agency IT FTEs (includes WMS positions)	Salaries and Benefits	Personal and Purchased Services	Professional Development of IT Staff
FY07 (Actual)	82.5	\$6,117,200	\$379,800	\$22,900
FY08 (Actual)	84.9	\$7,192,800	\$392,000	\$14,200
FY09 (Projected)	85.8	\$7,371,600	\$475,000	\$25,000
FY10 (Projected)	84.7	\$7,404,100	\$350,000	\$20,000
FY11 (Projected)	84.7	\$7,404,100	\$350,000	\$20,000

# C. Personal and Workgroup Computing

The information below is as of the state fiscal year ending June 30, 2008 (FY2008); FY09-11 figures are estimated.

1. Personal Computers					
Reporting Period	Total Agency FTEs	Total number of PCs (excludes servers)	Planned number of PC replacements next fiscal year	Agency intended refresh cycle (in months)	PCs donated to schools in <u>last 12</u> months
FY07 (Actual)	1,633.4	1576	377	42	264
FY08 (Actual)	1,551.0	1650	450	42	219
FY09 (Projected)	1,546.7	1650	450	42	500
FY10 (Projected)	1,552.7	1650	470	42	450
FY11 (Projected)	1,543.9	1650	470	42	470

2. 9	Servers			
Reporting Period	Total number of servers	Number of servers to replace next fiscal year	Number of servers to add next fiscal year	Factors driving server acquisition strategy
FY07 (Actual)	56	12	0	Server consolidation/replacement Implement Sierra architectural study recommendations
FY08 (Actual)	60	-26	3	Server consolidation/replacement, Implement Sierra architectural study recommendations
FY09 (Projected)	37	-3	3	Server consolidation/replacement, new applications, Microsoft Migration
FY10 (Projected)	37	-3	3	Server consolidation/replacement, new applications, Microsoft Migration
FY11 (Projected)	37	-3	3	Server consolidation/replacement, new applications, Microsoft Migration

3. N	Network Connectivity	
Reporting Period	% Agency staff with Inside Washington access	Agency primary network operating system
FY07 (Actual)	70.4% (1150/1,633.4 users)	Novell NetWare
FY08 (Actual)	74.1% (1150/1,551 users)	Novell NetWare
FY09 (Projected)	74.4% (1150/1,546.7 users)	Microsoft Enterprise Active Directory, Windows Server
FY10 (Projected)	74.1% (1150/1,552.7 users)	Microsoft Enterprise Active Directory, Windows Server
FY11 (Projected)	74.5% (1150/1,543.9 users)	Microsoft Enterprise Active Directory, Windows Server

4. [	Desktop Office Suite	
Reporting Period	Primary desktop office product suite	If not XML enabled, do you plan to be within 12 months? (yes/no)
FY07 (Actual)	Microsoft Office 2000/2003 Professional	Yes, but not Microsoft DOCX (Open XML) format
FY08 (Actual)	Microsoft Office 2000/2003 Professional	Yes, but not Microsoft DOCX (Open XML) format
FY09 (Projected)	Microsoft Office 2007 Professional	Yes
FY10 (Projected)	Microsoft Office 2007 Professional	Yes
FY11 (Projected)	Microsoft Office 2007 Professional	Yes

#### **Category Descriptions**

To prepare the information appearing in sections 3.A through 3.C (above), WDFW staff used the following definitions, found in the *Information Technology Portfolio Management Standards* document, supplied by DIS:

- <u>Hardware purchase and/or lease</u> Purchase or lease payments for machines, devices, and transmission facilities
  used in information processing, such as servers, routers, personal computers, laptops, terminals, personal digital
  assistants, printers, and cables. Do not include multi-purpose machines that are predominately used as copiers.
- <u>Software purchase and/or lease</u> Purchase or lease payments for the object code version of computer programs and any related documentation, and/or licenses for use of software products (e.g. Microsoft Select Agreement). Software also means the source code version, where provided by vendor.
- <u>Hardware repairs and maintenance</u> Payments made to external providers for repairs, preventive maintenance, and/or support for hardware.
- <u>Software enhancements and maintenance</u> Payments made to external providers for enhancements, maintenance, and/or support for software.
- <u>Telecommunications</u> Telecommunications services and equipment for voice, including telephones and local service (e.g. Centrex, PBX, voice mail, IVR) and long distance (SCAN, 800 number), wireless (cellular phones, pagers); videoconferencing services and equipment; and telecommunications services and equipment for data (e.g. modems, routers, gateways, transport, Internet).

Note: Agency financial reports also include freight in this category. Freight costs were excluded when identified at the sub-subobject level (i.e., "EB 0004 GA Consolidated Mail" payments were excluded from the Telecommunications total).

- <u>Data processing/information technology services</u> Payments made to a third party (e.g. DIS) for services that
  assist the agency in the electronic capture, collection, storage, manipulation, transmission, retrieval, presentation,
  and distribution of information in the form of data, text, or image, and/or facilities management of agency
  equipment.
- Other IT resources or special projects that may not be captured in the categories listed here.
- Agency IT FTE Total number of staff in IT job classifications. Includes other staff (e.g. WMS) whose
  responsibilities are mostly IT-related.

- <u>Salaries and benefits</u> Total salaries and benefits for agency IT FTEs.
- Personal and Purchased Services Personal Services are professional or other technical expertise provided by a
  consultant to accomplish a specific study, project, task, or other work statement. Purchased Services are provided
  by a vendor to accomplish routine, continuing, and necessary functions such as data entry, scanning and indexing,
  programming services and analysis. Do not include hardware and software repairs and maintenance in this
  category.
- <u>Technical and professional development of IT staff</u> Tuition/fees, travel, per diem and materials for classes, seminars, conferences, and online courses that contribute to the development of agency IT personnel.

NOTE: WDFW did not include travel and per diem costs associated with training, since they are accounted for separately by the state financial reporting system. Travel costs, where significant, are reported under "other major expenses" in 3.A.

# 3.D. Geographic Information Systems (GIS) Resources

The information below applies to the state fiscal year ending June 30, 2008 (FY08). See also *Significant GIS Datasets*, incorporated herein as Appendix B.

	1. Number of GIS Staff (FTEs)	Indicate here if included in 3.B.1 "Total Agency IT FTEs"
Central Support	5	Yes
Program Area Support	20	Yes

	2. GIS Software
Vendor Name	ESRI
Product Name	Arc/Info (concurrent)
Number of Licenses	33

Vendor Name	ESRI
Product Name	ArcGIS Server Basic Enterprise/SdeServer
Number of Licenses	2 production, 1 staging

Vendor Name	ESRI
Product Name	ArcGIS Server Standard Enterprise/ArcIMS
Number of Licenses	2 production, 1 staging

Vendor Name	ESRI
Product Name	Arcview3 for Unix
Number of Licenses	1

Vendor Name	ESRI
Product Name	Arcview3 for MS Windows
Number of Licenses	8

Vendor Name	ESRI
Product Name	Arcview ArcGIS (standalone)
Number of Licenses	52

Vendor Name	ESRI
Product Name	Arcview ArcGIS (concurrent)
Number of Licenses	22

Product Name	Spatial Analyst (standalone)
Number of Licenses	5
Vendor Name	ESRI
Product Name	Spatial Analyst (concurrent)
Number of Licenses	21
Vendor Name	ESRI
Product Name	3d Analyst (standalone)
Number of Licenses	2
Vendor Name	ESRI
Product Name	3d Analyst (concurrent)
Number of Licenses	11
Vendor Name	ESRI
Product Name	Network (concurrent)
Number of Licenses	2
Vendor Name	ESRI
Product Name	Publisher (concurrent)
Number of Licenses	1
Vendor Name	Altair Engineering
Product Name	Portable Batch System Professional
Number of Licenses	1
Vendor Name	Delorme
Product Name	Xmap Professional
Number of Licenses	137
Vendor Name	Delorme
Product Name	Xmap Editor
Number of Licenses	1
Vendor Name	Delorme
Product Name	Base Data
Number of Licenses	133
Vendor Name	MapInfo
Product Name	MapInfo
Number of Licenses	7 Development, 1 runtime

Vendor Name	ESRI
Product Name	GeoStatistical Analyst (concurrent)
Number of Licenses	1

Vendor Name	Trimble
Product Name	GPS Analyst Extension for ArcGIS
Number of Licenses	1

Vendor Name	ESRI
Product Name	ArcPad
Number of Licenses	7 user copies, 2 application builder

	3. GIS Hardware
Make/Model	Sun E450
How Many	1
Included in Section 3C.2 "Total Number of PCs?"	No
Included in Section 3C.6 "Total Number of Servers?"	Yes

Make/Model	Sun E250
How Many	1
Included in Section 3C.2 "Total Number of PCs?"	No
Included in Section 3C.6 "Total Number of Servers?"	Yes

Make/Model	Sun 280R (ims servers)
How Many	2
Included in Section 3C.2	No
"Total Number of PCs?"	
Included in Section 3C.6	Yes
"Total Number of Servers?"	100

Make/Model	Compaq/HP Proliant ML570
How Many	1
Included in Section 3C.2 "Total Number of PCs?"	No
Included in Section 3C.6 "Total Number of Servers?"	Yes

Make/Model	Compaq/HP Proliant DL580
How Many	1
Included in Section 3C.2 "Total Number of PCs?"	No
Included in Section 3C.6 "Total Number of Servers?"	Yes

Make/Model	Compaq/HP Proliant DL380
How Many	2
Included in Section 3C.2 "Total Number of PCs?"	No
Included in Section 3C.6 "Total Number of Servers?"	Yes

Make/Model	IBM 3550
How Many	3
Included in Section 3C.2 "Total Number of PCs?"	No
Included in Section 3C.6 "Total Number of Servers?"	Yes

Make/Model	IBM 3650
How Many	1
Included in Section 3C.2 "Total Number of PCs?"	No
Included in Section 3C.6 "Total Number of Servers?"	Yes

	4. Major GIS Application(s)
Application Name / Description	SalmonScape – Web application for public access to salmon related spatial information
	PSAMP – Web application for displaying seabird and waterfowl densities and related information based on seasonal surveys
	Priority Habitats and Species Data Release System – Windows-ArcGIS based system supporting production of maps and data CDs.
	SSHIAP – Salmon and Steelhead Habitat Inventory and Assessment Program. Information system that characterizes freshwater and estuary habitat conditions and distribution of salmonid stocks in Washington.

# Application Name / Description (Continued)

WLRIS – Washington Lakes and Rivers Information System. Information system for tracking the distribution and status of Salmon, Steelhead, and resident fish. Includes a set of unix based tools for cleanup, routing and eventing hydrography

ECA – Ecoregional Conservation Assessment. Information system used to evaluate biodiversity on an ecoregional scale for conservation prioritization and planning purposes for fish and wildlife resources.

RMAP – Road Management and Abandonment Planning System. A system for inventorying road conditions on WDFW managed lands to support compliance efforts with the State Forest and Fish Law.

Land Information System – System for tracking the location and attributes of real estate managed by WDFW (in development)

MapSys – Unix based application for creating seabird density maps based on PSAMP data.

GoHunt – Web application for public access to hunting and outdoor recreation related spatial information.

Ortho Photo Image Service – Web based service to provide access through Fortress and on internal WDFW network to seamless ortho photography. Service can be accessed by client side ESRI map display tools.

Wildlife Survey Data Mangement (WSDM) System – Database and tools to support integrated management of formerly disparate species occurrence datasets

Habitat Work Schedule Image Service – Web based service to provide access through Fortress to an Open Geospatial Consortium (OGC) compliant service containing various spatial datasets used by the Habitat Work Schedule application developed by Interlocking Software.

GIS Metadata Application – Internal web application which provides a searchable repository of metadata for significant geodatasets.

Hydraulic Permit Management System – Internal system that includes interactive mapping component built on ArcIMS.

	5. GIS Database(s) Environment
Vendor Name	Microsoft SQL Server
Number of applications	9 in production (salmonscape, GoHunt, PSAMP, Orthophoto Image Service, habitat work schedule image service, GIS metadata web application, wsdm, land information system)

	6. Critical GIS Datasets
Name(s)	See Appendix B

# E. Security and Disaster Recovery/Business Resumption Plans

### 1. IT Security Plan

- a. The annual security verification letter due August 31 per state government IT Security Policy and Standards is included in Section 6 of this Portfolio. This letter has also been submitted under separate cover to the Information Services Board (ISB). The verification indicates review and acceptance of agency security processes, procedures, and practices as well as updates to them since the last review.
- b. The IT Security Plan is included in this Portfolio by reference.
- c. The custodian of the IT Security Plan is Jim Eby, WDFW Chief Information Officer.
- d. The IT Security Plan is developed and maintained in accordance with published ISB policy.
- e. The Office of the State Auditor completed a compliance audit of the WDFW IT Security Plan on June 16, 2006. This satisfies the DIS/ISB requirement for an independent audit of the agency IT security plan within three years of the previous audit (July 10, 2003).

The next audit will be completed on or before June 16, 2009, unless otherwise directed by the ISB.

# 2. Disaster Recovery/Business Resumption Plan

- a. The annual state government Disaster Recovery/Business Resumption Plans verification letter due August 31 is included in Section 6 of this Portfolio. This letter has also been submitted under separate cover to the ISB. The verification indicates review and acceptance of agency disaster recovery practices/business resumption processes, procedures, and practices as well as updates to them since the last review.
- b. The Disaster Recovery/Business Resumption Plans are included in this Portfolio by reference.
- c. The custodian of the Disaster Recovery/Business Resumption Plans is Dwight Fry, WDFW Safety Officer.
- d. The Disaster Recovery/Business Resumption Plans were developed and maintained in accordance with published ISB policy.

### F. Public Access

WDFW continues to make significant progress toward providing electronic access to public information and enabling citizens to have two-way interaction for obtaining information and services, per RCW 43.105.270.

The main e-government public access portal for WDFW information is the WDFW Internet site. This popular Web destination contains both static and dynamic content, including hunting and fishing



**Figure 3-1.** The WDFW Internet site is a popular destination for both Web-enabled citizens and prospective visitors to Washington state.

regulations; online events calendar; annual reports and news releases; contact information, including phone numbers, email addresses, and information on WDFW regional offices; *WildWatch* web cameras; and more. http://wdfw.wa.gov

- WDFW is a participating agency in the Governor's Business Portal project. This
  initiative will continue to provide improved Internet services to Washington
  Businesses.
- A new WDFW Commercial License web site went on-line in April 2006 as part of
  Portal Release 1. WDFW will also benefit from improved Master License Services this
  biennium on the Portal.
  http://wdfw.wa.gov/lic/commercial
- Currently in development is an Integrated Environmental Permitting site that will include on-line applications for WDFW's Hydraulic Project Approvals. The site will offer help in filling out a common application for many local, state and federal permits for work involving wetlands or on aquatic lands. Permits include Section 404, Section 10, Section 401 Water Quality Certification, Hydraulic Project Approval (HPA), and shoreline permits. (See also section 3.G.3) <a href="http://www.epermitting.org/default.aspx">http://www.epermitting.org/default.aspx</a>
- Videoconferencing technology is helping allow public comments to the Fish and Wildlife Commission to ensure a dialogue between constituents and government. WDFW continues to embrace telecommunications as a means to improve participation and sustainability. Public meetings that offer videoconferencing are noted on the Commission Meeting Calendar page on the WDFW web site. <a href="http://wdfw.wa.gov/com/meetings.htm">http://wdfw.wa.gov/com/meetings.htm</a>

- The Washington Interactive
  License Database (WILD) system
  provides improved public access for
  recreational license sales, CDs and
  books. As part of WILD, WDFW has
  also implemented an agency call
  center that integrates public calls for
  both license sales and general
  information.
  - https://fishhunt.dfw.wa.gov
- The Habitat Work Schedule (HWS) system was demonstrated at a high profile event on August 19, 2008, at the Alderbrook Inn in Union, WA. The web-based mapping tool is used to



**Figure 3-2.** The WILD system helps improve public service and access.

display and track the progress of salmon recovery restoration and protection projects. Among those attending were keynote speaker U.S. Rep. Norm Dicks, D-Belfair; Bill Ruckelshaus, Chairman of the Leadership Council of the Puget Sound Partnership; Jeff Koenings, WDFW Director; Bob Lohn, Regional Administrator for the National Marine Fisheries Service; and Ken Berg, Washington Office Manager for U.S. Fish and Wildlife Service (USFWS).

Thanks to funding provided by USFWS, efforts by WDFW and locally based Lead Entity watershed groups, searching for restoration projects in our watersheds is now just as easy as the click of a mouse. Visit the Habitat Work Schedule website at: http://hws.ekosystem.us/.



**Figure 3-3.** HWS version 2 incorporates many improvements such as enhanced project reporting, clickable Lead Entity map, public file search, and more.

# G. Application (Systems) Information

DIS' *Information Technology Portfolio Management Standards* define an application or system as a "group of related automated procedures that support a business objective." Mission-critical applications in use at WDFW include:

- Licenses and Fish Tickets (LIFT) see 3.G.1.
- TotalTime see 3.G.2.
- Hydraulic Permit Management System (HPMS) see 3.G.3.
- Washington Interactive License Database (WILD) see 3.G.4.
- Equipment and Property Inventory Control (EPIC) see 3.G.5.
- Contracts and Projects System (CAPS) see 3.G.6
- Info-Cop see 3.G.7.
- Vehicle Mileage Tracking System (VMTS) see 3.G.8
- Enforcement Activity Reporting System (EARS) see 3.G.9
- Habitat Work Schedule see 3.G.10
- Computerized Maintenance Management System (CMMS) see 3.G.11
- Cell Phone Management System see 3.G.12

## 1. Licenses and Fish Tickets (LIFT)

- a. Application owners:
  - Bill Joplin, Director's Office, Operations, Licenses Division (data steward licenses);
  - Lee Hoines, Director's Office, Operations, IT Services (data steward fish tickets);
  - Bernie Triance, Director's Office, Operations, IT Services (code responsibility)
- b. Customer/business area owner:
  - Director's Office, Operations, Licenses Division;
  - Fish Program, Biological Data Systems Division
- c. Application type: Client/Server, PowerBuilder/Sybase
- d. Description: LIFT is an agency system to track the sale of commercial licensing information and the related catch data associated with those licenses. Historical data dates back to 1970.
- e. Number of users: 10 operational, 30 decision support
- f. Agency programs, business processes supported: Commercial license sales and fish ticket excise tax; revenue from sales and tax helps support agency activities.
- g. Implementation date: October 1, 2000
- h. Date significantly modified: intermittent improvements
- i. Number of technical FTEs for maintenance and support: 1 FTE
- j. Planned replacement or modifications: ongoing
- k. Ownership of application: Agency
- 1. Application size and technical characteristics: Application is of moderate size and quite complex. Current database contains roughly 9.1 million observations.

m.	Interfaces to other major systems: Scheduled data feeds to the PacFIN research database (NOAA Fisheries). Ad hoc data feeds to other databases and researchers throughout the US and internationally.
n.	Public availability of data (check all that apply):  Not a public database  Exempt from public disclosure  Available by written request  Documented request procedure on website (provide URL)  Direct query on website (provide URL)  GIS online mapping (provide URL)

### 2. TotalTime

- a. Application owner: Business Services Program, Administration
- b. Customer/business area owner: Shawn Brown, Director's Office, Operations, Information Technology Services (data steward)
- c. Application type: Web (Browser) based Java Server Pages (JSP). MS SQL Server database
- d. Description: User interface allows users to enter time worked and leave hours requested. Using the system, Supervisors approve hours worked and leave requests. Payroll staff approve timesheets and prepare data for HRMS processing at the Department of Personnel (DOP).
- e. Number of users: Internal: All agency staff (1750 2000+) depending on the season. External: 0
- f. Agency programs, strategies, or business processes supported: Supports Agency-wide administrative and processing of timesheets and leave requests.
- g. Implementation date: 2006
- h. Date significantly modified: 2008 (labor distribution, composite rate, and temporal person data)
- i. Number of technical FTEs for maintenance and support: Tasks are distributed among 3 ITSD staff. Time varies, but, after implementation, rarely exceeds 1 FTE.
- j. Planned replacement or modifications: none
- k. Ownership of application (Agency, DIS, vendor facility): Agency/Beluga Software Agreement
- l. Application size and technical characteristics: JAVA WAR file (10MB); Directory (associated files on local drive): 300 MB.
- m. Interfaces to other major systems: HRMS, AFRS, DOP data warehouse

n.	Public availability of data (check all that apply):
	Not a public database
	Exempt from public disclosure
	Available by written request
	Documented request procedure on website (provide URL)
	Direct query on website (provide URL)
	GIS online mapping (provide URL)

### 3. Hydraulic Permit Management System (HPMS)

- a. Application owner: Brian Fairley, Director's Office, Operations, Information Technology Services (Project Manager)
- b. Customer/business area owner:
  - Peter Birch, Habitat Program (business process owner)
  - Pat Chapman, Habitat Program (primary contact)
- c. Application type: Web-enabled application (front end); MS SQL Server database (back end)
- d. Description: Hydraulic Project Approvals (HPAs) are legislatively mandated permits issued by the agency for protection of fish life. Between 6,000 and 8,000 permits are issued annually.
- e. Number of users: All Habitat biologists, Enforcement Staff, plus Habitat Program administrative staff
- f. Agency programs, strategies, or business processes supported: Habitat protection and Public Affairs hydraulic permit application process
- g. Implementation date: 1989
- h. Date significantly modified: 2002. (HPMS Release 1: 2004), 2005/2006 (HPMS Release 3.x: 2005), (HPMS Release 5.x: 2007)
- i. Number of technical FTEs for maintenance and support: 2.0 (nominal).
- j. Planned replacement or modifications: Continue to develop a tool to allow public access (read-only) into selected HPMS data – planned for Q4 2008 implementation. Additional funding is desired maintain the current application.
- k. Ownership of application: Agency
- 1. Application size and technical characteristics: The application is a webbased application and is accessible from the Internet (through Fortress).
- m. Interfaces to other major systems: Database view into the WDFW Enforcement EARS system to retrieve Enforcement User information.

n.	Public availability of data (check all that apply):
	☐ Not a public database
	Exempt from public disclosure
	Available by written request
	Documented request procedure on website (provide URL)
	Direct query on website (in progress, planned for Q4 2008)
	GIS online mapping (provide URL)

### 4. Washington Interactive License Database (WILD)

- a. Application owner: Mike Keeling, Director's Office, Operations, Information Technology Services (data steward)
- b. Customer/ business area owner: Bill Joplin, Director's Office, Operations, Licensing Division Manager
- c. Application type: Point of Sale -- Recreational Hunting and Fishing license sales terminals (MS Windows) connected to a central database using standard modem or broadband connections; Internet Sales -- Recreational Hunting and Fishing license sales application connected to a central database through the Internet.
- d. Description:
  Statewide
  system with
  approximately
  600 point of
  sale (POS)
  terminals that
  sell all types of
  recreational
  licenses. The
  license dealers
  are located at
  Sporting Goods
  stores,



*Figure 3-4.* The recreational razor clam season fills Washington beaches with licensed diggers.

Department

Stores, Bait Shops etc. The sales data are stored at the MCI facility in Sacramento CA for the first-generation system. For the second-generation system implemented 7/01/2006, data is stored by Outdoor Central in Nashville, TN. Data for both systems is transferred to WDFW and other state agencies for our use.

- e. Number of users: 2,625,381
- f. Agency programs, business processes supported: Directly related to license sales revenue; supports agency activities in Fish, Wildlife, Business Services, and Director's Office Operations.
- g. Implementation date: March 2001 for the first-generation system and July 2006 for the second-generation system.
- h. Date significantly modified: July 2006

- i. Number of technical FTEs for maintenance and support: 1.5
- j. Planned replacement or modifications: The contract ended June 30, 2006 with MCI. The new vendor, Outdoor Central, implemented the new system statewide as of July 2006.
- k. Ownership of application: MCI until June 2006; Outdoor Central from July 2006 to present.
- l. Application size and technical characteristics: Large system of moderate to high complexity. Supports high volume sales.
- m. Interfaces to other major systems: Directly supports the WILD replication database and WILD Reporting System (intranet and internet versions) in ITSD. Interfaces to systems at DSHS, OST, OFM, and DOL.

Public availability of data (check all that apply):
Not a public database
Exempt from public disclosure
Available by written request
Documented request procedure on website (provide URL)
☐ Direct query on website (provide URL)
GIS online mapping (provide URL)

### 5. Equipment and Property Inventory Control (EPIC)

- a. Application owner: Shawn Brown, Director's Office, Operations, Information Technology Services (data steward)
- b. Customer/business area owner: Cathy Drew, Business Services Program, Financial Services Division
- c. Application type: Microsoft Visual FoxPro 8.0
- d. Description: Application allows entry/modification of Agency Assets.
   Barcode labels are printed from the EPIC System. State reporting is also built into the EPIC System. Barcode Scanners interface with the EPIC System. The EPIC System replaced the State System CAMS.
- e. Number of users: 75
- f. Agency programs, strategies, or business processes supported: Business Services Program, Financial Services Division
- g. Implementation date: 1999
- h. Date significantly modified: none
- i. Number of technical FTEs for maintenance and support: 0.5 (majority of programming support is contracted through WSU Cooperative Extension)
- j. Planned replacement or modifications: none
- k. Ownership of application: Agency
- 1. Application size and technical characteristics: 130 MB
- m. Interfaces to other major systems: none

1.	Public availability of data (check all that apply):
	Not a public database
	Exempt from public disclosure
	Available by written request
	Documented request procedure on website (provide URL)
	Direct query on website (provide URL)
	GIS online mapping (provide URL)

### 6. Contracts and Projects System (CAPS)

- a. Application owner: Brian Fairley, Director's Office, Operations, Information Technology Services (Project Manager)
- b. Customer/business area owner: Brian Fairley, Director's Office, Operations, Information Technology Services (data steward)
- c. Application type: CAPS Classic Client-based Visual Basic 6 user interface with a MS SQL Server database. CAPS Financial Web-based (Java) user interface with a MS SQL Server database.
- d. Description: User interface allows users to manipulate contract and project related data and build program spending plans, within the limits of Agency approved business rules.
- e. Number of users: Internal: 500, External: 0
- f. Agency programs, strategies, or business processes supported: Supports Agency-wide administrative and processing processes associated with contracts, projects and spending plans.
- g. Implementation date: 2004
- h. Date significantly modified: Fall 2005 CAPS Classic (v2.2) and CAPS Financial (v1.x) implemented September 2005 currently being modified (v2.x) to integrate with OFM's The Allotment System (TALS).
- i. Number of technical FTEs for maintenance and support: 0 (unable to document time spent by ITS staff to support users)
- j. Planned replacement or modifications: Spending plan module has being implemented for state funded spending plans. Modifying salary and benefit data source to OFM's Salary Project System (SPS) data and adding contract-related spending plans.
- k. Ownership of application (Agency, DIS, vendor facility): Agency
- 1. Application size and technical characteristics: CAPS Classic executable file: 2.5MB; Directory (associated files on local drive): 56.8 MB.
- m. Interfaces to other major systems: AFRS, OFM SPS, OFM TALS-AMR.

n.	Public availability of data (check all that apply):
	Not a public database     ■
	Exempt from public disclosure
	Available by written request
	Documented request procedure on website (provide URL)
	☐ Direct query on website (provide URL)
	GIS online mapping (provide URL)

### 7. Info-Cop

- a. Application owner: Enforcement Program
- b. Customer/business area owner: Enforcement Program
- c. Application type:Client/Server, Third-party application/Sequel
- d. Description: Info-Cop is an application that enables Fish and Wildlife Officers to make inquires to Criminal Justice



**Figure 3-5.** Info-Cop provides Enforcement staff with fast, accurate data. (photo credit: Info-Cop)

Databases. The application allows officers to make entries into the application database, which is linked to the information from the criminal justice databases. This allows the comments made by an officer to be made available when the subject or vehicle is the result of a future inquiry. In addition, officers post their current location and /or status to facilitate operations and officer safety. The application also provides chat and message functionality to application users.

- e. Number of users: Internal: 135, External: None
- f. Agency programs, strategies, or business processes supported: Supports Strategic Plan Objective #2 "Protect, restore and enhance fish and wildlife populations and habitat"; Activity #9 "Ensure Compliance with WDFW Regulations"; Objective #3 "Provide excellent professional service; and Activity #22 "General Law Enforcement".
- g. Implementation date: 2004
- h. Date significantly modified: N/A
- i. Number of technical FTEs for maintenance and support: 1
- j. Planned replacement or modifications: None
- k. Ownership of application (Agency, DIS, vendor facility):
  Agency/Enforcement Program (Purchased with USDOJ COPS Grant funds).
- 1. Application size and technical characteristics: Client application: 8.5 MB; Server side: SQL Database.

m.	Interfaces to other major systems: Communication to Washington State Patrol ACCESS Communications switch via DIS Inter-governmental
	Network. Access to Info-Cop in the field is provided by a NetMotion appliance.
n.	Public availability of data (check all that apply):
	Not a public database
	Exempt from public disclosure
	Available by written request
	Documented request procedure on website (provide URL)
	Direct query on website (provide URL)
	GIS online mapping (provide URL)

### 8. Vehicle Mileage Tracking System (VMTS)

- a. Application owner: Shawn Brown, Director's Office, Operations, Information Technology Services (data steward)
- b. Customer/business area owner: Karen McManus, Business Services Program, Financial Services Division, General Accounting Office
- c. Application type: PowerBuilder 10.0
- d. Description: Application allows entry/modification of Agency Vehicles and Credit Cards. Each vehicle is assigned a operating master index code referred to as the "Home Code". The VMTS System downloads AFRS coding daily and has the capability to refresh manually as needed. Mileage expenditures are charged to the appropriate master index code after the collection of mileage information via the Web based Mileage collection application. The Voyager Credit Card bill is also processed via the VMTS System to charge the appropriate expenditure master index with credit card charges. The Journal Voucher is submitted electronically via the IBM mainframe after FTE file to the IBM Mainframe. Safeguards are in place to ensure expired expenditure codes cannot be used. Email is incorporated in VMTS as a way of communicating with the vehicle contacts and program contacts. The VMTS System has multiple reports available for management and journal voucher backup. The VMTS System replaced an agency mainframe system.
- e. Number of users: PowerBuilder (6), Web App (567)
- f. Agency programs, strategies, or business processes supported: Financial Services Division, Business Services Program
- g. Implementation date: 2001
- h. Date significantly modified: none (upgraded to PowerBuilder 10 in 2005)
- i. Number of technical FTEs for maintenance and support: 0.25
- j. Planned replacement or modifications: None
- k. Ownership of application: Agency
- 1. Application size and technical characteristics: 20 MB
- m. Interfaces to other major systems: AFRS Master Accounting information

Public availability of data (check all that apply):
Not a public database
Exempt from public disclosure
Available by written request
Documented request procedure on website (provide URL)
☐ Direct query on website (provide URL)
GIS online mapping (provide URL)

# 9. Enforcement Activity Reporting System (EARS)

- a. Application owner: Enforcement Program
- b. Customer/business area owner:
  - Chief Bruce Bjork Enforcement Program (business process owner)
  - Mike Keeling Director's Office, Operations, Information Technology Services (code responsibility)
- c. Application type: Web-enabled front end (Java Swing); SQL back end.
- d. Description: EARS is an in-house system for reporting Enforcement Officer time spent on various activities during a particular 28-day reporting period. (EARS contains does not interface with the statewide payroll reporting system.)



Figure 3-6. EARS provides a convenient way for WDFW Enforcement officers to report their activities.

- e. Number of users: 150
- f. Agency programs, strategies, or business processes supported: Enforcement program.
- g. Implementation date: 2003
- h. Date significantly modified: Spring 2007
- i. Number of technical FTEs for maintenance and support: 0.1
- j. Planned replacement or modifications: None planned.
- k. Ownership of application (Agency, DIS, vendor facility): Agency
- 1. Application size and technical characteristics: 45MB. Java/Tomcat/Apache/SQL (see section 3.H for database information).
- m. Interfaces to other major systems: WDFW LDAP used for authentication.

n.	Public availability of data (check all that apply):
	Not a public database
	Exempt from public disclosure
	Available by written request
	Documented request procedure on website (provide URL)
	Direct query on website (provide URL)
	GIS online mapping (provide URL)

#### 10. Habitat Work Schedule

- a. Application owner: Interlocking Software Poulsbo, WA.
- b. Customer/business area owner: Erik Neatherlin, Intergovernmental Resource Management/Environmental Policy (Project Manager)
- c. Application type: Web-based (.NET) user interface with an Oracle database backend.
- d. Description: Habitat Work Schedule (HWS) will be a centralized webbased tool that will help WA State Lead Entities and others interested in salmon recovery map habitat restoration projects and track the progress of recovery plan implementation.
- e. Number of users: 220
- f. Agency programs, strategies, or business processes supported: Salmon recovery, Watershed stewardship
- g. Implementation date: Complete 12/07
- h. Date significantly modified: Phase 2 In progress planned for Q4 2008
- i. Number of technical FTEs for maintenance and support: Vendor supplied
- j. Planned replacement or modifications: We are in the process of enhancing the HWS Public Portal with better maps and making several other enhancements to the user interface and database based on initial user feedback.
- k. Ownership of application (Agency, DIS, vendor facility): Vendor (Interlocking Software, Poulsbo, WA)
- 1. Application size and technical characteristics:

HWS Application: 983 MBHWS Public Portal: 194 MB

• HWS Database: 750 MB (approximate)

User Project Files: 3.12 GB
User File Repository: 2 GB
User GIS Project Data: 150 MB

• GIS Basemap Imagery: 70 GB (approximate)

m. Interfaces to other major systems: RCO (formerly IAC) PRISM

n. Public availability of data (check all that apply):	
Not a public database	
Exempt from public disclosure	
Available by written request	
Documented request procedure on website (	provide URL)
Direct query on website: <a href="http://hws.ekosyste">http://hws.ekosyste</a>	m.us
GIS online mapping: <a href="http://hws.ekosystem.u">http://hws.ekosystem.u</a>	<u>S</u>

## 11. Computerized Maintenance Management System (CMMS)

- a. Application owner:
  - Doug Goodart, Director's Office, Operations, Information Technology Services (data steward)
  - Mike Keeling, Director's Office, Operations, Information Technology Services (project manager)
  - Tero Consulting, Ltd. (code responsibility) http://www.teroconsulting.com
- b. Customer/business area owner:
  - Fleet: Ross Fuller, Director's Office
  - Facilities: Glenn Gerth, Capital and Facilities Management
- c. Application type: Web-enabled application (.NET); Microsoft SQL Server database
- d. Description: WDFW has utilized Tero Consulting's "Web Work"
  Computerized Maintenance Management System (CMMS) to comply with
  the fleet management standards mandated by Executive Order 05-01 and
  to comply with the facilities management standards mandated by the
  legislature and following the guidelines of the "Berk Report".
- e. Number of users: 60
- f. Agency programs, strategies, or business processes supported: Operational excellence.
- g. Implementation date: Spring 2007.
- h. Date significantly modified: Phase 2 went online during Summer 2008.
- i. Number of technical FTEs for maintenance and support: 0.25
- j. Planned replacement or modifications: There is a potential, at some point in the future, for this application to automate agency purchasing functions.
- k. Ownership of application: Tero (application); WDFW (data)
- Application size and technical characteristics:
   Technical characteristics for this .NET application are available from Tero
   Consulting.
   http://www.teroconsulting.com/fleet.asp

m.	Interfaces to other major systems: VMTS, EPIC, Voyager credit card, DOT (fuel data), HRMS.
n.	Public availability of data (check all that apply):
	Not a public database
	Exempt from public disclosure
	Available by written request
	Documented request procedure on website (provide URL)
	Direct query on website (provide URL)
	GIS online mapping (provide URL)

## 12. Cell Phone Management System

- a. Application owner:
  - Mike Keeling, Director's Office, Operations, Information Technology Services (project manager)
  - Doug Goodart, Director's Office, Operations, Information Technology Services (data steward, code responsibility)
- b. Customer/business area owner: Laura Burbank, Business Services Program, Financial Services Division
- c. Application type:
  - CPMS Web (Browser) based Java Server Pages (JSP) with a MS SQL Server database
  - CPMS Import Admin Client-based Java (Swing) user interface with a MS SQL Server database.
- d. Description:
  - CPMS Import Admin allows import of data from Cell Phone Vendors.
  - CPMS allows entry/modification of Agency cell phone information. Each vehicle is assigned a operating master index code. The CPMS System downloads AFRS coding daily and has the capability to refresh manually as needed. Expenditures are charged to the appropriate master index. The cell phone bills are processed via CPMS to charge the appropriate expenditure master index with cell phone charges. Creates a Journal Voucher as an MS Excel file. Safeguards are in place to ensure expired expenditure codes cannot be used. Email is incorporated in CPMS as a way of communicating with the cell phone contacts and program contacts. CPMS has multiple reports available for management.
- e. Number of users: CPMS Import Admin 1, CPMS 1000
- f. Agency programs, strategies, or business processes supported: Operational excellence.
- g. Implementation date: 2005
- h. Date significantly modified: none
- i. Number of technical FTEs for maintenance and support: 0.25
- j. Planned replacement or modifications: Adding module to manage PBX, SCAN and SCANPLUS phone information

Ownership of application: WDFW k. 1. Application size and technical characteristics: CPMS - JAVA WAR file; Directory (associated files on local disk): 983 KB CPMS Import Admin – JAVA JAR file; exe: 41 KB m. Interfaces to other major systems: WDFW LDAP used for authentication Public availability of data (check all that apply): n. Not a public database Exempt from public disclosure Available by written request Documented request procedure on website (provide URL) Direct query on website (provide URL) GIS online mapping (provide URL)

#### H. Database Information

DIS' *Information Technology Portfolio Management Standards* states that mission critical databases support high risk application systems. With a mission critical database, even short-term loss of the functionality provided by the application and database would have significant negative impact on:

- The health or safety of the public or state workers;
- Income maintenance for citizens or government employees,
- Payments to vendors for goods and services; or
- The legal or fiscal integrity of state operations.

Databases deemed mission critical to WDFW business functions include the following:

- Auxiliary Fish Catch Record System (AFCRS) see 3.H.1.
- Licenses and Fish Tickets (LIFT) see 3.H.2.
- TotalTime see 3.H.3.
- Wildlife Survey Data Management (WSDM) System (see 3.H.4). (new)
- Hydraulic Permit Management System (HPMS) see 3.H.5.
- Cell Phone Management System see 3.H.6
- Personnel Database see 3.H.7.
- PHS Polygon Database (PHSPOLY) see 3.H.8.
- Computerized Maintenance Management System (CMMS) see 3.H.9.
- Washington Interactive License Database (WILD) see 3.H.10.
- Equipment and Property Inventory Control (EPIC) see 3.H.11.
- Contracts and Projects System (CAPS) see 3.H.12.
- Info-Cop see 3.H.13.
- Vehicle Mileage Tracking System (VMTS) see 3.H.14.

- Sport Catch Harvest Data (CRC) see 3.H.15.
- Hatchery Data System see 3.H.16.
- Spawning Ground Survey System see 3.H.17.
- Washington Lakes and Rivers Information System (WLRIS) see 3.H.18.
- SSHIAP Database (Segments) see 3.H.19.
- Local Habitat Assessment Database see 3.H.20.
- Intensively Monitored Watersheds Database see 3.H.21.
- Fish Passage and Diversion Screening Inventory Database see 3.H.22.
- Enforcement Activity Reporting System (EARS) see 3.H.23
- Habitat Work Schedule see 3.H.24.

# 1. Auxiliary Fish Catch Record System (AFCRS - QuickReports)

- a. Database commercial name: MS Access (Windows)
- b. List of applications supported: MS Access Applications QuickSoft.mdb, QuickSoft\_NWIFC\_DataExchange.mdb
- c. High-level description/type of data collected: In-season commercial salmon, steelhead, sturgeon, and Columbia River smelt summary catch data for Washington waters. Data source is commercial fish tickets, treaty data file input records, and non-treaty ticket data reported by dealers via phone or fax.
- d. Location (Agency, DIS, vendor facility): Agency
- e. Ownership of database: Susan Markey, Fish Program (data steward)
- f. Size of database (in terms of storage requirements): 110 MB
- g. Number of records in database: Annual data tables are 10,000 records.
- h. Frequency with which records are added, modified, and deleted: Daily bi-weekly, depending on fishing season
- i. Backup frequency: Network server MS Access data files backed up in routine agency server backup process.

j.	Public availability of data (check all that apply):
	Not a public database
	Exempt from public disclosure
	Available by written request
	Documented request procedure on website (provide URL)
	Direct query on website (provide URL)
	GIS online mapping (provide URL)

# 2. Licenses and Fish Tickets (LIFT)

- a. Database commercial name: Sybase
- b. List of applications supported: WDFW commercial licensing, WDFW Fish Ticket catch accounting, NMFS/NOAA PacFIN research database, various other departmental and external databases.
- c. High-level description/type of data collected: Commercial fishing license sales and transfers, catch data statistics based on species / geographic area / capture-method / date / vessel / person / etc.
- d. Location (Agency, DIS, vendor facility): Agency
- e. Ownership of database:
  - Bill Joplin, Director's Office Operations, Licenses Division (data steward licenses);
  - Lee Hoines, Director's Office Operations, IT Services (data steward fish tickets);
  - Bernie Triance, Director's Office Operations, IT Services (code responsibility)
- f. Size of database (in terms of storage requirements): Operational and reporting requirements are roughly 4.4 GB.
- g. Number of records in database: 12 million
- h. Frequency with which records are added, modified, and deleted: Daily
- i. Backup frequency: Daily

j.	Public availability of data (check all that apply):
	Not a public database
	Exempt from public disclosure
	Available by written request
	Documented request procedure on website (provide URL)
	Direct query on website (provide URL)
	GIS online mapping (provide URL)

#### 3. TotalTime

- a. Database commercial name: MS SQL Server, Novell LDAP
- b. List of applications supported: Total Time (see also 3.G.2)
- c. High-level description/type of data collected: Timesheet data, Personnel Data (hours worked, leave, personnel profile)
- d. Location (Agency, DIS, vendor facility): Agency
- e. Ownership of database: Shawn Brown, Director's Office, Operations, IT Services (data steward)
- f. Size of database: 200MB (data space allocation).
- g. Number of records in database: 24 tables are associated with the application, with the largest containing 650,000+ records.
- h. Frequency with which records are added, modified, and deleted: Daily
- i. Backup frequency: Daily, via WDFW automated network backup process.

j.	Public availability of data (check all that apply):
	Not a public database
	Exempt from public disclosure
	Available by written request
	Documented request procedure on website (provide URL)
	☐ Direct query on website (provide URL)
	GIS online mapping (provide URL)

# 4. Wildlife Survey Data Management (WSDM) System (new)

- a. Database commercial name: Microsoft SQL
- b. List of applications supported: WSDM supports the marbled murrelets, spotted owls, heritage, and herps datasets.
- c. High-level
  description/type of data
  collected: The WSDM
  database is the corporate
  database for wildlife
  observational data for
  both game and non-game
  species.

Data is entered into the database by the wildlife data stewards, who enter and manage data on a perspecies basis. Fish and Habitat will also enter data into this database in the future.



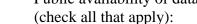
Figure 3-7. Spotted owl (Strix occidentalis).

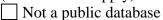
- d. Location (Agency, DIS, vendor facility): Agency
- e. Ownership of database:
  - Marbled Murrelets and Butterflies Data: Jane Jenkerson, Wildlife Program (database steward)
  - Owls/Reptiles/Amphibians Data: Lori Salzer, Wildlife Program (database steward)
  - General T&E (raptors, occprod) Data: Gretchen Blatz, Wildlife Program
  - Randy Kreuziger, Director's Office Operations, IT Services (geodatabase administrator)
- f. Size of database (in terms of storage requirements): ~2.5 GB.
- g. Number of records in database: In excess of 150,000 (relational SDE geodatabase containing six feature classes and 25 tables).

h.	Frequency with which records are added, modified, and deleted: Daily
i.	Backup frequency: Daily through automated corporate backup system.
j.	Public availability of data (check all that apply):  Not a public database  Exempt from public disclosure  Available by written request  Documented request procedure on website (provide URL)  Direct query on website (provide URL)  GIS online mapping (provide URL)

# 5. Hydraulic Permit Management System (HPMS)

- a. Database commercial name: MS SQL Server
- b. List of applications supported: HPA approval process, HPA enforcement process
- c. High-level description/type of data collected: Information is collected from HPAs, letters, on-site visits and applications. Current data (1989 to present) has been converted to MS SQL Server.
- d. Location (Agency, DIS, vendor facility): Agency
- e. Ownership of database:
  Debbie Wells, Director's
  Office, Operations,
  Information Technology
  Services (data steward)
- f. Size of database: 500 MB.
- g. Number of records in database: 291,200
- h. Frequency with which records are added, modified, and deleted: Daily/weekly
- i. Backup frequency: Daily
- j. Public availability of data





Exempt from public disclosure

Available by written request

Documented request procedure on website (provide URL)

 $\square$  Direct query on website (in progress)

GIS online mapping (provide URL)



**Figure 3-8.** Drainage culvert projects are one type of activity contained in the HPMS database.

## 6. Consolidated Phone Management System

- a. Database commercial name: Microsoft SQL
- b. List of applications supported: Cell Phone Management System (see 3.G.12)
- c. High-level description/type of data collected: Billing information for WDFW-owned cell phones
- d. Location (Agency, DIS, vendor facility): Agency
- e. Ownership of database:
  - Laura Burbank, Financial Services (business process owner)
  - Doug Goodart, Information Technology Services (data steward)
- f. Size of database (in terms of storage requirements): 1200 MB (server allocation)
- g. Number of records in database: 33 tables are associated with the application, with the largest containing 1,700,000+ records
- h. Frequency with which records are added, modified, and deleted:

  Daily (most new records are added shortly after the receipt of the monthly cell phone billing data).
- i. Backup frequency: Daily (WDFW network backup process)

j.	Public availability of data (check all that apply):
	Not a public database
	Exempt from public disclosure
	Available by written request
	Documented request procedure on website (provide URL)
	Direct query on website (provide URL)
	GIS online mapping (provide URL)

#### 7. Personnel Database

- a. Database commercial name: Microsoft Access WDFW\_HRMS: WDFW Human Resource Management System (as opposed to the DOP HRMS system)
- b. List of applications supported: Standalone; Ad-hoc reports used by agency managers.
- c. High-level description/type of data collected: Human resource actions, tracking and workflow management; Safety and injured worker tracking and management; Employee training tracking; Correspondence generation (appointment letters, reminder and tracking letters).
- d. Location (Agency, DIS, vendor facility): Agency
- e. Ownership of database: Penny Warren, Director's Office, Operations, Human Resources Office (data owner);
  Peter Sweet, Director's Office, Operations, IT Services (data steward)
- f. Size of database (in terms of storage requirements): 300 MB
- g. Number of records in database: 64 tables; > 300,000 records
- h. Frequency with which records are added, modified, and deleted: Daily.
- i. Backup frequency: Daily

j.	Public availability of data (check all that apply):
	Not a public database
	Exempt from public disclosure
	Available by written request
	Documented request procedure on website (provide URL)
	Direct query on website (provide URL)
	GIS online mapping (provide URL)

# 8. PHS Polygon Database (PHSPOLY, PHSPTS, ZAPPOLY)

- a. Database commercial name: ArcGIS and ARCSDE (Spatial Database Engine)\SQLServer RDBMS
- b. List of applications supported: Ad hoc extractions are used to help answer 500-600 annual requests for information from the general public. The database also supplies information to Habitat, Wildlife, and Fish Program staff for HPA, forest practices act, and SEPA reviews.
- c. High-level description: Database contains polygonal information about habitats and species defined as priorities for management, conservation, and preservation.
- d. Location (Agency, DIS, vendor facility): Agency
- e. Ownership of database: Habitat Program: David Price (business process owner); Terry Johnson (data steward)
- f. Size of database (in terms of storage requirements): 3.4 GB

#### ArcGIS:

the year)

- PHSPOLY Database (ArcGIS feature class and tables located in GeoLib and in the PHSDIGI/PHS\_Mapping\_and\_Attribute\_Entry workspace):
   23223 total polygons in the PHSPOLY feature class, 4221 polygons in the PHSREGION feature class, 37549 records in the PHSPOLY\_XREF table, 5610 records in the PHSEO table, 5610 Records in the PHSDSCRP table, 8199 records in the PHSSRC table, and 2785 records in PHSLULC table in 1 geodatabase (master\_database.mdb) in 1 workspace (number of total polygons will vary throughout the year) (135MB size will vary throughout
- PHS\_Mapping\_and\_Attribute\_Entry PHS Digitizing Workspace (located at /resdat/gis\_data\_mgmt/PHS\_Mapping\_and\_Attribute\_Entry):
   3 permanent upper-level workspaces, 4 permanent geodatabases, and at least 8 permanent files. There will be various temporary workspaces, geodatabases, and files present during the year. (484)

MB - though size will vary throughout the year)

- Attribute\_Menu PHS Update Attribute Entry Menu Workspace (located in the PHS\_Mapping\_and\_Attribute\_Entry workspace): Directory storing the Python and Boa Constructor scripts for updating the attribute tables of the PHSPOLY database. (219 KB – size will vary throughout the year)
- Misc\_mxds PHS ArcGIS Miscellaneous Map Document
  Workspace (located in the PHS\_Mapping\_and\_Attribute\_Entry
  workspace):
  Directory storing miscellaneous map documents for updating the
  PHSPOLY database. (1.29 MB size will vary throughout the
  year)
- Phs\_management\_scripts PHS Update Database Scripts
   Workspace (located in the PHS\_Mapping\_and\_Attribute\_Entry
   workspace):
   Directory storing the Python and Boa Constructor scripts for
   updating the feature classes of the PHSPOLY database. (15.3 KB)
- Master\_database.mdb Master PHS database (located in the PHS\_Mapping\_and\_Attribute\_Entry workspace):
   ArcGIS geodatabase storing the master copies of the PHSPOLY database feature classes and tables. Currently 2 feature classes and 5 tables in the geodatabase. (135 MB)
- Phs\_updates.mdb PHS update database (located in the PHS\_Mapping\_and\_Attribute\_Entry workspace): ArcGIS geodatabase storing the feature classes undergoing updates. Currently 1 permanent feature classes, 1 permanent topology, and various temporary feature classes and tables in the geodatabase. (80 MB)
- Phs\_attribute\_entry.mdb –PHS update database for entering the new attribute information (located in the PHS\_Mapping\_and\_Attribute\_Entry workspace):
   ArcGIS geodatabase storing attribute tables in which new attribute information is entered. Currently 17 permanent tables in the geodatabase. (10 MB)
- archive\_database.mdb –PHS update database for archiving the old PHS feature class and attribute tables (located in the PHS\_Mapping\_and\_Attribute\_Entry workspace): ArcGIS geodatabase storing archived feature classes and attribute tables. Currently 11 permanent feature classes in the geodatabase. (168 MB)

#### ArcSDE:

- PHSPOLY Polygon Feature Class (ArcSDE data layer stored on SQLServer RDBMS):
   23223 total polygons in 1 data layer (number of total polygons will vary throughout the year) (100 MB size will vary throughout the year)
- PHSREGION Overlapping Polygon Feature Class (ArcSDE data layer stored on SQLServer RDBMS):
   4221 polygons) in 1 data layer (number of total polygons will vary throughout the year). (30 MB size will vary throughout the year)
- PHS Attribute Tables (stored on SQLServer RDBMS):
   PHSPOLY\_XREF (polygon cross-reference table for PHSPOLY) 37338 records; PHSEO (general information table) 5610 records; PHSDSCRP (descriptive information) 5610 records; PHSSRC (sources of information) 8199 records; PHSLULC (land use/land cover information) 2785 records, EOCODE\_TBL (eocode descriptions) 942records, and CRIT\_TBL (mapping criteria code descriptions) 21 records.
- g. Number of records in database: See above
- h. Frequency with which records are added, modified, and deleted: Several times a year.
- i. Backup frequency: Daily via agency automated server backup system.

j.	Public availability of data (check all that apply):
	Not a public database
	Exempt from public disclosure
	Available by written request
	Documented request procedure on website
	(http://wdfw.wa.gov/hab/release.htm)
	Direct query on website (provide URL)
	GIS online mapping (provide URL)

# 9. Computerized Maintenance Management System (CMMS)

- a. Database commercial name: Microsoft SQL.
- b. List of applications supported: Web Work (WDFW Fleet Management)
- c. High-level description/type of data collected: Fleet and facilities management. This includes information pertaining to inventory, service, repair records, work orders, and scheduled maintenance.
- d. Location (Agency, DIS, vendor facility): Vendor facility (B.C., Canada)
- e. Ownership of database:
  - Ross Fuller, Director's Office (business process owner)
  - Doug Goodart, Director's Office, Operations, Information Technology Services (data steward)
  - Tero Consulting, Ltd. (database provider) <a href="http://www.teroconsulting.com">http://www.teroconsulting.com</a>
- f. Size of database (in terms of storage requirements): Unknown (vendor managed)
- g. Number of records in database: > 5,000
- h. Frequency with which records are added, modified, and deleted: Daily
- i. Backup frequency: Daily

j.	Public availability of data (check all that apply):
,	Not a public database 11 37
	Exempt from public disclosure
	Available by written request
	Documented request procedure on website (provide URL)
	Direct query on website (provide URL)
	GIS online mapping (provide URL)

# 10. Washington Interactive License Database (WILD)

- a. Database commercial name: Sybase, SQL Server, Oracle
- b. List of applications supported: WILD System, WILD replicated database and WILD Reporting System (intranet and internet versions), and various other departmental and external databases.
- c. High-level description/type of data collected: Recreational hunting and fishing license sales data.
- d. Location (Agency, DIS, vendor facility): Agency, DIS, and Outdoor Central vendor facilities
- e. Ownership of database: Bill Joplin, Director's Office, Operations, Licensing Division Manager (business owner); Mike Keeling, Director's Office, Operations, Information Technology Services (data steward)
- f. Size of database (in terms of storage requirements): Operational and reporting requirements are roughly 70 GB.
- g. Number of records in database: 143,485,470
- h. Frequency with which records are added, modified, and deleted: Near real-time (at vendor)
- i. Backup frequency: Daily (to Weekly)

J.	Public availability of data (check all that apply):
	Not a public database     ■
	Exempt from public disclosure
	Available by written request
	Documented request procedure on website (provide URL)
	☐ Direct query on website (provide URL)
	GIS online mapping (provide URL)

# 11. Equipment and Property Inventory Control (EPIC)

a.	Database name: Microsoft Visual FoxPro 8.0
b.	List of applications supported: EPIC (see also 3.G.5.)
c.	High-level description/type of data collected: Asset, location and cost information about WDFW-owned capital equipment and property.
d.	Location (Agency, DIS, vendor facility): Agency
e.	Ownership of database:
	<ul> <li>Business Services Program, Financial Services Division (business owner)</li> </ul>
	• Shawn Brown, Director's Office, Operations, IT Services Division (data steward)
f.	Size of database (in terms of storage requirements): 100 MB
g.	Number of records in database: 32,433
h.	Frequency with which records are added, modified, and deleted: Daily
i.	Backup frequency: Daily
j.	Public availability of data (check all that apply):  Not a public database  Exempt from public disclosure  Available by written request  Documented request procedure on website (provide URL)  Direct query on website (provide URL)  GIS online mapping (provide URL)

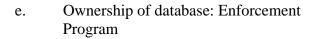
# 12. Contracts and Projects System (CAPS)

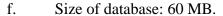
- a. Database commercial name: MS SQL Server
- b. List of applications supported: CAPS Classic, CAPS Financial
- c. High-level description/type of data collected: Contracts and projects data (financial, legal, and administrative)
- d. Location (Agency, DIS, vendor facility): Agency
- e. Ownership of database: Brian Fairley, Director's Office Operations, Information Technology Services (data steward).
- f. Size of database: CAPS Classic 900Mb, CAPS Financial 500 Mb
- g. Number of records in database: There are over 90 tables with varying record counts (several thousand).
- h. Frequency with which records are added, modified, and deleted: Daily
- i. Backup frequency: Daily

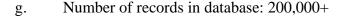
Public availability of data (check all that apply):
Not a public database     ■
Exempt from public disclosure
Available by written request
Documented request procedure on website (provide URL)
☐ Direct query on website (provide URL)
GIS online mapping (provide URL)

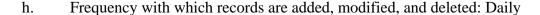
# 13. Info-Cop

- a. Database commercial name: SQL
- b. List of applications supported: Info-Cop Application
- c. High-level description/type of data collected: Officer's status entries, inquires, responses, chat and messages of officers utilizing the application.
- d. Location (Agency, DIS, vendor facility):
  Agency

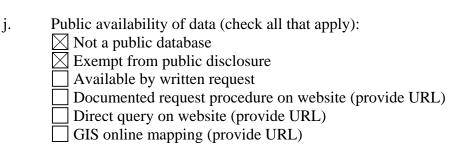








i. Backup frequency: Daily





**Figure 3-9.** Mobile computer mounted in vehicle of WDFW Enforcement officer.

# 14. Vehicle Mileage Tracking System (VMTS)

a.	Database name: Sybase
b.	List of applications supported: VMTS
c.	High-level description/type of data collected: Mileage and credit card cost information for WDFW-owned vehicles and other gas/diesel operated equipment.
d.	Location (Agency, DIS, vendor facility): Agency
e.	Ownership of database: Financial Services Division, Business Services Program (business owner); Data Management Unit, IT Services Division Business Services Program – Shawn Brown (data steward)
f.	Size of database: 150 MB (server allocation)
g.	Number of records in database: 917,000
h.	Frequency with which records are added, modified, and deleted: Daily. (Most new records are added shortly after the last workday of each month.)
i.	Backup frequency: Daily
j.	Public availability of data (check all that apply):  Not a public database  Exempt from public disclosure  Available by written request  Documented request procedure on website (provide URL)  Direct query on website (provide URL)  GIS online mapping (provide URL)

# 15. Sport Catch Harvest Data (CRC)

a.	Database Commercial name: MS Access (Windows)
b.	List of applications supported: None
c.	High-level description/type of data collected: Estimated sport harvest - salmon, steelhead, and sturgeon
d.	Location (Agency, DIS, vendor facility): Agency
e.	Ownership of database: Eric Kraig, Fish Program (data steward)
f.	Size of database (in terms of storage requirements): 21 MB
g.	Number of records in database: app. 42,000 records.
h.	Frequency with which records are added, modified, and deleted: Annual catch data added; occasional revisions.
i.	Backup frequency: MS Access data files backed up in routine agency server backup process.
j.	Public availability of data (check all that apply):  Not a public database Exempt from public disclosure Available by written request Documented request procedure on website (provide URL) Direct query on website (provide URL) GIS online mapping (provide URL)

a.

i.

j.

# 16. Hatchery Data System

b.	List of applications supported: Standard retrieval, error-check and summarization reports designed for internal use only (MS Access) (Transitioning to SQL Server in Fall of 2008)
c.	High-level description/type of data collected: adult salmonid returns to WDFW hatcheries; eggs taken, disposition of adult carcasses, juveniles reared and released by size, age, species, stock
d.	Location (Agency, DIS, vendor facility): Agency
e.	Ownership of database: Brodie Cox, Fish Program (data steward)
f.	Size of database (in terms of storage requirements): 6 GB
g.	Number of records in database: 392,352
h.	Frequency with which records are added, modified, and deleted: Daily to weekly, depending on time of year and particular dataset

Database Commercial name: MS Access (Windows)

☐ Exempt from public disclosure
☐ Available by written request\*
☐ Documented request procedure on website (provide URL)
☐ Direct query on website (provide URL)
☐ GIS online mapping (provide URL)

Backup frequency: Monthly, to CD-ROM

Not a public database

Public availability of data (check all that apply):

\* Some data available via Agency web site (i.e. Weekly planting reports): <a href="http://wdfw.wa.gov/fishcorn.htm">http://wdfw.wa.gov/fishcorn.htm</a>

# 17. Spawning Ground Survey System

Database Commercial name: MS Access (Windows) a. b. List of applications supported: Standard retrieval, error-check and summarization reports designed for internal use only (MS Access) c. High-level description/type of data collected: wild adult salmonid live and dead counts, wild adult redd counts in streams of Washington. d. Location (Agency, DIS, vendor facility): Agency Ownership of database: Gil Lensegrav, Fish Program (data steward) e. f. Size of database (in terms of storage requirements): 200 MB Number of records in database: 300,000+ g. h. Frequency with which records are added, modified, and deleted: Daily to monthly, depending on time of year (peak from January through May) i. Backup frequency: Monthly to CD-ROM during update season j. Public availability of data (check all that apply): Not a public database Exempt from public disclosure X Available by written request Documented request procedure on website: http://www.swim.wa.gov (type "SGS" in search)

Direct query on website (provide URL) GIS online mapping (provide URL)

#### 18. Washington Lakes and Rivers Information System (WLRIS)

- a. Database Commercial name: ESRI ArcInfo (Unix environment)
- b. List of applications supported: Data entry, data check, data retrieval routines for internal use (AML: ArcInfo Macro Language)
- c. High-level description/type of data collected: spatial data representations of the 1:24,000 resolution streams and lakes of Washington state; anadromous and resident fish distribution; known spawning and rearing usage; salmonid stock identification and status (SaSI); agency facilities
- d. Location (Agency, DIS, vendor facility): Agency
- e. Ownership of database: Andrew Weiss, Fish Program (data steward)
- f. Size of database (in terms of storage requirements): 1.87 GB
- g. Number of records in database: 740,126 (includes lookup and other related tables)
- h. Frequency with which records are added, modified, and deleted: Weekly, or as needed
- i. Backup frequency: Nightly/weekly to tape (with Unix systems backups); quarterly to CD-ROM

j.	Public availability of data (check all that apply):
,	Not a public database
	Exempt from public disclosure
	Available by written request
	Documented request procedure on website:
	http://wdfw.wa.gov/hab/release.htm
	☑ Direct query on website:
	http://wdfw.wa.gov/mapping/salmonscape/index.html
	☐ GIS online mapping:
	http://wdfw.wa.gov/mapping/salmonscape/index.html

## 19. SSHIAP Database (Segments)

- a. Database commercial name: ArcView 9 personal geodatabase (MS Access Database), ArcSDE (Spatial Database Engine)\SQLServer RDBMS
- b. List of applications supported: Ad hoc extractions are used to help answer requests for information from the general public. The database also supplies information to Habitat and Fish Program staff for HPA, forest practices act, and SEPA reviews. Stream\_Net is the base layer in the Family Forest & Fish Passage Upstream Habitat Estimator application. Segments and EDT layers are displayed on the SalmonScape IMS application.
- c. High-level description: Segments feature class contains polyline information about stream gradient, confinement, channel habitat, and Rosgen. Stream\_Net is a geometric network with network connectivity and flow direction. Stream\_Net\_Junctions is a network junction layer with one junction at every polyline end. EDT\_pres is a polyline feature class which stores Ecosystem Diagnosis and Treatment Preservation results. EDT\_rest is a polyline feature class that stores Ecosystem Diagnosis and Treatment Restoration results.
- d. Location (Agency, DIS, vendor facility): Agency
- e. Ownership of database: Habitat Program: David Price (business process owner); Ken Pierce (data steward)
- f. Size of database (in terms of storage requirements):

#### ArcView 9 Personal Geodatabase:

- WRIA# Database (ArcView 9 personal geodatabase):
   One personal geodatabase exists for each WRIA. Segments,
   Stream\_Net (geometric network built on segments layer), and
   EDT\_pres & EDT\_rest are contained in this database. The size of
   the database varies depending on the size and stream density of the
   WRIA.
- SSHAIP Staging\_Area Workspace:
   Working directories for updating the SSHIAP personal
   geodatabase (contains ArcMap projects and WRIA# personal
   geodatabase). Each personal geodatabase contains a segments,
   Stream\_Net, and Stream\_Net\_Juctions feature class split at the
   WRIA boundary. WRIAs 22- 29 contain EDT\_pres and EDT\_rest
   feature classes. There is one directory for each WRIA (size of
   directory will vary depending on WRIA). Size of Staging\_Area
   directory: 19 GB.

 SSHAIP Statewide Workspace: Working directory for merged statewide SSHIAP layers (12 GB)

#### ArcSDE:

- Segments Polyline Feature Class (ArcSDE data layer stored on SQLServer RDBMS): 1043377 total polylines in 1 database.
- EDT\_pres Polyline Feature Class (ArcSDE data layer stored on SQLServer RDBMS): 5745 total polylines in 1 database.
- EDT\_rest Polyline Feature Class (ArcSDE data layer stored on SQLServer RDBMS):
   17279 total polylines in 1 database.
- g. Number of records in database: See above
- h. Frequency with which records are added, modified, and deleted: As changes get made to the agencies hydro layer or more EDT data becomes available.
- i. Backup frequency: Daily via agency automated backup system.

j.	Public availability of data:
	Not a public database
	Exempt from public disclosure
	Available by written request
	Documented request procedure on website
	http://wdfw.wa.gov/hab/release.htm
	Direct query on website (provide URL)
	GIS online mapping (provide URL)

#### 20. Local Habitat Assessment Database

- a. Database commercial name: ArcGIS Desktop: ArcInfo/ArcEdit
- b. List of applications supported: Data models are developed and used to determine a ranking of the current wildlife habitat throughout a county level scale for landscape planning activities by local governments.
- c. High-level description: Data layers are primarily a raster based GRID format and include ecoregional assessment, road density, and land conversion. These layers are each similarly ranked from low to high wildlife value, and then digitally combined to derive a composite of information depicting wildlife habitat value. PHS and WDFW Heritage significant areas are then combined with this composite product to produce a final representation of wildlife habitat value.
- d. Location (Agency, DIS, vendor facility): Agency
- e. Ownership of database: Habitat Program: Tim Quinn (business process owner); John Jacobson (data steward)
- f. Size of database (in terms of storage requirements): 500 MB per county and currently includes Kitsap, Whatcom, Thurston, Jefferson, San Juan, and Island Counties, with a partial dataset assembled for Pierce.
- g. Number of records in database: Each data layer is processed to produce a ranking of 1 to 10, with 10 discrete integer value records.
- h. Frequency with which records are added, modified, and deleted: The database model allows at any time for data deletion, updating of existing data, and adding new data as it becomes available.
- i. Backup frequency: Daily via agency automated server backup system.

j.	Public availability of data (check all that apply):
	Not a public database
	Exempt from public disclosure
	Available by written request
	Documented request procedure on website (provide URL)
	Direct query on website (provide URL)
	GIS online mapping (provide URL)

#### 21. Intensively Monitored Watersheds Database

- a. Database commercial name: Microsoft Access
- b. List of applications supported: For use by WDFW personnel, other public agencies, researchers, etc.
- c. High-level description: Intensive and extensive surveys of streams, including smolt, spawner, and redd counts.
- d. Location (Agency, DIS, vendor facility): Agency
- e. Ownership of database: Habitat Program: David Price (business process owner); Kevin Samson (data steward)
- f. Size of database (in terms of storage requirements): N/A (still in developmental stage)
  - Intensive Survey dB: Will hold EMAP-Protocol data collected from summer Intensive Survey, starting from 2004 survey.
  - Extensive Survey dB: Will hold data from on-going Extensive Survey, starting from 2004 survey.
  - Fish Program Data dB:
     Pending. Will hold data from smolt, spawner, and redd surveys.
- g. Number of records in database: N/A (still in developmental stage)
- h. Frequency with which records are added, modified, and deleted: Several times a year.
- i. Backup frequency: Daily via agency automated server backup system.

Public availability of data (check all that apply):
Not a public database
Exempt from public disclosure
Available by written request
Documented request procedure on website:
http://wdfw.wa.gov/hab/imw/index.htm
Direct query on website (provide URL)
GIS online mapping (provide URL)

## 22. Fish Passage and Diversion Screening Inventory Database

- a. Database commercial name: SQL Server back end with MS Access front end
- b. List of applications supported: WDFW uses the data to identify, locate, and prioritize correction of human-made fish passage barriers and unscreened surface water diversions. Data have been provided to SSHIAP, Conservation Commission limiting factors analysis, regional fisheries enhancement groups, counties, cities, tribes, etc for salmon recovery planning. The database also supports the Fish Passage Barrier components of Salmonscape and Streamnet.
- c. High-level description: Database contains information on the fish passage status of human-made instream structures and the screening status of surface water diversions.
- d. Location (Agency, DIS, vendor facility): Agency
- e. Ownership of database: Habitat Program: David Price (business process owner); Brian Benson (data steward)
- f. Size of database (in terms of storage requirements):
  - Tables (SQL Server): 102MB
  - Images (jpeg): 1.92GB
  - Workstations (MS Access) FPDSI user interface; 34 users including 1 administrator, 23 data entry, 10 read only; 5MB each.
- g. Number of records in database: 35,816 in the primary table plus related tables.
- h. Frequency with which records are added, modified, and deleted: Daily.
- i. Backup frequency: Daily via agency automated server backup system.

1.	Public availability of data (check all that apply):
,	Not a public database
	Exempt from public disclosure
	Available by written request
	Documented request procedure on website (provide URL)
	☐ Direct query on website (provide URL)
	GIS online mapping (provide URL)

# 23. Enforcement Activity Reporting System (EARS)

a.	Database	commercial	name:	Microsoft	SO	L.
ч.	Dance	COMMISSION	manie.	TITLETOBOLE	$\sim$	

- b. List of applications supported: Enforcement Activity Reporting System (see also 3.G.9)
- c. High-level description/type of data collected: Enforcement Officer time spent on various activities during a particular 28-day reporting period.
- d. Location (Agency, DIS, vendor facility): Agency
- e. Ownership of database:
  - Chief Bruce Bjork, Enforcement Program (business process owner)
  - Mike Keeling, Director's Office, Operations, IT Services (data steward)
- f. Size of database: 180MB.
- g. Number of records in database: 355,000
- h. Frequency with which records are added, modified, and deleted: Daily
- i. Backup frequency: Daily backup provided by agency automated backup system.

j.	Public availability of data (check all that apply):
	Not a public database
	Exempt from public disclosure
	Available by written request
	Documented request procedure on website (provide URL)
	Direct query on website (provide URL)
	GIS online mapping (provide URL)

#### 24. Habitat Work Schedule

- a. Database commercial name: Interlocking (Oracle) replicated to WDFW (MS SQL Server) on a weekly monthly basis.
- b. List of applications supported: HWS, Environmental Knowledge Organizer (EKO)
- c. High-level description/type of data collected: Data related to salmon habitat restoration location, project type, project status, project goals, funding, stakeholders, etc.
- d. Location (Agency, DIS, vendor facility):
  - Production database is located at vendor facility (Interlocking Software Poulsbo, WA).
  - Replicated database will soon be located at WDFW.
- e. Ownership of database:
  - Erik Neatherlin, Intergovernmental Resource Management/Environmental Policy (Project Manager);
  - Brian Fairley, Director's Office Operations, IT Services (Technical Project Manager)
- f. Size of database: 750 MB (approximate) + 70 GB imagery data
- g. Number of records in database: Thousands. Currently ~ 5000 HWS projects in the database each with several attributes and attached documents.
- h. Frequency with which records are added, modified, and deleted: Daily
- i. Backup frequency: Daily

j.	Public availability of data (check all that apply):
	Not a public database
	Exempt from public disclosure
	Available by written request
	Documented request procedure on website (provide URL)
	Direct query on website: <a href="http://hws.ekosystem.us">http://hws.ekosystem.us</a>
	GIS online mapping: http://hws.ekosystem.us

# 4. Current Technology Project/Investment Summaries

The table below provides summary information on technology investments active in FY2008.

Title	Description	Cost Estimate	FTE's	Schedule	Scope	Business Strategy	Executive Sponsor	Project Manager
Business Systems, Capital Programs	WDFW is automating business systems for fleet and equipment management, facility management, and capital project management. Retained a vendor, TERO Systems, to provide fleet management and facility management.	Spent about \$100K in FY08, for basic configuration and data interfaces.	Agency support, ~1 FTE	Implemented service in FY07, plan to continue to operate and expand user base.	Agency wide, Executive level reporting and review.	Implement processes that produce sound and professional decisions	Joe Stohr, Deputy Dir For Operations. (360) 902-2650 stohrjss@ dfw.wa.gov	Ross Fuller Fleet Manager (360) 902-2655 fullerkf@dfw.wa.gov
Business Systems, Hydraulic Project Approval	HPMS application supports management of hydraulic permits. Release 2 completed. Current work on public data access module and participation in the state IPRMT interagency permitting project.	\$50K for continued small enhancements	Agency IT support, 2 FTEs	Completed Release 2 05/31/07. Public data access by 1/1/09	Business Services, Habitat Program, public applying for permits.	Healthy, diverse and sustainable fish and wildlife populations	Greg Hueckel, Habitat Program Asst. Dir. (360) 902-2416 hueckgjh@dfw.wa.gov	Brian Fairley Project Manager (360) 902-2199 fairlblf@dfw.wa.gov
Business Systems, Recreational Licenses	The WILD system (recreational license sales) replacement project in 2006 resulted in the deployment of a new license sales system to retail sales agents. Most of the core functionality has been delivered, with some items still in progress. The new vendor is Outdoor Central.	The operating and development costs are covered by a transaction fee. Estimated revenue to the system contractor is \$1-2M per year.	Est. 3 FTE during FY08.  Agency will manage some services internally	Essential services now complete. Completion of remaining deliverables is scheduled by January 2009.	Statewide with public impact.	Implement processes that produce sound and professional decisions	Joe Stohr, Deputy Dir for Operations 902-2650, stohrjss@dfw.wa.gov	Bill Joplin Business Services Licenses Manager (360) 902-2302 joplirwj@ dfw.wa.gov

Title	Description	Cost Estimate	FTE's	Schedule	Scope	Business Strategy	Executive Sponsor	Project Manager
IT Enabling Project, Computer System Architecture	Microsoft Migration – convert directory services to state EAD, migrate Groupwise email to DIS Exchange service.	\$1.38M for the Microsoft migration.	Agency IT support – 5 FTE	Desktop software rollout scheduled in FY2009, including EAD and Exchange project in planning phase.	IT personnel agency wide, all employees.	Implement processes that produce sound and professional decisions	Joe Stohr  Deputy Director for Operations (360) 902-2650 stohrjss@dfw.wa.gov	Jim Eby Chief Information Officer (360) 902-2303 ebyjre@dfw.wa.gov
Integrated Project Review and Mitigation Tools (IPRMT)	IPRMT will provide multi- agency tools to integrate the review of projects that need various environmental permits	\$200K for business rule integration, no IT funding this year	Agency support, ~1.5FTE	Integrate Business rules for permits, formulate IT strategy this year.	Multiple agency and external stakeholders	Healthy, diverse and sustainable fish and wildlife populations	Greg Hueckel, Habitat Program Asst. Dir. (360) 902-2416 hueckgjh@dfw.wa.gov	Jim Eby Chief Information Officer (360) 902-2303 ebyjre@dfw.wa.gov

# 5. Planned Projects/Investments

This table captures the major technology investments identified by WDFW as the top priorities for fiscal years 2009, 2010, and 2011.

Title	Description	Cost Estimate	FTE's	Impact on Existing Investments	Schedule	Scope	Business Strategy	Executive Sponsor	Project Manager
Business Systems, Capital Programs Manage- ment	The agency will continue to implement systems with TERO to provide fleet management, facility mgt. and project mgt.	The Capital Programs will invest about \$100K per year in IT Systems and support.	Agency support, ~1 FTE	Potential replacement of existing systems	Partially implemented Will continue to expand use in FY09-11.	Agency wide, Executive level reporting and review.	Implement processes that produce sound and professional decisions	Joe Stohr Deputy Director for Operations (360) 902-2650 stohrjss@dfw.wa .gov	Bill Phillips Capital Pgms Manager (360) 902-28382 phillbep@dfw.wa. gov
Business Systems, Recreational Licenses	The WILD system (recreational license sales) project resulted in the deployment of a new license sales system to retail sales agents. The out-sourced vendor is Outdoor Central.	The operating and development costs are covered by a transaction fee. Estimated revenue earned by the system contractor is \$1.5M per year.	IT support ~3 FTES in FY09- 11.  Agency will manage some services internally	Replaces some existing agency systems with contractor- managed capabilities. Avoids maintenance and upgrade costs.	Completion of a few remaining deliverables is under negotiation.  Operational status will include ongoing maintenance and upgrade performed by the vendor.	Statewide with public impact.	Implement processes that produce sound and professional decisions	Joe Stohr Deputy Director for Operations (360) 902-2650 stohrjss@dfw.wa .gov	Bill Joplin Business Services Licenses Manager (360) 902-2302 joplirwj@ dfw.wa.gov
IT Enabling Project, WDFW Computer Systems Architecture	Activities in 09- 11 include continued implementation of Active Directory, and Exchange, and replacing obsolete servers and network equipment	Requested maintenance funding for FY 09-11 of \$1.38M for AD and Exchange and for equipment replacement.	Agency IT support expect 3.0 FTES	Keeps WDFW architecture and infrastructure in step with state standards	Expect to implement AD in FY09, and Exchange in FY09.  Equipment replacement ongoing in FY09-11.	Agency wide, interfaces with state systems	Implement processes that produce sound and professional decisions	Joe Stohr Deputy Director for Operations (360) 902-2650 stohrjss@dfw.wa .gov	Jim Eby Chief Information Officer (360) 902-2303 ebyjre@dfw.wa. gov Angie Ragan (360)902-2309 sherrams@ dfw.wa.gov

Title	Description	Cost Estimate	FTE's	Impact on Existing Investments	Schedule	Scope	Business Strategy	Executive Sponsor	Project Manager
Business Systems, LIFT System – Future Direction	LIFT manages commercial licenses and fish tickets from commercial fishing. LIFT is rapidly becoming obsolete technology and does not match the current IT architecture direction.	The cost estimate and strategy for LIFT replacement are under development. Funding has not been identified.	No net change	Standardizes IT architecture. Replaces obsolete technology. Reduces maintenance costs.	Expect to complete internal scoping discussions in FY08, then select future direction	Business Services, Fish Pgm, and commercial license holders.	Implement processes that produce sound and professional decisions	Joe Stohr Deputy Director for Operations (360) 902-2650 stohrjss@dfw.wa .gov	Jim Eby Chief Information Officer (360) 902-2303 ebyjre@dfw.wa. gov
Integrated Project Review and Mitigation Tools (IPRMT)	IPRMT will provide multiagency tools to integrate the review of projects that need various environmental permits	\$200K for business rule integration, no IT funding this year	Agency support, ~1.5FTE	May require a major change in HPMS, and new data interfaces.	Integrate Business rules for permits, formulate IT strategy.	Multiple agency and external stakeholder s	Healthy, diverse and sustainable fish and wildlife populations	Greg Hueckel, Habitat Program Asst. Dir. (360) 902-2416 hueckgjh@dfw.wa .gov	Jim Eby Chief Information Officer (360) 902-2303 ebyjre@dfw.wa. gov
Statewide GIS Hydro data unification	WDFW, ECY, and DNR are working to merge separate GIS hydro datasets into a shared dataset. Completed a pilot in 2007-09. May begin to implement in 2009-11	The cost estimate for WDFW in 09- 11 is \$150,000	Agency support, 2 FTEs	Will require internal business process changes	If funded, complete the work or Puget Sound in 2009-11	Multiple agency and external stakeholder s	Healthy, diverse and sustainable fish and wildlife populations	Greg Hueckel, Habitat Program Asst. Dir. (360) 902-2416 hueckgjh@dfw.wa .gov	Tim Young GIS Manager (360) 903-2350 youngtay@dfw.wa .gov

## 6. Annual Certification



# STATE OF WASHINGTON Department of Fish and Wildlife

Mailing Address: 600 Capitol Way N • Olympia WA 98501-1091 • (360) 902-2200; TDD (360) 902-2207 Main Office Location: Natural Resources Building • 1111 Washington Street SE • Olympia WA

August 14, 2008

Ms. Tracy Guerin, Deputy Director Management & Oversight of Strategic Technologies Department of Information Services Post Office Box 42445 Olympia, Washington 98504-2445

Dear Ms Guerin:

The Washington Department of Fish and Wildlife (WDFW) is submitting its annual Information Technology (IT) policy certification letter regarding Information Services Board (ISB) policy compliance for security, portfolio, disaster recovery, and Geographic Information Systems (GIS).

In the past year, WDFW has maintained IT policy and security, and continued active participation on the statewide WACIRC e-security committee. WDFW is in the process of joining the Enterprise Active Directory forest and deploying a new email system, which will contribute to improved IT security.

WDFW has completed its annual update of the WDFW IT Security Plan. The Plan covers all aspects of IT security and is consistent with ISB IT security requirements. The agency's next IT security audit will be due in June 2009.

This letter also acknowledges the requirement for continuing to update the WDFW IT Portfolio. A Portfolio update will be completed and submitted for agency approval by August 22, 2008. The Portfolio will be published and the agency data forwarded electronically to DIS via the ePortfolio application by September 19. The Portfolio update will include an update of WDFW GIS information.

In the area of disaster recovery, an IT disaster recovery review and update was completed in 2008. The IT disaster recovery materials are integrated into the complete WDFW Disaster Recovery Plan. This Plan is available for review at WDFW's Safety Office. WDFW exercised IT disaster recovery procedures for recovery from a remote office file server failure in April 2008. WDFW has completed significant IT staff training consistent with the Federal Emergency Management Agency standards, through the National Incident Management System (NIMS) training resources.

Tracy Guerin August 14, 2008 Page two

In summary, the agency continues to operate on a sound base for IT policy and security planning. WDFW has substantially met all ISB requirements, and expects to continue to refine and improve policy and process in the coming year. If you have any questions, please call Jim Eby, WDFW CIO, at 902-2303.

Sincerely,

/s/ Jeff P. Koenings, Ph.D.

Director

cc: Joe Stohr, Deputy Director, Operations
Jim Eby, Chief Information Officer
Richard Duchaine, Technology Management Consultant, DIS

#### **Appendix A:**

# Washington Department of Fish and Wildlife 2009-2015 Strategic Plan

This document will provide the reader with a complete listing of the WDFW's strategic plan goals, objectives, activities and performance measures.

The Strategic Plan provides additional detail to complement the summary information appearing in Section 2 of the IT Portfolio.


The Strategic Plan is also available as a separate download from the WDFW web site: <a href="http://wdfw.wa.gov/depinfo/2009-2015strategic\_plan.htm">http://wdfw.wa.gov/depinfo/2009-2015strategic\_plan.htm</a>

Future agency strategic plan updates will be available for viewing at: <a href="http://wdfw.wa.gov/depinfo.htm">http://wdfw.wa.gov/depinfo.htm</a>.

(this page intentionally blank)

## WASHINGTON DEPARTMENT OF FISH AND WILDLIFE

# 2009-2015 STRATEGIC PLAN





#### Washington Fish and Wildlife Commission

The Washington Fish and Wildlife Commission oversees the Washington Department of Fish and Wildlife. The commission consists of nine members, each serving six-year terms. Members are appointed by the governor and confirmed by the senate. Three members must reside east of the summit of the Cascade Mountains, three must reside west of the summit, and three may reside anywhere in the state. However, no two commissioners may reside in the same county.

While the commission has several responsibilities, its primary role is to establish policy and direction for fish and wildlife species and their habitats in Washington. The commission appoints and supervises the director and monitors policy implementation of the goals and objectives established by the commission. The commission also classifies wildlife and establishes the basic rules and regulations governing the time, place, manner and methods used to harvest or enjoy fish and wildlife.

#### **Commission Members**

Chair: Jerry Gutzwiler, Wenatchee Term of Office: 03/15/05 – 12/31/08

Vice Chair: Miranda Wecker, Naselle Term of Office: 01/01/07 - 12/31/12

Dr. Kenneth Chew, Seattle Term of Office: 01/01/05 - 12/31/10

Gary Douvia, Kettle Falls Term of Office: 01/15/07 - 12/31/12

Conrad Mahnken, Bainbridge Island Term of Office: 11/04/05 - 12/31/10

Chuck Perry, Moses Lake Term of Office: 01/01/07 - 12/31/12 Shirley Solomon, Mt. Vernon Term of Office: 03/15/05 – 12/31/08

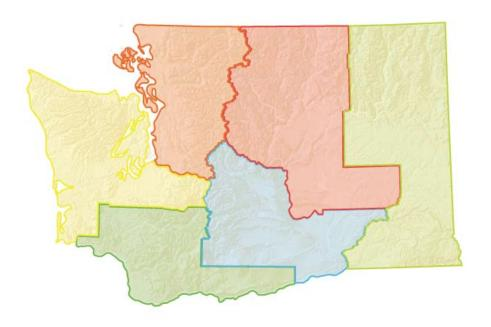
George Orr, Spokane Term of Office: 08/08/07 - 12/31/10

Western Washington - Vacant Term of Office: 01/21/03 - 12/31/08

Susan Yeager Executive Assistant

## **Washington Department of Fish and Wildlife**

# **Strategic Plan** 2009 – 2015



Jerry Gutzwiler
Fish and Wildlife Commission Chair

**Jeff Koenings, Ph.D.**Director



June 13, 2008



# **Table of Contents**

1	Introduction
4	Working on Statewide Initiatives
8	Assessment of Internal Capacity
13	Strategic Direction
14	Goal I: Fish and Wildlife
26	Goal II: Public Benefit
28	Goal III: Funding
30	Goal IV: Outreach
34	Goal V: Science
35	Goal VI: Employee Competence

## Introduction

The Washington Department of Fish and Wildlife (WDFW) is dedicated to preserving, protecting, perpetuating and managing the state's fish and wildlife resources. We do this by applying an underlying conservation ethic to our work while providing commercial and recreational opportunities that result in economic benefits to local communities and the citizens of Washington state. Our much-treasured quality of life in the Pacific Northwest depends on healthy and thriving fish and wildlife populations. As the steward of these resources, WDFW is committed to continue building a solid and sustainable foundation that supports both resource and human needs now and in the future. To fulfill this commitment and achieve our mission, WDFW will continue to:

- ❖ Identify, seek funding and fix ailing facilities and infrastructure.
- Focus on developing partnerships with other agencies and organizations, tribes and citizens that make us effective and efficient.
- Educate youth and adults to foster a stewardship ethic toward fish and wildlife.
- Seek policy support and stable funding to manage the increased demands placed on fish and wildlife resources in the state.

To help achieve these goals in increasingly challenging times, the department has undergone several administrative changes. The Washington Fish and Wildlife Commission is providing more oversight and playing a key role in setting department policy and direction.

WDFW's executive leadership team has also expanded from a one-deputy to a two-deputy structure to sharpen responsibilities and promote the changes that are necessary to increase the effectiveness of the department. The new positions, which report to the director, include the deputy director of Resource Policy and the deputy director of Operations. As members of the leadership team, they are accountable for department performance at all levels.





#### **Mission Statement**

The Washington Department of Fish and Wildlife (WDFW) serves Washington's citizens by protecting, restoring and enhancing fish and wildlife and their habitats, while providing sustainable and wildlife-related recreational and commercial opportunities.

#### **Legislative Declaration**

As defined in Chapter 77 RCW, WDFW is Washington's principal agency on species protection and conservation.

#### Legislative mandate (RCW 77.04.012):

"Wildlife, fish, and shellfish are the property of the state. The commission, director, and the department shall preserve, protect, perpetuate, and manage the wildlife and food fish, game fish, and shellfish in state waters and offshore waters.

The department shall conserve the wildlife and food fish, game fish, and shellfish resources in a manner that does not impair the resource. In a manner consistent with this goal, the department shall seek to maintain the economic well-being and stability of the fishing industry in the state. The department shall promote orderly fisheries and shall enhance and improve recreational and commercial fishing in this state.

The commission may authorize the taking of wildlife, food fish, game fish, and shellfish only at times or places, or in manners or quantities, as in the judgment of the commission does not impair the supply of these resources.

The commission shall attempt to maximize the public recreational game fishing and hunting opportunities of all citizens, including juvenile, disabled, and senior citizens.

Recognizing that the management of our state wildlife, food fish, game fish, and shellfish resources depends heavily on the assistance of volunteers, the department shall work cooperatively with volunteer groups and individuals to achieve the goals of this title to the greatest extent possible.

Nothing in this title shall be construed to infringe on the right of a private property owner to control the owner's private property."

#### **Department Goals**

To achieve its mission, WDFW will continue to focus its activities on the following six goals:

- I. Achieve healthy, diverse and sustainable fish and wildlife populations.
- II. Ensure sustainable fish and wildlife opportunities for social and economic benefit.
- III. Ensure effective use of current and future financial resources in order to meet the needs of the state's fish and wildlife resource for the benefit of the public.
- IV. Implement processes that produce sound and professional decisions, cultivate public involvement and build public confidence and agency credibility.
- V. Promote development and responsible use of sound, objective science to inform decision-making.
- VI. Create an environment that nurtures professionalism, accountability, enthusiasm and dedication in order to attract, develop and retain a workforce that can successfully carry out the mandate of the department.





## **Working on Statewide Initiatives**

WDFW supports Governor Chris Gregoire's initiatives to provide economic vitality and environmental quality that will help create a sustainable and prosperous future for Washington state.

As the steward of the state's fish and wildlife populations, WDFW is a strategic partner in several important statewide initiatives aimed at restoring and protecting these resources.

#### Recovering salmon and steelhead populations

As icons of the Pacific Northwest, salmon and steelhead are integral to the region's ecological, commercial, recreational and cultural identity. The health of our native salmon and steelhead reflects the health of our ecosystem. Stocks of both species are now listed as endangered or threatened, requiring the combined efforts of organizations and individuals to ensure their recovery. One example of WDFW's role in restoring our wild fish is the development of a focused, long-term approach called Salmon and Steelhead in the 21st Century. The key objectives are to:

- Protect and restore Washington's wild fish populations.
- Protect and restore habitat and ecosystem functions necessary for salmon survival and recovery.
- Manage fishery and hatchery programs to support rebuilding of wild populations and sustainable fisheries.
- Conduct tribal co-management efforts in a cooperative environment with identified goals.
- Create an internal support network that ensures multi-disciplinary, cross-program coordination, effective communication and decision-making.
- Create an external support network to enhance WDFW's ability to recover wild populations and maintain sustainable fisheries.

WDFW also plays an important role in the development and implementation of salmon recovery plans at the watershed level. Through a collaborative process, WDFW watershed stewards and area habitat biologists provide technical assistance to develop and implement on-the-ground projects that restore habitat and remove fish passage barriers.

#### Addressing climate change

Increasing evidence shows that global warming and climate change are significantly impacting the earth's environment, adding to the current threats on fish and wildlife species and their habitats. The results of climate change are expected to include increased water temperatures in streams, rivers and lakes; loss of freshwater and wetland habitats; inundation of coastal habitats; increased temperatures; drought; increased wildfires; and expansion of invasive species, pests and diseases. Due to these wideranging impacts, natural ecological systems may lose their resiliency and become unable to support a number of fish and wildlife species.

The state is taking action to respond to anticipated environmental impacts associated with climate change. One significant step taken by the Legislature was the passage of the state's Climate Change Act in 2008. At WDFW, an internal planning process is in place to assess the impacts on fish and wildlife and their habitats and to develop a strategic response. WDFW is pursuing strategies that incorporate climate change considerations with the aim of:

- Maintaining healthy and sustainable fish and wildlife populations.
- ❖ Ensuring that climate change effects do not push at-risk species closer to extinction.
- ❖ Maintaining healthy ecosystems to prevent the loss of critical ecological functions, such as protective cover and wildlife forage.
- Following sound science to make resource management decisions in regard to climate uncertainty.

During the 2009-11 biennium, WDFW will continue to work with the state Department of Ecology and other partners to implement a comprehensive research and preparation program to ensure that fish and wildlife impacts are addressed as the state prepares climate change solutions.

The statewide plan identifies research and monitoring requirements and addresses protection of ecosystems, biodiversity, threatened and endangered species and species of economic importance. Implementation will likely require additional resources if recommendations include major research initiatives or broad-scale changes to existing monitoring programs. Funding also will be required if specific infrastructure modifications are necessary to improve department facilities.





In the long term, WDFW must ensure that fish and wildlife are protected and preserved and that their needs are addressed in statewide climate research, preparation and adaptive management efforts. We must increase our knowledge and understanding about the risks to ecosystems and species to help develop policy, direction and action plans that will guide the future management of fish and wildlife during changing and uncertain times.

#### Mapping the future of Columbia Basin's water supply

Changes in the climate, along with an increasing demand for water, are compromising the state's ability to effectively manage its water resources in key areas of the state. To address this situation, the Legislature and Governor Gregoire established the Columbia River Basin Water Management Program, which directs the Department of Ecology to develop new water supplies through water storage, conservation projects, voluntary regional water management agreements and other methods. The goal is to allow access to the river's water resources while providing adequate protection for endangered salmon and other wildlife species.

WDFW participated on Ecology's implementation team to help shape policy alternatives and ensure an appropriate balance of in-stream and out-of-stream water use. In addition, WDFW staff will develop and review environmental documents, forecasting methods and implementation options. The department also will provide baseline biological information and conduct research to help define program costs and benefits to fish and wildlife.

With the passage of the bill, one-third of all newly stored water is now allocated to support stream flows for fish; two-thirds will be available for new out-of-stream uses, such as farming, industry and municipal growth.

## **Restoring Puget Sound**

WDFW plays a major role in preserving and restoring the health of Puget Sound's ecosystem, from providing scientific guidance to reviewing applications for hydraulic project permits. WDFW area habitat biologists issue Hydraulic Project Approval (HPA) permits to property owners for construction projects in or near water where fish are affected. WDFW is actively involved in salmon recovery efforts led by local watershed groups who acquire and restore habitat and remove fish passage barriers in waters connected to Puget Sound. Wildlife biologists conduct research and provide expertise on many of the area's wildlife species, from marine mammals to threatened sea birds.

Staff members also work closely with government agencies, tribes, organizations and citizens on numerous projects to preserve estuaries and nearshore habitat, while WDFW employees contribute to the efforts of the Puget Sound Partnership, a state agency established in 2007 by Governor Gregoire to help restore this unique body of water.

#### **Preserving biological diversity**

Washington is rich in natural diversity, which provides the state with many benefits, including economic returns from agriculture, forestry, fishing and recreation. However, due to habitat degradation, expanding population, land development, invasive species and climate change Washington risks losing much of its native plant communities and wildlife species. Recognizing the state's declining environmental health, the Legislature established a statewide biodiversity planning effort in 2002 to safeguard the state's natural heritage. The Washington Biodiversity Council, whose members represent a variety of interests across the state, was formed in 2003 to create a long-term conservation strategy and implementation plan. As a voice on the council, WDFW plays a key role by providing expertise and knowledge on the state's fish and wildlife species and their habitats. Since its inception, the council has completed the Biodiversity Conservation Strategy that incorporates biodiversity protection within a multitude of programs including land-use planning, landowner conservation incentives and funding programs.





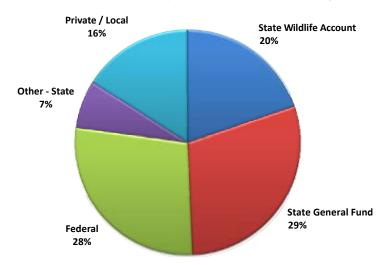
## **Assessment of Internal Capacity**

WDFW employs approximately 1,600 to 1,800 people (depending on the time of year) with a 2007-09 biennium budget of \$347 million in operating funds and \$78 million in capital funds. WDFW maintains six regional offices located in Montesano, Spokane Valley, Ephrata, Vancouver, Yakima and Mill Creek, while the department's headquarters is located in Olympia. Additionally, WDFW sells recreational hunting and fishing licenses through a network of 554 private vendors located in communities throughout the state.

Investing in WDFW and outdoor recreational activities provides economic benefits to Washington's rural communities as urban and suburban fishers, hunters and wildlife enthusiasts pursue outdoor activities across the state. On average, recreational activities provide \$101 in economic benefit for every \$53 of investment in WDFW. The financial health of the department is partially dependent on the ability of the state to provide ample hunting, fishing and viewing opportunities to the recreational user. Other factors that influence the department's financial health are the overall state of the economy and the funding expectations in the state budget.

#### **Financial health**

The WDFW budget for the 2007-09 biennium is \$425 million (\$347 million in operating funds and \$78 million in capital funds), and consists of five major funding sources including the State General Fund, the State Wildlife Account, federal funds, private / local funds and multiple state-dedicated accounts. This chart shows the department's 2007-09 expenditure plan broken out by these five major funding sources.



#### **Funding challenges**

Within the five major funding categories, WDFW manages 22 different funds as well as another 49 dedicated sub-accounts. While there is flexibility for use of the State General Fund and part of the State Wildlife Account, other funds and dedicated sub-accounts are appropriated for specific purposes and must conform to the authorizing statute and/or contract controlling the account. Furthermore, because 70.6 percent of WDFW's funding comes from federal, private and local sources and recreational license sales, which can vary from year to year, the department does not have a stable revenue stream.

While WDFW strives to fulfill the needs of its stakeholder groups by providing recreational and commercial opportunities, the department has limited resources to meet all of these needs. And although the WDFW budget is larger than in previous years, it must also provide for increased costs related to cost of living increases, federal and state court decisions, species protection, fuel for department vehicles, legislative provisos, and other initiatives.


These challenges limit WDFW's ability to meet all operational needs, expand existing programs or implement new initiatives. In the coming biennium, the department will be expected to do more with less and to fund initiatives within existing resources.

The department maybe facing significant budget challenges in State Wildlife Account, State General Fund and federal funding levels.

#### State Wildlife Account

The State Wildlife Account is subject to volatility. Fund revenues depend on recreational license sales that fluctuate due to weather, habitat conditions and numerous other factors. The majority of this account's revenue is collected from license sales in April, May and June — the last three months of the fiscal year. If the amount of revenue from license sales is not adequate, there is little time to recover at the end of the fiscal year, or at the end of the biennium.

Additional analysis has been undertaken to account for and manage the dedicated and non-dedicated amounts within the overall account. Dedicated amounts are funds with a specific, statutorily defined use while non-dedicated funds can be used for any purpose authorized by the account. Sixteen dedicated sub-accounts are included within the overall State Wildlife Account balance.





Since the 2001-03 biennium, the fund balance within the State Wildlife Account has been reduced significantly. Based on current revenue projections and budget assumptions, the State Wildlife Account is expected to be at or near zero balance at the beginning of the 2009-11 biennium. The projected balance may be insufficient for the department to manage future activities at current staffing levels.

#### State General Fund

A goal of the Washington Fish and Wildlife Commission and WDFW is to have secure and stable funding to meet the department's core mission. With the state potentially facing a general fund deficit of \$2.4 billion (current projection), WDFW is at significant risk of losing funding for many critical programs. WDFW received roughly \$110 million from the State General Fund for the 2007-09 biennium. This funding is critical for implementing department operations and supports both commercial and recreational fishing throughout the state. While \$110 million is a considerable amount of money, it should be noted that WDFW's funding combined with all other natural resource agencies (Department of Ecology, Washington State Parks, Department of Natural Resources, Department of Agriculture, the Recreation and Conservation Office, the Puget Sound Partnership), makes up only 1.4 percent of the entire state general fund budget (\$460 million out of more than \$29.7 billion).

#### Federal funding

Federal funding for programs and services will be variable during the 2009-11 biennium. For instance, President Bush's proposed budget for fiscal year 2009 reduces the appropriation to the Pacific Coastal Salmon Recovery Fund (PCSRF) from \$67.5 million (fiscal year 2008 appropriation), to \$35 million. As recently as fiscal year 2006, PCSRF was appropriated \$90 million. Appropriations for Mitchell Act hatchery facilities continue a long-term decline.

Funding for other programs, such as the Puget Sound Nearshore Project and a variety of landowner stewardship programs has remained stable, while funding for the Puget Sound Partnership and important formula funding programs has increased.

## Strategies to respond to funding challenges

WDFW is responding to financial challenges by undertaking the following:

#### WDFW revenue study

The department is analysing the current licensing and permit fee structure to determine changes required to stabilize revenues and prevent further erosion of buying power. Additional ideas for enhancing revenues are also under review.

#### Efficiency of existing expenditures

Existing expenditures are being scutinized to prioritize activities and determine savings through efficiency, consolidation and streamlining.

#### Strategic budget planning

WDFW requests for new funding are being focused on several specific areas for the 2009-11 biennium including salmon and steelhead recovery, WDFW land and habitat improvements, and human/wildlife conflict management.

#### Consultant recommendations

A new capital program plan is being implemented based on the results of an independent study by Berk & Associates that reviewed WDFW's capital budget development and execution and monitoring processes. Through this process, WDFW discovered that engineering staffing and operational activities did not always align with the department's needs. The department is in the process of implementing recommendations from the analysis and realigning staff to better meet funding and work demands.

## **Information Technology**

Information Technology (IT) provides the infrastructure, data management and business support applications that allow WDFW to effectively deliver electronic information to the public and department employees. These IT tools and methods enable WDFW to carry out its mission across all goals and objectives.

Consistent with Washington's 2008-2014 State Strategic IT Plan, WDFW's strategic direction for information technology focuses on:

- ❖ Investing in IT systems that are consistent with state standards.
- Promoting data sharing with other agencies and partners.
- Using common practices and standards within WDFW and other agencies.
- ❖ Improving user experience through better integration.





Additional strategies for WDFW include:

- Improving communications through network and web site improvements.
- Improving IT services for staff, including remote users.
- Continuing to implement better IT systems for capital programs, commercial licensing, environmental permitting and resource management.
- Improving geographic and land information systems applications and interagency processes for sharing and developing data.
- Implementing a more structured approach to improve department data management standards.

In fiscal year 2009, WDFW will complete the agency migration to the state Enterprise Active Directory, the state Exchange email system and access to state data center facilities. WDFW also will continue to work with the state's Department of Information Services (DIS) to identify actions that improve the use of common systems.

While WDFW is moving forward with applications that are coordinated with other agencies by using common architecture and data stores, additional work is needed to further integrate applications and improve data management practices.


WDFW will continue to cooperate with DIS to evaluate department systems and architecture, consistent with long-term DIS direction. However, the department may need major funding to convert its application architecture. WDFW also will evaluate overall management of electronic data to ensure that retention meets state archive standards. It is likely that the new rules from the State Archives Office for managing electronic information will have a major impact on agency practices.

## **Strategic Direction**

The department has created the following 11 objectives aligned with the department's six goals:

- Protect and restore wild fish populations.
- Protect state waters by managing aquatic invasive species.
- Protect and perpetuate wildlife species through sound wildlife management.
- Protect and restore habitat and ecosystem functions.
- Improve regulatory permitting processes and outcomes.
- Protect and promote commercial and recreational wildlife-related opportunities.
- Continue the Capital Project Improvement Process.
- Improve public involvement and appreciation of fish and wildlife.
- Use the best-available science.
- Hire and promote the best candidates.
- Provide a safe and healthful work environment.

WDFW works to reach these 11 objectives through related strategies and activities outlined on the following pages. Performance measures are also listed for individual strategies. Quantitative milestones for each performance measure are included in the department's work plans and reviewed in department progress reports or GMAP discussions.





#### **Goal I: Fish and Wildlife**

Achieve healthy, diverse, and sustainable fish and wildlife populations while supporting their habitats

#### Objective: Protect and restore wild fish populations.

Strategy: Complete the 21st Century Salmon and Steelhead framework and start implementing key actions.

#### **Activities:**

- Determine population status and define goals.
- Compile and define "All-H" (habitat, hatchery, harvest and hydropower) integration actions.
- Support coordinated implementation of local salmon recovery priorities and land-use planning.
- Monitor habitat status.

- Percentage of salmon populations in key selected sites that meet recovery goals.
- Percentage of ESA-listed salmon and steelhead major population groups monitored to assess the ESA de-listing criteria: abundance productivity.
- ❖ Compliance rate for all North of Falcon wild fish release regulations.
- Number of enforcement hours directed toward anadromous and native resident salmonids.

Strategy: Increase understanding of marine fish species conservation techniques and habitat needs.

#### **Activities:**

- ❖ Design and implement a rockfish research plan that will enhance the understanding and management of depleted rockfish species (such as yelloweye rockfish).
- ❖ In cooperation with NOAA Fisheries and constituency groups, explore the potential benefits and risks associated with artificial enhancement of lingcod in Puget Sound consistent with the Fish and Wildlife Commission's Marine Fish Enhancement Policy.
- ❖ Working with the Puget Sound treaty tribes and our constituents, complete a Puget Sound Rockfish Conservation and Recovery Plan.
- Initiate site fidelity and patterns of ocean yelloweye residency and habitats study.

#### **Performance Measures:**

- ❖ Conduct one remotely operated underwater vehicle (ROV) pilot survey of coastal yelloweye habitat to determine optimal survey design.
- Number of sub-basin ROV surveys of rocky habitat in Puget Sound to determine quality/quantity of rockfish habitat.
- ❖ Complete a Puget Sound rockfish conservation and recovery plan.
- ❖ Provide the Fish and Wildlife Commission with an annual update of the rockfish research plan activities every August.

Strategy: Ensure that native resident fish and freshwater shellfish populations are healthy, stable and self-sustaining.

#### Activities:

- Annage native resident fish and freshwater shellfish to ensure conservation objectives are met, specifically focusing on bull trout, native trout species, native non-game fish, freshwater shellfish and sturgeon.
- ❖ Develop a plan, including actions and timelines, priorities, and costs, to peer review management of native resident fish populations.

#### **Performance Measures:**

Percent of bull trout populations with healthy status.





#### Strategy: Modernize hatchery practices.

#### Activities:

- ❖ The department will develop and implement a 10-year plan to complete hatchery reform measures consistent with the Hatchery Scientific Review Group's (HSRG) recommendations.
- Ensure that 100 percent of the genetically integrated chinook, coho, and steelhead hatchery programs in Puget Sound and along the Washington coast will incorporate natural-origin broodstock where returning natural-origin fish are available and can be identified.

- Percentage of chinook, coho, and steelhead intended for harvest that are marked.
- Percentage of genetically integrated hatchery programs achieving benchmarks for implementation of the HSRG's guidelines for broodstock management.
- Number of hatchery facilities meeting inspection and maintenance schedule for emergency response systems (pumps, alarms, generators).
- Percentage of hatchery programs operated in a manner consistent with ESA requirements.
- Percentage of hatchery facilities renovated to meet instream flow standards.
- Percentage of hatcheries that modified fish trap and intake screen system replacements to ensure fish passage compliance.

# Strategy: Increase the percentage of mass-marked salmon and steelhead.

#### Activity:

❖ Ensure that 100 percent of the chinook, coho, and steelhead out-planted or released from WDFW or cooperative facilities for fishery harvest are marked with an adipose fin clip (except as modified by tribal agreements).

#### Performance measures:

- Percentage of fall chinook externally marked and released on the Washington coast.
- Percentage of fall chinook externally marked and released in Puget Sound.
- Percentage of salmon and steelhead marked and released in Columbia River.


#### Strategy: Increase the number of selective fisheries.

#### **Activities:**

- ❖ Fully implement the five-year Puget Sound Selective Fishery Plan.
- Assess the estimated mark rates and develop regional selective fishery plans for the coast and the Columbia River accordingly.
- ❖ Work closely with the treaty tribes and stakeholders during implementation of current plans, including acting in a manner that is consistent with the 1997 federal court's mass marking and selective fishing stipulation.
- ❖ Expand the current membership of the Selective Fishery Cabinet and work with the appropriate members of the cabinet in developing the two new regional plans.
- ❖ Test and monitor new means for selective harvest to reduce impacts on wild fish.

- ❖ Percentage of Puget Sound marine areas with mark-selective fisheries.
- Number of ESA populations that meet fishery conservation objectives.
- ❖ Number of additional selective fishery methods developed.





# Objective: Protect state waters by managing aquatic invasive species.

Strategy: Pro-actively manage aquatic invasive species and enforce related state statutes.

#### **Activities:**

- Coordinate and work with other state and federal agencies to avoid the introduction of aquatic invasive species into state waters, including efforts to manage ballast water discharge.
- Continue to enforce state statutes and regulations designed to prevent the introduction of invasive species.
- ❖ Implement ballast water management program to prevent the introduction of aquatic invasive species from unexchanged or untreated vessel discharges.
- Implement the recreational and commercial watercraft pathway management program to prevent the introduction or spread of aquatic invasive species from infested watercraft transported over land or by water.
- Implement the tunicate management program to prevent the introduction of new populations, contain established populations, and control or eradicate established populations in marine waters.
- ❖ Implement the Atlantic salmon assessment program by surveying freshwater streams for the presence of juvenile or adult Atlantic salmon.

- Percentage of qualifying vessels entering Washington waters inspected for ballast water compliance.
- ❖ Number of inspections of watercraft for aquatic invasive species.
- ❖ Inspect 90 percent of high-risk vessels entering Washington waters for ballast water compliance.
- ❖ Inspect at least 200 boats per month (per seasonal FTE) for both animal and plant aquatic invasive species at high-use boat launches and fishing tournaments.
- Number of civil or criminal citations for violations of aquatic invasive species statutes and rules.
- ❖ Begin surveying 145 marinas for the presence of invasive tunicates.
- ❖ Attempt eradication of invasive tunicates at Pleasant Harbor or other marinas.

# Objective: Protect and perpetuate wildlife species through sound wildlife management.

Strategy: Manage game species to support healthy populations and sustainable recreational opportunities.

#### **Activities:**

- Develop research proposals to identify factors limiting growth of elk herds not meeting population objectives.
- ❖ For Blue Mountains and Colockum herds, develop action plans and timeframes to meet herd population goals identified in their respective plans.
- Develop a plan, with timeframes and actions defined, to improve habitat on Mount St. Helens elk winter range for Mount St. Helens' elk herd.
- Complete the white-tailed deer species plan, including incorporation of independent biological peer-review recommendations.
- ❖ Maintain elk populations through the winter and reduce elk damage to private lands.

- Number of wildlife species recovery and management plans completed.
- ❖ Percentage of elk herds that meet population objectives.
- Tons of feed used per year.
- ❖ Number of deer and elk samples collected that are screened for chronic wasting disease.
- ❖ Wild bird samples screened for avian influenza or West Nile virus.





Strategy: Develop Wildlife Action Plans for each eco-region to implement the Comprehensive Wildlife Conservation Strategy.

#### **Activities:**

- Continue to re-examine and redefine the relative priority of wildlife species and associated habitats.
- Coordinate multi-agency land acquisition for wildlife habitat with other state and local agencies through the Recreation and Conservation Office (RCO).
- Accelerate coordinated planning for species and habitat conservation among federal and state land management agencies.
- Complete local habitat assessments and develop new and better databases and mapping products for local governments to use in growth management planning.
- Better integrate management of marine and aquatic ecosystems with terrestrial ecosystems, both within WDFW and among state and federal agencies.
- ❖ Incorporate identified species and habitat conservation priorities into operational work plans within WDFW and other conservation partners.
- ❖ Incorporate specific conservation actions into WDFW's cost accounting systems to help develop and monitor project budgets and priorities.

- Number of key activities in the endangered species recovery plans implemented.
- Number of native species status reviews completed.
- ❖ Percentage of threatened and endangered wildlife species showing increases in population numbers.

# Objective: Protect and restore habitat and ecosystem functions.

Strategy: Identify and repair barriers to fish passage.

#### **Activities:**

- Inventory and corrections of stream obstructions, fish passage barriers and unscreened diversions.
- Salmonid habitat assessment.
- Statewide fish passage and screening database updates.
- ❖ Surface water diversion fish screening consultation.
- ❖ Fishway inspection and maintenance consultation.

- ❖ Number of fish passage barriers in Washington state corrected by agencies and landowners.
- ❖ Number of fishways opened for fish passage on WDFW lands.
- ❖ Number of WDFW fishways inspected.
- Number of new miles of streams opened annually by removing manmade barriers statewide.
- Number of fish screens fabricated and/or installed by the agency to meet state fish protection standards.





# Strategy: Restore habitats through restoration and enhancement projects.

#### **Activities:**

- Solicit and evaluate proposals for habitat restoration projects, consistent with an adaptive management approach and regional ecosystem restoration planning.
- Develop and oversee contracts to implement these projects.
- Evaluate project performance to inform future solicitation and contracting activities.
- ❖ Identify opportunities and direct project-based learning to increase the effectiveness and efficiency of restorative treatments.
- ❖ Coordinate outreach and education that support high-quality project implementation.


- Number of technical assistance requests regarding salmon recovery that were met from watershed groups, Lead Entities, Regional Fisheries Enhancement Groups (RFEGs), project sponsors, and others.
- Number of watershed planning units that receive instream-flow science, data and technical assistance.
- ❖ Number of project contracts successfully executed.
- ❖ Acres and linear feet of habitat restored.

#### Strategy: Maintain and enhance department lands.

#### **Activities:**

- Create a strategic plan, in consultation with the WDFW Lands Management Advisory Council and other affected interests, that addresses the operation and maintenance of department owned/managed lands.
- Develop maintenance standards (for vehicle parking, restrooms, boat launch facilities, signs, roads, etc.) for all access sites and provide site evaluations to measure annual access-site improvements and stewardship.
- ❖ Initiate monitoring and evaluation of biodiversity for all WDFW owned and controlled lands.
- ❖ Define operational excellence standards for all owned and managed habitat lands, incorporate them into wildlife area management plans and add them to WDFW's proposed Habitat Conservation Plan for wildlife areas.

- ❖ Number of wildlife area management plans incorporating operational excellence standards.
- Acres (in thousands) of noxious weeds controlled on WDFW owned/ managed lands.
- Number of acres of important habitat for all species protected through conservation easements or land acquisitions by the agency.
- Number of corrective action projects completed for the state's "Forest & Fish" road maintenance and abandonment plans.





# Objective: Improve regulatory permitting processes and outcomes.

Strategy: Develop new business methods for processing Hydraulic Permit Approval (HPA) permit applications.

#### **Activities:**

- Develop a web-based application program for processing HPA permit applications.
- Participate in the "Integrated Project Review and Mitigation Tools Initiative" with federal, state and local governments.
- ❖ Work with multiple local, state and federal agencies to develop an easily understood Joint Aquatic Resources Application process, in concert with the Governor's Office of Regulatory Assistance.

- ❖ Number of HPA projects monitored for compliance with conditions.
- Number of HPAs checked per year or the number of officer hours spent on HPA compliance.
- Customer satisfaction rating of the HPA permitting process.
- Number of days to issue or deny an HPA permit.

# Strategy: Provide technical assistance associated with environmental regulatory processes.

### **Activities:**

- Develop technical guidance documents.
- ❖ Train for fish passage and screening inventory and habitat assessment, culvert design for fish passage and integrated stream bank protection guidelines (ISPG).
- Consult, inform and educate people within and outside the department on restoration and protection of aquatic habitats.
- ❖ Increase fish and wildlife protection by commenting and providing department expertise through regulatory processes and requests for reviews of technical documents, and other issues involving environmental engineering.

- Number of on-site visits in order to provide technical assistance with HPA projects.
- Number of hydroelectric projects receiving technical assistance for relicensing.
- Number of wind power projects properly sited.



# **Goal II: Public Benefit**

Ensure sustainable fish and wildlife opportunities for social and economic benefit

# Objective: Protect and promote commercial and recreational wildlife-related opportunities.

Strategy: Expand hunting opportunities.

### **Activities:**

- ❖ Maximize general hunting season opportunities; identify and propose strategies to the Fish and Wildlife Commission for expanding hunting opportunities where wildlife populations are robust and problem situations warrant.
- ❖ In cooperation with tribes with off-reservation hunting rights, develop regional hunting management agreements that will maintain healthy game populations and ensure sustainable hunting opportunities for all Washington citizens.

- ❖ Number of total participation days for hunting per year.
- Number of pheasant hunters.
- ❖ Number of acres made available for hunting, through WDFW agreements with private landowners.
- Dollars of hunting license revenue per quarter.

### Strategy: Develop, update and implement fishery management plans.

### **Activities:**

- ❖ Implement the Statewide Steelhead Management Plan and regional/ watershed steelhead management plans (Puget Sound, Willapa Bay, Grays Harbor) including implementation strategies for each geographic area.
- Develop and implement a new Columbia River Management Plan that includes commitment by the parties to develop an abundance-based fall chinook harvest framework to achieve ESA, recovery, and conservation goals.
- Renew and implement state-tribal shellfish resource management plans as required.
- ❖ Improve catch accounting for the recreational harvest of Puget Sound Dungeness crab.
- ❖ Complete Lower and Mid-Columbia River Fish Management Plan.
- Complete State Environmental Policy Act (SEPA) review of lower, middleand upper Columbia River fish management plans.

### Performance measures:

- Number of total participation days (in millions) for sport fishing per year.
- Number of recreational fishing days for razor clams.
- Number of sport limits generated for clams and oysters.
- ❖ Number of trout planted in state waters annually.

# Strategy: Increase opportunities for non-consumptive fish and wildlife activities.

### **Activities:**

- Develop a plan designed to increase opportunities for non-consumptive fish and wildlife activities.
- Conduct ongoing outreach efforts to minority groups.

- Number of wildlife-viewing sites.
- Number of wildlife festivals actively supported by WDFW.





# **Goal III: Funding**

Ensure effective use of current and future financial resources in order to meet the needs of Washington state's fish and wildlife resources for the benefit of the public

# Objective: Continue the Capital Project Improvement Process.

Strategy: Ensure that correct, effective and durable capital management processes are implemented.

### **Activities:**

- Prioritize and align strategic initiatives with asset-management program principles and commitments.
- Develop a plan to expand use of processes developed in the Capital Program Action Plan.
- ❖ Address Capital Plan milestones associated with:
  - Hiring project managers
  - Procuring necessary project management software
  - Developing a new master work schedule
  - Redeploying staff resources

- Condition of WDFW facilities as measured by the Office of Financial Management (OFM) facility condition index.
- Percentage of facilities in new asset management program.


# **Objective: Stabilize the Wildlife Account**

Strategy: Develop new funding strategies and ensure accurate forecasting and accounting of the fund balance

### **Activities:**

❖ Ensure that the State Wildlife Account has a positive balance by the end of each biennium and into the future.

- ❖ Monthly State Wildlife Account cash balance.
- ❖ Percent of budget variance achieved for state funds, by fiscal year, for each department program and for the entire department.





# Goal IV: Outreach

Implement processes that produce sound and professional decisions, cultivate public involvement, and build public confidence and department credibility

# Objective: Improve public involvement and appreciation of fish and wildlife.

Strategy: Develop a strategic communication and outreach scoping document that identifies actions to increase the visibility of the department and the benefits of fish and wildlife resources.

### **Activities:**

- Update and improve the department's website.
- Publicize fishing, hunting and wildlife-viewing opportunities.
- Increase communication and collaboration with advisory groups.
- Participate in a marketing initiative developed by the national Recreational Boating and Fishing Foundation focused on "lapsed" recreational fishers. This effort will include coordination with 20 other states that have agreed to participate in the marketing program.
- ❖ In consultation with other western states and natural resource agencies, conduct an analysis of the costs and staffing requirements for an agency quarterly publication.
- ❖ Gather input on other state fish and wildlife agencies' strategic communications and outreach planning.

- Number (in thousands) of youth participating in youth sport fishing events.
- Number of WDFW website visits.
- Number of hours spent meeting with stakeholder groups.

Strategy: Maintain/improve existing relationships that engage volunteer organizations and fishing, hunting and wildlife viewing advocate communities.

### **Activities:**

- Enhance participation in community events.
- Develop outreach to promote volunteer opportunities.
- Utilize volunteer partnerships on department lands enhancement efforts.
- Find additional funds to purchase or develop new volunteer database.
- Highlight volunteer partnerships through annual newsletter.

### Performance measures:

- Number of hours of WDFW volunteer activities.
- ❖ Provide breakout of hours by WDFW-supported partnerships such as RFEGs, Aquatic Lands Enhancement Account (ALEA), Watchable Wildlife, etc.
- ❖ Incorporate volunteer organizations into the department strategic initiatives by region.

Strategy: Promote hunter safety awareness, knowledge and skills.

### Activities:

- ❖ Educate first-time hunters by training a statewide network of volunteer instructors and provide hunting classes statewide.
- Train first-time trappers.
- Provide advanced hunter education, bowhunter education and a home study or online alternative to the basic hunter education course.

- ❖ Number of statewide Hunter Education classes given.
- ❖ Number of active instructors in Hunter Education.
- ❖ Number of persons successfully completing Hunter Education certification.
- Number of hunting incidents per year.





# Strategy: Enhance public involvement in the North of Falcon salmon season-setting process.

### **Activities:**

- The department will work with the treaty tribes and its stakeholders to improve the North of Falcon process by enhancing public involvement to make it as open and transparent as possible while recognizing and respecting the government-to-government relationship between the treaty tribes and the state of Washington.
- ❖ The department will use the best scientific information available in formulating fishing seasons and management measures that prioritize the support of conservation of wild stocks and maintain and enhance fishing opportunities.
- ❖ Keep North of Falcon web site link up to date with meeting dates, process timeline and map to represent most recent agreed to fishery plan.

### Performance measures:

- Number of visits to the North of Falcon webpage.
- Number of stakeholders that participate in meetings.
- Number of wild stocks meeting fishery conservation objectives.

# Strategy: Recruit new wildlife-related participants through active outreach and education.

### **Activities:**

- Provide outreach and education services.
- ❖ Conduct 500 or more individual projects such as youth fishing events, Salmon in the Classroom annually.
- Participate in state, regional and county fairs, sportsmen's shows and boat shows.
- Continue marine outreach program for beach walks, beach clean-ups and marine-oriented classroom presentations.

### Performance measures:


❖ Number of schools participating in WDFW citizen-science projects.

# Strategy: Pro-actively address human/wildlife interactions

### **Activities:**

- Develop new statutory language for damage, nuisance and dangerous wildlife laws.
- Develop an agriculture damage assessment process based on an outside scientific peer review. Assessment work should include development of common definitions and include a recommended compensation value table. Expand the Wildlife Conflict Specialist Program.

- ❖ Number of verified complaints for bear and cougar per 100,000 citizens.
- Percentage of targeted animals taken under public safety cougar removal permits.
- A Ratio of damage claims to total deer and elk damage complaints.
- ❖ Percentage of elk harvested under Landowner Access Permits.
- ❖ Number of special trapping permits issued.
- ❖ Percentage of deer and elk damage claims solved by cooperative solutions
- ❖ Dollars paid for deer and elk damage claims per year.





# **Goal V: Science**

Promote development and responsible use of sound, objective science to inform decision-making

# Objective: Use the best-available science.

Strategy: Develop scientific tools and knowledge to support effective management of fish and wildlife.

### **Activities:**

- ❖ Develop a scientific peer-review plan for critical science components needed to manage and conserve fish and wildlife populations. The plans shall include a process description, timelines, priorities, and costs.
- ❖ Develop a research agenda to address data gaps and develop seven additional white papers on the potential impacts from hydraulic projects as part of the Habitat Conservation Plan (HCP) process.

- Number of species and/or populations with improved scientific understanding of limiting factors and ecological requirements.
- ❖ Number of scientific research projects in progress.
- ❖ Number of species and/or populations with genetic baseline information.
- Number of published papers in peer-reviewed scientific journals.

# **Goal VI: Employee Competence**

Create an environment that nurtures professionalism, accountability, enthusiasm, and dedication in order to attract, develop, and retain a workforce that can successfully carry out the mandate of the department

# Objective: Hire and promote the best candidates.


Strategy: Align individual qualifications and expertise with position functions, roles and responsibilities.

### **Activities:**

- Review hiring practices, ensuring a broad solicitation of qualified applicants.
- ❖ Promote a diverse and professional department workforce.
- ❖ Align individual qualifications and expertise with position functions, roles and responsibilities.
- Conduct a law enforcement allocation and staffing study that determines law enforcement workload by function and geographical area and the number of officers needed to address the workload, and identifies and considers alternative staffing options.

- Percentage of employees with current position/competency descriptions.
- ❖ Average number of days to hire for job vacancies.
- Percentage of employees with current performance evaluations.





# Objective: Provide a safe and healthful work environment.

Strategy: Incorporate safety values into agency activities through proactive safety leadership.

### Activities:

- **.** Ensure required safety training is completed.
- ❖ Enhance WDFW Safety Committee effectiveness.

- ❖ Percentage of WDFW staff whose evaluations address safety training needs.
- ❖ Percentage of WDFW Safety Committees that perform annual inspections.
- ❖ Incident rate (number of recordable injuries per 100 FTEs).

This page intentionally left blank



# **Appendix B**

# **GIS Significant Geo-Datasets**

The information on the pages that follow will provide the reader with detailed information on WDFW's significant geo-datasets.

For additional information on GIS resources in use by WDFW, see Section 3.D.

(this page intentionally blank)

	A	В	С	D	E	F			
1	Washington Department of Fish and Wildlife								
2									
3					WDFW-GIS				
4	Definitions:	1	1	-	,				
	Geo-datasets are digital collections of sp			, , ,	• • • •				
5	Although some computer aided design (CAD) systems have GIS like functions, for purposes of this definition, CAD systems are not considered GIS.								
6	010.								
7	Significant geo-datasets' must meet one	or more of the	following criteri	a:					
8	Geo-dataset is mission critical				oses and/or,				
9	Estimated or expected life cycl				•				
10	3. Geo-data is regularly distribute	d outside agen	icy and/or,						
11	4. Geo-data holding has been de	signated signifi	cant by Informa	tion Services Board.					
12									
				Individual					
		Layer	WDFW	Responsible For					
13	Dataset Description	Names	Program	Metadata	Comments	Descriptions			
	Priority Habitats and Species	phspoly	Habitat	Terry Johnson		This dataset consists of polygons that			
14	(PHS) polygon					describe occurrences of habitats and			
14	Habitat points	habpnts	Habitat	Terry Johnson		species considered priority by WDFW.			
	l labitat politis	Παυριπο	Tiabilat	Terry Johnson		This dataset consists of priority habitat			
15						sites that cannot be represented as polygons in the PHS polygon database.			
15	National Wetlands Inventory	niwpoly	Habitat	Terry Johnson		This dataset identifies wetlands and			
	INALIONAL WELIANGS INVENTORY	nwiarcs	Tiabilat	Terry Johnson		deep water habitats as either polygons or			
		Tiwiaics				linear features. The wetlands are			
						classified within a hierarchical			
						organization according to plants, soils,			
16						and frequency of flooding.			
	Barriers	fish ways	Habitat	Brian Benson		This dataset contains information on the			
		culverts				location, physical characteristics and			
		dams				barrier status of man made fish ways,			
17						culverts and dams.			
	Salmon and Steelhead Habitat	segments	Habitat	Tracy Trople		This dataset contains information on a			
	Inventory and Assessment	edt				1:24,000 scale stream network broken			
	Program(SSHIAP)	barriers				down into segments of like gradient; preservation/restoration rankings based			
						on stream and habitat characteristics;			
						and locations of barriers to fish passage.			
18						and locations of partiers to fish passage.			
19									
_ ' ∪			1						

	А	В	С	D	Е	F
				Individual		
		Layer	WDFW	Responsible For		
		Names	Program	Metadata	Comments	Descriptions
	Klickitat County Oak	klickoak	Wildlife	Shelly Snyder		Oak canopy classification for Klickitat
20						County.
21	Shrubsteppe	lc_east	Wildlife	Shelly Snyder		Shrubsteppe habitat for eastern Washington.
22	Old Growth	og1988	Wildlife	Shelly Snyder		1986 mapping of forest stand type categories in western Washington
	Game Management Units	gmu2003	Wildlife	Shelly Snyder		Boundaries used for game management purposes.
24	Deer Units		Wildlife	Shelly Snyder	This layer is currently in development - target completion before December 2003	Boundaries used for deer management purposes.
25	Elk Units		Wildlife	Shelly Snyder	This layer is currently in development - target completion before December 2003	Boundaries used for elk management purposes
	Goat Units		Wildlife	Shelly Snyder	This layer is currently in	Boundaries used for goat management purposes.
27	Sheep Units		Wildlife	Shelly Snyder	This layer is currently in development - target completion before December 2003	Boundaries used for sheep management purposes.
28	Moose Units		Wildlife	Shelly Snyder	This layer is currently in development - target completion before December 2003	Boundaries used for moose management purposes.
	WDFW Ownership	owned controlled	Wildlife	Shelly Snyder		This dataset contains general boundaries of lands that WDFW owns or manages
29		f_access	VA (*) - 1114	0 0		and fishing access sites.
30	Sage Grouse Distribution	sage	Wildlife	Shelly Snyder		Current and historic sage grouse distribution for western states.
31	Sharp-tailed Grouse Distribution	sharptail	Wildlife	Shelly Snyder		Current and historic sharp-tailed grouse distribution for western states.
	Road Inventory		Wildlife	Shelly Snyder	This layer is currently in development - target completion before December 2003	Inventory of road conditions on WDFW owned lands in compliance to the forest practices rules.

	A	В	С	D	Е	F
				Individual		
4.0				Responsible For		
	Dataset Description			Metadata	Comments	Descriptions
	Marine Bathymetry		Wildlife	Shelly Snyder	This is a raster layer that is	This dataset contains information on
		mfcan mfcol_a				measurements of the depth of large
		mfcol_b				bodies of water in Puget Sound, Strait of
		mfcol_c				Juan De Fuca and Washington marine
		willapasand				coast.
		shorez10				
		netcovz10				
		mfcoast				
33	T 1 1 0 1 1 4	mfnuaet			This laws are some add to	M/DEIAC:
	Tribal Ceded Areas					WDFW interpretation of tribal ceded area
1 0 4					development - target completion before December 2003	boundaries.
34	GAP	land cover	Wildlife	Challe Carridge	before December 2003	This dataset contains land cover
	GAP	mammals	vviidille	Shelly Snyder		
		reptiles/				information and modeled species distribution.
		amphibian				distribution.
35		s birds				
	Marbled Murrelets		Wildlife	Raj Deol		This dataset contains information on
	Ivial bled ividitelets	mmsect	vviidille	inaj Deoi		marbled murrelet occupancy detection
		mmstns				locations and areas.
		mmdets				locations and areas.
36		mmst3bf				
	Spotted Owls	owls	Wildlife	Raj Deol		This dataset contains information on
	Species Sine	bfhsterr	· · · · · · · · · · · · · · · · · · ·	1.13, 2.55.		spotted owl site center locations and
		bfnoterr				various associated polygon buffers.
37		bfterr				raneas associates perigen samere.
	Seal/Sea Lion Haulout sites		Wildlife	Raj Deol		Contains locations of seal and sea lion
38						haulout sites in Washington waters.
	Seabird Colonies	sbirdcat	Wildlife	Raj Deol		Contains locations surveyed for breeding
39						seabirds.
	Wildlife Heritage point	heritage	Wildlife	Raj Deol		This dataset contains information on
						documented site observations of state
40						and federal listed species of concern.
41						

	А	В	С	D	E	F
			WDEW	Individual		
12	Datacat Description			Responsible For Metadata	Comments	Descriptions
13	Dataset Description StreamNet	anadfish	)	Martin Hudson	Comments	This dataset includes 1:100,000 scale
	Streaminet	anadpres	1 1511	Martin Huuson		streams with major lakes and double
		anadrear				banked streams; fish presence with
		anadspwn				known spawning and rearing; locations
		banks barriers				of natural and artificial barriers to anadromous fish; and production
		bullchar				facilities including hatcheries and off-site
		facility				rearing and staging areas.
		phsfish				
		resfish sasi				
		str100				
42		lakes				
	WLRIS	fishdist	Fish	Martin Hudson		This dataset includes 1:24,000 scale
		sasi str24				streams and water bodies and fish presence with know spawning, rearing
		wby24				and stock status. It also includes
						presumed and potential presence based
43	Marine Resources	abalone	Fish	Dale Gombert		on habitat This dataset is a collection of information
	Ivialine Resources	clamhard	FISH	Dale Gombert		concerning marine fish and shellfish
		clamsubt				resources in the coastal and inland
		crabline				marine waters of Washington.
		geoduck herrhold				
		oyster				
		razrclam				
		rocksole				
		shrmppan smelt				
		urchin				
		herrspwn				
44		sandlanz				

# **Credits**

The following WDFW employees contributed information to the 2008 Information Technology Portfolio:

### Office of the Director

Jeff Koenings (Director)
Joe Stohr (Deputy Director – Operations)

### **IT Services**

Jim Eby (CIO)

Brett McCarron (editor)

Shawn Brown, Shandi Druet, Brian Fairley, Sharon Frerichs,

Doug Goodart, Mike Keeling, Justin McCarron, Jason McKee,

Rob Pearce, Claudia Petrie, Angie Ragan, Patty Rohrer-Bartlett,

Peter Sweet, Bernie Triance, Tim Young

### **Human Resources**

Sue Vance

### **Business Services**

Financial Services
Cathy Drew

**Budget Office** 

Lori Anthonsen

Contracts Office

Jeanette Laws

### **Enforcement Program**

Dan Annis (funded by IT Services)

### Fish Program

Brodie Cox, Dale Gombert, Eric Kraig, Gil Lensegrav, Susan Markey, Andrew Weiss

### **Habitat Program**

Brian Benson, John Jacobson, Terry Johnson, Ken Pierce, Kevin Samson

### Wildlife Program

Rajbir Deol, Jane Jenkerson

Produced by the
State of Washington
Department of Fish and Wildlife
Office of the Director - Operations
Information Technology Services
600 N Capitol Way
Olympia, WA 98501-1091
<a href="http://wdfw.wa.gov">http://wdfw.wa.gov</a>





# 2008 Information Technology Portfolio

Washington Department Of Fish & Wildlife