# South Puget Sound Wildlife Area Management Plan











# Acknowledgements

#### **Planning Team Members**

#### Wildlife Program

Brian Calkins, Coastal Region (Region 6)
Wildlife Program Manager
Darric Lowery, Wildlife Area Manager
Bryan Murphie, Fish and Wildlife Biologist
Michelle Tirhi, Fish and Wildlife Biologist
Emily Butler, Fish and Wildlife Biologist
Kyle Spragens, Natural Resource Scientist
Steve Jeffries, Fish and Wildlife Research Scientist
Casey Clark, Fish and Wildlife Research Scientist
Dyanna Lambourn, Fish and Wildlife Biologist
Janet Gorrell, Natural Resource Scientist
Jeff Azerrad, Environmental Planner
Richard Tveten, Natural Resource Scientist
Alice Beals, Property Acquisition Specialist
Shane Belson, Water Access Area Coordinator

#### Habitat Program

Allison Cook, Fish and Wildlife Biologist Brittany Gordon, Fish and Wildlife Biologist Darrin Masters, Fish and Wildlife Biologist Doris Small, Fish and Wildlife Biologist Laura Street, Fish and Wildlife Biologist Chris Waldbillig, Environmental Planner Mark Downen, Fish and Wildlife Biologist

### Fish Program

James Losee, Coastal Region (Region 6)
Fish Program Manager
Camille Speck, Fish and Wildlife Biologist

#### **Enforcement Program**

Ken Balazs, Sergeant Chris Zuchlewski, Sergeant

#### Plan Leadership and Content Development

Brian Calkins, Coastal Region (Region 6)
Wildlife Program Manager
Darric Lowery, Wildlife Area Manager
Lauri Vigue, Lead Lands Planner
Joel Sisolak, Wildlife Area Planning,
Recreation and Outreach Section Manager
Cynthia Wilkerson, Lands Division Manager

#### Communications

Rachel Blomker, Public Affairs Matthew Trenda, Wildlife Program Peggy Ushakoff, Public Affairs

#### Mapping Support

Dale Gombert, GIS (Fish Program)
John Talmadge, GIS (Wildlife Program)
Shelly Snyder, GIS (Wildlife Program)
Brian Cosentino, GIS (Wildlife Program)
Ian Trewella, GIS (Wildlife Program)
Sierra Dymond-Smith, GIS (Wildlife Program)

#### Wildlife Area Advisory Committee

#### South Puget Sound Wildlife Area Advisory Committee Roster

Darric Lowery, WDFW Staff Lead

Name	Organization
Alan Billingsley	Neighbor - Lakewood
Wayne Chapin	Community member – hunting, fishing
Mary Dodsworth	City of Lakewood
Herb Gerhardt	Community member – Mason County
Mendy Harlow	Hood Canal Salmon Enhancement Group
Daniel Hull	Nisqually Reach Nature Center
Henry Mack	Washington Department of Corrections
Glynnis Nakai	U.S. Fish and Wildlife Service – Nisqually Billy Frank Jr NWR
John Riegsecker	Community member - Bird watching
Elizabeth Rodrick	Black Hills Audubon Society
Dana Rosenbach	North Mason School District
Kurt Snyder	Washington Waterfowl Association

**Cover Photos:** Top left going clockwise – Alan Bauer, McNeil Island Unit; Sarah Wolfe, Union River; Alex Biswas, chum; Dyanna Lambourn, harbor seal; Alan Bauer, Lake Koeneman, and Emily Butler, western pond turtle hatchlings.



My Sinsuine

Kelly Susewind Director, Washington Department of Fish and Wildlife

# South Puget Sound Wildlife Area Management Plan



January 2022

# **Table of Contents**

Acknowledgements	)
Wildlife Area Advisory Committee	)
Table of Contents	1
Acronyms	7
Executive summary	3
Part I. Wildlife Area management planning overview	)
Introduction and agency mission	
Welcome to your fish and wildlife lands!	
Wildlife area management planning framework	
Purpose and organization of the plan	
Welcome to the wildlife area	Ĺ
Vision	
Introduction to the wildlife area	Ĺ
Success stories at the South Puget Sound Wildlife Area	Ĺ
Union River restoration and recreation	Ĺ
South Puget Sound western pond turtle recovery	)
Nisqually Reach Nature Center/National Wildlife Refuge partnerships	)
McNeil Island multiagency coordination and cleanup	3
Big Beef Creek instream restoration	1
Wildlife Area Description	í
Big Beef Creek/ Stavis Creek Units	7
Stavis Creek Unit	)
Lake Koeneman Unit	L
McNeil Island Unit	1
Nisqually Unit	7
Skokomish Unit	L
South Puget Sound Unit	ļ
Union River Unit	7
Part II. Wildlife Area Management and Planning	)
Land Ownership and Management	)
Acquisition history, funding, and purpose	)
Management Setting	Ĺ
Stewardship and volunteerism	
Recreation	7
Water access areas	Ĺ
Wildlife Area Goals Objectives and Monitoring 55	ĩ

Part III. Species and Habitat Management	. 73
Physical characteristics	. 73
Geology and soils	. 73
Hydrology	. 73
Climate	74
Ecological Values	75
Ecological systems and ecological integrity	75
Wetlands	76
Habitat connectivity	76
Species management	. 77
Overview	. 77
Game species overview and management	. 83
Diversity species overview and management	. 85
Fish Management	. 88
Eelgrass	. 92
Habitat Management	. 93
Forest Management Overview	. 93
Weed Management	. 94
Habitat Restoration	. 94
Climate Change Approach	. 98
Part IV. References	. 105
Appendices	. 107
Appendix A. Species and habitat information	. 108
Appendix B. Weed management plan	. 110
Appendix C. Fire response information	. 113
Appendix D. Public response summary	
Appendix E. Research and other studies	

# Tables

Table 1 - Management facilities and recreational structures associated with each wildlife area unit
Table 2 - Land use designations by wildlife area unit
Table 3 - Stewardship and volunteer opportunities for South Puget Sound Wildlife Area
Table 4 - Recreation use on the South Puget Sound Wildlife Area
Table 5 - Water access areas on and near the South Puget Sound Wildlife Area
Table 6 - South Puget Sound Wildlife Area goal, objectives, and performance measures
Table 7 - Ecological systems of concern on the South Puget Sound Wildlife Area
Table 8 - State and federal conservation status, SGCN inclusion, WDFW Priority Habitats and Species (PHS) criteria and priority areas for species that may occur on the South Puget Sound Wildlife Area
Table 9 - Estimated forest acres and management needs by unit
Table 10 - Weeds of primary concern on the South Puget Sound Wildlife Area
Table 11- Climate summary report (2010-2039) for Water Resource Inventory 16
Table 12 - Species on South Puget Sound Wildlife Area with moderate-high overall vulnerability* and high confidence (WDFW 2015) (Wilsey et al. 2019)
Table 13 - South Puget Sound Wildlife Area objectives with climate nexus
Table 14 - Species of Greatest Conservation Need (SGCN) relationship with Ecological Systems of Concern for South Puget Sound Wildlife Area
Table 15 - South Puget Sound Wildlife Area weed table
Table 16 - WDFW Response to public comments received during public review of the South Puget Sound Wildlife Area Management Plan draft under the State Environmental Policy Act
Table 17 - Summary of Research activities conducted on the South Puget Sound Wildlife Area
Figures
Figure 1 - South Puget Sound Wildlife Area vicinity
Figure 2 - Big Beef Creek/Stavis Creek units
Figure 3 - Lake Koeneman Unit
Figure 5 - Nisqually Reach Aquatic Reserve
Figure 6 - Nisqually Unit
Figure 7 - Skokomish Unit
Figure 8 - South Puget Sound Unit
Figure 9 - Union River Unit
Figure 10 - Bremerton, Washington average monthly high and low temperatures and precipitation
Figure 11 - Fish distribution for the north half of South Puget Sound Wildlife Area
Figure 12 - Fish distribution for the south half of South Puget Sound Wildlife Area
Figure 13 - Fire District Map for the South Puget Sound Wildlife Area

# Acronyms

DAHP Washington State Department of Archaeology & Historic Preservation

**DNR** Washington State Department of Natural Resources

DOCDepartment of CorrectionsDPSDistinct Population SegmentEIAEcological Integrity AssessmentEIMEcological Integrity Monitoring

ESA Endangered Species Act
ESU Evolutionary Significant Unit

GSA U. S. General Services Administration
HCSEG Hood Canal Salmon Enhancement Group

IMW Intensively Monitored WatershedIPM Integrated Pest Management

LWCF Land and Water Conservation Fund

MHHW Mean Higher High Water

NAWCA North American Wetland Conservation Act

**NPS** National Park Service

NRCS National Resources Conservation Service

PHS Priority Habitats and Species
RCW Revised Code of Washington

**RCO** Washington State Recreation and Conservation Office

SEPA State Environmental Policy Act

**SGCN** Species of Greatest Conservation Need

**SR** State Route

**SWAP** State Wildlife Action Plan

USFWS United States Fish and Wildlife Service
WAC Washington Administrative Code
WAAC Wildlife Area Advisory Committee

WAAC Wildlife Area Advisory Committee

WDFW Washington Department of Fish and Wildlife
WWRP Washington Wildlife and Recreation Program

# **Executive summary**

The South Puget Sound Wildlife Area is in Mason, Kitsap, Pierce, and Thurston counties and is comprised of eight units totaling 5,790 acres located to the east of the Olympic Mountains near the Olympic Peninsula, adjacent to the shorelines of the Puget Sound, and near the confluences of the Nisqually, Skokomish, and Union rivers. Units include urban habitat, forests, wetlands, freshwater waterbodies, marine intertidal habitat, island, historic prairie, and riparian habitats. The primary management focus on these units is estuary and floodplain conservation, forest restoration, recovery of federal and state listed species, and recreation. Featured conservation success stories include western pond turtle recovery, Union River and Big Beef Creek restoration, and successful partnerships and collaborations with Nisqually Reach Nature Center, Billy Frank Jr. Nisqually National Refuge, and Department of Corrections.

The South Puget Sound Wildlife Area offers a wide variety of recreational opportunities and is a wildlife viewing and nature appreciation destination for all ages. The Nisqually Reach Nature Center at the Nisqually Unit offers field trip opportunities and classroom activities. The Salmon Center at the Union River Unit provides education, research, and sustainable agriculture for the public and K-12 school children. For hunting related recreation, the wildlife area is most known for its quality waterfowl hunting opportunities. Access for waterfowl hunting is primarily by boat at the Skokomish, Nisqually, and Union River units. Freshwater fishing occurs on the Big Beef Creek, Stavis, and Lake Koeneman units; saltwater fishing occurs at Nisqually, Skokomish, and Union River units. A hand launch is available at the Union River Unit for kayaks, canoes, small boats, and paddle boards. Boating opportunities at Nisqually (Luhr's Landing) and Union River include motor boating, kayaking, canoeing, and paddle boarding. Fishing is widely popular on the Skokomish and Union rivers. Additionally, three water access areas are included within the wildlife area: Luhr's Landing, Smith Access, and Union River.

The South Puget Sound Wildlife Area supports a broad range of game and non-game species. The wildlife area supports various wintering waterfowl concentrations, a population of western pond turtles, and one of the largest harbor seal haul-out sites in Puget Sound. The wildlife area is also home to the federally threatened Oregon spotted frog, Chinook salmon, chum salmon, steelhead, bull trout, and marbled murrelet.

Habitat management activities that occur on the South Puget Sound Wildlife Area include estuary and riparian restoration, weed management, and forest management. Several salmon recovery projects have been completed and many are still in progress on the McNeil Island, Skokomish, and Union River units.

The five main goals of this wildlife area management plan are to: 1) protect and restore estuarine, nearshore, and riparian habitats for salmonid recovery, 2) achieve species diversity at levels consistent with healthy ecosystems, 3) maintain waterfowl and migratory bird management, 4) provide recreation opportunities, and 5) maintain productive and positive working relationships with neighbors, partners, and permitees. Within these main categories, the management plan lays out specific objectives and performance measures, and references implementation of other specific resources such as the weed management plan. Specific performance measures are shown in the following table.

Goals	Performance Measures
Protect and restore estuarine, nearshore, and	Linear feet of shoreline restored at McNeil Island
riparian habitats for salmonid recovery	Acres restored at Union River
Achieve species diversity at levels consistent	Acres improved for western pond turtle
with healthy ecosystems	Acres of open water maintained
	Acres improved for streaked horned lark
Maintain waterfowl and migratory bird management	Conduct a wetland inventory to prioritize waterfowl management
Provide recreation opportunities	Increase waterfowl hunting opportunities by improving blinds
	Improvements for wildlife viewing
	Develop a recreational plan for Lake Koeneman
	Assessment conducted for the Nisqually observational pier
	Parking enhancements completed at Big Beef Creek and Union River units
	Develop a trail connection between Chambers Creek Trail and South Puget Sound Unit
	Develop a strategy to address conflicts between pets and wildlife
Maintain productive and positive working relationships with neighbors, partners, and permitees	Development of a plan to create an urban wildlife centers at South Puget Sound and Union River units

# Part I. Wildlife Area management planning overview

# Introduction and agency mission<sup>1</sup>

### Welcome to your fish and wildlife lands!

The Washington Department of Fish and Wildlife (WDFW) provides active management for more than a million acres of public land, most of which falls within 33 wildlife areas across the state (https://wdfw.wa.gov/about/wdfw-lands). These diverse lands contain nearly all species and habitats present in Washington. With the loss of natural habitat posing the single greatest threat to native fish and wildlife, these wildlife areas play a critical conservation role. The wildlife area management plan addresses all aspects of resource management, highlights areas for public access, education, and stewardship, and aligns with statewide conservation goals.

In addition to protecting lands and water for habitat and people, WDFW manages land to preserve Washington's natural and cultural heritage, provide access for hunting, fishing, and wildlife-related recreation, and foster outdoor experiences and exploration throughout the state. We do this to support the species and habitats of Washington and ensure they prosper for the sake of the species and for our collective enjoyment well into the future.

An interdisciplinary team of WDFW staff members, including fish, habitat, and wildlife biologists, as well as enforcement and management, developed the South Puget Sound Wildlife Area Management Plan with significant public involvement. This included input from the local stakeholder-based South Puget Sound Wildlife Area Advisory Committee, public agencies, and interested residents.

# Wildlife area management planning framework

Management of wildlife areas is guided by WDFW's mission and strategic plan, as well as by state and federal laws. Each new plan is guided by the Wildlife Area Management Planning Framework (Framework), which summarizes the agency's mission, laws, policies, and approaches to management of fish and wildlife, as well as public use and recreation. To read the framework, visit: (https://wdfw.wa.gov/publications/01810).

### Purpose and organization of the plan

The purpose of the management plan is to guide management activities, including conservation and recreation, occurring on the South Puget Sound Wildlife Area for the next 10 years. Management goals, objectives, and performance measures are defined in the plan and are consistent with WDFW's mission, strategic plan, and requirements associated with the funds used to purchase the wildlife area lands. The plan provides a clear vision of how these lands are managed to a variety of audiences, including WDFW staff members and the public. Objectives in the plan depend on available budget. Budget reductions made during the life of this plan may delay implementation of some actions.

The plan is organized into four parts. Part I provides an overview of the wildlife area and associated units including size, location, purpose, and other features. It also includes success stories, which showcase conservation, restoration, and partnerships with volunteers.

Parts II covers the wildlife area in more depth, including information to guide management activities and document the history, land ownership, stewardship, and recreation activities. Part II concludes with goals and objectives for the planning area, summarizing the priority actions, owners, and timelines for implementation.

Part III focuses on species and habitat management. It also describes the physical setting, such as soils, geology, hydrology, and climate, as well as the effects of climate change. This section also describes the importance of the wildlife area as habitat for native game and non-game species.

Part IV is a compendium of appendices that include resources to support different areas of the plan, including species and habitat information, weed management, fire response, research, and other studies.

Under state law, the Washington State Department of Fish and Wildlife (WDFW) is charged with "preserving, protecting, and perpetuating" the state's fish and wildlife species, while also providing sustainable recreational opportunities that are compatible with fish and wildlife stewardship.

### Welcome to the wildlife area

### Introduction to the wildlife area

The South Puget Sound Wildlife Area is in Mason, Kitsap, Pierce, and Thurston counties and is comprised of eight units totaling 5,790 acres.

The South Puget Sound Wildlife Area's eight units are located to the east of the Olympic Mountains near the Olympic Peninsula, adjacent to the shorelines of the Puget Sound, and near the confluences of the Nisqually, Skokomish, and Union rivers. Units include urban habitat, forests, wetlands, freshwater waterbodies, marine intertidal habitat, island, historic prairie, and riparian habitats. The primary

### Vision

We envision the South Puget Sound Wildlife Area as an example of effective conservation in an urban setting that offers improved access for ecosystem friendly public recreation and environmental education.

management focus on these units is estuary and floodplain conservation, forest restoration, recovery of federal and state listed species, and recreation.

The South Puget Sound Wildlife Area supports recreation activities such as fishing, hunting, wildlife viewing, hiking, walking, photography, boating, and swimming.

# Success stories at the South Puget Sound Wildlife Area

### Union River restoration and recreation

The Union River Estuary restoration is a success story for both Hood Canal salmon and the local community. In 2013, full tidal exchange returned to 32 acres of former salt marsh and tidelands at the mouth of the Union River, completing a joint habitat restoration project by WDFW and Hood Canal Salmon Enhancement Group (refer to page 97 for more details). The estuarine habitat is recovering and with the help of community volunteers, WDFW has documented an increased number of at-risk Hood Canal summer chum salmon in the Union River. For two months of each year, community volunteers monitor a trap on the Union River and collect data to help track the habitat's recovery. This ongoing volunteer effort cultivates a positive culture of environmental stewardship and community within Belfair and the surrounding areas (refer to page 47, Table 3 for more details).



Union River Estuary. Photo by Sarah Wolfe.

In addition to volunteer opportunities, the Union River Estuary provides several miles of walking trails open to the public and receives hundreds of visitors year-round from across Western Washington. Some groups include Boys and Girls clubs, home school groups, public school groups, and social groups for parents, walking, photography, birding, painting, and more. The Union River Estuary also serves as a space for the Hood Canal Salmon Enhancement Group (HCSEG) to conduct environmental education programs. And ultimately, the Union River Estuary and its trails have helped the community foster a love for the outdoors, as well as serve as an encouraging example of how nature can recover and thrive.

The Union River Estuary trails are located next to the Salmon Center (HCSEG headquarters) and the Farm at Water's Edge, a small organic farm operated by HCSEG. Farm at Water's Edge also provides a unique benefit to the community, with organic U-Pick produce and eggs available by donation only, a community garden, and a variety of farm animals for public education and 4-H programs.

### South Puget Sound western pond turtle recovery

The western pond turtle, one of only two turtle species native to Washington, historically ranged from the Puget Sound lowlands in Washington to Baja California. By the 1980s, the western pond turtle essentially disappeared from the Puget Sound lowlands and by 1990, fewer than 200 individuals remained in Washington. The western pond turtle was

on a trajectory to disappear entirely from the state without immediate and significant conservation efforts.

2021 marks the 30th year of the western pond turtle recovery project in Washington. In 1993, the western pond turtle was listed as state endangered, jump-starting conservation efforts. The South Puget Sound Unit became home to the first western pond turtle recovery site in the Puget Sound lowlands, welcoming the initial release of 16 turtles in 1996.

The initial turtle releases were part of the Woodland Park Zoo's captive breeding program. Once nesting was observed on site, the captive breeding program was replaced with the head-start program in which eggs were collected and then hatched and reared at the zoo. Turtle releases have occurred annually since 1996 and the population has expanded from 16 to more than 250 individuals.



Western pond turtle hatchlings. Photo by Emily Butler.

Western pond turtle populations have a slow rate of growth, largely due to the high mortality of eggs and young. Predation is the primary cause of mortality for hatchlings and loss of eggs, while the failure of eggs to develop is often associated with unfavorable soil conditions. The loss or degradation of suitable habitat is a key factor limiting the recovery of this species. The emergence of a new shell disease also impedes management actions to establish new populations. The South Puget Sound Unit population will be one of the primary sources of western pond turtles for establishing new populations when suitable sites are found. Maintaining and improving habitat conditions for western pond turtles on the South Puget Sound Unit is vital for the recovery of this species.

### Nisqually Reach Nature Center/National Wildlife Refuge partnerships

The Nisqually Reach Nature Center (NRNC), a local non-profit education center, is located at Luhr Beach on the Nisqually Unit, which can be found on the western shore of the Nisqually Estuary adjacent to the Billy Frank Jr. Nisqually National Refuge. For over 35 years, the Nisqually Reach Nature Center has offered environmental education to thousands of children and young adults. In a typical year, around 3,000 school-age kids visit the Nature Center with their teachers, parents, or caregivers. Research activities include citizen/community science monitoring of pigeon guillemots, forage fish, larval crabs, and water quality. Emphasis has expanded from public outreach to providing supplemental classroom, laboratory, and field trip opportunities for schools in Thurston and Pierce counties and beyond.

The Billy Frank Jr. Nisqually National Refuge was established in 1974 to protect the delta and its diversity of fish

and wildlife habitats. The Refuge directly adjoins the WDFW Nisqually Unit where cooperative management benefits both the conservation of critical natural resources and the recovery of imperiled species and habitats. This area provides critical habitat for migratory birds, waterfowl, seabirds, shorebirds, songbirds, and raptors. In 2009, a restoration project removed a dike to reconnect 762 acres of the Nisqually Estuary with the tides of Puget Sound, a great benefit to salmon. The Refuge is an important partner to WDFW, NRNC, and the Nisqually Tribe in conservation and education.

The Billy Frank Jr. Nisqually National Refuge and WDFW's Nisqually Unit serves as an important background landscape for programs at the Nisqually



Nisqually Reach Nature Center environmental education.

Photo by Daniel Hull.

Reach Nature Center. For more information, visit: https://www.fws.gov/refuge/Billy\_Frank\_Jr\_Nisqually/.

WDFW stewards the adjacent public boat launch, a part of the Luhr's Landing Access Area on the Nisqually Unit and maintains a 10-year cooperative land use agreement for use of the Nature Center facility. An executive director and board lead operations of the center, which is run by staff volunteers who help maintain the facility and aquariums. Onsite care takers help monitor use and educate the public at the public boat launch. The Nisqually Nature Center is funded through education grants and donations. For more information, visit: <a href="http://nisquallyestuary.org/">http://nisquallyestuary.org/</a>.

## McNeil Island multiagency coordination and cleanup

The Department of Corrections (WDOC) has maintained an active presence on McNeil Island since 1984. Under a deed and stewardship agreement, the WDOC in partnership with WDFW and Department of Natural Resources (WDNR), is working to restore habitat, providing transport, and maintaining essential infrastructure. Habitat restoration efforts on the island provide career and professional growth opportunities to the incarcerated population.

Over the past year, WDOC staff and incarcerated worker crews have reclaimed nearly 60 acres previously overrun by invasive scotch broom and blackberry to allow native vegetation to establish. These efforts maintain critical firebreaks and provide sources of forage for wildlife.

In 2018, Incarcerated Beekeepers started hives for Carniolan and Italian honeybees with assistance by the Olympia Beekeepers Association and The Evergreen State College. The hives establishment has been a sweet success for all involved, as well as providing insect diversity to the island's ecosystem and benefitting the historic apple orchard.

The WDOC Diesel Shop successfully spearheaded multiple side projects in conjunction with WDOC grounds crews to recycle scrap metals and remove vehicles and dated equipment for state surplus. Working with the Department of Ecology, 56 electrical powerline transformers and more than 1,730 tires scattered across the island were collected and recycled. WDOC continues to work with stakeholders, including WDFW, WDNR, Department of Archaeology and Historic Preservation, Department of Social and Health Services, Department of Enterprise Services, and General Services Administration to remove debris, dilapidated structures, and waste across the island and its shores.

WDOC collaborated with WDFW and WDNR on marine habitat shoreline restoration projects providing support to construction activities that restore tidal exchange and fish passage at Milewa Estuary as well as removal of shoreline debris along marine shorelines impacting aquatic species. Restoration of natural conditions along shorelines provides



Italian beehive frame and beekeepers. Photo by WDOC.

important habitat for migrating juvenile salmon, shorebirds, and spawning forage fish. WDOC provided and coordinated transportation of materials, locations for staging and storage of materials, as well as providing direct support for construction efforts. In the past three years, three barges with 80 cubic yards of creosote material, submarine cable, concrete, road fill, and two culverts were removed from Milewa Creek, and 61 ecology blocks, 14 voided slab concrete sections, 33 creosote piling, 10 concrete sections for the old barge landing site. Additionally, WDNR aquatic restoration shoreline work occurred along the shoreline which included removing concrete shoreline armoring, plastic, creosote-treated piles, a wood bulkhead, concrete, and metal debris, a 100-yearold derelict boat, and tons of WWII era bundled torpedo netting.

These and other efforts have succeeded in providing incarcerated workers with opportunities to re-build and restore old equipment back to its functioning state, offering both a professional growth opportunity and a cost savings to the state. The equipment restored includes mowers, tractors, and other assets that assist in the efforts to maintain McNeil Island.

### Big Beef Creek instream restoration

An extensive floodplain reconnection and large woody debris placement project occurred in lower Big Beef Creek between 2015-2017. The project was part of the Intensively Monitored Watersheds (IMW) study to monitor life-stage changes in coho salmon abundance, survival, and growth. The project was in partnership with the Hood Canal Salmon Enhancement Group and Hood Canal Coordinating Committee. Habitat restoration included removal of roads in the floodplain and installation of over 30 large wood log jams to improve channel complexity. The site includes a fish weir which provides salmonid data, specifically marine survival data of wild coho. This is a rare and valuable dataset used for harvest management in Hood Canal and for salmon recovery science. The site is part of the IMW project which evaluates salmon population response to restoration actions.

The IMW study evaluates salmonid response to restoration treatments in four stream complexes in Western Washington. Big Beef Creek harbors



Big Beef Creek Restoration. Photo by The Salmon Center.

several populations of native fish including summer chum, fall chum, and coho salmon, steelhead, and cutthroat trout. Of these, summer chum salmon and steelhead are currently listed as threatened under the Endangered Species Act

(ESA). Though abundant historically, summer chum had been extirpated from Big Beef Creek and were re-introduced in 2005.

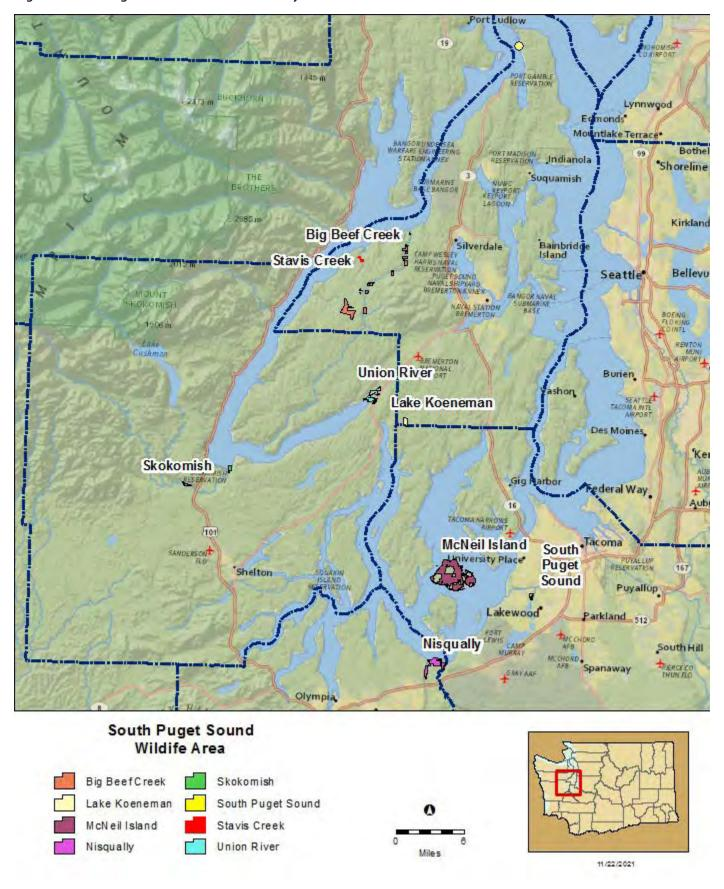
The restoration project occurred on land owned by the WDFW, WDNR, and the University of Washington (UW). Since that time, Forterra funded the initial acquisition from UW and held the land in conservation until HCSEG was able to purchase the UW property. Once the final site restoration work is completed, the property has been approved to be managed by WDFW long term.

# Wildlife Area Description

The South Puget Sound Wildlife Area includes eight units: Big Beef Creek, Lake Koeneman, McNeil Island, Nisqually, Skokomish, South Puget Sound, Stavis Creek, and Union River (Figure 1). This section includes an overview of the size and location of each unit as well as the types of resources, recreation/public use, land ownership, and land management that occur in each unit. The South Puget Sound Wildlife Area is in Mason, Kitsap, Pierce, and Thurston counties totaling 5,790 acres. The units range from 41 to 3,119 acres and vary in elevation from 0 to 645 feet.

South Puget Sound Wildlife Area Information	
Acres	5,790
Acquisition Dates	1929 - 2014
Acquisition Funding	U.S. Fish and Wildlife Service – Pittman Robertson, Dingell-Johnson National Coastal Wetlands Conservation, North American Wetlands Conservation Act, National Fish and Wildlife Foundation.
	National Park Service – Land and Water Conservation Fund.
	Recreation and Conservation Office – Washington Wildlife and Recreation Program; Aquatic Lands Enhancement Account, Boating Facilities Program, Bonds.
	Washington Department of Fish and Wildlife – Wildlife Fund, donation, and transfer
Elevation Range	0 – 645 ft
Recreational Opportunities	Waterfowl hunting, fishing, wildlife viewing, hiking, walking, photography, boating, and swimming.

Figure 1- South Puget Sound Wildlife Area vicinity



# Big Beef Creek/ Stavis Creek Units



Big Beef Creek Unit. Photo by Alan L. Bauer.

Acres	1,071
Acquisition Dates	1997 - 2011
Acquisition Funding	Recreation and Conservation Office – Washington Wildlife and Recreation Program; Donation
Purpose	Wetland and riparian preservation/ conservation and salmon protection
Elevation Range	7 – 645 ft
Recreational Opportunities	Hunting, fishing, wildlife viewing, canoeing, kayaking, and mountain biking
Access	https://wdfw.wa.gov/places-to-go/wildlife-areas/big-beef-creek-wildlife-area-unit

The Big Beef Creek Unit consists of multiple parcels throughout the Big Beef Creek and Stavis Creek watersheds in Kitsap County, three miles west of Silverdale. WDFW acquired the unit in the late 1990s as part of an effort to acquire additional sections on the Kitsap Peninsula for the Hood Canal Salmon Sanctuary Area, identified as critical habitat for coho and chum salmon protection. In addition, three conservation easements (13 acres) purchased from RCO provide additional protection.

In the upper watershed of Big Beef Creek, WDFW owns land in the headwaters at Morgan's Marsh. This land is generally in a natural condition with high functioning habitat, but there is a network of logging roads throughout the property. Around 2018, the removal of a culvert restored hydrogeomorphic process between a wetland and a tributary stream.

The Morgan Marsh tract is the largest parcel in the unit, encompassing 562 acres. Habitats include mixed conifer uplands, headwater open water, shrub, forested wetlands, beaver ponds, floodplain, riparian habitat, and second-growth evergreen forest. Species known to occur on the unit include coho salmon, fall and summer chum salmon, steelhead, cutthroat trout, rainbow trout, waterfowl, great blue heron, purple martin, bald eagle, osprey, pileated woodpecker, beaver, black-tail deer, cougar, coyote, bobcat, and black bear.

Between 2015 and 2017, the Hood Canal Salmon Enhancement Group (HCSEG) sponsored a phased large-scale restoration project on Big Beef Creek as part of the Intensively Monitored Watersheds (IMW) study (refer to success story and Fish Management section). HCSEG acquired the UW property in 2019. WDFW will ultimately acquire the property from HCSEG for long-term stewardship and when that occurs, additional restoration opportunities can be considered.

Access to Hintzville Ponds and Morgan Marsh sites are walk- or bike-in only and are located off Lost Highway West. The Lost Highway is mostly a gravel road that winds through several private, residential parcels for about two miles where visitors arrive at a yellow gate and the boundary of the unit. There is a small parking pull off located near this gate. Walk-in access to Hintzville Ponds from here is along an old road grade, then trail to the west. There is no designated access point for Morgan Marsh, however visitors may find unmanaged trails beyond the gate and to the east of the gravel road. Common recreational activities include hunting, fishing, canoeing/kayaking, hiking, and wildlife viewing.

Management priorities identified in this plan include:

- Restore natural function and processes of aquatic systems on the wildlife area that benefit focal species, including maintaining and encouraging beaver presence where appropriate (1D).
- Develop a plan to address access and enhanced parking for Big Beef Creek Unit, Morgan Marsh by 2024 (7L).
- Include Big Beef Creek Unit in annual midwinter waterfowl surveys (4B).
- Conduct a wetland inventory on the wildlife area by 2025 and prioritize waterfowl management. (4C).
- Reduce illegal and unauthorized activities within two years and continue to reduce violations over the term of the plan (11A).
- Assess target shooting needs and opportunities and implement site plan in accordance with new statewide target shooting standards by 2025 (7I).



Bear peering through the grass.

### Stavis Creek Unit



Stavis Creek Unit. Photo by Alan L. Bauer.

Acres	41
Acquisition Dates	2000
Acquisition Funding	Recreation and Conservation Office – Washington Wildlife and Recreation Program
Purpose	Endangered species habitat Conservation
Elevation Range	26 - 323 ft
Recreational Opportunities	Hunting, fishing, hiking, and wildlife viewing
Access	https://wdfw.wa.gov/places-to-go/wildlife-areas/big-beef-creek-wildlife-area-unit

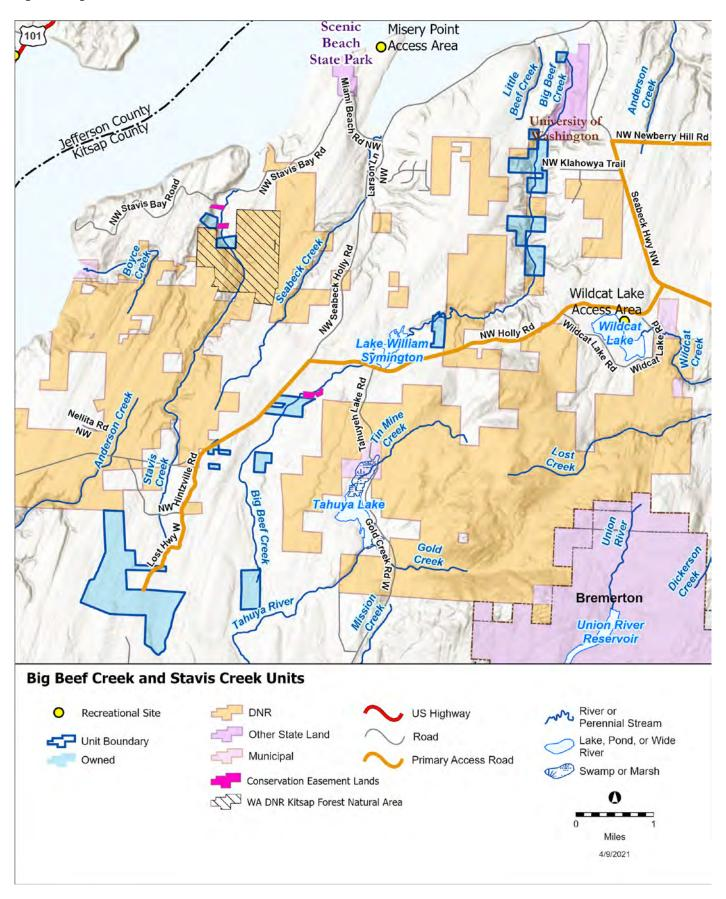
The Stavis Creek Unit is located west of Seabeck off Stavis Bay Road NW in Kitsap County and consists of two parcels in the Stavis Creek watershed. The property is located near the WDNR Stavis Creek Natural Area (https://www.dnr.wa.gov/stavis-natural-resources-conservation-area).

The Stavis Creek parcels are part of an interconnected network of public land in the watershed, which provides high quality intact habitat in rural west Kitsap. Habitats include mixed conifer uplands, headwater open water, shrub, forested wetlands, beaver ponds, floodplain, riparian habitat, and second-growth evergreen forest. Stavis Creek is the control stream for the IMW study, making it integral to the success of that study.


Species known to exist on the unit include coho salmon, fall and summer chum salmon, steelhead, cutthroat trout, rainbow trout, waterfowl, great blue heron, purple martin, bald eagle, osprey, pileated woodpecker, beaver, black-tail deer, cougar, coyote, bobcat, and black bear.

There is limited walk-in access to the Stavis Creek Unit and common recreational activities include hunting, fishing, hiking, and wildlife viewing. There is no official wildlife area entry point.

Figure 2- Big Beef Creek/Stavis Creek units.



# Lake Koeneman Unit



Lake reflections – Lake Koeneman Unit. Photo by Alan L. Bauer.

Acres	150
Acquisition Dates	1952
Acquisition Funding	U. S. Fish and Wildlife Service – Dingell-Johnson Washington Department of Fish and Wildlife – Wildlife Fund
Purpose	Water access, fishing, and hunting
Elevation Range	196 - 312 ft
Recreational Opportunities	Hunting, fishing, wildlife viewing, and hiking
Access	https://wdfw.wa.gov/places-to-go/wildlife-areas/lake-koeneman-wildlife-area-unit

Although previously listed as a WDFW water access area, the Lake Koeneman Unit now joins the wildlife area and is located on the Kitsap Peninsula in Kitsap County, about six miles southeast of Belfair, and west of Carney Lake. WDFW formerly managed this property as a water access area prior to 2020 and currently manages it as a separate unit. The Department made this change to improve general management and increase conservation actions for this unique property.

Lake Koeneman is one of the few protected and relatively undisturbed natural lakes in the vicinity and is part of the headwaters of the Rocky Creek watershed, which is relatively intact and has received conservation investments by Great Peninsula Conservancy and the Salmon Recovery Funding Board, among other entities. The unit includes riparian habitat, scrub wetlands, open water, small meadows, and mature second-growth evergreen forest. Lake Koeneman is considered a lowland lake about 19 acres in size. The lake and associated wetlands provide valuable water quality, hydrology, and habitat functions for the Rocky Creek watershed.

The property provides habitat for western toad, great blue heron, osprey, black-tail deer, bear, cougar, coyote, bobcat, waterfowl, bald eagles, beaver, coho salmon, steelhead, and cutthroat trout.

There is public access through an agreement with Alpine Evergreen Timber Company and is limited to walk-in only on a 1.4-mile primitive trail with parking available at the Carney Lake public access point on Wright-Bliss Road. WDFW stocks the lake annually with rainbow trout.

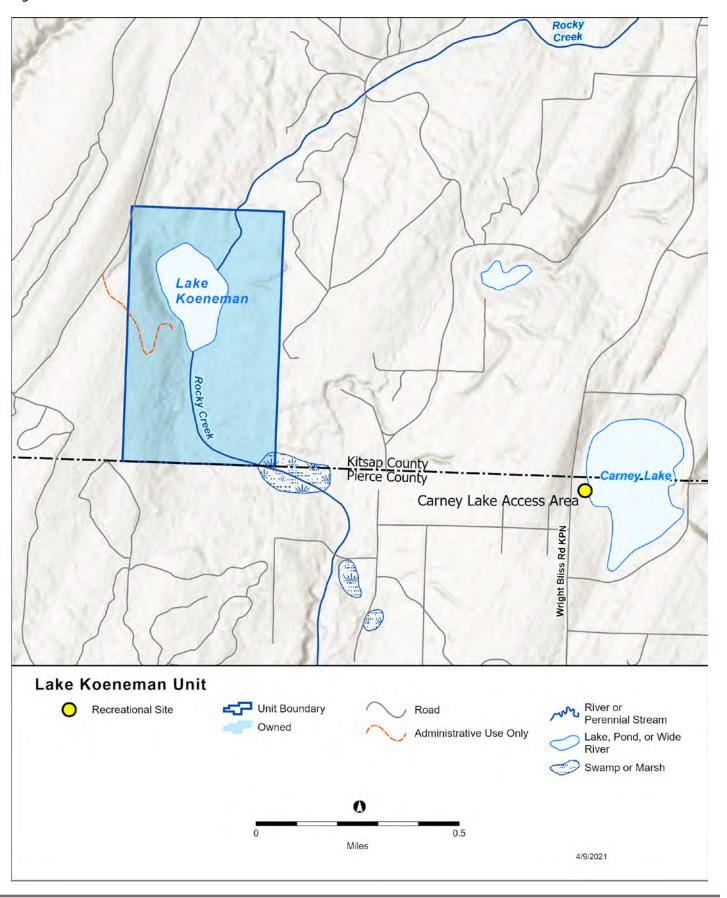
### Management priorities include:

- Develop a plan to manage access and establish recreation priorities on Lake Koeneman by 2022 (7H).
- Include Lake Koeneman Unit in annual midwinter waterfowl surveys (4B).
- Conduct a wetland inventory on the wildlife area by 2025 and prioritize waterfowl management. (4C).
- Conduct species surveys at Lake Koeneman (e.g., amphibian, waterfowl, fish, mammals, butterflies) by 2022 (3H).



Lush forest hike - Lake Koeneman Unit. Photo by Alan L. Bauer.

Figure 3- Lake Koeneman Unit.



## McNeil Island Unit



Harbor seals on Gertrude Island, Still Harbor, McNeil Island. Photo by Dyanna Lambourn, WDFW.

Acres	3,119
Acquisition Dates	1984
Acquisition Funding	Transfer
Purpose	Habitat conservation, sanctuary for the feeding and breeding of wildlife, preservation of natural shoreline, and marine mammal protection
Elevation Range	0 – 335 ft
Recreational Opportunities	None, recreation access is restricted.
Access	No public access

The McNeil Island Unit is in South Puget Sound approximately seven miles southwest of Tacoma in Pierce County. WDFW currently manages the McNeil Island Unit for wildlife and habitat conservation for the betterment of endangered species. In 1984, the federal government conveyed a deed for over 3,100 acres (approximately 70% of McNeil Island) to WDFW for wildlife conservation use. The other 30% of the island is deeded for correctional facility use under the operation of the Department of Corrections (WDOC). Currently, there are no incarcerated individuals residing on McNeil Island. The Department of Social and Health Services operates a Special Commitment Center on McNeil Island and leases facilities from WDOC. From 1875 until 2011, the island was the site of a former federal penitentiary and was later operated by the WDOC as a state correctional facility but is no longer in operation. The island is currently managed by WDOC and WDFW. McNeil Island is closed to the public under the deed restrictions and in agreement with WDOC.

Historic use of the island for a federal penitentiary resulted in locations being highly impacted by relict structures and debris. WDFW collaborates with WDNR and WDOC on habitat restoration on much of the island. Marine shoreline habitat restoration projects were completed along Still Harbor (2018), the vehicle barge landing (2019), and Milewa

Creek Estuary (2021). Additional marine shoreline habitat restoration efforts are in planning and design stages at Bodley Creek and Floyds Cove.

McNeil Island has approximately 14 miles of coastline and 2,300 acres of forestland that provide habitat for a broad range of fish and wildlife species. Many species of fish, seabirds, and marine mammals benefit from the shoreline habitat. The upland areas of McNeil Island include forested, riparian, and wetland habitats which benefit mammals, avian species, invertebrates, and fish. Waterfowl and marine birds commonly seen around McNeil Island include loons, cormorants, gulls, grebes, scoters, harlequin ducks, goldeneyes, bufflehead, long-tailed ducks, great-blue heron, mergansers, mallard, American widgeon, Canada geese, and black brant. Bald eagle, band-tailed pigeon, and purple martins are also present. Although California and Stellar sea lions are occasionally seen in the area, harbor seals are the most frequent and abundant marine mammal. Because of its closed harbor status, Still Harbor is the only harbor seal rookery in South Puget Sound where the population is free from human disturbance and frequent boat traffic.

WDFW collaborates with USFWS, WDNR, WDOC, DSHS, and other resource agencies to identify locations for large whale carcasses to naturally decompose, and McNeil Island has been successfully utilized numerous times in the past at Baldwin and Hyde points. There are very few remote locations in the Salish Sea where large whale carcasses can be allowed to decompose naturally without major concerns from the public about odors and health issues. Marine mammal carcasses have historically been an important component of marine and coastal ecosystems.

A portion of the unit is within the Nisqually Reach Aquatic Reserve, extending from the Nisqually River Delta across Nisqually Reach and around Anderson Island and Ketron Island to the shores of McNeil Island (Figure 5). Current proposals for expanding the aquatic reserve are under consideration and could have the potential to encompass the entire McNeil Island Unit.

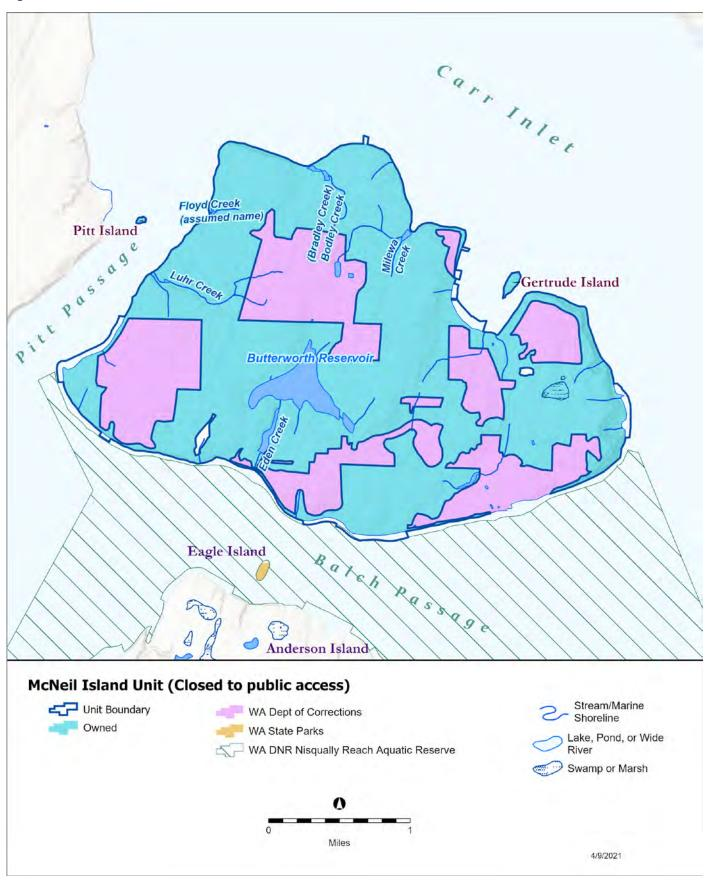
#### Management priorities include:

- Identify and implement forest health treatments for the wildlife area over the next 10 years (2A).
- Conduct species surveys at McNeil Island (e.g., amphibian, waterfowl, fish, mammals, butterflies) by 2022 (3H).
- Include McNeil Island Unit in annual mid-winter waterfowl surveys (4B).
- Develop a strategy to reintroduce streaked horn lark on McNeil Island by 2026 (3I).
- Complete habitat restoration projects along the marine shoreline at McNeil Island by 2031 (6B).
- Determine and evaluate the need, feasibility, and potential conflicts with land use and formalize working relationships with WDOC and other agencies regarding McNeil Island by 2025 (9A).
- In collaboration with WDNR and WDOC, develop a strategy for addressing whale disposal at McNeil Island (9E).
- Develop a plan to assess the removal of the Buttersworth dam and associated reservoir – and Ellen Creek Dam by 2023 (11G).



Common murre - McNeil Island Unit. Photo by Dyanna Lambourn.

Figure 4 - McNeil Island Unit.



# Nisqually Unit



Nisqually Unit - McAllister Creek (left) taken from the boardwalk on the Refuge. Photo by Alan L. Bauer.

Acres	654
Acquisition Dates	1966 -1970
Acquisition Funding	National Park Service – Land and Water Conservation Fund; Recreation and Conservation Office – Aquatic Lands Enhancement Account, Boating Facilities Program, Bonds
Purpose	Habitat conservation, multipurpose outdoor recreation area including public hunting and fishing, sightseeing, photography, nature study (public education), and boating
Elevation Range	0 - 257 ft
Recreational Opportunities	Waterfowl hunting, fishing, wildlife viewing, walking, photography, boating, nature study
Access	https://wdfw.wa.gov/places-to-go/wildlife-areas/nisqually-wildlife-area-unit

The Nisqually Unit is located nine miles northeast of Olympia in Thurston County near the confluence of the Nisqually River within the Puget Sound and adjacent to the Billy Frank Jr. Nisqually National Wildlife Refuge. In 1965, the Port of Tacoma proposed to convert 1,100 acres of the Delta into a deepwater port. In 1967, the Port of Olympia proposed to construct an aluminum mill on the Delta. Finally, in 1974, the Delta was recognized for its unique estuarian, aquatic, and wildlife resources. Due in large part to community action, the USFWS purchased 1,285 acres of the delta adjacent to the Nisqually Unit to create the Billy Frank Jr. Nisqually National Wildlife Refuge.

Habitat types include estuarian marine wetlands and marine deep-water habitats in the Nisqually River Delta, saltmarsh, open mud flats, freshwater marsh, shoreline, open grassland, riparian woodland, and upland forest.

The Nisqually Estuary provides important transitional and rearing zones for federally threatened Chinook salmon, steelhead and bull trout, chum salmon, coho salmon, coastal resident sea-run cutthroat trout, sockeye salmon, Pacific sand lance, surf smelt, shorebirds, raptors, waterfowl, and various species of marine mammals.

In 2009, a dramatic estuary restoration project occurred on the wildlife refuge when the Brown Farm dike was removed, and 762 acres returned to tidal influence reconnecting the historic slough system in the delta to Puget Sound. For more information, visit <a href="https://www.fws.gov/refuge/Billy\_Frank\_Jr\_Nisqually/about/habitat\_restoration.html">https://www.fws.gov/refuge/Billy\_Frank\_Jr\_Nisqually/about/habitat\_restoration.html</a>. The reconnecting of tidal marsh and floodplains increased saltmarsh in the southern reach of Puget Sound by 55%.

The Nisqually Estuary is a birding showcase for large concentrations of shorebirds, wintering waterfowl, and raptors. Additionally, the unit offers opportunities for waterfowl hunting, fishing, sightseeing, walking/hiking, photography, nature study, and boating. Luhr's Landing Access Area provides water access to recreational, tribal, and commercial boaters.

The Luhr's Landing Access Area and Nisqually Reach Nature Center are both located within this unit. An RCO Boating Facilities Program grant is funding renovation of the Luhr's Landing Access Site, enhancing the boat launch, restroom, and parking area and is expected to be completed by 2022. The facility used by the Nisqually Reach Nature Center (NRNC) is owned by WDFW and leased out to the non-profit education organization.

A portion of the unit is within the NRNC Nisqually Reach Aquatic Reserve, extending from the Nisqually River Delta across Nisqually Reach and around Anderson Island and Ketron Island to the shores of McNeil Island (Figure 5). Designated in 2011, the Nisqually Reach Aquatic Reserve is part of a network of protected ecosystems in the Nisqually Reach area, which includes the Billy Frank Nisqually National Wildlife Refuge. For more information, visit: https://www.dnr.wa.gov/managed-lands/aquatic-reserves/nisqually-reach-aquatic-reserve.

#### Management priorities include:

- Continue to support the Nisqually Reach Nature Center (9C).
- Monitor eelgrass on the wildlife area (6E).
- Monitor project success of the re-development at Luhr's Landing by 2023 (11C).
- Develop feasibility and design analysis to redesign or replace Nisqually Nature Reach Center by 2027 (11D).
- Monitor project success of the re-development at Luhr's Landing by 2023 (11C).

Figure 5 - Nisqually Reach Aquatic Reserve.

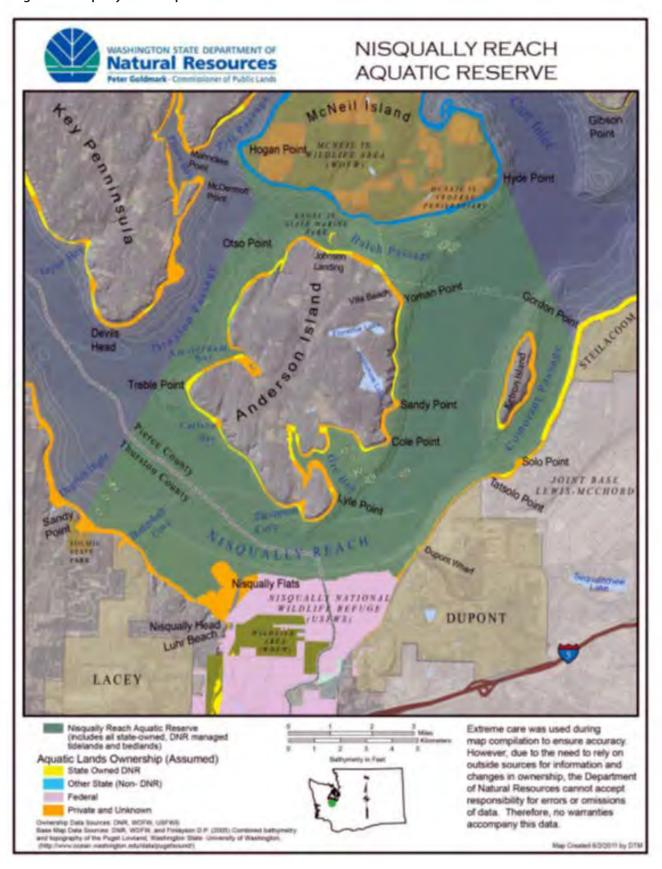
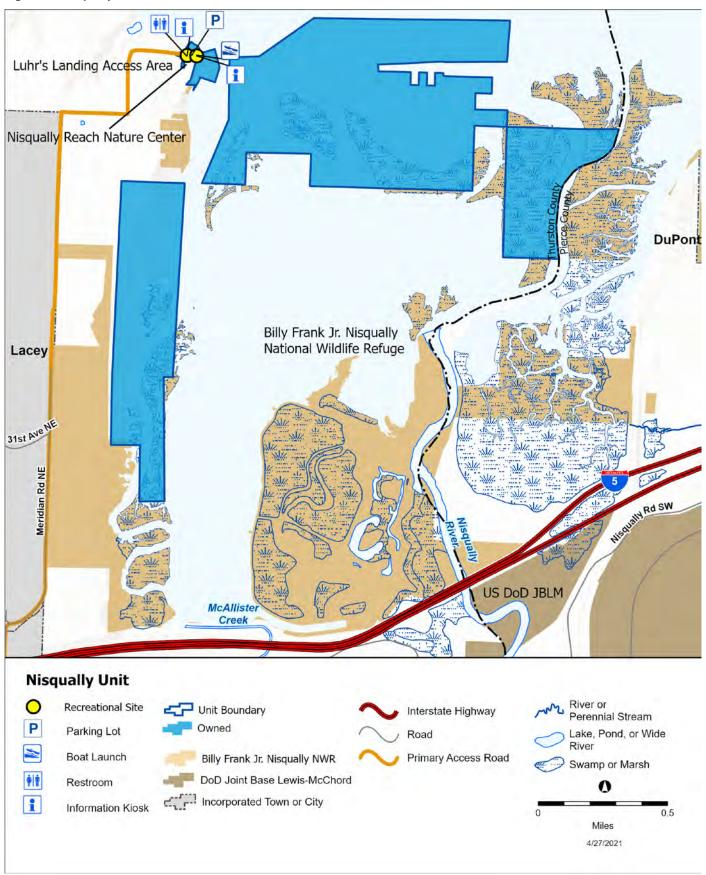


Figure 6 - Nisqually Unit.



# Skokomish Unit



Skokomish River Delta. Photo by Alan L. Bauer.

Acres	225
Acquisition Dates	1968 - 1991
Acquisition Funding	National Park Service – Land and Water Conservation Fund; Recreation and Conservation Office – Bonds; WDFW – Wildlife Funds, transfer
Purpose	Boat-in waterfowl hunting and fishing access, public shooting
Elevation Range	0 - 4 ft
Recreational Opportunities	Waterfowl hunting, fishing, wildlife viewing, photography, boating, hiking, walking, and swimming
Access	https://wdfw.wa.gov/places-to-go/wildlife-areas/skokomish-wildlife-area-unit

The Skokomish Unit consists of two non-contiguous properties. The first area is located 1.5 miles south of Union on Highway 106 in Mason County. Access to this portion of the unit is by water only. This area includes 95 acres of estuary and marine wetlands flanked by estuarian marine deep-water habitats of the river's main channel and a side tributary of the estuary. The second area, located west of Highway 101 off North Sunnyside Road, is a 65-acre tract access area commonly referred to as the Smith Access Area.

Habitat features include marine estuary, floodplain, and riparian. The unit supports marine mammals, waterfowl, migratory birds, shorebirds, salmonids, and other aquatic species.

WDFW is collaborating with the Mason Conservation District, Floodplains by Design, and U.S. Forest Service

Cooperative on floodplain restoration projects. The unit offers opportunities for boating, waterfowl hunting, hiking, wildlife viewing, and swimming. Road access is limited and primitive. The Smith Access Area offers a non-paved small parking area and provides river access for hand launching of small boats.

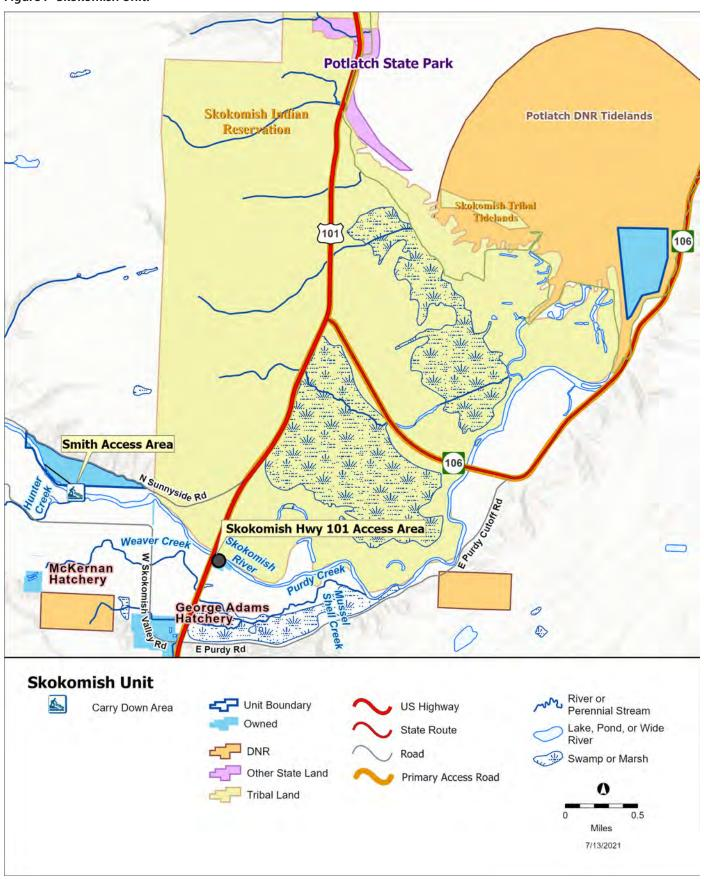
### Management priorities include:

- Collaborate with the Mason Conservation District on restoration activities at RM 6.5 on the Skokomish River by 2024 (6A).
- Develop a plan to manage public use on the Smith Access by 2022 (7F).
- Evaluate recreational opportunities on the wildlife area by 2022; and establish unit rules to designate access by 2023 (7B).
- Complete four projects to improve recreational access on the wildlife area within the life of the plan (7G).



Long-billed dowitcher. Photo by Alan L. Bauer.

Figure 7- Skokomish Unit.



# South Puget Sound Unit



Meadow area - South Puget Sound Unit. Photo by Alan Billingsley.

Acres	72
Acquisition Dates	1929 - 1976
Acquisition Funding	Washington Department of Fish and Wildlife – Wildlife Funds, transfer
Purpose	Hatcheries and game farm
Elevation Range	153 - 254 ft
Recreational Opportunities	Wildlife viewing, running, walking, and dog walking
Access	https://wdfw.wa.gov/places-to-go/wildlife-areas/south-puget-sound-wildlife-area-unit

The South Puget Sound Unit is within the city limits of Lakewood in Pierce County and includes the Lakewood Hatchery. The unit was purchased and used as a game farm to support the WDFW pheasant release program until the 1980s. Additionally, WDFW installed a fish hatchery on the unit which provides trout and salmonids to support recreational fisheries. Another purpose of this unit is to provide a local urban wildlife interpretative center.

The unit includes one of the last remnants of the South Puget Sound prairie ecosystem in the region that once stretched across thousands of acres. Although now surrounded by urban development, the property continues to support a variety of species adapted to open grasslands. This wildlife area unit also supports several imperiled, state listed threatened or endangered species such as the western pond turtle, Oregon spotted frog, and Oregon white oak.

There is a half mile paved trail on the west side of the unit. Recreation opportunities include walking, wildlife viewing, and on-leash dog walking. The entire South Puget Sound Unit is a designated safety zone and it is unlawful to hunt at this unit. The hatchery maintains limited visitor hours, but the remainder of the facilities and associated administrative areas are closed to the public.

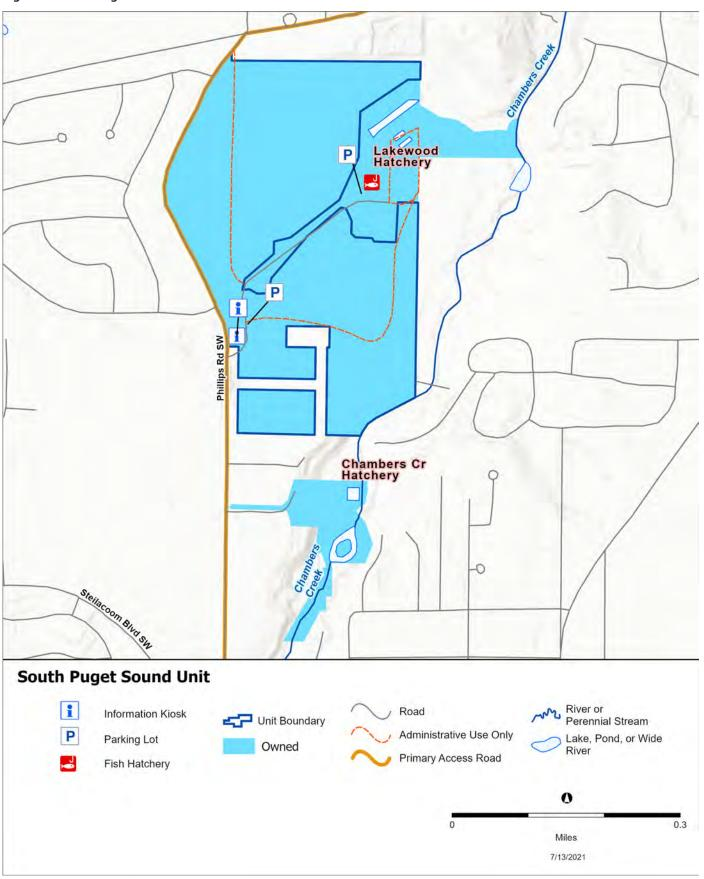
#### Management priorities include:

- Evaluate oak prairie habitat and develop a strategy for oak recruitment by 2024 (1C).
- Monitor Oregon spotted frog and western pond turtle populations (3B/3C).
- Improve nesting habitat for western pond turtles (3D).
- Limit public access to western pond turtle area (3F).
- Develop a plan to create an urban wildlife center using other successful models and case studies by 2023 (9B).
- Maintain strong working relationships with current volunteer groups (9D).
- Reduce illegal and unauthorized activities within two years and continue to reduce violations over the term of the plan (11A).
- Develop a strategy to resolve water supply issues on the South Puget Sound Wildlife Area by 2028 (11H).
- Develop a strategy to address conflict between pets and wildlife by 2023 (7M).



Dog walkers at South Puget Sound Unit. Photo by Alan L. Bauer.

Figure 8 - South Puget Sound Unit.



# Union River Unit



Union River Unit pedestrian bridge. Photo by Alan L. Bauer.

Acres	458
Acquisition Dates	1962 - 2014
Acquisition Funding	U.S. Fish and Wildlife Service – National Coastal Wetlands Conservation, North American Wetlands Conservation Act; National Fish and Wildlife Foundation; Recreation Conservation Office – Washington Wildlife and Recreation Program, Aquatic Lands Enhancement Account; Washington Department of Fish and Wildlife – Wildlife Funds, transfer
Purpose	Habitat for waterfowl and endangered species, estuary protection, saltwater, and freshwater fishing
Elevation Range	0 - 52 ft
<b>Recreational Opportunities</b>	Wildlife viewing, hiking, running, walking, boating, and photography
Access	https://wdfw.wa.gov/places-to-go/wildlife-areas/union-river-wildlife-area-unit

The Union River Unit is near the town of Belfair in Mason County at the inland terminus of Hood Canal. The unit is part of the larger complex of conservation and recreation lands that encompass Lynch Cove, the mouth of the Union River, and surrounding forested shorelines. The unit is designated for the purpose of perpetuating the coastal wetland ecosystem that benefits waterfowl and endangered species. Adjacent conservation lands owned by the Hood Canal Salmon Enhancement Group (HCSEG) and North Mason School District (Theler Community Center) offer additional access points and similar recreation opportunities.

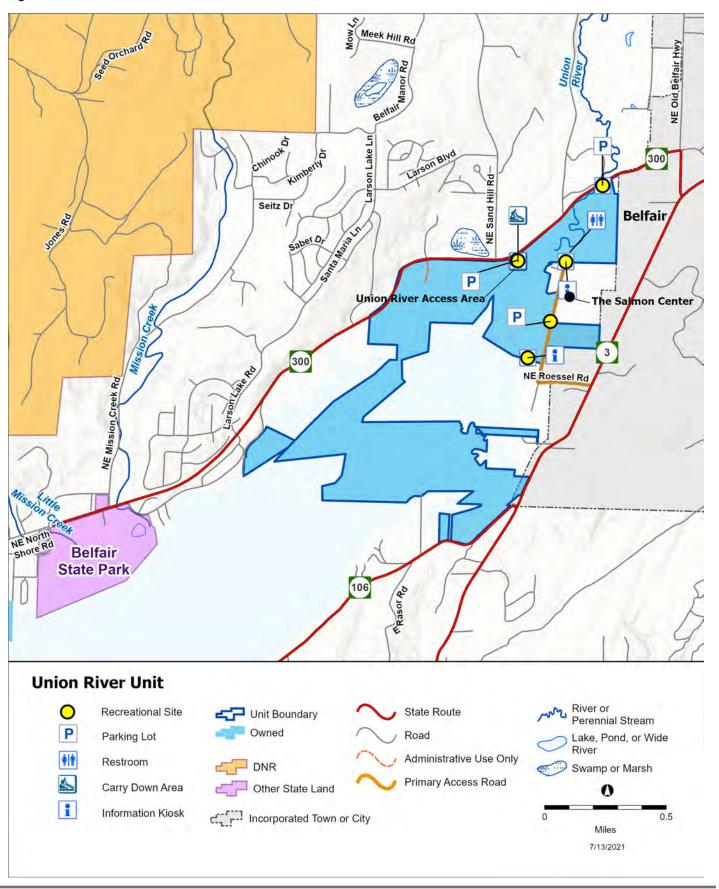
The unit is comprised mostly of estuarian and marine wetlands and, to a lesser extent, freshwater emergent and freshwater forested scrub/shrub wetlands, lowland mixed forest, and riparian areas. Species known to occur here include coho salmon, fall chum and Hood Canal summer chum salmon, steelhead, cutthroat trout, rainbow trout, sturgeon, waterfowl, shorebirds, great blue heron, bald eagle, osprey, beaver, and black-tailed deer. In 2013, WDFW partnered with HCSEG to restore 31 acres of estuary habitat.

The Union River Unit offers great opportunities to view wildlife and enjoy nature from the extensive well-maintained trails, with 1.5 miles on WDFW-managed lands and 2 miles on adjoining conservation land that surround the Union River Estuary. Recreation includes hunting, fishing, canoeing, kayaking, hiking, walking, running, wildlife viewing, and photography. Public access features include four waterfowl hunting blinds (accessed by boat). A Special Area Restriction limits hunting to designated blinds and shooting must be directed toward Lynch Cove. Most of the unit can be accessed via Rossel road, SR 300, and SR 3. There is a primitive walk-in access from SR 106 near the intersection of SR 3.

#### Management priorities include:

- Improve seven acres of Union River Estuary interconnectivity by 2025 (6D).
- Monitor eelgrass on the wildlife area (6E).
- Increase waterfowl hunting opportunities by improving/adding blinds and evaluating access off SR 106 by 2025 (7A).
- Increase public awareness of wildlife viewing opportunities by 2025 (7C).
- Participate in Belfair Chamber of Commerce's proposed Lower Hood River Canal Discovery Trail on Union River (7A).
- Maintain strong working relationships with current volunteer groups (9D).
- Develop a strategy to address conflict between pets and wildlife by 2023 (7M).
- Develop a plan to address access and enhance parking for Union River by 2024 (7L).

Figure 9 - Union River Unit.



# Part II. Wildlife Area Management and Planning

# Land Ownership and Management

### Acquisition history, funding, and purpose

WDFW used funding from the following state and federal agencies to acquire properties in the wildlife area: Recreation and Conservation Office (RCO) – Washington Wildlife and Recreation Program (WWRP), Aquatic Lands Enhancement Account (ALEA); U.S. Fish and Wildlife Service (USFWS) – Dingell-Johnson, North American Wetland Conservation Act, Section 6; National Park Service (NPS) – Land and Water Conservation Fund; and Washington Department of Fish and Wildlife (WDFW) – State Wildlife Fund. Lands are also acquired through government transfers and donations.

Consistent with the agency mission, the Department looks for opportunities to acquire lands where it is consistent with the agency's land acquisition policy. WDFW only purchases lands from willing landowners at fair market appraised value. As opportunities arise, WDFW is adding more lands to the wildlife area (e.g., the North Mason School District's Theler wetlands in 2022).

## **Future Acquisitions**

WDFW is committed to working with partners on long-term conservation and protection of aquatic and intertidal habitat with a special focus on conserving estuaries and freshwater streams. Much of this work is developed through collaborative partnerships with federal, state, and local governments, non-governmental organizations, and landowners in the region. Under this plan, the Union River (Theiler wetlands) and the Big Beef Creek (former UW property) unit expansion have been approved through the internal land acquisition process. These will likely be purchased in the next few years.

As part of this critical conservation effort, WDFW is actively pursuing acquisition of properties that contribute to the overall conservation of habitats that are a good fit for WDFW management. This process includes efforts to secure funding and initiation of the market appraisal process which may result in negotiations with the landowner to finalize the real estate transaction. The acquisition ultimately must be approved by the state Fish and Wildlife Commission. If the approved acquisition projects are successful, these properties will be added to the South Puget Sound Wildlife Area.

#### Leases

There are two active leases on the South Puget Sound Wildlife Area. WDFW owns and manages the facility on the Nisqually Unit that is currently leased through a cooperative agreement with the Nisqually Reach Nature Center, a non-profit organization focused on public education, environmental interpretation, and citizen/community science related to fish, wildlife, and habitat in the Nisqually Reach of Puget Sound. WDFW also has a 15-year lease with Gotcha Covered Media for a billboard lease on the Union River Unit along SR 3 in Belfair.

#### Easements

The South Puget Sound Wildlife Area includes a total of five conservation easements (CEs). Big Beef Creek and Stavis Creek easements were developed in the late 1990s as part of an effort to acquire contiguous lands on the Kitsap Peninsula identified as critical habitat for coho and chum salmon protection. They consist of two conservation easements totaling 13 acres on the Big Beef Unit, and three conservation easements totaling 12.5 acres on Stavis Creek. All CEs were purchased with RCO Washington Wildlife Recreation Program (WWRP) – Critical Habitat funding. The Nisqually Unit has one public recreation road access easement (0.12 miles) near McAllister Springs that is currently non-accessible due to a dispute with the local landowners.

### Agreements

A land use maintenance agreement is in place for the purpose of maintaining public recreation resources, supporting wildlife viewing, ensuring habitat protections are in place, and providing environmental education to visitors. WDFW has an agreement with the non-profit organization Hood Canal Salmon Enhancement Group (HCSEG) for the organization to routinely conduct maintenance on the existing trails and bridge surfaces, as well as maintain the interpretive signs and the vault toilet on the Union River Unit.

In 1984, USFWS transferred management of the federally owned McNeil Island to WDFW (70% of parcels) and WDOC (30%). WDNR owned tidelands that were not included with the transferred parcels. The deed from USFWS to WDFW and WDOC specifies that the island be dedicated to fish and wildlife protection. A condition of the deed to both WDFW and WDOC states "Management of the sanctuary will be oriented to the maintenance of the passive and natural wildlife which now exists. Existing farmlands may be cultivated. It is considered that such agricultural use would provide additional seed and food sources for the benefit of the wildlife. However, no new development whatsoever will take place, i.e., no new roads, no new buildings or any other improvements shall be built in the restricted area." Per the deed, the transfer included provisions indicating that "McNeil, Gertrude, and Pitt Islands be managed as a sanctuary for the unmolested feeding and breeding of wildlife and will be unavailable to the public".

#### Water Resources

Water resources in the South Puget Sound Wildlife Area include two surface water rights, one groundwater right, three groundwater claims, and 19 permit exempt wells. The main purpose of the surface water rights on the South Puget Sound Unit includes fish propagation at the Lakewood Hatchery and spring water used in maintaining the ponds. Water from exempt wells is used for domestic use in staff residences and at educational facilities.

# Management Setting

## Administration and staffing

The South Puget Sound Wildlife Area is located within WDFW's Costal Region (Region 6), headquartered in Montesano. Supervision at the regional level is provided by the Regional Wildlife Program Manager. The wildlife area has one fulltime permanent wildlife area manager, and one 4-month career seasonal Natural Resource Technician who both support management of two additional wildlife areas as well. The Olympic Wildlife Area complex, North Puget Sound Region (Region 4) water access program, Region 6 District wildlife biologists, and Habitat Program restoration section provide additional staff and equipment support as needed.



South Puget Sound Unit – renovated parking area completed by Clover Park Rotary. Photo by Alan Billingsley.

Table 1- Management facilities and recreational structures associated with each wildlife area unit.

Unit	Management facilities	Recreational structures
Big Beef/Stavis	Gates, fencing and roadblocks	Primitive trails and roads
Lake Koeneman	Old water control structures	Primitive trails and roads
McNeil Island	Inventory warranted; Water treatment/storage structures, pump houses, two earthen dams.  Over 20 abandoned buildings – multi-story residences and outbuildings, pier, bulkheads, boat ramps.	N/A
Nisqually	Leased building with residence, offices and classrooms, septic system, public water supply, wellhouse, retaining walls, and a 225 ft bulkhead.	Luhr's Landing Access Area – boat ramp, paved launch parking area, par- tial pier, vault toilet.
Skokomish	N/A	Concrete vault bathroom, primitive road/trail to river, and gravel parking area.
South Puget Sound	WDFW Lakewood Hatchery and field offices, storage buildings, marine mammal investigation and necropsy lab, water control structures and fencing. Entire perimeter of property has fencing that needs to be replaced or removed along with most of the gates and pass throughs.	One restroom (closed), the interpretative center has two sitting areas. Paved roads to the hatchery and other buildings.
Union River	Levees, pedestrian bridges, boardwalks, and gates.	Trails (1.5 miles), boardwalks, and bridges. Unimproved hand launch and restroom at the Union River Access Area on the north end of the unit.

#### Facilities and maintenance

Wildlife area staff members restore and maintain habitat (including weed control), manage public use and recreation, maintain equipment, and repair and improve facilities and other wildlife area infrastructure (Table 1) to support fish and wildlife management consistent with agency objectives.

WDFW constructed a new wildlife area headquarters office and shop in 2021 on the Scatter Creek Unit within the Scatter Creek Wildlife Area which serves as the headquarters for the wildlife area. Most of the administration and maintenance resources for the wildlife area are located at the headquarters office.

Most of the South Puget Sound Wildlife Area units have minimal amounts of fencing except for the South Puget Sound Unit which has fence on its perimeter with a fair amount of cross fencing around sensitive areas or around key infrastructure. Fencing and gates on all units need to be assessed for repairs, removal, and replacement.

# Road Management

Access to the South Puget Sound Wildlife Area (with exception of McNeil Island and Lake Koeneman) includes county, state, and privately-owned roads. Each entity maintains their roads consistent with their respective operations and rules. Public roads provide access to the parking areas. Roads on the wildlife area units are closed to motorized access and opened on an as needed basis via permit, easement right, or with the wildlife area mangers' approval. Access to most roads is limited to minimize disturbance to wildlife and their habitats, as well as reduce road maintenance issues.

Department of Corrections conducts maintenance on the McNeil Island roads in collaboration with WDFW. Road access is limited to private roads for the Big Beef Creek Unit, and a long-term lease is needed to access Morgan Marsh. On the South Puget Sound Unit, roads include a paved road/parking area open to the public, but several other paved and gravel roads are administrative use only. The Union River Unit has 1.2 miles of administrative roads.

#### **Trails**

The Union River Unit has 1.5 miles of formally designated trail connected to 2 miles of trails linked to conservation lands cooperatively managed by the HCSEG. The designated trails are located on levees, bridges, and boardwalks adjacent to the estuary restoration site. Primitive trails also occur on the unit. The South Puget Sound Unit has a 0.5-mile paved walking trail overlooking grasslands, wetlands, and the hatchery complex. Several benches are scatter along the trail for wildlife viewing and resting. Lake Koeneman and Big Beef Creek units each have primitive unmarked trails. WDFW manages and maintains trails on an as needed basis.

### Local land use compliance and threats to ecological function

The South Puget Sound Wildlife Area falls under the jurisdiction of Thurston, Mason, Pierce, and Kitsap counties, and land use must be consistent with county Comprehensive Plans, Natural Resource Ordinances, Critical Areas Ordinances, and Shoreline Master Program. Table 2 identifies applicable land use regulations for each wildlife area unit.

## Big Beef Creek Unit

The Big Beef Creek Unit lies approximately two miles west of the Silverdale Urban Growth Area (UGA). Although current zoning and comprehensive plan designations do not indicate future development, the Seabeck area is growing and westward expansion of the UGA may occur in the future. Big Beef Creek is one of the few creeks in Kitsap County that has a true channel migration zone. Protecting as much of the Big Beef Creek watershed in conservation as possible will help prevent additional threats to safety and property and preserve the habitats, ecological functions, and connectivity needed to perpetuate fish and wildlife species for the future. Additionally, preserving habitat corridors in the Big Beef Creek watershed will help minimize human-wildlife conflicts as development expands westward in Kitsap County.

#### Stavis Unit

The Stavis parcels lie further west of Seabeck in the Stavis Creek watershed. With a zoning and comprehensive plan designation of Rural Residential (one dwelling unit/acre), there is a moderate risk of development. Adjacent parcels to the north are developed with rural residential homes. Adjacent parcels to the south and east are WDNR state trust lands zoned Rural Wooded. The upper Stavis Creek watershed is primarily zoned Rural Wooded as well, making development in this watershed less of an immediate threat than in the Big Beef watershed.

#### Lake Koeneman Unit

The Lake Koeneman unit is in the southwest corner of Kitsap County. Adjacent land use is zoned Rural Wooded and consists of timberland owned primarily by private timber companies. Although zoning and comprehensive plan designations for the unit and surrounding areas do not indicate an immediate threat of development, many of the parcels have been divided into 20-acre parcels, indicating rural residential development may eventually occur. Additionally, there are large areas of nonconforming lots in the vicinity, such as at Wye, Carney, Alpine, and Wicks lakes that could make this area conducive to future rural development. Growth projections by Kitsap County indicate this area will likely see significant residential development over the next 20 years.

Table 2 - Land use designations by wildlife area unit.

Wildlife Area Unit	WA Department of Revenue Land Use Codes*	Comprehensive Plan Land Use Designation and Zoning **	Shoreline Management Plan Designation
Kitsap County			
Big Beef Creek/Stavis Creek	RP – Rural Protection; RW – Rural Wooded; RR – Rural Residential	RP – Rural Protection (1 DU/10 Ac); RW – Rural Wooded (1 DU/20 Ac) RR – Rural Residential (1 DU/5 Ac)	Natural Rural Conservancy
Lake Koeneman	PF – Public Facility	RW – Rural Wooded (1 DU/20 Ac)	Natural
Mason County			
Skokomish*	91 – Undeveloped Land	RR5 – Rural Residential 5 acres	Conservancy Residential
Union River*	91 – Undeveloped Land	RR5 – Rural Residential 5 acres AGR – Agricultural Resource Lands; now estuary restoration	Natural Conservancy Residential – Minor component
<b>Thurston County</b>			
Nisqually*	91 – Undeveloped Land	RRR 1/5 – Rural Residential/ Resource RR 1/5 – Rural residential R 1/20 Rural RL 1/2 – Residential Lamird RL 2/1 – Residential Lamarid PP - Public Parks Trails and Preserves NA – Nisqually Agriculture	Natural Conservancy Rural
Pierce County			
McNeil Island	R40 -Rural 40	R40-Rural 40	Natural/Conservancy Area by correctional facility – High Intensity
South Puget Sound*	11 – Household, single-family units 12 – Household, 2-4 units 14 – Residential condominiums 18 – All other residential not elsewhere coded 68 – Educational services 76 – Parks 84 – Fishing activities and related services 91 – Undeveloped land 94 – Open space land classified under chapter 84.34 RCW	Open Space and Recreation Residential Estate Public and Semi-public Institutional Single Family Multi-family	

<sup>\*</sup>The Units in this table fall outside of Mason and Thurston County Urban Growth Areas (UGA). County Assessors only provide designated land use codes from the WA Dept. of Revenue.

<sup>\*\*</sup>Information obtained from the City of Lakewood Comprehensive Plan (rev 2019); Mason County 2036 Comprehensive Plan (2017); Thurston County Comprehensive Plan (2020).

## Nisqually Unit

This unit is divided into four parts; east, north, and northwest parcels, and Luhr's Landing. Except for Luhr's Landing, all parcels are essentially inholdings within the boundary of the Billy Frank Jr. Nisqually National Wildlife Refuge. The east, north, and northwest parcels are entirely natural with a land use designation of undeveloped. The Thurston County Comprehensive Plan designates the parcels as Public Parks, Trails, and Preserves. Land uses surrounding the unit and the Refuge is mostly residential with some tribal agriculture and City of Dupont green space.

#### McNeil Island Unit

McNeil, Gertrude, and Pitt islands are state-owned islands of approximately 3,119 acres in South Puget Sound near Fox and Anderson islands. McNeil Island is technically zoned as R40-Rural 40 under the Pierce County Comprehensive plan, but development is not a current concern due the ownership by WDFW and WDOC. Due to the special circumstances of limited public access and development on McNeil, Gertrude, and Pitt islands, continued conservation and restoration of the wildlife area will help preserve the habitats, ecological functions, and connectivity needed to perpetuate fish and wildlife species for the future.

#### Skokomish Unit

Land use along the eastern boundary is primarily rural residential. Commercial shellfish operations occur in the tidelands to the north and Skokomish tribal lands border the area to the west and southwest. Most of the properties bordering the unit are undeveloped and likely undevelopable because they are composed in whole or in part of emergent tidal wetlands. Sixteen parcels on tribal lands are zoned as Agricultural Resource Lands but only one larger parcel shows signs of active agriculture. The shoreline along Highway 106 is mostly armored with large riprap to protect the roadway. At least 10 dwellings break up the road armor and are themselves protected mostly by concrete or rock bulkheads. Water quality on the unit has been a concern in the past. In 2005, Anna's Bay near Potlatch State Park was closed to shellfishing because of fecal coliform bacteria contamination. The source of contamination was likely agricultural activities upstream along the river. Anna's Bay and the surrounding river delta area has since been reopened to shellfishing. However, the lower Skokomish River basin upstream of the delta is currently listed on the Washington Department of Health's Clean Water Act 303(d) list of imperiled waters because of bacterial contamination (Ecology 2016). Therefore, the entire river delta and Anna's Bay remain areas of concern for water quality.

# South Puget Sound Unit

Lands to the east of the unit are undeveloped or classified as open space lands with fishing activities and related services. Lands to the south, west, and north are comprised of mixed residential and education (i.e., A.G. Hudtloff Middle School). The unit hosts an urban wildlife interpretation center and a paved ADA-accessible trail for the public to learn about and view this vestige of South Puget Sound prairie.


#### Union River Unit

The shoreline encompassing the unit is almost entirely natural with a significant portion in designated conservancy. Only one undeveloped property is designated residential shoreline. The unit is bordered to the east by the Belfair Urban Growth Area (UGA) that is comprised of Low Density Residential and Mixed-Use zoning. Comprehensive Plan Development Areas outside of the UGA include designations of Rural Residential 5 and Agricultural Resource Lands (AGR). However, the AGR lands are currently owned by WDFW and the Salmon Center and are currently in conservancy. Lands along the west and south borders of the unit are mostly undeveloped larger parcels ranging from six to 40 acres, which provides a buffer from nearby higher density single family residential units. Similarly, most of

the eastern border consists of undeveloped larger parcels. Only one parcel is developed with high-density single-family residences. Both the Union River and Lynch Cove are on the Washington Department of Health's Clean Water Act 303(d) list of impaired waters due to bacterial contamination. The source of the contamination is likely failing septic systems upstream.

#### Cultural resources

State and federal law requires the protection of cultural, geological, and other non-renewable resources. Such resources may not be removed unless determined to be beneficial to wildlife, habitat, or scientific or educational purposes. WDFW coordinates with appropriate agencies and tribes for the protection of such resources if any activity affects cultural, archaeological, or historic resources. This includes the removal of



Clover Park Rotary volunteer event – South Puget Sound Unit. Photo by Alan Billingsley.

various rock formations, Native American artifacts, plants, seeds, and other items.

The South Puget Sound Wildlife Area is within the area of interest for several northwest Indian tribes, including the Suquamish, Port Gamble S'Klallam, Skokomish, Squaxin Island, and Puyallup tribes. The salmon habitat provided on the wildlife areas is essential to maintaining harvestable populations of fish for both tribal and non-tribal fisheries.

#### Enforcement

Fish and Wildlife Officers are responsible for law enforcement on all eight units of the South Puget Sound Wildlife Area. Officers patrol the wildlife area and regularly check for compliance with land use, hunting, and fishing rules. Officers spend most of their time within these units enforcing laws related to pheasant hunting, waterfowl hunting, big game hunting, litter, and land use. Officers also answer questions related to fish and wildlife rules and laws, animal species within the area, feeding patterns, best areas to hunt, and suspicious activity. Constituents often provide feedback that they appreciate the presence of WDFW officers on the wildlife area and would like to see them more often. Officers have addressed malicious activities, dogs off leash, public safety, hunting/entering the area before hours (8:00 AM), off-road travel, litter, land use rule violations, and poaching. Fish and wildlife officers spend much of their time educating and informing the public about the reasons for the laws in addition to enforcing them. They also work closely with WDFW biologists and local land stewards to anticipate where and when a problem may occur.

# Stewardship and volunteerism

The South Puget Sound Wildlife Area offers a wide variety of volunteer opportunities, including education and outreach, facility maintenance, and restoration activities (refer to Table 3). For example, the Clover Park Rotary is working with the local community to replace park benches, repair fences, clean up the paved trail and garbage stations, and enhance picnic shelters. Additionally, the Nisqually Reach Nature Center and Salmon Center provide a great deal

Table 3 - Stewardship and volunteer opportunities for South Puget Sound Wildlife Area.

Activity	Units	Time of year
Vegetation management/brush removal	All	Year-round
Oak protection - from beavers and other pests. Clearing competing vegetation such as grasses and noxious weeds. Release oaks from overshading by non-native species trees and brush.	South Puget Sound	Year-round
Native plantings	South Puget Sound and Union River	Fall/Winter
Trail maintenance	South Puget Sound, Union River	Spring/Fall/Winter
Facility maintenance	All	Year-round
Litter pick-up	All	Year-round
Duck blind maintenance	Union River	Spring/Summer/Winter
Education and outreach	South Puget Sound, Nisqually, and Union River	Year around
Fish and wildlife surveys (e.g., Union River - chum surveys and some other bird/waterfowl efforts. Nisqually Unit - through NRNC pigeon guillemot, forage fish, and purple martin surveys. South Puget Sound – Western pond turtle, Oregon spotted frog.)	Union River, Nisqually, South Puget Sound	Spring/Summer/Fall

of educational and volunteers opportunities such as citizen/community science, educating visitors, trail upkeep, and site cleanup located on units in the South Puget Sound Wildlife Area. The work provided by these volunteers contributes to the health of the wildlife area and is greatly appreciated. Volunteers can contact the wildlife area manager directly for information about how to be involved.

#### Recreation

The South Puget Sound Wildlife Area offers a wide variety of recreational opportunities (refer to Table 4). The South Puget Sound Wildlife Area is a wildlife viewing and nature appreciation destination for all ages.

#### Environmental education & wildlife viewing

The Nisqually Reach Nature Center (Nisqually Unit) offers field trip opportunities, classroom activities, summer camps, and maintains open hours for visitors to learn and view aquatic life up close in aquariums. Additionally, on this unit a newly renovated water access area and small pier for saltwater related recreation are open to all during daylight hours.

The Salmon Center at the Union River Unit provides education, research, and sustainable agriculture for the public and K-12 school children (activities managed by the Hood Canal Salmon Enhancement Group). This organization supports and leads maintenance on the nature trails, kiosks, and interpretive materials used by recreationalists. The South Puget Sound Unit offers local trails for walking, biking, and wildlife viewing in an urban setting. A key objective of this plan is to build a wildlife interpretive center on this unit.

All units open to the public (excluding McNeil Island Unit) offer wildlife viewing opportunities. Wildlife viewing hot spots include Nisqually, Union River, Lake Koeneman, and South Puget Sound. Designated trails occur at Union River (boardwalk and improved gravel), Lake Koeneman (primitive), and South Puget Sound units all designed to enhance the wildlife viewing experience. The South Puget Sound Unit has an ADA-accessible paved trail.

### Hunting

For hunting related recreation, the wildlife area is most known for its quality waterfowl hunting opportunities. Access for waterfowl hunting is primarily by boat at the Skokomish, Nisqually, and Union River units, but walk-in opportunities do exist at the Union River, Big Beef Creek, and Lake Koeneman Units. One of the unique opportunities is hunting sea ducks at the Union River, Nisqually, and Skokomish Units. Hunting for black bear, black-tailed deer, and small game occurs at the Big Beef Unit and, to a lesser extent, at the Lake Koeneman Unit. Two units in the wildlife area do not allow hunting, the South Puget Sound Unit (located within the City of Lakewood urban area where hunting is not allowed) and McNeil Island Unit (closed to public access).

#### **Fishing**

Fishing occurs on all units except McNeil Island and South Puget Sound units. The Nisqually and Skokomish units provide access for recreational, commercial, and tribal fisheries. Freshwater fishing occurs on the Big Beef Creek, Stavis, and Lake Koeneman units; saltwater fishing occurs at Nisqually, Skokomish, and Union River.

A hand launch is available at Union River for kayaks, canoes, small boats, and paddle boards. Boating opportunities at Nisqually (Luhr's Landing) and Union River include motor boating, kayaking, canoeing, and paddle boarding. With funding received from the Boating Facilities Program (Recreation Conservation Office), construction of a new and improved ramp, ADA-accessible loading platform, ADA-accessible vault toilet, and paved parking will be completed at Luhr's Landing Access Area in 2022.

**Big Beef Creek Unit** - Opens for game fish on the Saturday before Memorial Day, closing Aug. 31 in the anadromous zone and Oct. 31 above the anadromous zone. This fishery falls under selective gear rules and is catch-and release for cutthroat trout and wild rainbow trout. These regulations are intended to provide recreational opportunity while minimizing impacts to wild steelhead and cutthroat trout populations. In addition to the stream and its tributaries, there are numerous beaver and kettle ponds in the watershed. Beaver ponds impounding streams open for fishing with their respective streams, while kettle ponds west of SR 3 currently open on the last Saturday in April and close on Oct.

31. WDFW stocks some of these kettle ponds with coastal cutthroat trout. This stocking program has been operating since the 1970s and has been refined over the years so that stocked waters have limited connectivity and are stocked bi-annually.

**Skokomish Unit** - A sport fishery opens above the Highway 101 bridge for game fish on the Saturday before Memorial Day, closing Oct. 31. This fishery falls under selective gear rules and is catch-and release for cutthroat trout and wild rainbow trout. The primary public access points for the lower river are the Smith Access Area at river mile 7 on the north side of the river off Sunnyside Road and the Skokomish Highway 101 Access Area.



Kayakers near the Nisqually Unit. Photo by Alan L. Bauer.

Union River Unit - A sport fishery opens for game fish on the Saturday before Memorial Day, closing Aug. 15 in the anadromous zone and on Oct. 31 above the anadromous zone. This fishery falls under selective gear rules and is catch-and release for cutthroat trout and wild rainbow trout. The Union River Estuary also provides a popular sport fishing opportunity for cutthroat trout as well as occasionally sturgeon, which have been reported in the estuary on rare occasions.

Shellfishing - Several of the units include tideland habitat that hosts shellfish—including McNeil Island, Nisqually, Union River, and Skokomish River—but none are significant shellfishing sites. The sites generally do not host the habitat preferred by targeted species



The Luhr's Landing - Nisqually Unit. Photo by Alan L. Bauer.

like Manila clams, butter clams, native littleneck clams, or Pacific oysters; have access limitations; have water quality limitations; or lack shellfishing value due to a combination of factors. Of the units, McNeil Island holds the most potential for shellfishing value, with substantial tidelands—some of which likely host popularly-targeted species—but public access is restricted in the deed and due to the adjoining land use. Also, water quality issues in some areas currently preclude/limit recreational value.

The Nisqually Unit's tidelands are closed to shellfish by the Washington Department of Health (WDOH) due to non-point pollution concerns, but eelgrass beds associated with the delta are likely important habitat for juvenile crab, shrimp, and other shellfish and there are likely bivalves present as well. Much of the Union River Unit is similarly classified as prohibited to shellfish harvest by WDOH and while bivalves are likely present on tidelands here, the sediment is soft and muddy and unlikely to host significant abundances of targeted species; eelgrass beds here likely hold ecological value to a variety of shellfish species. Just west of the unit is Belfair State Park—an important recreational and tribal shellfish harvest site, hosting an abundance of Pacific oysters and Manila clams. The Skokomish River Unit similarly features habitat unlikely to support targeted species and lacks convenient access, though productive and important tribal, commercial, and recreational sites exist to the west on Skokomish tribal tidelands and Potlatch State Park.

All units mentioned hold ecological value that potentially connects to recreational value at other sites. The Nisqually, Union River, and Skokomish River units all host eelgrass, which serves an important role in the life history of many shellfish, including some valuable to recreational harvest, such as crab, shrimp, and bivalves. Additionally, there are productive shellfish sites near the deltas of Big Beef (geoduck) and Stavis (clams and oysters) creeks, so the units upstream may have relevant influences on healthy upstream conditions that may affect shellfish beds downstream.

Table 4 - Recreation use on the South Puget Sound Wildlife Area.

Wildlife Area Unit	Hunting and Fishing Opportunities	Other Recreation	Restrictions	Education/ Interpretation	Parking and other facilities
Big Beef Creek	Big game, small game, and water- fowl hunting Fishing	Wildlife viewing	No motorized vehicles	None	One designated access point – no parking Old logging roads
Lake Koeneman	Big game, small game, and water- fowl hunting Fishing	Hiking, walking, wildlife viewing	No motorized vehicles	None	Park at Carney Lake Access Area, trailhead across the road. Walk in access only in cooperation with landowner.
McNeil Island			Closed to the public	-	
Nisqually	Waterfowl hunting Fishing	Wildlife viewing, boating, kayaking, paddle boarding, photography, swimming	Area closed from 10PM –4AM.	Nisqually Nature Center and interpretative signs	Parking fits ~30 vehicles, restroom located at Luhr's Landing Access Area. Boat ramp
Skokomish	Waterfowl hunting Fishing	Wildlife viewing, hiking, and walking, swimming, photography	Motorized vehicle access only on designated road	None	Parking area sized for 12 cars and includes a bathroom.
South Puget Sound		Wildlife viewing, walking, hiking, ADA trail	Closed during hours of darkness No hunting allowed (entire unit in city limits). Portions of the unit are closed to the public (field office, hatchery operations, endangered species recovery area).	Interpretative sign at the hatchery	One paved parking area holds 12 vehicles.

Wildlife Area Unit	Hunting and Fishing Opportunities	Other Recreation	Restrictions	Education/ Interpretation	Parking and other facilities
Stavis Creek	Hunting Fishing	Wildlife viewing		No	Walk in access at the end of Stone Farm Ln NW, Seabeck. No formal parking area.
Union River	Waterfowl hunting Fishing	Wildlife viewing, boating, hiking – 3.5 miles of trails	Daylight hours only (year-round) Dogs not allowed on designated trails east of Lynch Cove and Union River. Motorized vehicles and bicycles prohibited. No fireworks or open fires. Overnight parking and camping prohibited.	Interpretative trail, 3 information kiosks.	Most parking occurs on Salmon Center site. Officially 8 vehicles Union River Access Area - Hand launch boat access - Parking for ~ 4 vehicles

## Water access areas

WDFW manages water access areas primarily for recreation associated with fishing and boating. Fifty-two access areas are located on 43 waterbodies in the planning area of Kitsap, Mason, Pierce, and extreme northeastern Thurston County. Thirty-seven provide access to lakes, four to rivers, and six to Puget Sound. Collectively, 42 launching ramps provide trailered boat access to 41 water bodies across these four South Puget Sound counties. Three access areas are embedded within the wildlife area across three units (Refer to Table 5).

Luhr's Landing Access Area in the Nisqually Unit is heavily used for accessing the southern reaches of Puget Sound and is the primary boating access to the unit and the adjacent Billy Frank Jr. Nisqually National Wildlife Refuge. The Landing supports waterfowl hunting, salmon fishing, and other fishing and boating activities throughout Nisqually Reach, Case Inlet, Carr Inlet, and beyond.

Smith Access Area, located on the left bank of the Skokomish River just above US 101, is part of a newly established 65-acre tract of the Skokomish Unit. This access area provides about 2,000 feet of bank fishing and a hand launch for small watercraft.

The Union River Access Area is located on SR 300 along the northern and western boundary of the Union River Unit. A hand launch for small watercraft provides direct access to the mouth of the Union River at Lynch Cove, waterfowl hunting blinds, and to other areas of the inland terminus of Hood Canal. This access area is not suitable for launching boats on trailers requiring a boat ramp.

Table 5 - Water access areas on and near the South Puget Sound Wildlife Area.

					Fishing and Boating Opportunities			Access Area Facilities		
County	Waterbody	Access Area	Unit	Public Fishing Easement	Fishing*	Hand launch	Trailered boat launch	Boat Ramp Surface	Toilet ^ = ADA	Parking ^ = ADA
Kitsap	Buck Lake	Buck Lake					•	Gravel		•
	Horseshoe Lake	Horseshoe Lake			•		•	Concrete	•	•^
	Kitsap Lake	Kitsap Lake			•		•	Concrete	•	•^
	Long Lake	Long Lake			•		•	Concrete	•	•^
	Mission Lake	Mission Lake			•		•	Gravel	•	•
	Puget Sound	Misery Point			•		•	Concrete	•	•^
	Puget Sound	Point No Point			•				•^	•^
	Puget Sound	Ross Point			•					
	Tiger Lake	Tiger Lake			•		•	Gravel	•	•^
	Wildcat Lake	Wildcat Lake			•		•	Concrete	•	•^
	Wye Lake	Wye Lake			•		•	Concrete	•	•
Mason	Benson Lake	Benson Lake					•	Concrete	•	•^
	Cady Lake	Cady Lake			•		•	Gravel		•
	Devereaux Lake	Devereaux Lake			•		•	Concrete	•	•^
	Haven Lake	Haven Lake			•		•	Gravel	•^	•
	Isabella Lake	Isabella Lake			•		•	Gravel	•	•
	Island Lake	Island Lake			•		•	Concrete	•	•
	Lake Limerick	Lake Limerick			•		•	Concrete	•	•
	Lake Wooten	Lake Wooten			•		•	Concrete	•	•^
	Lost Lake	Lost Lake			•		•	Concrete	•	•^
	Maggie Lake	Maggie Lake			•		•	Gravel	•	•
	Nahwatzel Lake	Nahwatzel Lake			•		•	Concrete	•	•
	Panther Lake	Panther Lake			•		•	Gravel	•	•^
	Phillips Lake	Phillips Lake					•	Concrete	•^	•^
	Puget Sound	North Bay							•^	•^
	Puget Sound	Oakland Bay								•
	Puget Sound	Sherwood Creek								•
	Skokomish River	Skokomish R - Hwy 101						Unimproved		•
	Skokomish River	Smith	Skokomish			•			•	•
	Spencer Lake	Spencer Lake			•		•	Concrete	•	•
	Tahuya River	Tahuya River			•					•
	Tee Lake	Tee Lake			•		•	Gravel		•
	Trails End Lake	Trails End Lake			•		•	Gravel	•	•
	Twin Lakes	Twin Lakes			•		•	Gravel		•
	Union River	Union River	Union River			•				•

					Fishing ar	ıd Boating Op	portunities	Acce	ss Area Facili	ties
County	Waterbody	Access Area	Unit	Public Fishing Easement	Fishing*	Hand launch	Trailered boat launch	Boat Ramp Surface	Toilet ^ = ADA	Parking ^ = ADA
Pierce	American Lake	American Lake			•		•	Concrete	•	•
	Bay Lake	Bay Lake			•		•	Gravel	•	•
	Bonney Lake	Bonney Lake			•		•	Gravel		•
	Carney Lake	Carney Lake			•		•	Gravel	•	•
	Clear Lake	Clear Lake			•		•	Concrete	•	•
	Crescent Lake	Crescent Lake			•		•	Gravel	•	•
	Harts Lake	Harts Lake			•		•	Concrete	•	•
	Jackson Lake	Jackson Lake			•		•	Gravel	•	•
	Lake Kapowsin	Lake Kapowsin			•		•	Concrete	•	•^
	Ohop Lake	Ohop Lake			•		•	Concrete	•	•
	Puyallup River	Sumner Sportsmen's		•	•					•
	Puyallup River	Weiss			•		•	Unimproved		•
	Rapjohn Lake	Rapjohn Lake			•		•	Gravel	•	•
	Tanwax Lake	Tanwax Lake			•		•	Concrete	•	•
Thurston	Nisqually River	Nisqually			•	•			•	
	Puget Sound	Boston Harbor					•	Concrete	•	•
	Puget Sound	Luhr's Landing	Nisqually		•		•	Concrete	•	•

<sup>\*</sup> Fishing opportunities on WDFW-managed lands. Refer to current WDFW sport fishing rules, as <u>fishing seasons change and may not occur at all sites</u>.

## Research and other studies

Consistent with WDFW's mission to preserve, protect, and perpetuate fish, wildlife, and habitat, WDFW supports independent studies to achieve wildlife area objectives. Appendix E describes studies that have occurred on the wildlife area.



Western pond turtle trapping. Photo by Emily Butler.

# Wildlife Area Goals, Objectives, and Monitoring

### Goals, objectives, and performance measures

This plan sets management priorities for the South Puget Sound Wildlife Area for the next 10 years. Regional and headquarters staff members, with input from the South Puget Sound Wildlife Area Advisory Committee and the public, collaboratively developed the goals, objectives, and performance measures in this plan (Refer to Table 6). The objectives in this plan may or may not yet be fully funded.

#### Monitoring and adaptive management

Wildlife area objectives will be evaluated and updated annually with input from the wildlife area advisory committee and regional district team. The update reports progress on goals and objectives and identifies any new actions to meet plan goals. Every two years, wildlife area staff prepare a summary of management highlights and new issues published on the agency website. Further, over the term of the plan (10 years), the agency will evaluate the funding level required to maintain the capacity needed to successfully manage the wildlife area.

Table 6 - South Puget Sound Wildlife Area goal, objectives, and performance measures.

GOAL 1. Maintain or improve the ecological integrity of priority sites.							
Draft Objective	Unit	Performance Measure	WDFW Lead Support	Tasks			
A. Establish an ecological integrity baseline and associated goals for ecological systems of concern/priority systems by 2026.	All	<ol> <li>Baseline established (y/n);</li> <li>El goals established (y/n).</li> </ol>	Ecological integrity Monitoring Team	<ul> <li>Work with Wildlife Area Manager to design monitoring plan to achieve objective A over 10-year planning term.</li> <li>Conduct data collection to determine baseline within 5-year planning term.</li> <li>Provide El baseline report to Wildlife area manager prior to start of subsequent 10-year planning term.</li> <li>Work with Wildlife Area Manager to establish El goals.</li> <li>Work with Wildlife Area Manager and cultural resource staff to include culturally important species in baseline and monitoring plan.</li> </ul>			
B. Consistent with guidance from the weed management plan, conduct weed control activities annually.	All	1. # acres inspected; 2. # acres treated; 3. Annual weed control report produced annually (y/n); 4. Reduce scotch broom by 50% from baseline in 10 years (South Sound); 5. Japanese knotweed reduced by 100%; 6. Poison hemlock reduced by 100%; 7. Spurge laurel reduced by 100%; 8. English ivy reduced by 50%.	Wildlife Area Manager	- Annually develop work plan Complete annual reporting requirements Inventory documented via GPS and/or mapping Meet state and county requirements for noxious weed control Address aquatic weeds where applicable.			
C. Evaluate oak prairie habitat and develop a strategy for oak recruitment by 2024.	South Puget Sound	<ol> <li># acres of existing oak seedlings;</li> <li>Strategy developed (y/n);</li> <li># of acres of oak understory restored prairie grasses and forbs.</li> </ol>	Wildlife Area Manager	<ul> <li>Identify acreage that contains oak seedlings.</li> <li>Control competition once a year.</li> <li>Restore native prairie grasses and forbs in the oak understory.</li> <li>Weed management</li> </ul>			

- Engage partners for capacity support.

# **GOAL 1. Maintain or improve the ecological integrity of priority sites.**

Draft Objective	Unit	Performance Measure	WDFW Lead Support	Tasks
D. Restore natural function and processes of aquatic systems on the wildlife area that benefit focal species, including maintaining, and encouraging beaver presence where appropriate.	South Puget Sound, Big Beef Creek, McNeil Island, Lake Koeneman	<ol> <li># of beaver dams maintained;</li> <li>Presence of beaver activity (y/n).</li> </ol>	Wildlife Area Manager/ Game Division, Habitat Program	<ul> <li>Monitor and maintain beaver presence.</li> <li>Discuss with Game Division access rules for the Wildlife area, and beaver trapping rules.</li> <li>Install pond levelers or Beaver Dam Analogs (BDA as needed.</li> </ul>
E. Work with partners to acquire property at the mouth of Big Beef Creek by 2022.	Big Beef	1. Property acquired (y/n).	Wildlife Area Manager/ Real Estate Services	<ul> <li>Acquisition approved through the Lands 20/20 process.</li> <li>Communicate regularly with real estate section, landowners, and project partners.</li> </ul>

# GOAL 2. Improve ecological integrity of forests while maintaining or improving habitat for wildlife.

Draft Objective	Unit	Performance Measure	WDFW Lead Support	Tasks
A. Identify and implement forest health treatments for the wildlife area over the next 10 years.	McNeil Island	<ol> <li># acres non-commercial treatment completed;</li> <li># of acres of commercial treatment;</li> <li># acres of prescribed broadcast burning completed;</li> <li># acres of reforestation.</li> </ol>	Forester/ Wildlife Area Manager/ Lands Agent/ District Team	<ul> <li>Forest health work on McNeil Island, which is prohibited in the deed, needs to be through an MOU or have deed language updated with GSA.</li> <li>Coordinate with District Team on project development.</li> <li>Layout, permitting, implementation, and oversight of contract and crews for planned projects.</li> <li>Draft and submit grant applications to fund projects, as needed.</li> <li>Submit requests for other state funding as available to fund projects.</li> </ul>
B. Thin 28 acres of Douglas fir plantation on Lake Koeneman Unit by 2031.	Lake Koeneman	1. 28 acres of trees thinned (y/n).	Forester/ Wildlife Area Manager	<ul><li>Write harvest prescription and secure permits.</li><li>Write and administer contract.</li><li>Oversee and monitor project.</li></ul>

GOAL 3. Achieve species diversity at levels consistent with healthy ecosystems.

Draft Objective	Unit	Performance Measure	WDFW Lead Support	Tasks
A. Integrate new Diversity or Game priorities into district biologist work plans every two years that	All	1. Work plans updated (y/n).	Wildlife District Biologist/ Wildlife Area Manager	- District biologist coordinates with Diversity and Game staff from HQ during annual work plan efforts to identify new activities and document prior years' efforts.
benefits the wildlife area.			J	- The Wildlife area manager and district biologist will work together to manage the Wildlife area units to benefit the focal species onsite (both game and non-game species).
				- Consider specific climate sensitivity for individual SGCN before implementing habitat management.
B. Conduct Oregon spotted frog monitoring as prescribed by protocol.	South Puget Sound	1. Egg mass surveys conducted annually through 2021 and then every 3 years (y/n).	Wildlife District Biologist	- Conduct annual egg mass surveys from 2019-2021 and then survey every three years.
C. Conduct	South	1. Western pond turtle	Wildlife	- Implement annual population census.
western pond turtle population monitoring annually.	Puget Sound	report completed (y/n).	District Biologist	- Work with science division to evaluate annual census and improve population assessment methods.
				- Attain population of 500 turtles. Support Head Start program and related research
D. Improve nesting habitat for western	South Puget	1. Develop plan (y/n); 2. # of grant applications;	Wildlife District	- Develop restoration plan to improve nesting habitat including:
pond turtles.	Sound	4. # of projects implemented;	Biologist/ Wildlife Area	- Amend soil on nest hill to address increased soil compaction/settling.
		5. # of acres improved.	Manager	- Plant native forbs and fescue to reduce the need to mow during the time hatchlings are emerging from their nests.
				- Explore funding possibilities and apply for grants.
				- Implement plan.
				- Evaluate and report on progress.
E. Maintain or improve pond health for western pond	South Puget Sound	Establish # of acres to maintain as open water; conduct weed control	Wildlife Area Manager/ Wildlife District	- Monitor the amount of open water area, depth, and temperature of the ponds.
turtles, Oregon spotted frog and other species.		efforts as needed to maintain the amount of open water.  2. Establish minimum	Biologist	- Implement reed canary and cattail control measures to maintain an adequate amount of open water within each pond.
		water depths and implement appropriate actions to maintain ponds at that depth when		- Evaluate options to maintain adequate water depths in all ponds (dredging, increase water flow, etc.).
		needed.		- Explore funding possibilities and apply for grants.

GOAL 3. Achieve species diversity at levels consistent with healthy ecosystems.

Draft Objective	Unit	Performance Measure	WDFW Lead Support	Tasks
F. Limit public access to western pond turtle	South Puget	1. Signs installed(y/n); 2. # feet of fencing	Wildlife Area Manager/	- Maintain signs advising of restricted access and dog leash requirements.
area.	Sound	replaced.	Wildlife District Biologist	- Remove and replace current fencing with high quality human/pet/coyote/turtle exclusion fencing.
				- Coordinate with enforcement regarding trespassing issues.
				-Expand closure area if new pond area is developed (see H below).
G. Create an additional western pond turtle pond by	South Puget Sound	<ol> <li>Develop plan (y/n);</li> <li># of grants applied;</li> </ol>	Wildlife Area Manager Wildlife District	- District Biologists work with wildlife area manager to determine feasibility for pond expansion.
2028.		3. Annual progress report within WPT annual report.	Biologist	- Consult with hatchery staff and habitat division to develop a pond expansions plan including restoration of adjacent upland habitat.
				Explore funding possibilities and apply for grant.
				- Implement plan.
				- Evaluate and report on progress.
H. Conduct species surveys on McNeil Island and Lake	McNeil Island/Lake Koeneman	1. Species surveys conducted (y/n).	Wildlife District Biologists/	- The surveys will be tied into the objectives for the aquatic restoration projects (McNeil Is).
Koeneman (e.g., amphibian, waterfowl, fish, mammals, butterflies, etc.) by 2022.			Diversity Division	- Identify the locations, timing, and frequency of survey efforts.
I. Develop a strategy to reintroduce streaked horned lark	McNeil Island	1. Survey for streaked horned larks throughout the island (y/n);	Wildlife District Biologist	- Potential land transfers from WDOC to WDFW for the protection of larks if they are found. Deed language – ties into
on McNeil Island by 2026.		2. Develop a plan to establish streaked horned lark habitat (y/n);		infrastructure objectiveDevelop plan to establish and maintain lark habitat.
		3. # of grants applied;		- Work with USFWS & Federal Aviation
		4. # of acres transferred;		Administration for potential funding sources.
		5. # of acres improved.		

GOAL 3. Achieve species diversity at levels consistent with healthy ecosystems.

Draft Objective	Unit	Performance Measure	WDFW Lead Support	Tasks
J. Collaborate with partners to establish protection measures	Big Beef Creek, Stavis	1. # of projects implemented.	Habitat Program	- Identify intact and high-quality wildlife corridors and add them to the PHS map as Biodiversity Areas and Corridors.
for developing wildlife corridors adjacent to the wildlife area units in Kitsap County.	Creek			- Use the high-resolution change detection (HRCD) tool to monitor habitat loss over the planning timeline.
in Kitsap County.				- Create an inventory map of lands held in conservation by the stakeholders listed above.
				- Partners include: Great Peninsula Conservancy, Hood Canal Salmon Enhancement Group, Hood Canal Coordinating Council, Kitsap County, WDNR, Forterra, Suquamish Tribe, Port Gamble S'Klallam Tribe, Skokomish Tribe.
				- Through Habitat Program representatives, WDFW will ensure local jurisdictions in the South Puget Sound Wildlife Area are both aware and have access to the wildlife area plan.
K. Investigate bat use of WDFW lands and monitor for white nose syndrome	McNeil Island	<ol> <li># of surveys conducted;</li> <li># colonies confirmed;</li> <li># samples collected and</li> </ol>	Wildlife District Biologist	- Investigate the abundant abandoned housing on the island for use as bat colonies. The old housing and outhouses that likely support bat roosts.
and surveillance, as needed.		submitted.		- Conduct acoustic monitoring at sites when it conforms to conduct a bat monitoring scheme (e.g., NABat Acoustic Monitoring).
				- Conduct non-acoustic monitoring and sample collection for white nose syndrome surveillance as assigned by the Wildlife Program.

**GOAL 4.** Maintain waterfowl and migratory bird management.

Draft Objective	Unit	Performance Measure	WDFW Lead Support	Tasks
A. Conduct an inventory of the wildlife area to identify the location of any band-tailed pigeon mineral sites and incorporate those sites into WDFWs band-tailed mineral site counts by 2026.	McNeil Island, Nisqually, Skokomish, Union River	1. Inventory conducted (y/n).	Wildlife District Biologist	<ul> <li>Collaborate with district biologists and section manager to determine appropriate timing and technique to search for band-tailed pigeon mineral site counts.</li> <li>Using identified techniques, implement a search for mineral site counts on the Wildlife area.</li> <li>Document the location of mineral sites found.</li> <li>Where appropriate, add located mineral sites to the mineral count index.</li> </ul>

# **GOAL 4.** Maintain waterfowl and migratory bird management.

Draft Objective	Unit	Performance Measure	WDFW Lead Support	Tasks
B. Include wildlife area units in annual mid-winter waterfowl surveys.	Big Beef Creek, South Puget Sound, Lake	1. Annual surveys conducted (y/n).	Wildlife District Biologist	- Initial surveys are needed for Buttersworth Reservoir (McNeil Island). If consistent with survey protocol include Hintzville Ponds and Morgan Marsh, Lake Koeneman in surveys.
	Keonoman, McNeil Island			- Consider the following reference: avian-habitat suitability models for 5 estuary-associated species and can be used to explore suitability for estuary birds now or under future conditions in Puget Sound.
C. Conduct a wetland inventory on the wildlife area by 2025 and	Big Beef Creek, Lake Koeneman, McNeil	1. Wetland inventory conducted (y/n).	Game Division	- Duck Stamp funding available – western US tool being developed to measure temporal/spatial seasonal changes.
prioritize waterfowl management.	Island, South Puget Sound			- Include Rare Care rare plant surveys at the units with ecological systems of concern.

# **GOAL 5. Manage for wildlife conflict.**

Draft Objective	Unit	Performance Measure	WDFW Lead Support	Tasks
A. Reduce the number of reports of wildlife conflict incidents and concerns on McNeil	McNeil Island	1. # of reports of wildlife conflict incidents/concerns annually.	Wildlife Conflict Specialist	- Develop a means of collecting information on the number of incidents and reports regarding wildlife conflict on McNeil Island.
Island.				- Provide education material on living with wildlife to partner agencies on the island.
				- Continue to provide training and materials to DSHS staff to maintain a trapping program within the Special Commitment Facility on McNeil Island.
				- Provide technical advice on the type, quantity and installation of powerline diverters and exclusionary devices to prevent bird strikes.
				- Provide technical advice on the installation and maintenance of beaver deceivers and pond levelers to prevent flooding onto roadways.

GOAL 6. Protect and restore estuarine, nearshore, and riparian habitats on the wildlife area for salmonid recovery.

Draft Objective	Unit	Performance Measure	WDFW Lead Support	Tasks
A. Collaborate with the Mason Conservation District on restoration activities at RM 6.5 on the Skokomish River by 2024.	Skokomish	1. Designs documents reviewed (y/n); 2. Design documents approved or commented on by WDFW and edits made by MCD at 30%, 60%, 90%, and final designs (y/n); 3. Project implemented successfully (y/n).	Habitat Program/ Wildlife Area Manager	- Mason CD – approval – design 30 percent in 2020-22 Restoration Pathways.  - Water access site construction summer 2023-25 - Change in water access – open side channels to allow for floodplain reconnection  Gated access to reduce dumping and still allow hand launched vessels or occasionally allowing vehicle access Remove vault toilet and parking lot fill material and install new vault toilet and parking area adjacent to roadway.  - Project ongoing – Mason Conservation District developing 30% plans and looking in to acquisition adjacent to existing properties. Scope of work likely developed at 90% plans and right of entry.  - Public access consistent with Deed, requirement was for access and hand carried launch still meets that requirement with occasional vehicle access allowed.
B. Complete habitat restoration projects along the marine shoreline at McNeil Island by 2031.	McNeil Island	<ol> <li># of linear feet of shoreline restored;</li> <li># of grants received;</li> <li># of tidal exchange estuaries reconnected.</li> </ol>	Habitat Restoration Coordinator/ Wildlife Area Manager	- Seek grant funding Partner with WDNR as well as WDOC and maintain regular communication through project development and implementation.
C. Determine a strategy for weir future operation on the Big Beef Unit.	Big Beef Creek	1. Strategy developed (y/n).	Fish Program/ Habitat Program/ Wildlife Area Manager	<ul> <li>Evaluate how to collect the data if the weir is removed.</li> <li>Determine to what extent the estuary and lower river restoration is limited by the weir's presence.</li> <li>Consider habitat impacts in conjunction with value of information collected for salmon population monitoring and management from the weir.</li> <li>Weir placement concerns are coordinated with the wildlife area manager.</li> </ul>
D. Improve 7 acres of Union River Estuary interconnectivity by 2025.	Union River	<ol> <li>Lands acquired (y/n);</li> <li>Trail project completed (y/n);</li> <li>Dikes setback (y/n);</li> <li># of acres restored.</li> </ol>	Wildlife Area Manager/ Lands Division/ Habitat Program	- Complete NMSD land transfer Collaborate on seeking grant funding, Duck Stamp, SRFB, ESRP, and National Coastal Wetlands Grants Program Partner with HCSEG on restoration efforts Oversee construction efforts on WDFW lands.

# GOAL 6. Protect and restore estuarine, nearshore, and riparian habitats on the wildlife area for salmonid recovery.

Draft Objective	Unit	Performance Measure	WDFW Lead Support	Tasks
E. Monitor eelgrass on the wildlife area.	Nisqually, McNeil Island, Union River	<ol> <li>Develop monitoring program (y/n);</li> <li>Funding obtained (y/n).</li> </ol>	Habitat Program/ Wildlife Area Manager	<ul><li>- Partner with WDNR.</li><li>- Apply for funding.</li></ul>
F. Identify traditional management techniques and knowledge that may be useful in estuarine and nearshore habitat restoration and management by 2026.	McNeil Island	1. Include summary of Traditional Ecological Knowledge in McNeil Island Cultural Resource Management Plan (w/in one year).  2. Assessment by cultural resource and habitat restoration staff about the feasibility of using traditional tribal management techniques and species of cultural value in restoration projects.	Wildlife Lands Cultural Resource Specialists	<ul> <li>Conduct research and meet with tribes to identify traditional practices and culturally valued species with potential to be used in restoration projects</li> <li>Communication between Wildlife Area Manager, habitat restoration staff, and cultural resource staff to explore integration of tribal cultural knowledge with WDFW restoration and management.</li> <li>Identify funding sources for restoration projects that include implementing and monitoring. traditional ecological knowledge applications (for example, intertidal clam or marsh garden features).</li> <li>Communicate species surveys to cultural resource staff to identify culturally important native species and consider cross-training of cultural resource staff to aid in data collection.</li> </ul>

## GOAL 7. Provide recreation opportunities in the wildlife area.

Draft Objective	Unit	Performance Measure	WDFW Lead Support	Tasks
A. Increase waterfowl hunting opportunities on the Union River Unit by improving blinds and evaluating access off HWY 106 by 2025.	Union River	<ol> <li>Maintain 2 floating blinds (y/n);</li> <li>Maintain 2 stationary blinds (y/n);</li> <li># of walk-in blinds maintained;</li> <li>Access off HWY 106 improved (y/n);</li> <li># of signs appropriately placed;</li> <li>One new walk-in site developed (y/n).</li> </ol>	Wildlife Area Manager/ Wildlife District Biologist	<ul> <li>Partner with local waterfowl organizations, e.g., Washington Waterfowl Association and Ducks Unlimited.</li> <li>Signage should be consistent with current regulations.</li> <li>Repair both stationary wire blinds.</li> <li>Rebuild floating blinds.</li> <li>Improve access and establish one new hunting blind where appropriate.</li> <li>User built blinds are problematic and should be removed.</li> <li>Increase quality and quantity of waterfowl hunting related signage.</li> </ul>

**GOAL 7. Provide recreation opportunities in the wildlife area.** 

Draft Objective	Unit	Performance Measure	WDFW Lead Support	Tasks
B. Evaluate recreational opportunities on the wildlife area by 2022; and establish unit rules to designate access by 2023.	Union River, Big Beef Creek, Skokomish, South Puget Sound	<ol> <li>Rules established (y/n);</li> <li>Post signs and update kiosks (y/n).</li> </ol>	Wildlife Area Manager	<ul><li>Consider seasonal restrictions.</li><li>Educate users.</li><li>Maintain and update adequate signage.</li></ul>
C. Increase public awareness of wildlife viewing opportunities by 2025.	Union River, Nisqually, South Puget Sound	<ol> <li>Water access improvements completed (y/n);</li> <li># of trails improved;</li> <li>Kiosk signage improved at boat launch and Theler Trail (y/n);</li> <li>Information added to website (y/n);</li> <li>Brochure created (y/n);</li> <li>Add information kiosk on HWY 3 added (y/n).</li> </ol>	Wildlife Area Manager	<ul> <li>Create brochure explaining site use.</li> <li>Post public information - Allowable activities on the wildlife area, restoration information, and eBird list.</li> <li>Collaborate with Salmon Center, Nisqually Reach Nature Center and Rotary Club (South Puget Sound).</li> <li>Work with volunteers and partners to create a species check list for each unit using existing information (e.g., eBird).</li> </ul>
D. Participate in Belfair's Chamber of Commerce's proposed Lower Hood River Canal Discovery Trail on Union River.	Union River	1. Review and submit comments on the proposal (y/n).	Wildlife Area Manager	<ul> <li>Review trail proposals and submit comments for consistency with wildlife plan goals. A trail through the protected wetlands may be counter to other goals.</li> <li>Review concepts early, as the trail could have unintended impacts on resource protection, waterfowl hunting opportunities on or near DFW lands, etc.</li> </ul>
E. Increase public outreach by Implementing two projects by 2025.	All	<ol> <li># of kiosks added, and signs updated;</li> <li>Online information updated (y/n);</li> <li># of brochures completed;</li> <li># of and type of partnerships developed and utilized.</li> </ol>	Wildlife Area Manager/ Diversity Outreach	<ul> <li>Explore potential partnerships with other organizations.</li> <li>South Puget Sound and Union River units are the priority sites for increased outreach. Support ongoing outreach projects at the Nisqually Unit.</li> <li>See 7C – for more performance measures.</li> </ul>
F. Develop a plan to manage public use on the Smith Access by 2022.	Skokomish	<ol> <li>Site management plan completed (y/n);</li> <li>Signage placed (y/n).</li> </ol>	Wildlife Area Manager/ Access Manager	<ul> <li>Establish a plan regarding site use that benefits public and site management while considering planned restoration activities and annual flooding.</li> <li>Address illegal dumping, camping, and campfires.</li> </ul>
G. Complete four projects to improve recreational access on the wildlife area within the life of the plan.	All, except for McNeil Island	<ol> <li>Funding received (y/n);</li> <li># of projects completed;</li> <li># of signs and kiosks placed.</li> </ol>	Wildlife Area Manager	<ul> <li>Apply for grants and capital funding.</li> <li>Add additional parking.</li> <li>Provide kiosks</li> <li>Install new access resources or improve existing access sites.</li> <li>Consider moving gate</li> </ul>

**GOAL 7. Provide recreation opportunities in the wildlife area.** 

Draft Objective	Unit	Performance Measure	WDFW Lead Support	Tasks
H. Develop a plan to manage access and establish recreation priorities on Lake Koeneman by 2022.	Lake Koeneman	<ol> <li>Access agreement finalized (y/n);</li> <li>Recreation plan developed (y/n);</li> <li>Plan implemented (y/n);</li> <li>Reestablish public access pedestrian and equestrian trail (y/n).</li> </ol>	Wildlife Area Manager/ Real Estate Services	<ul> <li>Lease landowner agreement drafted 2015 with RES - Alpine Evergreen Timber Co.</li> <li>Purchased with DJ funding.</li> <li>Recreational trail to the lake – agreement needed.</li> <li>Administrative access to the lake – agreement needed.</li> <li>Add additional access route, parking, and signage.</li> <li>Annual trail maintenance conducted.</li> </ul>
I. Assess target shooting needs and opportunities and implement site plan in accordance with new statewide target shooting standards by 2025.	Big Beef	<ol> <li>Assessment complete (y/n);</li> <li>Plan implemented (y/n).</li> </ol>	Wildlife Area Manager	Morgan Marsh - New target rules may impact users Compliance with new rule - Post signage Clean-up shooting debris.
J. Assess the need and feasibility for a new fishing/wildlife observation pier at Nisqually by 2026.	Nisqually	<ol> <li>Needs assessment completed (y/n);</li> <li>Feasibility assessment completed (y/n);</li> <li>Determine source of funding and O &amp; M.</li> </ol>	Wildlife Area Manager	<ul> <li>Discuss with Regional Management Team and coordinate with Nisqually Tribe, veterans, DOI, ADA, evaluate interest from stakeholders and under representative communities.</li> <li>Donations may be needed.</li> <li>Assess fishing, wildlife viewing community needs.</li> </ul>
K. Resolve issues related to the McAllister Creek Road Access/Eagle Cliff Road Easement by 2024.	Nisqually	<ol> <li>Alternatives assessment conducted (y/n);</li> <li>Resolution determined (y/n);</li> <li>Corrective action taken (y/n).</li> </ol>	Wildlife Area Manager/ Real Estate Services	<ul> <li>Address access easement encroachment with lands agent.</li> <li>Evaluate access to McAllister Creek for public and management purposes.</li> <li>Create and implement solutions.</li> <li>Properly sign and conduct outreach to the community about access opportunities.</li> </ul>
L. Develop a plan to address access and enhance parking for Big Beef Creek Unit - Morgan Marsh and Union River by 2024.	Big Beef Creek, Union River	<ol> <li>Plan developed (y/n);</li> <li>Parking area developed (y/n);</li> <li># of signs and kiosks placed;</li> <li># agreements developed.</li> </ol>	Wildlife Area Manager/ Real Estate Services	<ul> <li>Determine what parcels need to be accessed.</li> <li>Create and install signs, kiosks, parking area, and boundary signage.</li> <li>Long-term access agreement needed with Rayonier Inc.</li> <li>Trail designation and maintenance.</li> <li>Assessment of existing roads and trails and other infrastructure.</li> </ul>

## GOAL 7. Provide recreation opportunities in the wildlife area.

Draft Objective	Unit	Performance Measure	WDFW Lead Support	Tasks
M. Develop a strategy to address conflicts between pets and wildlife by 2023.	South Puget Sound, Union River	<ol> <li>Plan developed and implemented (y/n);</li> <li>Monitoring conducted (y/n);</li> <li>Enforcement strategy developed (y/n).</li> </ol>	Wildlife Area Manager	- Provide education and outreach materials to the public to reduce pets off leash.
N. Maintain fishing opportunities in the South Puget Sound Wildlife Area.	Lake Koeneman, Union River, Skokomish, Big Beef Creek, Nisqually	1. Up to 200 catchable rainbow trout stocked annually (y/n); 2. 150 broodstock rainbow and cutthroat trout stocked per year (y/n); 3. Access sites maintained annually (saltwater and freshwater) (y/n).	Fish Program/ Wildlife Area Manager/ Access Area staff	<ul> <li>Support the catch and release program.</li> <li>Maintenance of vehicle access.</li> <li>Formalize and secure long-term trail access agreement for Lake Koeneman Unit with neighboring landowner (see 7H).</li> <li>Provide signage for fishing opportunity and regulations at trailhead and access sites.</li> <li>Support Lakewood Hatchery operations.</li> </ul>
O. Partner with Pierce County and City of Lakewood to develop a trail connection between Chambers Creek Trail System and the South Puget Sound Unit by 2024.	South Puget Sound	<ol> <li>Trailhead designation (y/n);</li> <li>Signage and kiosk placed (y/n);</li> <li>Trail improvements/ connections (y/n).</li> </ol>	Wildlife Area Manager	- Collaborate with Clover Park Rotary Club, Pierce County and City of Lakewood (Parks) in creating the link between the wildlife area and the existing trail.  - Support the county and city on the operations and maintenance activities.  - Update WDFW website accordingly.  - Coordinate with Public Affairs Office.

## GOAL 8. Offer multiple and varied opportunities for stakeholder participation and engagement.

Draft Objective	Unit	Performance Measure	WDFW Lead Support	Tasks
A. Coordinate and maintain a Wildlife Area Advisory		1. # of meeting(s) per year.	Wildlife Area Manager	<ul><li>Setup meeting time and place based on group members' availability.</li><li>Draft agenda with attention to group</li></ul>
Committee that meets at least				interest and time constraints.
annually.				- Hold meeting and collect group comments and recommendations for consideration relative to future management actions (proposed or ongoing).

GOAL 8. Offer multiple and varied opportunities for stakeholder participation and engagement.

Draft Objective	Unit	Performance Measure	WDFW Lead Support	Tasks
B. Provide information to community groups related to current wildlife	All	1. # of group/constituents contacted.	Wildlife Area Manager	- Key user groups include: waterfowl hunters, anglers, bird watchers, walking groups, local schools, rotary clubs, NRNC, Salmon Center, etc.
area management activities.				- Provide wildlife area information to local organizations, through email, telephone calls, community group meeting attendance and presentations, and written notices and newsletters.
				- Factor in diversity and equity values.
C. Work with local community business and tourism associations to communicate opportunities on and benefits of the wildlife area.	All	<ol> <li># of stories or events promoted on the wildlife area annually;</li> <li># of local entities contacted.</li> </ol>	Wildlife Area Manager/ Lands Messaging Team	<ul> <li>Work with internal Lands Messaging Team to develop messages, stories, and promotions on the wildlife area.</li> <li>Develop 1-2 stores each biennium or as opportunities arise.</li> </ul>
D. Develop a volunteer program to monitor, maintain and install nest boxes for Species of Greatest Conservation Need on the wildlife area by 2023.	Nisqually, Union River, South Puget Sound	<ol> <li>Volunteer program developed (y/n);</li> <li># of nest boxes installed and maintained annually;</li> <li>Monitoring conducted (y/n);</li> <li># of boxes utilized annually;</li> <li># of snags created.</li> </ol>	Wildlife Area Manager	<ul> <li>Coordinate with Audubon and other volunteers.</li> <li>Maintain purple martin boxes.</li> </ul>

GOAL 9. Maintain productive and positive working relationships with neighbors, partners, and permittees.

			WDFW Lead	
Draft Objective	Unit	Performance Measure	Support	Tasks
A. Determine and evaluate the need,	McNeil Island	1. Deed modification complete (y/n).;	Wildlife Area Manager/	- Identify items that need modified in the existing deed.
feasibility and potential conflicts with land use and		2. Management agreement developed (y/n).	Real Estate Services	- Discuss with WDOC existing deed language, and proposed changes.
formalize working relationships with WDOC, and other				- In collaboration with WDOC, reach out to GSA to request a process to amend the deed.
agencies regarding McNeil Island by 2025.				- Clarify land use restrictions and formalize working relationships with partners and agencies.
				- Develop a WDFW/ WDOC cooperative management agreement.
				- Develop a deed modification (see pg. 41 of the plan) agreement.
				- Explore land transfer opportunities to better reach goals and responsibilities in the deed.
				- Implement facilities or species restoration.
				- Conduct forest health treatments on McNeil Island, which is currently prohibited in the current deed. It needs to be modified through an MOU or deed language updated with GSA.
B. Develop a plan to create an urban wildlife center using	South Puget Sound, Union River	<ol> <li>Plan developed (y/n);</li> <li>Apply for funding (y/n);</li> <li>Plan implementation (y/n).</li> </ol>	Wildlife Area Manager/ Diversity Staff	- Develop a stakeholder group to develop a strategy to move forward with relevant DFW staff.
other successful models and case studies by 2023.				- Factor in diversity and equity values.
C. Continue to support the Nisqually	Nisqually	1. # of board meetings and events attended;	Wildlife Area Manager	- Conduct monthly communications with NRNC staff/board leadership.
Reach Nature Center.		2. Unit webpage updated with link to NRNCs		- Maintain and monitor long-term land use agreement renewed every 10-years.
		information (y/n); 3. # of WDFW staff		- Conduct annual inspections.
		presentations;		- Address and seek funds for facility issues.
		4. # of facility improvement projects.		- Review NRNCs annual reporting.
		mprovenient projector		- Support diversity and equity values.
D. Maintain strong working relationships with current volunteer groups.	South Puget Sound, Union River,	1. # of events participated in annually;	Wildlife Area Manager	- Consider citizen science projects.
		2. # of volunteers recruited;	Manager	- Foster relationships through the Adopt a Wildlife Program, e.g., South Puget Sound Wildlife area Clover Park Rotary.
	Nisqually	3. # of groups supported.		- Work with Nisqually Reach Nature Center and The Salmon Center to both support and utilize volunteer resources.

## GOAL 9. Maintain productive and positive working relationships with neighbors, partners, and permittees.

Draft Objective	Unit	Performance Measure	WDFW Lead Support	Tasks
E. In collaboration with WDNR and WDOC, develop	McNeil Island	<ol> <li>Recommendations developed (y/n);</li> <li># of meetings with</li> </ol>	Wildlife Area Manager/ Wildlife Program Science	- Locations include Hogan and Hyde Point. Hyde Point is the official WDNR and NOAA approved disposal site.
a strategy for addressing whale disposal at McNeil		partners; 3 Surveys for sensitive		- Develop a cap set on whales disposed of on McNeil Island each year.
Island.		species conducted (y/n); 4. Alternative disposal		- Spreading the whales across two locations reduces any potential environmental impacts.
	5. Whale dispos	sites identified (y/n); 5. Whale disposal strategy implemented (y/n).		- Consider alternative sites if sensitive fish, wildlife, plant concerns, and cultural resources are identified.
				- Consider whether there is planned restoration in the current locations.
				- Address concerns from WDOC/DSHS on the attraction of coyote and racoons at the disposal sites.

# GOAL 10. Properly train, equip, and license wildlife area staff to meet operational and management needs of the wildlife area.

Draft Objective	Unit	Performance Measure	WDFW Lead Support	Tasks
A. Increase staff capacity to meet operational and management needs on the wildlife area.	All	<ol> <li>Needs assessment conducted (y/n);</li> <li>Additional staffing hired (y/n).</li> </ol>	Wildlife Regional Program Manager	<ul> <li>Hire staff to meet demands around ongoing maintenance and restoration work.</li> <li>Identify needs, partnerships, and issues that are not sufficiently delt with. Adjust capacity accordingly.</li> </ul>

GOAL 11. Maintain safe, highly functional, and cost-effective administrative facilities and equipment.

Draft Objective	Unit	Performance Measure	WDFW Lead	Tasks
A. Reduce illegal	South	1. # of site cleanups	<b>Support</b> Wildlife Area	- Reduce hours of use – add signage and
and unauthorized activities within 2	Puget Sound, Big	conducted;	Manager/	gate.
years and continue to	Beef Creek,	2. Establish a relationship with Rayonier Timber	Enforcement	- Add new security gate on SPS unit.
reduce violations over the term of the plan.	Union River	Co and WDNR (Big Beef Creek) (y/n);		- Add security cameras and improve lighting.
		3. # of gates/barriers		- Engage neighbors, stakeholders to help. Utilization of Master Hunters and
		improved; 4. # of on-site meetings with enforcement (Big Beef Creek).		Eyes in the Woods programs; partner with Rotary and others to cleanup site, improve signage.
				- Work with neighboring large landowners to reduce illegal and unauthorized activities on the Big Beef Creek Unit.
				- Alter vegetation management practices near problem areas to increase visibility and reduce place to hide dumping, trespassing, and vandalism activities.
				- Provide additional enforcement.
B. Improve operational efficiency	Big Beef Creek,	1. Transfer(s) complete (y/n).	Wildlife Area Manager/	- Consider transferring to WDNR NAP Program or a conservation organization,
by considering land transfers for either the Big Beef Creek or Stavis Creek parcels by 2028.	Stavis Creek		Real Estate Services	e.g., land trust.
C. Monitor project success of the re-	Nisqually	1. Post project monitoring conducted (y/n).	Wildlife Area Manager	- Coordinate with access site management for future upkeep.
development at Luhr's Landing by 2023.				- Ensure all project components have been implemented – performing sufficiently.
				- Monitor public use.
D. Develop feasibility and design analysis to redesign or replace	Nisqually	1. Sea level analysis conducted (y/n);	Wildlife Area Manager/	- Conduct a sea level analysis. <a href="https://cig.uw.edu/our-work/applied-research/wcrp/sea-level-rise-data-visualization/">https://cig.uw.edu/our-work/applied-research/wcrp/sea-level-rise-data-visualization/</a>
Nisqually Nature Reach Center by 2027.		2. Funding for feasibility study secured (y/n);	Capital Asset Management	- Coordinate with CAMP.
neach center by 2027.		3. Funding for design and	Program/ Climate	- Project added to the capital budget.
		build secured (y/n).	Change coordinator	- Key point – the building is a learning center for shoreline and nearshore resilience.
E. Develop a landowner agreement	South Puget	1. Agreement finalized (y/n).	Wildlife Area Manager/	- Meet with landowner and discuss cemetery site access and management.
for the cemetery inholding on SPS Unit by 2023.	Sound		Real Estate Services	- Evaluate and address county platted roads within wildlife area leading to the cemetery and coordinate with Pierce County.
				- Work with both the private family and Real Estate to establish access agreements.

GOAL 11. Maintain safe, highly functional, and cost-effective administrative facilities and equipment.

Draft Objective	Unit	Performance Measure	WDFW Lead Support	Tasks
F. Remove or replace	South Puget Sound	1. # of linear feet of perimeter fencing replaced/removed;	Wildlife Area manager	- Scope project.
perimeter fencing on the South Puget				- Seek and secure funding.
Sound Unit by 2026.		2. # of volunteer hours and funding donated.		- Acquire necessary permits and survey work.
				- Utilize partnerships and volunteers were possible.
				- Implement projects.
G. Develop a plan to assess the removal	McNeil Island	1. Assessment conducted (y/n);	Wildlife Area Manager/	- Conduct earthen dam assessment – addressing removal and re-vegetation in
of the Buttersworth dam and associated reservoir – and Ellen		2. # of cultural resource surveys conducted;	Lands Division Manager/	collaboration with WDOC and DOE Address road management, shoreline
Creek Dam by 2023.		3. Feasibility and design	RPM/CAMP/ RES/Wildlife	restoration and restore Ellen Creek.
		study complete (y/n); 4. Grants received (y/n).	Lands Cultural Resource Specialists	- Evaluate 33 buildings, reservoir, docks, and residences for cultural and historic significance (deed requirement).
H. Develop a strategy to resolve water	South Puget Sound	1. Assessment conducted (y/n);	Hatchery Division/ Wildlife Area Manager/Real	<ul><li>- Assess issue and develop solutions.</li><li>- Seek and secure funding.</li></ul>
supply issues on the South Puget Sound Wildlife Area by 2028.		2. Strategy developed (y/n);		- Ensure no impacts to WPT recovery.
Wildlife Area by 2020.		3. Strategy implemented (y/n).	Estate Services	
I. Conduct annual shoreline cleanup of	Union River	1. Annual Clean-up conducted (y/n);	Wildlife Area Manager	- Coordinate with Salmon Center, WDOE work crews, and volunteers.
tidelands.		2. # of tons/yards of material removed.		
J. Update wildlife area facility information in the centralized database quarterly	All	1. Central facilities databased updated quarterly (y/n).	Wildlife Area Manager	- Work with Wildlife Program GIS to update facilities information.
K. Review and update information on the wildlife area webpages annually.	All	1. Webpages reviewed and updated annually.	Wildlife Area Manager	- Keep public information on the website current.
L. Assess hazard trees on the wildlife area annually.	South Puget Sound, Nisqually, McNeil Island, Union River	<ol> <li>Assessment conducted (y/n);</li> <li># of hazard trees removed annually</li> </ol>	Wildlife Area Manager	- Conduct an assessment of hazard trees addressing buildings and public safety.

GOAL 12. Maintain productive and positive relationships with local tribes.

Draft Objective	Unit	Performance Measure	WDFW Lead  Support	Tasks
A. Assess potential tribal shellfish	McNeil Island	1. Assessment conducted (y/n);	Wildlife Area Manager/	- Assess (WDOC) potential of Tribal shell fishing harvest where suitable.
opportunities on McNeil Island by 2024.			Shellfish Program/	- Avoid sensitive seal haul out and pupping areas.
			Wildlife Lands Cultural Resource Specialists	- Review existing agreements between State Parks and tribes.
			Specialists	- Evaluate whether this is consistent with the WDOC Deed.
				- Coordinate with WDNR – tidelands.
				- Evaluate restoration of shellfish populations - Seeding of Olympia Oysters – harvest.

# Part III. Species and Habitat Management

## Physical characteristics

## Geology and soils

Puget Sound was formed by repeated advance and retreat of glaciers carving deep troughs and filling the lowland with glacial deposits, along with shaping due to tectonic forces. Although the last glacial retreat was between 13,000-16,000 years ago, Puget Sound beaches are relatively recently formed. As sea level stabilized approximately 5,000-6,000 years ago, the tides, winds, waves, and gravity worked the weak glacial sediments and shoreline bluffs to form the shoreline landforms and beaches seen today. The shorelines of Puget Sound continue to be subject to erosion due to the geologic history of the region and the high tidal range, despite low wave energy due to limited fetch in many locations (Finlayson 2006).

The receding Vashon glaciations deposited the sand, gravel, boulders, and clay that make up the current Spanaway gravelly sandy loam soils. The terminal moraine of the Vashon glacier, just south of Olympia, slopes gently toward Puget Sound and contains many lakes and poorly drained depressions underlain by glacial drift. Franklin and Dyrness (1973) describe the soils and geology as follows: Glacial deposits range from very porous gravels and sands to a hard till in which substantial clay and silt are mixed with coarser particle. Soil texture is commonly gravelly sandy loam, and profile depth averages about one meter. Many of the units include steep topography with unstable slopes identified as geologically hazardous areas on county maps.

Underlying materials are either loose gravels and sands or hard, cemented till. In the prairie communities, soils are extremely well drained and contain very little organic matter. In estuary and wetland habitats, soils are poorly drained and contain considerable amounts of organic matter (WDFW 2006).

The geology underlying the McAllister sub-basin is dominated by glacial deposits, glacial outwash, and alluvium that comprise a complex configuration of aquifers and aquitards. These sediments, and the aquifers within them, extend beneath portions of the watershed to the north and south of the Nisqually Watershed (Nisqually Indian Tribe 2003).

## Hydrology

The wildlife areas outlined in this management plan occur throughout Kitsap, Mason, Thurston, and Pierce counties in areas affected by major rivers and tributaries that flow into Puget Sound and Hood Canal. These units are maintained within the following Water Resource Inventory Areas (WRIA): Nisqually (WRIA 11), Chambers-Clover (WRIA 12), Kennedy-Goldsborough (WRIA 14), Kitsap (WRIA 15), and Skokomish-Dosewallips (WRIA 16) (WDFW 2006).

The Skokomish-Dosewallips Watershed, WRIA 16, is located on the eastern slope of the Olympic Peninsula, while the South Shore Sub-basin of the Kennedy Goldsborough Watershed, WRIA 14, is located just south of Hood Canal. Together, these areas make up the WRIA 16 Planning Area. On the western shore of Hood Canal, major rivers, including the Skokomish, Dosewallips, Hamma Hamma, and Duckabush, as well as many small and intermittent streams, flow from headwaters in the snow-capped Olympic Mountains down to the glacier-carved fjord of Hood Canal and the floodplains of the Skokomish River Valley.

A significant quantity of groundwater flow in the Qva (Vashon advance outwash) and Qc (pre-Vashon glacial unit) aquifers appears to converge toward McAllister/Abbott Springs and McAllister Creek in the northern portion of the McAllister Sub-basin. This aquifer is referred to as the "Nisqually Aquifer" (Nisqually Indian Tribe 2003).

The South Puget Sound - Chambers-Clover Creek Watershed (WRIA 12) extends from Commencement Bay to DuPont and includes Chambers, Clover, Spanaway, Morey, Murray, Flett, Leach, Puget, and Peach streams. Major lakes include American, Spanaway, Steilacoom, Gravelly, and Tule.

The Kitsap Watershed (WRIA 15) uplands are predominantly recharge areas in which water percolates downward

to water bearing strata and eventually migrates to discharge areas. Numerous surface water drainage features such as Gorst and Big Beef creeks provide internal drainage for the shallow ground water systems that occur within the uplands. The larger drainage features within or adjoining the county such as Liberty Bay, Sinclair and Dyes Inlets, Hood Canal, and Puget Sound, are predominantly regional discharge areas for the deep ground water that originates within the uplands. Much of the discharge is submerged in Hood Canal, Puget Sound, and their inlets. The Kitsap Peninsula contains a multitude of creeks, only a few of which drain extensive land areas. The largest drainages in the Water Resources Inventory Area (WRIA) include the Tahuya River, Union River, and Dewatto Creek. The Kitsap WRIA in total includes approximately 521 identified rivers and creeks providing over 665 linear miles of drainage. In general, drainages on the western side of the Kitsap Peninsula are larger than those on the eastern side (Kitsap Public Utility District 1997).

#### Climate

The Pacific Ocean, westerly winds, and the Olympic Mountains largely influence the climate in the region. The region generally experiences a maritime climate characterized by mild temperatures with prolonged cloudy periods; wet, mild winters, cool, relatively dry summers; and heavy precipitation.

The Kitsap Peninsula has a marine climate which is typified by short, cool, dry summers and prolonged, mild, wet winters. This seasonal variation results from the position of the Pacific High, a high-pressure air mass that varies in position seasonally along the Pacific Coast.

The Pacific High reaches its northernmost position during the summer months and brings with it typically clear and sunny days. During the winter months, the Pacific High recedes to the south and is replaced by a low-pressure system associated with rainstorms which cover paths several hundred miles in width. Transitions between the wet and dry seasons occur in early fall and late spring. Average monthly high and low temperature, and precipitation are illustrated in Figure 10 (US Climate Data 2020) (Kitsap Public Utility District 1997).

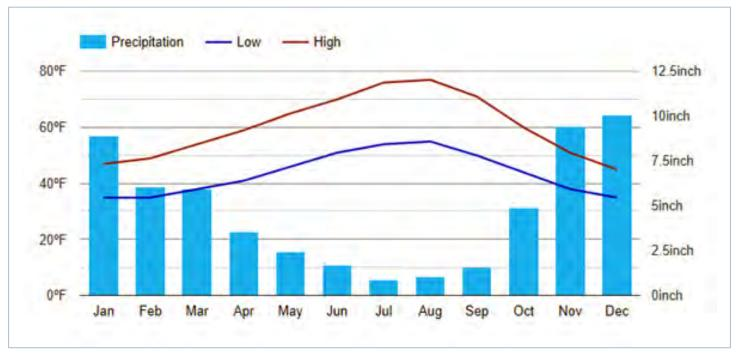


Figure 10. Bremerton, Washington average monthly high and low temperatures and precipitation (Source: U.S. Climate Data).

# **Ecological Values**

## Ecological systems and ecological integrity

WDFW uses Ecological Integrity Assessments (EIA) and Ecological Integrity Monitoring (EIM) to track management progress on the wildlife area. Ecological integrity is defined as the ability of a system to support and maintain a community of organisms that has species composition, diversity, and functional organization comparable to those of natural habitats. EIM is a tool to evaluate ecological integrity and changes to integrity over time within priority systems and sites on the wildlife areas. The complete classification system, including descriptions of all ecological systems, can be found online at http://file.dnr.wa.gov/publications/amp\_nh\_ecosystems\_guide.pdf and summarized in the framework.

The South Puget Sound Wildlife Area includes six Ecological Systems of Concern defined by the State Wildlife Action Plan as those most imperiled in the state (Refer to Table 7).

Table 7- Ecological systems of concern on the South Puget Sound Wildlife Area.

Ecological System of Concern	Units	Acres	Description
North Pacific Dry Douglas-fir Forest and Woodland	McNeil Island	1,240	Most of this system's range is within the Puget lowlands, west slope of the Cascades and the lee side of the Olympic Mountains. The system occurs on dry soils within relatively dry to mesic climate areas west of the Cascades. They also occur on some sites that formerly supported prairies or tall shrublands with scattered trees.
North Pacific Hardwood-Conifer Swamp	Big Beef Creek, McNeil Island	124	Coniferous or hardwood tree-dominated swamps that occur in poorly drained environments with slowly moving or stagnant surface water. They are primarily found in the lowlands up to 1,500 feet elevation but also occur in montane environments west of the Cascades.
North Pacific Lowland Riparian Forest and Shrubland	Big Beef Creek, South Puget Sound, Stavis Creek, Lake Koeneman, Skokomish	222	Riparian forests and shrublands found throughout low elevations west of the Cascades. These forests and tall shrublands are linear in character, occurring on low-elevation, alluvial floodplains that are confined by valleys and inlets or lower terraces of rivers and streams. Annual flooding is a key ecological process which results in a diversity of patch types such as woodlands, shrublands, wet meadows, and marshes.
Temperate Pacific Freshwater Emergent Marsh	South Puget Sound, Lake Koeneman, Big Beef, Skokomish	20	This small patch ecological system is found at all elevations below timberline throughout the temperate Pacific Coast. However, the dynamic hydrological regimes, high nutrient status, and relatively warm growing season of lowlands in western Washington make this system more abundant at lower than at higher elevations. These semi-permanently to permanently flooded wetlands are dominated by emergent herbaceous species, mostly tall graminoids with some forbs.
Temperate Pacific Tidal Salt and Brackish Marsh	McNeil Island, Union River	170	Coastal salt and brackish marshes found in large bays on the outer coast and around the waters of the Puget Sound. Occurrences are confined primarily to intertidal portions of estuaries, coastal lagoons, and bays, and behind sand spits or other locations protected from wave action. Vegetation usually occurs as a zonal mosaic of multiple communities due to variation in daily and seasonal dynamics of freshwater input balanced against evaporation and tidal flooding of saltwater.
North Pacific Oak Woodland	South Puget Sound	11	This is a large and small patch system which occurs primarily in the Puget Trough and Willamette Valley. In Washington, this oak woodland is most abundant on gravelly outwash plains in Thurston and Pierce counties but is found on dry sites that experienced frequent pre-settlement fires in other parts of the Puget Trough, especially within the rain shadow of the Olympic Mountains.

Appendix A contains the list of Species of Greatest Conservation Need (SGCN) believed to be present on the wildlife area and their relationships with ecological systems of concern. Actions associated with maintaining and improving ecological integrity are included in the goals and objectives section (page 55). These include actions to establish an ecological integrity baseline to create a monitoring plan to evaluate progress toward ecological integrity objectives over time for each of these systems.

#### Wetlands

The South Puget Sound Wildlife Area contains a unique diversity of intertidal and fresh-water wetlands. Collectively, the wildlife area units provide important examples of the variety of wetlands found in Western Washington, including the Puget Sound nearshore, intertidal mudflats and marshes, estuary deltas, seasonal freshwater wetlands, riparian creeks, beaver ponds, and small lakes. Wetlands serve as the transition between aquatic and terrestrial systems. The combination of physical, biological, chemical processes, and conditions interact to provide important, and often critical habitat function supporting life history requirements for a variety of plants, invertebrates, fish, and wildlife.

Wetlands provide many critical functions, including providing water storage, aquifer recharge, food resources, protection from the elements and predators, and contributing to a network of sites relied upon every year. The dynamic nature of intertidal areas that experience two cycles of wetting and drying every day creates an opportunity for certain plants to establish, invertebrates to colonize, and places for other fish and animals to find food, some at critical moments of their annual life cycle. The network of channels and sloughs that wind through mudflat and vegetated marsh provide critical navigation pathways for fish, but also serve a protective function for birds to take shelter from high winds or to evade predators seeking their meal. Freshwater wetland types provide critical food resources to migratory birds and anadromous fish during critical growth and development stages of their annual life cycle. For example, wood duck and hooded merganser use nutrients derived from invertebrates in spring for development of their eggs, reductions in the amount or quality of this seasonally available food would lead to lower clutch sizes (fewer eggs) or abandonment of nesting attempts (fewer nesting females).

Due to development, freshwater wetland types have become fragmented and isolated, and the natural processes that provide a critical "reset" of wetland succession are more limited. Several species such as Oregon spotted frog and western pond turtle, that rely on more inland freshwater wetland types, have been heavily impacted by development and loss of seemingly small wetland acreage, specifically because those processes to maintain and reset wetlands are interrupted. Wetlands also provide over-wintering and rearing habitat for juvenile salmonids, especially coho salmon, cutthroat trout, and steelhead.

As wetland types become impacted or influenced by human activities, concerns rise over habitat degradation, fragmentation, and loss. Concerns include contamination, disruption of food webs, loss of seasonally critical functions, invasive species, all increasing the need for active management and restoration or enhancement activities to keep these systems productive.

The South Puget Sound Wildlife Area would benefit from a full inventory and delineation of wetland types. Species lists should be made in associations with these types found on the different units of the wildlife area. This would not only assist conservation planning efforts but provide an informative outreach tool for recreational users.

## Habitat connectivity

The South Puget Sound Wildlife Area is comprised of relatively small, dispersed, and distinct units. Most Species of Greatest Conservation Need (SGCN) verified to occur in these units are small and have low mobility. These include a few wetland-obligate vertebrates (e.g., Oregon spotted frog and western pond turtle). Though these species do not move far, they nonetheless require connected habitat for dispersal (e.g., between breeding areas and permanent water) and for

genetic interchange with neighboring populations. The lack of enough connected habitat, even at fine a scale, reduces the chance that a population of species on the wildlife area will persist. WDFW has published recovery plans (Hallock 2013 and Hays et al. 1999) for a few of the sensitive species verified on the wildlife area, some of which includes information useful for managing habitat connectivity.

One of the primary challenges to maintaining connectivity in this landscape is development, as well as conversions of habitat for new development. This is particularly true for the Nisqually and South Puget Sound units in the highly fragmented urban and suburban landscapes of Pierce and Thurston counties. This fragmentation inhibits the movements of sensitive, low-mobility species, and increases conflicts between people and larger, more mobile species, such as black bear. Future development will only exacerbate this problem.

To address habitat fragmentation, the Department should work with local conservation partners and local governments to identify and map potential habitat linkages on and around the wildlife area as well as areas with potential for improving connectivity through habitat enhancements and restoration. In some instances, maintaining connectivity for sensitive species on the wildlife area will require considerations of adjacent lands. This includes building and maintaining relationships to gain support for work that can help sustain or enhance connectivity across ownerships. It also requires collaboration with our conservation partners to identify lands to pursue for acquisitions or conservation easements due to their habitat connectivity value.

A local group is developing a finer scale connectivity analysis of Western Washington that will cover the entire wildlife area. Once complete, this <a href="https://waconnected.org/coastal-washington-analysis/">https://waconnected.org/coastal-washington-analysis/</a> will be at a fine enough scale to guide many activities in Western Washington, including projects in and around the South Puget Sound Wildlife Area. Once complete, the Coastal Washington Connectivity Analyses will serve as a useful resource to identify areas in and around the wildlife area that have high connectivity value.

## Species management

#### Overview

The Wildlife Area Management Planning Framework describes how species are classified, including species listed at the state or federal level as threatened or endangered, state sensitive and candidates, and other species of conservation concern, including WDFW's Species of Greatest Conservation Need (SGCN). SGCN species are described in the 2015 State Wildlife Action Plan (https://wdfw.wa.gov/species-habitats/at-risk/swap). Table 8 describes the state and federal conservation status for species that may occur on the South Puget Sound Wildlife Area.

The South Puget Sound Wildlife Area supports a broad range of game and non-game species. The wildlife area supports various wintering waterfowl concentrations (Nisqually, Union River, Skokomish, and Lake Koeneman units), a population of western pond turtles (South Puget Sound), and one of the largest harbor seal haul-out sites in Puget Sound (McNeil Island). The wildlife area is also home to the federally threatened Oregon spotted frog, Chinook salmon, chum salmon, steelhead, bull trout, and marbled murrelet.

The wildlife area is within the historic or potential range of other species of birds, reptiles, amphibians, and invertebrates listed in Table 8.

Table 8 - State and federal conservation status, SGCN inclusion, WDFW Priority Habitats and Species (PHS) criteria and priority areas for species that may occur on the South Puget Sound Wildlife Area.

Common Name	Scientific Name	Federal/ State Status/ SGCN/PHS	Wildlife Area Unit
Birds			·
American white pelican	Pelecanus erythrorhynchos	SGCN	Nisqually, Skokomish
Bald eagle	Haliaetus leucocephalus	SGCN	All
Band-tailed pigeon	Patagioenas fasciata	SGCN, PHS	All
Barrow's goldeneye	Bucephala islandica	SGCN, PHS	Nisqually, South Puget Sound, Union River, Skokomish, McNeil Island, Big Beef Creek, Lake Koeneman
Black scoter	Melanitta americana	SGCN	Nisqually, McNeil Island, Union River, Skokomish
Brown pelican	Pelecanus occidentalis	SGCN, PHS	Nisqually, McNeil Island,
Caspian tern	Hydroprogne caspia	PHS	Nisqually
Cavity-nesting ducks: Wood Duck, Barrow's Goldeneye, Common Goldeneye, Bufflehead, Hooded Merganser		PHS	Nisqually, South Puget Sound, Big Beef Creek, and Lake Koeneman
Cinnamon teal	Spatula cyanoptera	SGCN	Nisqually, Skokomish, Union River
Clark's grebe	Aechmophorus clarkii	SGCN	Nisqually, McNeil Island, Skokomish
Common loon	Gavia immer	SS, SGCN, PHS	Nisqually, Big Beef Creek, McNeil Island, Skokomish, South Puget Sound, Lake Koeneman, Union River
Golden eagle	Aquila chrysaetos	SGCN, PHS	Nisqually, Union River
Green heron	Butorides virescens	PHS	Nisqually, South Puget Sound
Great blue heron	Ardea herodias	PHS	Nisqually, South Puget Sound, McNeil Island, Skokomish, Big Beef Creek, Lake Koeneman, Stavis Creek
Great egret	Andea alba	PHS	Nisqually
Harlequin duck	Histrionicus Histroinicus	SC, SGCN	Nisqually, Skokomish, McNeil Island, South Puget Island
Lewis's woodpecker	Melanerpes lewis	SGCN	Nisqually
Loggerhead shrike	Lanius ludovicianus	SGCN, PHS	Nisqually
Long-tailed duck	Clangula hyemalis	SGCN	Nisqually, Skokomish, McNeil Island, South Puget Sound
Marbled godwit	Limosa fedoa	SGCN	Nisqually, Skokomish, South Puget Sound, Union River
Marbled murrelet	Brachyramphus marmoratus	FT, SE, SGCN, PHS	Nisqually, Big Beef Creek, McNeil Island, Skokomish, South Puget Sound
Mountain quail	Oreortyx pictus	PHS	Nisqually, Big Beef Creek, Skokomish, Stavis Creek, Union River
Northern spotted owl	Strix occidentalis	FT, SE, SGCN, PHS	Historic - Skokomish, Big Beef Creek, Stavis Creek

Common Name	Scientific Name	Federal/ State Status/ SGCN/PHS	Wildlife Area Unit
Oregon vesper sparrow	Pooecetes gramineus affinis	SC, SGCN, PHS	Nisqually, McNeil Island, South Puget Sound
Peregrine falcon	Falco peregrinus	SGCN	Union, Skokomish, Big Beef Creek
Pileated woodpecker	Dryocopus pileatus	SC, PHS	Nisqually, Big Beef Creek, Lake Koeneman
Purple martin	Progne subis	SGCN	All
Red knot	Calidris canutus	SGCN	Nisqually, Union River
Red-necked grebe	Podiceps grisegena	SGCN	Nisqually, McNeil Island, Skokomish, South Puget Sound, Union River, Lake Koeneman
Sandhill crane	Antigone canadensis	SGCN, PHS	Nisqually, Union River
Shorebird concentrations		PHS	Nisqually, Skokomish, South Puget Sound
Short-eared owl	Asio flammeus	SGCN	Nisqually, Skokomish, South Puget Sound, Union River
Slender-billed white- breasted nuthatch	Sitta carolinensis aculeata	SC, SGCN, PHS	Nisqually, South Puget Sound
Snowy owl	Nyctea scandiaca	PHS	Nisqually
Streaked horned lark	Eremophila alpestris strigata	FT, SE, SGCN, PHS	Nisqually, South Puget Sound, Union River
Surf scoter	Melanitta perspicillata	SGCN	Nisqually, Skokomish, South Puget Sound, McNeil Island, Union River
Waterfowl concentrations		PHS	Nisqually, South Puget Sound, McNeil Island, Big Beef Creek, Skookomish, Union, Lake Koeneman, Stavis Creek
Western bluebird	Sialia mexicana	SGCN	All
Western grebe	Aechmophorus occidentalis	SGCN, PHS	Nisqually, Big Beef Creek, Skokomish, South Puget Sound, McNeil Island, Union River, Lake Koeneman
Western high Arctic brant	Branta bernicla	SGCN, PHS	Nisqually, McNeil Island
Western screech owl	Megascops kennicottii	SGCN	Nisqually, Big Beef Creek, South Puget Sound
White-winged scoter	Melanitta deglandi	SGCN	Nisqually, Skokomish, South Puget Sound, McNeil Island, Union River
Wood duck	Aix sponsa	PHS	Nisqually, Big Beef Creek, Lake Koeneman
Nonbreeding concentrations of: Loons, Grebes, Cormorants, Fulmar, Shearwaters, Storm- petrels, Alcids		PHS	Nisqually, McNeil Island

Common Name	Scientific Name	Federal/ State Status/ SGCN/PHS	Wildlife Area Unit
Nonbreeding concentrations of: Barrow's Goldeneye, Common Goldeneye, Bufflehead		PHS	Nisqually
Nonbreeding concentrations of: Charadriidae, Scolopacidae, Phalaropodidae		PHS	Nisqually
Mammals			
Dall's porpoise	Phocoenoides dalli	PHS	Nisqually, McNeil Island
California sea lion	Zalophus californianus	PHS	Nisqually, McNeil Island, Skokomish, Union River
Cascade red fox	Vulpes vulpes cascadensis	SGCN, PHS	Nisqually
Columbian black-tailed deer	Odocoileus hemionus columbianus	PHS	All
Elk	Cervus elaphus	PHS	Skokomish
Fisher	Pekania pennanti	SGCN	Skokomish
Harbor seal	Phoca vitulina	PHS	Nisqually, McNeil Island, Skokomish, Union River
Hoary bat	Aeorestes cinereus	SGCN	All
Keen's myotis	Myotis keenii	SGCN, PHS	All
Killer whale (southern residents only)	Orcinus orca	FE, SE	Nisqually, McNeil Island, Skokomish, Union River
Pacific harbor porpoise	Phocoena phocoena	SC	Nisqually, McNeil Island, Skokomish, Union River
Roosting Concentrations of: Big- brown Bat, Myotis bats, Pallid Bat		PHS	South Puget Sound, Big Beef Creek
Sea otter	Enhydra lutris	FT, SE	McNeil Island, Nisqually
Silver haired bat	Lasionycteris noctivagans	SGCN	Nisqually, Big Beef Creek, McNeil Island, Skokomish, South Puget Sound, Stavis Creek, Union River, Lake Koeneman
Steller sea lion	Eumetopias jubatus	PHS	Nisqually, McNeil, Skokomish, and Union River
Townsend's big-eared bat	Corynorhinus townsendii	SC, SGCN, PHS	All
Western gray squirrel	Sciurus griseus	ST, SGCN, PHS	Nisqually, South Puget Sound
Western spotted skunk	Spilogale gracilis	SGCN	All

Common Name	Scientific Name	Federal/ State Status/ SGCN/PHS	Wildlife Area Unit
Reptiles			
Northern alligator lizard	Elgaria coerulea	PHS	McNeil Island
Western fence lizard	Sceloporus occidentalis	PHS	McNeil Island
Western pond turtle	Actinemys marmorata	SE, SGCN, PHS	South Puget Sound
Western terrestrial garter	Thamnophis elegans	PHS	Nisqually
Western toad	Anaxyrus boreas	PHS	All
Amphibians			
Cope's giant salamander	Diacamptodon copei	SGCN	Skokomish
Long-toed salamander	Ambystoma macrodactylum	PHS	Nisqually
Northwestern salamander	Ambystoma gracile	PHS	Nisqually
Olympic torrent salamander	Rhyacotriton olympicus	SGCN	Skokomish
Oregon spotted frog	Rana pretiosa	FT, SE, SGCN, PHS	South Puget Sound
Pacific treefrog	Pseudacris regilla	PHS	McNeil Island
Red-legged frog	Rana aurora	PHS	McNeil Island
Roughskin newt	Taricha granulosa	PHS	South Puget Sound, McNeil Island
Van Dyke's salamander	Plethodon vandykei	SGCN, PHS	Skokomish
Fishes			
Bull Trout/Dolly varden	Salvelinus confluentus/S. malma	FT, SC, SGCN, PHS	Nisqually, Skokomish, South Puget Sound
Chinook salmon	Oncorhynchus tshawytscha	FT, SC, SGCN, PHS	Nisqually, South Puget Sound, Skokomish, Union River, Big Beef Creek, Lake Koeneman
Chum salmon	Oncorhynchus keta	FT, SC, PHS	All
Coastal resident sea- run cutthroat trout	Oncorhynchus clarki clarki	PHS	Nisqually, South Puget Sound, Skokomish, Union River, Big Beef Creek, Lake Koeneman, Stavis Creek
Coho salmon	Oncorhynchus kisutch	PHS	Nisqually, South Puget Sound, Skokomish, Union River, Big Beef Creek, Lake Koeneman, Stavis Creek
Kokanee	Oncorhynchus nerka	PHS	South Puget Sound
Olympic mudminnow	Novumbra hubbsi	SS, SGCN, PHS	South Puget Sound
Pacific herring	Clupea pallasii	SGCN, PHS	McNeil Island, Big Beef Creek, Stavis Creek, Union River
Pacific lamprey	Entosphenus tridentatus	PHS	Lake Koeneman
Pacific sand lance	Ammodytes personatus	SGCN, PHS	Nisqually, McNeil Island

Common Name	Scientific Name	Federal/ State Status/ SGCN/PHS	Wildlife Area Unit	
Pink salmon	Oncorhynchus gorbuscha	PHS	Nisqually, Skokomish, South Puget Sound, Union River	
Rainbow trout	Oncorhynchus mykiss	PHS	Nisqually, South Puget Sound, Skokomish, Union River, Big Beef Creek	
Sea-run coastal cutthroat trout	Oncorhynchus clarki clarki	PHS	Lake Koeneman	
Sockeye salmon	Oncorhynchus nerka	SC, PHS	Nisqually, Skokomish, South Puget Sound	
Surf smelt	Hypomesus pretiosus	SGCN, PHS	Nisqually, McNeil Island, Union River	
Steelhead	Oncorhynchus mykiss	FT, SC, SGCN, PHS	Nisqually, South Puget Sound, Skokomish, Union River, Big Beef Creek, Lake Koeneman, Stavis Creek	
White sturgeon	Acipenser transmontanus	PHS	Union River	
Invertebrates				
Beller's ground beetle	Agonum belleri	SC, SGCN, PHS	Big Beef Creek	
Butter clam	Saxidomus giganteus	PHS	Nisqually, McNeil Island	
Dungeness crab	Metacarcinus magister	PHS	Nisqually, Skokomish, Union River, McNeil Island, Big Beef Creek	
Hardshell clam	Mercenaria mercenaria	PHS	Skokomish, McNeil Island, Union River, Big Beef Creek	
Manila littleneck clam	Venerupis philippinarum	PHS	Nisqually, McNeil Island	
Mardon skipper	Polites mardon	SGCN, PHS	Nisqually	
Native littleneck clam	Leukoma staminea	PHS	Nisqually, McNeil Island	
Oyster beds		PHS	Skokomish, Union River	
Pacific geoduck	Panopea generosa	PHS	Nisqually, McNeil Island	
Pandalid shrimp	Pandalus spp.	PHS	Nisqually, Skokomish	
Puget blue	Icaricia icarioides blackmorei	SC, SGCN, PHS	South Puget Sound	
Slider	Trachemys scripta	PHS	Nisqually	
Taylor's checkerspot	Euphydryas editha taylori	FE, SE, SGCN, PHS	South Puget Sound historic	
Valley silverspot	Speyeria zerene bremnerii	SC, SGCN, PHS	Nisqually, South Puget Sound, Union River, Lake Koeneman	
Western pearlshell	Margaritifera falcata	SGCN	Big Beef Creek	
Plants				
Bog Clubmoss	Lycopodiella inundata	WHNP SSC	Big Beef Creek	
Giant chain fern	Woodwardia fimbriata	WHNP	Skokomish	
Oregon white oak	Quercus garryana	PHS	South Puget Sound	
White top aster	Sericocarpus rigidus	WHNP	South Puget Sound	

#### Abbreviations:

State endangered (SE), State threatened (ST), State Sensitive (SS), State Candidate for listing (SC), Federal endangered (FE), Federal Threatened (FT), Federal candidate (FC), Species of Greatest Conservation Need (SGCN); Washington Natural Heritage Program – WDNR Natural Heritage – Species of Special Concern (SSC).

## Game species overview and management

The South Puget Sound Wildlife Area supports several game species, including black-tailed deer, black bear, cougar, bobcat, coyote, eastern cottontail, snowshoe hare, and multiple waterfowl species. Furbearers including river otter, beaver, mink, weasel, and bobcat are also present. Management guidance for these species is provided by the WDFW's 2015-2021 Game Management Plan (https://wdfw.wa.gov/publications/01676) with the primary goals of supporting sustainable populations and recreational opportunities. Although the wildlife area provides important habitat for many of these species, management guidance is generally at a larger scale, whether Game Management Unit, statewide, or flyway, of which the wildlife area represents only a small part.

## Band-tailed pigeon

The Pacific Coast subspecies of band-tailed pigeon (*Patagioenas fasciata monilis*) breeds in Washington and winters in California. They inhabit coniferous forests, traveling long distances based on food availability. Their diet includes buds, flowers, and fruits of deciduous trees and shrubs, especially oak, madrone, elderberry, dogwood, cherry, cascara, and huckleberry, varying seasonally and by location. They typically nest within closed-canopy conifer or mixed hardwood-conifer stands. In the summer, adults frequently visit natural springs, creek beds, water bodies, or shorelines high in sodium where they drink and peck at the soil between long periods of roosting in nearby trees.

In Washington, mineral sites are found in estuarine and inland environments, but WDFW knowledge of specific sites is limited. The Nisqually Unit is adjacent to a known estuarine mineral site currently used by band-tailed pigeons. A mineral site survey is conducted annually by WDFW staff members on the Nisqually Unit in cooperation with the USFWS National Wildlife Refuge. Mineral site surveys are used as the official index for the Pacific Coast population of band-tailed pigeons. They determine management thresholds and hunting season closure thresholds. These data are included in Game Status and Trend reports which are published annually by the Department located online at: https://wdfw.wa.gov/hunting/management/plans.

#### Black-tailed deer

Black-tailed deer (Odocoileus hemionus columbianus) range throughout Western Washington, including the South Puget Sound Wildlife Area. Black-tailed deer in Washington are non-migratory, often occupying a core area less than ½ square mile throughout the year; however, larger movements have been documented for some deer associated with seasonal migrations, weather, the breeding season, and dispersal (Rice 2012; Brown 1961; McCorquodale 1999). Although estimates of abundance are not available, black-tailed deer are present on all units of the wildlife area where suitable habitat exists.

Black-tailed deer are habitat generalists, occupying a diverse range of habitat types from alpine meadows to coastal forests, marine estuaries, and even urban environments. As



Black-tail deer doe and fawns. Photo by Dyanna Lambourn.

long as food, shelter, and cover needs are met, black-tailed deer may be present. They consume a variety of browse, including coniferous and deciduous trees, woody shrubs, forbs, lichens, and some grasses. Additional foods include mushrooms, acorns, berries, fruit, and various non-native agricultural crops, and decorative plants.

Black-tailed deer management goals are to maintain productive populations, while providing for multiple uses, including recreational, educational, aesthetic, and a sustainable annual harvest (WDFW 2015). Hunting regulations are set for Game Management Units (GMUs) or Deer Areas, which are smaller sub-sets of one or more GMUs. The South Puget Sound Wildlife Area contains several small parcels distributed in five GMUs, which lie in the Olympic (GMUs 627, 633, and 636) and South Cascades black-tailed deer management zones (GMUs 652 and 666). Although deer hunting opportunities at the GMU level may not be representative of the wildlife area, hunting seasons in these GMUs generally provide liberal buck hunting and a conservative antlerless harvest.

Annually, the Department publishes Game Status and Trend reports for each black-tailed deer management zone, which can be found online at (https://wdfw.wa.gov/hunting/management/plans). Additional information about deer harvest can be found in game harvest reports located at (https://wdfw.wa.gov/hunting/management/game-harvest). For a description of hunting regulations, review the annual Big Game Hunting Seasons and Regulations Pamphlet (https://wdfw.wa.gov/hunting/regulations/big-game).

#### Waterfowl

Waterfowl are most abundant in Puget Sound during the fall and winter, with important concentration areas during the spring. Common dabbling ducks include northern pintail, American wigeon, gadwall, mallard, green-wing teal, and northern shoveler. Cinnamon teal and blue-wing teal may be present on Nisqually, Skokomish, and Union River units, but in very low numbers during migration periods. Wood ducks are common on freshwater lakes and ponds, and nest locally in cavities (natural or human-made) associated with more permanent water (e.g., beaver ponds). Species of diving ducks, including greater and lesser scaup, and ring-necked ducks, being the most common, make use of submerged aquatic vegetation, benthic invertebrates, and bivalve beds for forage either in nearshore habitats of the Puget Sound or forested ponds such as those found on Big Beef Creek Unit. Canvasback and redhead ducks are few and rarely encountered on the wildlife area except near the Skokomish Unit. Ruddy ducks are consistently seen each winter in the south end of Hood Canal not far from the Union River Unit; although we expect use of the wildlife area to be minimal, they may occasionally be seen. Sea ducks, including surf-, white-winged and black scoters, Barrow's and common goldeneye are commonly found along marine shorelines foraging on benthic invertebrates and bivalves. Regions that provide protection from intense winds and waves during the winter and areas providing low disturbance minimizing flight provide valuable refugia to sea ducks. Long-tailed and harlequin ducks are both present, but depend on specific habitat characteristics, with long-tailed duck preferring deeper waters relative to the other sea duck species, and harlequin duck dependent upon rocky shoreline for roosting out of the water around such as areas found near Nisqually and McNeil Island units. Common and hooded mergansers can be found on both fresh and saltwater, while red breasted mergansers are the most numerous of the merganser species and would be seen in winter on saltwater, often associated with freshwater inflows (mixing zones) such as around the Skokomish, McNeil Island, and Union River units.

Two subspecies of Canada geese are most likely to be found on the wildlife area, western and lesser, with possible occurrence of the dusky Canada goose during migration periods. Two subspecies of cackling geese, Taverner's and "cacklers" (or small cackling goose) may also be encountered, particularly in areas adjacent to grazed fields or managed wetlands, such as near the Nisqually Unit. White-fronted and lesser snow geese can also occasionally be encountered, but not in any significant number and are likely in transit during migration periods. Although their presence on the wildlife area will be infrequent, black brant are present in Puget Sound and Hood Canal in winter and build in numbers during the spring, particularly near the Nisqually and McNeil Island units, as they are highly associated with

and dependent upon eelgrass (*Zostera marina*) beds, shorelines with sea lettuce (Ulva sp.), and sandbars for preening and the acquisition of grit necessary for digesting plant material. Trumpeter swans may be seen in the winter at Nisqually, Union River, and Skokomish, and in the summer at Big Beef Creek. Tundra swans may also be seen, but only as fall migrants.

The Department conducts surveys of wintering waterfowl throughout Puget Sound and Hood Canal, as well as surveys for breeding waterfowl in the spring across the state. Periodically, operational banding of certain waterfowl species occurs on or closely associated with the wildlife area. These data are included in Game Status and Trend reports which are published annually by the Department found at: (https://wdfw.wa.gov/hunting/management/plans). Distribution and density maps of several waterfowl species are also provided online at: (https://wdfw.wa.gov/species-habitats/atrisk/species-recovery/seabirds/surveys-winter-aerial). Additional information about waterfowl harvest can be found in annual game harvest reports under the small game section located at (https://wdfw.wa.gov/hunting/management/game-harvest). For a description of hunting regulations, refer to the annual Waterfowl Hunting Seasons and Regulations Pamphlet (https://wdfw.wa.gov/hunting/regulations/).

## Diversity species overview and management

The South Puget Sound Wildlife Area supports a broad range of diversity or non-game species. Marine mammals, including harbor seals, California sea lions, and Steller sea lions use the Nisqually, McNeil Island, Skokomish, and Union River units. Marine birds can be locally and seasonally abundant, as the greater Puget Sound Region provides one of the largest bodies of inland marine environments in the Pacific Flyway important for these migratory species. Some of the more common marine birds that can be seen on the wildlife area include double-crested, pelagic, and Brandt's cormorants, common loon, red-throated loon, pigeon guillemot, red-necked, horned, and eared grebes. Shorebirds would be locally abundant in some locations of the wildlife area with the most common species being western sandpiper, least sandpiper, dunlin, and killdeer. The Nisqually, McNeil Island, Skokomish, Lake Koeneman, and Union River units likely support the greatest number of shorebirds. Other bird species include great blue herons, bald eagles, osprey, red-tailed hawks, northern harrier, barred owl, great-horned owl, and a great variety of neo-tropical migratory songbirds.

The Department conducts surveys for wintering marine birds throughout Puget Sound and Hood Canal annually. Species accounts survey data is available on the Department's website at: (https://wdfw.wa.gov/species-habitats/at-risk/species-recovery/seabirds/surveys-winter-aerial).

Most notably, this wildlife area supports the largest harbor seal haul-out site in Puget Sound, a population of Oregon spotted frogs, western pond turtles, and purple martins.

#### Harbor Seals

Harbor seals (*Phoca vitulina*) are the most abundant marine mammal in Washington state. They are year-round residents and typically use shoreline habitat to haul out to rest, thermoregulate, and give birth. Seal numbers typically increase at haul outs/rookery sites during annual pupping, breeding, and molt cycles. The Washington Department of Fish and Wildlife's Atlas of Seal and Sea Lion Haulout Sites in Washington (Jeffries et al. 2000) lists the locations of haul out sites throughout Washington state (https://wdfw.wa.gov/sites/default/files/publications/00427/wdfw00427. pdf).

Located on the north side of McNeil Island, Gertrude Island is home to the largest harbor seal rookery in South Puget Sound. The highest numbers of seals are recorded during moderate low afternoon tides when disturbance is low at Gertrude Island with fewer deer, coyotes, and eagles present. Additionally, during summer months, human disturbance increases at publicly accessible locations near marine state parks - Eagle Island and Cutts Island. Still Harbor is closed

to public access and Gertrude
Island is the only rookery in South
Puget Sound where the harbor seal
population is relatively free from
human disturbance. Seals also utilize
the dock and floats in Still Harbor,
beaches from Hyde Point to Baldwin
Point, various coves and rocks around
McNeil Island, the barge landing
area, and the main dock during
higher tides especially during the
summer when peak pupping occurs.

Harbor seals were first recorded using Gertrude Island in 1948. Historically, the first newborn harbor seal pup births were reported the first week in August at Gertrude Island and pups were reportedly weaned by mid-October. Historic pupping at other locations in South Puget Sound was reported to start around the first week in July. In recent years, peak



Harbor seal with pup on Gertrude Island – McNeil Island Unit. Photo by Dyanna Lambourn.

pupping has shifted almost a month earlier with the first live healthy harbor seal pups at Gertrude Island reportedly born during the first week of July, with pupping continuing until the last births in mid-August. This phenology is consistent with the other haulouts in South Puget Sound. The number of pups observed on Gertrude Island increased from 27 in 1976, to over 100 pups in recent years. Harbor seal pups generally nurse at four to six weeks with most pups at Gertrude Island weaned by mid-September. Following pupping season, their annual molt cycle begins and continues into December.

Harbor seals at Gertrude Island have been studied as part of numerous research projects since the 1960's. Gertrude Island was chosen as the primary haulout for studies because of its accessibly; it is the largest haulout in South Puget Sound; and public access is restricted. For a complete list of research projects refer to Appendix F.

Harbor seals also utilize shoreline, docks, and floats at Nisqually, Skokomish, and Union rivers to haul out and as rookery areas. Unlike South Puget Sound, in Hood Canal the greatest number of seals can be seen hauled out during high tide. The start of pupping is slightly later with pups starting in mid-July.

## Oregon Spotted Frog

The Oregon spotted frog is a medium-sized aquatic frog endemic (native or restricted to a certain area) to the Pacific Northwest. They are communal breeders that return to the same breeding areas each year. They require breeding sites in shallow water with short vegetation and full sun exposure with aquatic connectivity to permanent water (Hallock 2013). The Oregon spotted frog was listed as state endangered in 1997 and USFWS listed it as threatened under the Endangered Species Act in 2014.

Population declines are attributed to multiple factors including wetland loss and alteration, loss of disturbance processes, hydrological changes, and the introduction of non-native species (e.g., reed canary grass, bullfrogs, game fish). The specific life history traits and habitat requirements of the Oregon spotted frog limits their distribution and

makes them vulnerable to changes in habitat. Their breeding habitat is rapidly lost to invasive grasses without active management to reduce cover and maintain sun exposure, such as grazing, haying, mowing, or restoration to native flora and their dispersal is limited to aquatic corridors restricting their dispersal (Hallock 2013).

Oregon spotted frogs in Washington are not expected to recover without active conservation. Habitat management is essential to the recovery of this species. In addition, searching for new breeding sites throughout their range needs to continue. Surveys of all known breeding areas in 2012 found a total of 3,684 egg masses, which corresponds to a total population estimate of 7,368 breeding adults for Washington (Hallock 2013). Since then, additional breeding areas have been located; this species was



Oregon spotted frog. Photo by Alan L. Bauer.

confirmed on the South Puget Sound Unit in 2018. Egg mass surveys conducted in 2019 found a total of 73 egg masses corresponding to a total of 146 breeding adults at the South Puget Sound Unit.

### Purple Martin

Purple martins are insectivore birds that nest in cavities throughout eastern North America and along the Pacific Coast, including within the Puget Sound. In Washington, purple martins are reported to nest primarily in artificial structures. Historically, they likely bred in old woodpecker cavities in large dead trees. The population is estimated at about 600 within Washington, including 400 in the Puget Trough, but comprehensive monitoring is lacking to verify (WDFW 2015). Threats to purple martins include habitat loss, competition for nesting cavities from European starlings and house sparrows, and the broad use of pesticides.

To promote and protect purple martin populations, snags, especially ones near water, and old pilings should be retained. In addition, installing and maintaining artificial nesting structures is another tool where natural nesting structures are not available (Hays and Milner 2003). Currently, there are approximately four purple martin boxes located on McNeil Island, and a dozen located on the Nisqually units.

Purple martins were removed from the Priority Habitat and Species list in 2018. However, their dependence on humans by having to provide nest structures requires ongoing intervention. Conducting proper nest box maintenance and adding additional nesting structures, both natural and artificial, where feasible will provide continued support to purple martin populations.

#### Western Pond Turtle

In the 1990s, only two populations of western pond turtle remained in Washington state and the Puget Sound population was effectively extirpated. In 1994, the first western pond turtle recovery site was established at the South Puget Sound Unit as part of a Pierce County Public Works wetland mitigation project. The turtle recovery site consists of a 12-acre compound within the wildlife area including a three-acre wetland with adjacent grass uplands. Three ponds were dug from an existing spring seep. Native trees and shrubs were planted along the pond margins and the entire area was fenced. A nesting hill was created from fill and project debris at the southwest corner of the pond complex.

WDFW, with conservation partners from the Woodland Park Zoo, established a captive breeding and head-start program to establish and grow this population. In 1996, an initial release of 16 turtles from the breeding program at Woodland Park Zoo occurred consisting of 15 offspring of captive breeding stock (14 females, one male) and one wild adult male. In 2010, the captive breeding program was suspended to focus efforts on the head-start program, which involved collecting eggs or hatchlings to be reared at the zoo for one to two years until they are roughly the size of a 3-year-old. From 1996 to 2019, WDFW released a total of 629 turtles through these programs. The population census peaked in 2015 with 245 individual turtles trapped at the South Puget Sound Unit. Only 185 individual turtles were trapped in 2020, but a high of 226 individual turtles were counted during basking surveys in June of 2020 (Butler and Tirhi 2020).



Western pond turtles. South Puget Sound Unit. Photo by Alan L. Bauer

This population met the recovery objective of having a population of more than 200 turtles in 2015. Changes within the census methods from 2015 and 2019 will be evaluated to address the drop in the number of turtles captured in 2019. Natural recruitment does occur at the site, but it cannot yet sustain the population without population augmentation. This site is also the main source of hatchlings used to establish the Mason County population and is a potential main source of hatchlings for the establishment of a needed third site within the Puget Sound.

Many issues remain for the recovery of this species. Habitat loss and degradation due to invasive plant species and pond succession are ongoing concerns at the South Puget Sound Unit. The habitat is actively managed to control invasive plant species in both the aquatic and upland habitats. The ponds and nesting hill were created specifically for western pond turtle recovery, and both require maintenance to maintain quality habitat. Mammalian predation on nests prevents natural recruitment of hatchlings. Disease has also emerged as a major concern in recent years with the discovery of shell disease affecting a substantial number of turtles. The cause of the disease is under investigation but is not yet known (WDFW 2017).

## Fish Management

The South Puget Sound Wildlife Area's eight units are located geographically to the east of the Olympic Mountains near the Olympic Peninsula, adjacent to the shorelines of the Puget Sound and near the confluences of the Nisqually, Skokomish, and Union rivers. Federally listed threatened or endangered fish species include summer chum salmon, steelhead, Chinook salmon, steelhead, and bull trout (Refer to figures 11 & 12).

### Big Beef Creek and Stavis Creek

Big Beef Creek harbors several populations of native fish including summer chum, fall chum, and coho salmon, steelhead, and cutthroat trout. Of these, summer chum salmon and steelhead are currently listed as threatened under the federal Endangered Species Act (ESA). Though abundant historically, summer chum had been extirpated from Big

Beef Creek and were re-introduced in 2005. Since then, numbers had declined to less than 50 spawners by 2015, and as of 2018, summer chum appear again to have become extirpated with no returns observed since 2017. The steelhead population in Big Beef Creek, although very small, numbering fewer than 30 spawners annually, is one of very few locations in Puget Sound with a comprehensive estimate of smolt abundance. Under ESA, it is considered a local population, which, with the Dewatto River, forms the East Hood Canal Demographically Independent Population (DIP).

Fall chum and coho salmon are more abundant, with annual fall chum returns numbering between 290 and 1,300 spawners and coho numbering between 180 and 3,000 spawners over the last 20 years. Big Beef Creek is part of the Intensively Monitored Watershed program (IMW) and is rigorously surveyed by WDFW. Coho salmon population monitoring in Big Beef Creek is considered essential by state and tribal co-managers for forecasting returns to Hood Canal for the purposes of responsible fisheries management.


The WDFW research station and weir on Big Beef Creek provide critical data for recovery and management of native salmon in Hood Canal, and the Pacific Northwest. The IMW study is a watershed scale experiment intended to measure the habitat and fish response to restoration. Big Beef Creek is one of four streams in the study. Along with nearby Little Anderson and Seabeck creeks, Big Beef Creek is a treatment streams receiving restoration actions, while Stavis Creek is a reference stream without targeted restoration, intended to control for natural environmental variation. The study will aid our understanding of restoration effectiveness throughout the region, especially in the small lowland streams inhabited by coho salmon facing ongoing rural residential development that are common in Western Washington. An IMW study plan and multiple reports are available upon request (https://wdfw.wa.gov/sites/default/files/publications/00783/wdfw00783.pdf).

Furthermore, this facility played a critical role in the summer chum reintroduction and could be used again in the future should the co-managers decide on a more appropriate stock. Currently, steelhead and coho smolt outmigration

data continues to be collected in the spring, while numbers of adult summer chum, coho, and fall chum salmon are counted in the summer and fall.

Approximately 10,000 – 40,000 coho smolts are coded wire tagged annually, and their subsequent returns (jacks) and adults are counted at the weir and sampled in fisheries. As one of the few wild coho index tag groups in Puget Sound, these fish are used to estimate ocean survival and harvest rates, critical information for forecasting and managing wild coho stocks returning to Hood Canal, a program that has been ongoing for 40 years.

There are no salmon fisheries, sport or tribal, in Big Beef Creek, commercial fisheries operate in Hood Canal.



WDFW Fish weir - Big Beef Creek. Photo by Darric Lowery.

#### Lake Koeneman

Lake Koeneman, also known as Fern Lake, was previously owned by the University of Washington, in which a fisheries research station was located. The lake drains to Case Inlet via Rocky Creek. WDFW stocks low numbers of larger rainbow and cutthroat trout to provide a quality fishery in a more natural setting than what is available in local lowland lakes. In addition to stocked trout, the lake also harbors populations of bass and sunfish. The gamefish are all managed under catch-and release rules.

#### McNeil Island

The McNeil Island Unit, which includes Gertrude and Pitt islands, provides habitat for a variety of species. Small tributaries on the island are used for spawning and rearing by fall chum salmon, coho salmon, and coastal cutthroat trout. These are small populations that are limited by the size of the tributaries and the amount of available habitat.

#### **Nisqually**

The Nisqually River originates from the Nisqually Glacier on the slopes of Mt. Rainier and flows west-northwest before draining into South Puget Sound northeast of Olympia. Rainfall, snowmelt, and glacial melt all contribute flow to the Nisqually River. Flood control at LaGrande and Alder hydroelectric projects both influence the flow regime and LaGrande Dam represents the upper limit for anadromous salmonids. Downstream of LaGrande Dam, the Nisqually River flows through a mix of forested, rural, and agricultural land before bordering the Joint Base Lewis McCord and the Nisqually Indian Reservation.

The Nisqually River is home to a diverse community of fish species which includes Chinook salmon, coho salmon, winter chum salmon, pink salmon, steelhead, rainbow trout, and cutthroat trout. Both Chinook salmon and steelhead are listed as threatened under the Endangered Species Act and represent the Nisqually River Chinook and steelhead DIPs.

#### Skokomish

The Skokomish River harbors the most diverse community of fish species in Hood Canal, which includes summer and fall chum salmon, spring, and fall Chinook salmon, sockeye salmon, pink salmon, coho salmon, steelhead, cutthroat trout, and bull trout. It is also the largest, most complex river system in Hood Canal with anadromous habitat in the mainstem, South Fork, and North Fork consisting of approximately 9 miles, 17 miles, and 7 miles, respectively. Collectively, these areas support average spawning populations of approximately 1,500 summer/fall Chinook, 1,200 summer chum, 8,000 fall chum, 5,000 coho, and 900 steelhead. Of these, Chinook salmon, steelhead, trout, and bull trout are listed as threatened under the ESA. Under ESA, Skokomish Chinook and steelhead constitute the Skokomish Chinook and steelhead DIP's, forming the cornerstone of recovery for the Hood Canal region, while two small local bull trout populations, one in the South Fork, and another in the upper North Fork, the only designated core area recovery unit in Hood Canal. Programs to introduce spring Chinook and sockeye begun in 2016 but have not been operating long enough to assess natural spawning in the Skokomish River. Should re-introduction of spring Chinook prove successful, this program will also contribute to recovery of Chinook salmon.

The Skokomish River includes the only major hydroelectric project in Hood Canal, comprising two dams on its North Fork. These dams, operated by Tacoma Power Utility, have resulted in two reservoirs, Lake Cushman (4,010 acres) and Lake Kokanee (150 acres). Lake Cushman harbors a diverse fish community. Several salmonids, including small populations of landlocked Chinook salmon and bull trout as well as more abundant cutthroat trout, rainbow trout, and kokanee inhabit the lake. Native nongame fish populations of whitefish, Salish sucker, and sculpin provide a broad prey base for Chinook, bull trout, and cutthroat trout. Non-native, illegally introduced, largemouth bass have also been

found at low abundance, presumably due to cold water temperatures and lack of ideal habitat. No anadromous access to the reservoirs has existed since the installation of the dams, and only a couple of miles of spawning habitat exists in the upper North Fork above Lake Cushman. However, plans for restoring anadromy for salmon and steelhead are in development by signatories to the Cushman re-licensing Agreement, approved by FERC in 2010 (https://www.federalregister.gov/documents/2010/11/29/2010-29936/record-of-decision-and-floodplain-statement-of-findings-for-the-cushman-hydroelectric-project-mason).

Several hatchery programs exist in the Skokomish Basin, including WDFW's George Adams and McKernan salmon hatcheries, WDFW's Eells Springs trout hatchery, and Tacoma Power's North Fork salmon hatchery. George Adams produces approximately 3 million fall Chinook salmon annually, and McKernan produces approximately 7 million fall chum. Collectively, these hatchery programs support international, national, state, and tribal agreements by providing fish for fisheries along the west coast of North America as well as in the Strait of Juan de Fuca, Puget Sound, and Hood Canal. Eells Springs produces approximately 400,000 rainbow trout, which are stocked in lowland lakes throughout Jefferson, Kitsap, Mason, Pierce, and Thurston counties. The North Fork hatchery produces 300,000 spring Chinook, along with small conservation programs of coho and steelhead. Saltwater Park, another Tacoma Power facility, located on Hood Canal at Potlatch, rears approximately 600,000 hatchery sockeye salmon which are released into lake Cushman and the Skokomish North Fork each year.

Several non-treaty sport, tribal ceremonial and subsistence, and tribal commercial fisheries occur in the lower river. Prior to 2016, the river opened in the lower five miles for salmon sport fishing from August through September for Chinook, and September through December for coho and fall chum. However, a reservation boundary dispute has forced the closure of these fisheries.

The Skokomish Tribe continues to fish in-river for Chinook salmon in August, closing in September, then re-opening for coho and fall chum in October through November. A small subsistence fishery for steelhead also opens in March and April. These commercial, ceremonial, and subsistence fisheries are critically important to the tribal culture and economy.

#### South Puget Sound

The South Puget Sound Unit is within the Chambers Creek Watershed. The Chambers Creek watershed flows through diverse habitat types including Joint Base Lewis McChord and Kobayashi Park before entering Puget Sound just south of Tacoma. The watershed harbors a natural population of coho salmon, winter chum salmon, and coastal cutthroat trout along with hatchery origin Chinook salmon which are raised at the Chambers Creek Hatchery. The Chambers Creek basin historically supported winter run steelhead, but that population is thought to be extirpated from the basin.

#### Union River

The Union River is the southernmost river system in southeast Hood Canal, and harbors one of the most important local populations of ESA-listed summer chum in the summer chum evolutionarily significant unit (ESU). This summer chum population is the earliest returning summer chum population in Hood Canal and the most abundant in south Hood Canal since a conservation supplementation program restored it to current levels nearly 20 years ago. Despite degraded habitat conditions in the river, the population has benefitted from improving estuary conditions in the recent years, with adult returns numbering more than 1,000 fish annually. These conditions also likely benefit the other salmon species in the Union, namely coho and fall chum. In addition to salmon, a small steelhead population and more abundant sea-run cutthroat trout population also inhabit the Union River. Under ESA, The Union River steelhead population, together with the Tahuya River, forms the South Hood Canal DIP. A few Chinook salmon enter the river each summer as well, and though listed under ESA, do not belong to a designated DIP.

There are no salmon fisheries, either sport or tribal, in the Union River.

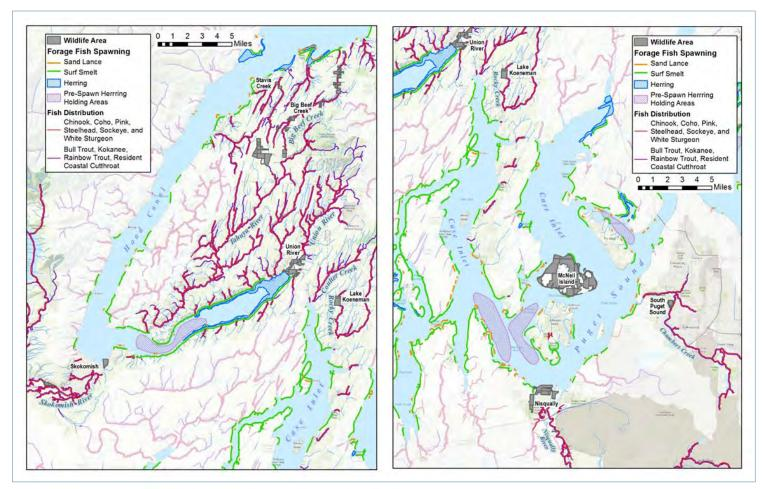


Figure 11- Fish distribution for the north half of South Puget Sound Wildlife Area.

Figure 12- Fish distribution for the south half of South Puget Sound Wildlife Area.

## Eelgrass

All submerged aquatic vegetation, including eelgrass, provides essential nearshore fish habitat as well as many other ecosystem functions such as carbon fixation. The relationship between eelgrass and juvenile salmon is well-documented; predator protection and food production from the large number of invertebrates that live in eelgrass meadows (Mumford 2007). Eelgrass provides general habitat for adult Dungeness and red crab and is critical for the development of crab larvae. Eelgrass is also one of the primary substrates for the attachment of Pacific herring eggs after spawning. Herring is another species in decline due, in part, to the loss of eelgrass and kelp. Monitoring nearshore restoration efforts in general and eelgrass restoration and natural extent is very important to our understanding of ecosystem health and the health of the many species that depend on it for survival and sustainability. Without monitoring, there is no gauge to evaluate and adjust restoration and recovery efforts.

## Habitat Management

This section provides a description of habitat management activities that occur on the South Puget Sound Wildlife Area, including forest management, weed management, and estuary and riparian habitat restoration.

## Forest Management Overview

There are approximately 3,064 acres of forest on the South Puget Sound Wildlife Area. The majority of forest habitat on the South Puget Sound Wildlife Area was harvested at least once prior to WDFW ownership. Most forests are recovering naturally and progressing towards climax conditions except for forests in the Big Beef Creek Unit where in 2020, WDFW completed a 266-acre pre-commercial thinning project to increase stand diversity and accelerate succession on lands previously managed as forest plantations.

#### Management approach

WDFW balances management for forest health, fire risk, and wildlife species management. Timber harvest, prescribed fire, and tree planting in suitable areas enhance species composition, accelerate stem growth, and recreate historic forest conditions (e.g., diverse, patchy forests). This increases ecological integrity by improving habitat quality for priority species. Forest management tools, including prescribed fire, will help reduce wildfire risk on WDFW lands and adjacent lands, reducing the risk of fire on WDFW lands will lessen the potential impact to adjacent private lands.

Sites on the South Puget Sound, McNeil Island, and Lake Koeneman units are identified for active forest management in this plan. For each unit, custom prescriptions will be developed by the WDFW forester in collaboration with WDFW staff. Table 9 describes forest management and the estimated forest acres for each unit.

The McNeil Island Unit is the only unit where a large amount of active forest management is necessary. About half of the forests on the island have been converted to monotypic, stunted Douglas fir plantations. A single commercial thinning could accelerate the development of climax conditions which are currently under represented on the island. Forest thinning can only be done, however, if there is a new MOU with the WDOC and U. S. General Services Administration (GSA) allowing active forest management. A detailed forest management plan will be developed once an MOU is in place. In addition to thinning, trees would be planted in previously deforested areas to restore forest connectivity. Lake Koeneman would also benefit from active forest management.

Table 9 - Estimated forest acres and management needs by unit.

Unit	Acres	Forest Management needs
Big Beef - Morgan Marsh		No anticipated forest management needed. Young plantations were recently thinned to accelerate succession and improve species composition.
Lake Koeneman	28	Active forest management would be beneficial on about 28 acres
McNeil Island	2,368	Active forest management would be beneficial on about 1,000 acres.
Nisqually	114	No active management.
Stavis Creek	23	No active management.
Skokomish	21	No active management.
Union River	7	No active management.
South Puget Sound	4	No anticipated forest management needed other than the occasional removal of individual trees to protect oak habitat.

## Weed Management

WDFW manages weeds to establish and maintain diverse native plant communities that support native fish and wildlife. Invasive plants and noxious weeds can infest high quality native plant communities and convert them to low quality monocultures that reduce wildlife value and increase wildfire risk. The weed management plan (Appendix B) identifies weed species and management practices to control those species of primary concern on the wildlife area (Table 10). The goal of the weed control plan is to meet legal obligations, reduce spread to adjacent private lands, and maintain or improve habitat for fish and wildlife.

Table 10 - Weeds of primary concern on the South Puget Sound Wildlife Area.

State designation	Weed Species
Class A	None known
Class B	Poison hemlock, tansy ragwort, Japanese knotweed, phragmites
Class C	Canada thistle, English ivy, Himalayan blackberry, Scotch broom, English holly

#### Habitat Restoration

A large part of the restoration efforts on the South Puget Sound Wildlife Area focuses on estuary and salmon recovery which is a reflection on the purpose for which some of the units were acquired. The next section highlights restoration efforts that have occurred or are in process for the wildlife area including upland restoration for the streaked horn lark on McNeil Island.

## Big Beef Creek

In partnership with the Hood Canal Salmon Enhancement Group (HCSEG) and Hood Canal Coordinating Council, an extensive floodplain reconnection and large woody debris placement project occurred in lower Big Beef Creek in 2015-2017, as part of the Intensively Monitored Watersheds (IMW) study, to monitor life-stage changes in coho salmon abundance, survival, and growth.

Restoration efforts in the Big Beef Creek watershed have primarily been focused on the lower reaches of the watershed on land owned by the Washington Department of Natural Resources (WDNR) and the University of Washington (UW). The IMW study evaluates salmonid response to restoration treatments in four stream complexes in western Washington. Restoration activities in Big Beef Creek included removal of a derelict road and other fill within the stream and floodplain, decommissioning two wells, and installing 30 large log jams. Most restoration activities were located on the UW property in the lower watershed, but log jams also extend upstream onto WDNR state lands.

In the upper watershed of Big Beef Creek, WDFW owns land in the headwaters at Morgan's Marsh. This land is generally in a natural condition, with high functioning habitat, but there is a network of logging roads throughout the property. A culvert removal occurred in 2018 that restored a wetland and tributary stream. There may be additional opportunities for restoration on this property if there are undersized culverts on logging roads that have not been identified.

There is extensive infrastructure remaining on the property currently owned by HCSEG that offers opportunities for future restoration. The property will ultimately be transferred to WDFW for long-term stewardship. This infrastructure includes an old hatchery complex, roadway, and dike. There is also a weir and fish trap on the property that is used to collect data to support fish management in Hood Canal, as well as the IMW study.

#### McNeil Island

WDFW and WDNR are collaborating on shoreline habitat restoration in partnership with other landowners on the island such as Department of Corrections (WDOC). Much of the 12 miles of marine shoreline of the island are in a natural state, retaining high quality habitat due to limited access by the public. However, development related to the historic use of the island for a federal penitentiary resulted in some areas being highly impacted by the presence of relict structures and debris along shorelines. The agencies have worked together to identify potential beach cleanup and habitat restoration sites. Restoring habitat complexity along the shorelines of McNeil Island will promote utilization of nearshore habitat by juvenile salmonids, including Chinook salmon. Additional rearing would take place in restored pocket estuaries for salmonids and other estuarine fish, as well as benefits for waterfowl and shorebirds. Both Pacific sand lance and surf smelt are documented to spawn along McNeil Island shorelines.

Two marine shoreline habitat restoration projects were completed in 2018 along Still Harbor and in 2019 at the vehicle barge landing. Additional marine shoreline habitat restoration efforts are in planning and design stages at Milewa Creek Estuary, Bodley Creek, and Floyds Cove. The project proposal at Milewa Creek Estuary is a full estuarine restoration project. This project will not only restore estuarine function in three locations currently disconnected from tidal influence, but also relocate the roadway landward at Milewa and possibly at Floyds Cove. Funding has been provided by RCO (Estuary Salmon Restoration Program) and mitigation funding from the Asarco Tacoma Smelter Superfund site (https://ecology.wa.gov/Spills-Cleanup/Contamination-cleanup/Cleanup-sites/Tacoma-Smelter/History-studies).

Bodley Creek is located on the northern shore of McNeil Island approximately ¾ mile east of Samego Point, the Northwesterly corner of the island. The existing embankment that forms the upstream freshwater pond was constructed to impound freshwater that would be piped into Butterworth Reservoir. Butterworth Reservoir is the primary source of freshwater on the island, and water from it was used for irrigation, cattle, and domestic supply throughout the penitentiary. Restoration at Bodley Creek involves removing the undersize culvert and replacing with either a larger culvert or bridge. The pump house, pump diversion, pilings, and abandoned road will be removed. The project will restore full tidal influence on the salt marsh and provide freshwater wetlands.

Floyds Cove is located on the westerly coast of McNeil Island along Pitt Passage. Pre-development Floyds Cove was an open estuary with a barrier beach extending to the south from the northern shoreline. The embankment that impounds the existing pond was constructed to help provide freshwater to Butterworth Reservoir, like the Bodley Creek site. There is an existing pump house and diversion that are inoperable currently. Additionally, the shoreline is heavily armored with a combination of riprap, piling, and submarine cable bulkheads. The road embankment and perched culvert along Floyds Cove has blocked the tidal inundation of approximately 0.5 acres at mean



Floyd's Cove - McNeil Island Unit. Photo by Alan L. Bauer.





Barge Landing - McNeil Island Unit - Before project and after project photos. Photo by WDFW staff.

higher high water (MHHW). The restoration project will restore full tidal influence through removal of the culvert and replace with either a larger culvert, bridge, or bypass road. The pump house, shoreline armor, and debris will be removed, and the shoreline will be planted with native vegetation.

The barge landing site is located adjacent to the vehicle barge landing, on the southernmost tip of McNeil Island. The project was completed in 2018 and restoration work included removing concrete shoreline armoring, creosote-treated piles, a wood bulkhead, concrete and metal debris, a derelict boat and submarine torpedo nets.

The road crossing at the mouth of the Milewa Creek acts as a dam, impounding 2.5 acres of former tidal marsh and impeding fish passage. Within the impounded pond there are remnants of two barges and other debris. The existing roadway is armored along the shoreline with WWII era torpedo netting, concrete slabs, and other debris. The restoration proposal includes removal of failing culverts, shoreline armor, and re-connection of the marine waters to the stream through a restored open at the estuary mouth.

WDFW and USFWS are discussing creating habitat on the island for federally and state listed streaked horned larks which nest near Gig Harbor and Joint Base Lewis McChord. With some structural enhancement, the grasslands on the island may provide adequate nesting habitat to birds that either naturally migrate to the site or are relocated. Streaked horn lark occupancy surveys and habitat assessments are currently underway.

#### Nisqually

The Nisqually River Estuary historically contained a total area of approximately 15 square kilometers. Habitat of the Nisqually River Estuary has changed substantially compared to historic conditions, primarily by the dikes installed in the early 1900s to convert saltmarsh into pasture. Starting in November 2009 until 2011, the Billy Frank Jr. Nisqually National Wildlife Refuge along with the Nisqually Tribe and Ducks Unlimited and its partners removed five miles of dike surrounding portions of the Nisqually River Estuary. This significant project restored tidal influence to 760 acres of tidelands and estuary habitat, and over 21 miles of tidal slough systems, and re-connected historic floodplains to Puget Sound, increasing potential salt marsh habitat in the southern reach of Puget Sound by 50% (http://nisquallydeltarestoration.org/about.php).

WDFW was a project cooperator and provided Estuary and Salmon Restoration Program (ESRP) funding to assist with amphibian monitoring. These recovery efforts are expected to substantially increase the ecological health of the Nisqually River Estuary and South Puget Sound. The Nisqually River Estuary provides critical habitat to juvenile salmonids, forage fish, and a host of marine fish species.

#### Skokomish

While restoration projects have not been conducted within the Skokomish Unit boundary, the greater estuary area has been the focus of three restoration projects conducted by the Skokomish Tribe and the Mason Conservation District in recent years. In the mid-twentieth century, the Skokomish River delta estuary was converted to agricultural through the construction of dikes, levees, and roads, which effectively removed or severely limited the critical ecological functions provided by estuarian habitats. Further, the addition of roads and improperly sized culverts and bridges eliminated miles of freshwater salmon habitats in the watershed. Between 2007 and 2011, the Skokomish Tribe and Mason Conservation District restored tidal and river hydrology to a 214-acre island by removing 2.4 miles of dikes and levees, roads, and borrow ditches. From 2011 to 2018, an additional 9.8 acres of estuary was restored by filling soil borrow ditches, regrading historic estuary channels, and restoring 2.6 miles of shoreline. The projects also reopened 369 acres of freshwater habitats by permanently removing 10 culverts and replacing 17 with fish passable designs. These and future restoration actions, along with the Skokomish Unit's permanent conservation status are invaluable components of the long-term goals to recover imperiled salmonids in the Hood Canal and Skokomish River.

#### Union River

Lynch Cove (Lower Hood Canal) has long been the site of conservation efforts through acquisition of estuarine lands and habitat restoration efforts. In 2013, full tidal exchange was returned to 32 acres of former salt marsh and tidelands at the mouth of the Union River, completing a joint habitat-restoration project by WDFW and Hood Canal Salmon Enhancement Group. The project was funded by a \$1.6 million USFWS Coastal Wetlands Grant and a \$300,000 matching grant from the Washington State Recreation and Conservation Office's Salmon Recovery Funding Board. This project complements estuarine habitat restoration at Belfair State Park, Klingel Wetlands, and Beards Cove.

The early 20th century dike was breached in two locations with pedestrian bridges spanning the newly created estuary habitat. The excavation within the restored area included restoration to promote salt marsh vegetation and tidal channel networks. As a result of this effort, the Theler Wetland trail system was formed and includes the dike trail and the new setback dike.

The Union River tidelands are important rearing grounds for juvenile salmon as well as a diversity of other fish and wildlife species. Juvenile chum and Chinook salmon depend on estuaries during early marine life for food resources, refuge from predation, and a gradual transition from freshwater to saltwater habitat.

WDFW received a USFWS National Coastal Wetland Conservation pass-through grant (to Hood Canal Salmon

Enhancement Group) for acquisition adjacent to the Union River Unit and restoration work at Theler Wetlands. The restoration work is on the Theler Wetlands trails currently owned by the North Mason School District (NMSD). WDFW is working with NMSD on a transfer of lands to WDFW future stewardship. Once the land is transferred, the planned restoration work would take place on WDFW-managed land. The conceptual design restoration work is to remove a breached dike/trail and replace with a setback dike/trail landward of existing to restore tidal exchange. The HCSEG will be lead for the restoration work in partnership with WDFW.



The Union River estuary. Photo by The Salmon Center.

# Climate Change Approach

## Purpose

The primary purpose of this section is to evaluate the potential impacts of projected changes in climate on the South Puget Sound Wildlife Area and highlight opportunities to mitigate or prepare for those impacts. This section also summarizes work by the wildlife area planning team to review the management objectives (see Goals and Objectives section) and make changes as appropriate to ensure that objectives are robust to future changes.

This work is consistent with the directives of a 2017 WDFW policy titled "Addressing the Risks of Climate Change," which states that WDFW will "manage its operations and assets to better understand, mitigate, and adapt to impacts of climate change."

## Projected climate change impacts

Continued increases in average annual and seasonal Pacific Northwest temperatures are projected because of global warming, as well as increases in extreme heat. Warming is projected to continue throughout the 21st century. For the 2050s relative to 1950-1999, temperature is projected to rise +5.8°F (range: +3.1 to +8.5°F) for a high greenhouse gas scenario (RCP8.5). Much higher warming is possible after mid-century. Lower emissions of greenhouse gases will result in less warming. Warming is projected for all seasons. The warming projected for summer is slightly larger than for other seasons (CIG 2013). Table 11 describes the projected climate summary report for 2010-2039 for Water Resource Inventory 16.

#### Sea level rise

Sea level is rising along much of Washington's coast and is projected to rise at an accelerating rate as the climate continues to warm. Local variations in vertical land movement causes different rates of relative sea level change along the coast and in Puget Sound. Sea level rise can impact the South Sound Wildlife Area by inundation and coastal flooding, wave impacts, saltwater intrusion, and changes in groundwater. Information is now available from the Washington Coastal Resilience Program which will provide additional analysis and estimates of water levels associated with tides, storm surge, and wave run-up and are found online at: (http://wacoastalnetwork.com/chrn/research/sealevel-rise/)

Table 11- Climate summary report (2010-2039) for Water Resource Inventory 16.

Climate Attribute	Value	Change
Average annual temperature	49.7 +/- 0.6 degrees F	+2.2 degrees F
Freeze free days	309.9 +/- 8.8 days	+27.3 days
Annual precipitation	119.4 +/- 3.9 in	+2.1 inches
Growing season length	219.5 +/- 12.1 days	+30.4 days

Source: Climate Impacts Group Tribal Projection Tool 2020 data.

## Species of concern with high vulnerability to climate change

Table 12 shows the Species of Greatest Conservation Need (SGCN) on the South Puget Sound Wildlife Area that were assessed in the WDFW Climate Change Vulnerability Assessment (WDFW 2015) as having a moderate-high vulnerability to climate change, and with high confidence in the data. Note that only SGCN were considered in this assessment, and it does not include climate sensitivities for other species that may be associated with the wildlife area.

Table 12 - Species on South Puget Sound Wildlife Area with moderate-high overall vulnerability\* and high confidence (WDFW 2015) (Wilsey et al. 2019).

Species of Greatest Conservation Need	Vulnerability Rank	Comments	Climatic factors of concern
Barrows golden eye	Moderate - high	Barrow's goldeneye dependence on specific nesting, breeding, and wintering sites significantly increases this species' sensitivity to climate change. Disturbances such as fire could result in nesting tree loss, and changes in water chemistry (e.g., dissolved oxygen, pH) or temperature may lead to declines in food availability (e.g., mussels, aquatic insects, crustaceans, clams, etc.). Diminished snowpack that leads to wetland drying could also impact this species.	<ul> <li>Altered fire regimes</li> <li>Declines in pH and dissolved oxygen</li> <li>Reduced snowpack</li> </ul>
Common loon	Moderate - high	Though limited information is available regarding the sensitivity of common loons to climate change, they may experience some direct sensitivity to climate change through northward contractions of their range with increasing temperatures and altered migration timing. Their sensitivity may be increased by changes to their prey and habitat.	- Increased temperatures - Altered global climate patterns (e.g., El Niño)
Surf scoter	Moderate - high	Duckling surf scoters may exhibit some physiological sensitivity to climate change as local weather conditions can affect survival. However, the overall sensitivity of surf scoters is primarily due to dependencies on specific breeding and foraging habitats that could be affected by climate change. Increases in temperature or sea level as well as changes in water chemistry may alter prey species composition and herring spawning as well as alter subtidal foraging habitats.	<ul> <li>Increased ocean temperature</li> <li>Sea level rise</li> <li>Declines in dissolved oxygen and pH</li> </ul>

Species of Greatest Conservation Need	Vulnerability Rank	Comments	Climatic factors of concern
Hood Canal summer chum	Moderate - high	Chum salmon may be sensitive to lower summer flows during adult migration to spawning areas. Altered freshwater thermal regimes could affect chum salmon by altering their phenology and potentially creating mismatch between arrival in estuaries and the timing of ideal ecological conditions in estuarine habitats. Chum salmon embryos are vulnerable to flood events that can scour redds or bury them in silt. Chum may be vulnerable to altered flow regimes that include increased flood severity.	- Increased water temperatures (freshwater and sea surface) - Increased winter/spring flood events - Lower summer flows
Puget Sound Chinook	Moderate - high	In general, Chinook salmon appear sensitive to warmer water temperatures, low flows, and high flows.  Puget Sound Chinook salmon may be more sensitive to warmer summer temperatures and lower flows, as their spawning migration encounters the warmest part of the watershed in the later summer and early fall. Because Puget Sound Chinook salmon rear in streams for up to one year, they may be vulnerable to heat stress during low flow periods of late summer and fall.	<ul> <li>Increased freshwater temperatures</li> <li>Lower summer flows</li> <li>Increased winter/spring flood events</li> </ul>
Puget Sound steelhead	Moderate - high	In general, steelhead appear sensitive to warmer water temperatures, low flows, and high flows. Warmer water temperatures can affect physiological performance and energy budgets, as well as developmental rates and the timing of key life-cycle transitions (i.e., phenology). Lower stream flows (particularly summer and early fall) can reduce the probability of survival in rearing juveniles. Extreme high flows can reduce the likelihood of egg survival during incubation, and both low and high flows can affect adult migration.  Winter-run steelhead migrate during winter or early spring and spawn immediately. Because they spend more time in freshwater, summer-run populations of steelhead may be more sensitive to changes in flow and temperature regimes across river networks.	- Altered spring runoff timing and amount/ magnitude - Increased water temperatures - Increased flood events and associated sedimentation and scour - Lower summer flows
		The survival of steelhead embryos or recently emerged fry may be sensitive to the timing and magnitude of spring runoff rather than the fall and winter aspects of flow regimes.	

Species of Greatest Conservation Need	Vulnerability Rank	Comments	Climatic factors of concern
Pacific herring	Moderate - high	Pacific herring will be sensitive to climate change through change in their prey availability and the distribution of appropriate spawning habitat. In Washington, herring populations have already shown northward movement for spawning, and these patterns could increase with predicted increases in sea surface temperature. Herring will also be sensitive to potential changes in nearshore and estuarine spawning habitat, such as increased salinity due to sea level rise and saltwater intrusion in estuaries, which could create suboptimal conditions for spawning and larval growth. Additionally, vegetation used by herring as spawning substrate could change with long-term variation in water temperature and acidity.	<ul> <li>Increased ocean temperatures</li> <li>Altered upwelling patterns</li> <li>Changes in salinity</li> <li>Saltwater intrusion in estuarine habitat</li> </ul>
Pacific sand lance	Moderate - high	Though there is limited information regarding the sensitivity of Pacific sand lance to climate change, their sensitivity likely stems from climate-induced changes in their intertidal spawning habitat and changes in prey distribution and abundance. Increasing air and sea surface temperatures could lead to suboptimal sediment temperature and lower oxygen conditions in sediments where sand lance prefer to burrow, forcing sand lance to emerge from the sediment and making them more susceptible to predation. Sand lance tend to return to the same burrowing sediment habitat interannually, so changes in nearshore habitat could limit burrowing and spawning habitat availability. Increasing sea surface temperature could also lead to declines and changes in distribution in zooplankton, limited prey availability for sand lance, and decreased recruitment.	- Increased air and ocean temperatures - Decreased oxygen - Sea level rise - Increased coastal erosion
Surf smelt	Moderate - high	The primary presumed threat to surf smelt because of climate change is a reduction in spawning habitat due to sea level and shoreline armoring. Surf smelt may also experience some physiological sensitivity to climate change since warmer and drier beach conditions have been shown to lead to higher levels of smelt egg mortality. Surf smelt sensitivity will be increased by potential changes in zooplankton prey availability. Additionally, changes in beach habitat due to sea level rise and stronger and increased storms could lead to declines in available spawning area.	<ul> <li>Increased air temperatures</li> <li>Altered upwelling patterns</li> <li>Sea level rise</li> <li>Increased storminess</li> </ul>

Species of Greatest Conservation Need	Vulnerability Rank	Comments	Climatic factors of concern
Cope's giant salamander	Moderate - high	Cope's giant salamanders appear sensitive to temperature and precipitation factors that cause microhabitat desiccation as well as high flow events that degrade aquatic habitat. Elevated temperatures (although one study has shown these salamanders may tolerate a wider temperature range), increased solar radiation, and moisture loss, as well as declines in stream flow that reduce aquatic habitats, will likely negatively affect this species.	<ul><li>Increased temperatures</li><li>Changes in precipitation</li><li>Shifts from snow to rain</li></ul>
Oregon spotted frog	Moderate – high	Very limited information is available regarding the sensitivity of the Oregon spotted frog to climate change. Its main sensitivity is likely to be due to changes in pond and wetland habitat.	<ul><li>Increased temperatures</li><li>Changes in precipitation</li><li>Altered hydrology</li></ul>
Western toad	Moderate - high	Sensitivity of the western toad to climate change is primarily driven by its dependence on intermittent and permanent aquatic habitats that may be lost or degraded due to changes in precipitation and altered hydrology. A significant portion of western toad breeding in western Washington occurs in low-gradient portions of rivers, after the hydrographs have dropped to a level that is unlikely to risk scouring their unattached eggs. Greater, more variable, and episodic rainfall are likely to put these river-breeding populations at risk.	- Changes in precipitation (rain and snow) - Altered hydrology

<sup>\*</sup>Vulnerability to climate change was determined by an evaluation of inherent sensitivity to climatic variables, as well as an assessment of the likelihood of change in key climate variables important for each species. Confidence in each ranking was also assessed, based on the extent and quality of reference material and information.

## Making the goals and objectives of the wildlife area plan climate resilient

South Puget Sound Wildlife Area goals and objectives potentially affected by climate change, or those with a "climate nexus," are listed below (Table 13). Opportunities to build resilience to climate change are summarized for each objective and are also integrated into the final list of objectives available on page 55.

Table 13 - South Puget Sound Wildlife Area objectives with climate nexus.

Objectives with a climate nexus	Opportunities to build resilience					
Goal 1: Maintain or improve the ecological integrity of priority sites.						
Establish an ecological integrity baseline and associated goals for ecological systems of concern/	- Consider adding a metric for climate change, e.g., soil moisture, and compare different habitat types.					
priority systems by 2026.	- Continue collecting plant phenology data. Start a volunteer emergence scheme (monitor changes over time).					
Consistent with guidance from the weed management plan, conduct weed control activities annually.	- Consider monitoring for invasive species expected to increase under climate change. Plan for a possibility of new weeds.					
Restore natural function and processes of aquatic systems on the wildlife area that benefit focal	<ul> <li>Restore natural stream hydrology to reduce vulnerability to projected climate changes</li> </ul>					
species, including maintaining, and encouraging beaver presence where appropriate.	<ul> <li>Identify and restore degraded riparian habitat to shade streams and provide floodwater storage.</li> </ul>					
	<ul> <li>Restore floodplain connections to improve lateral connectivity with streams.</li> </ul>					
Goal 2: Improve ecological integrity of forests while maintaining or improving habitat for wildlife.						
Identify and implement forest health treatments for the wildlife area over the next 10 years.	<ul> <li>Thin dense stands to increase tree vigor and reduce vulnerability to drought and disturbance events.</li> <li>Protect areas with high habitat heterogeneity, including structural diversity and stand-level species and genetic diversity.</li> </ul>					
Goal 3: Achieve species diversity at levels consistent with healthy ecosystems						
Improve nesting habitat for western pond turtles.	- Consider creating more habitat for native plants and consider water availability.					
Maintain or improve pond health for western pond turtles, Oregon spotted frog and other species.	<ul> <li>Restore natural stream hydrology to reduce vulnerability to protected climate changes (Oregon spotted frog).</li> <li>Restore floodplain connections to improve lateral connectivity with streams (Oregon spotted frog).</li> <li>Maintain/improve hydrology to increase connectivity and duration of water on the landscape.</li> <li>Identify and track appropriate metrics, e.g., water temperature, to monitor changes in pond conditions over time.</li> <li>Monitor and manage for aquatic invasive species.</li> </ul>					

Objectives with a climate nexus	Opportunities to build resilience					
Create an additional western pond turtle pond by 2028.	Develop additional western pond turtle ponds with water control structures to manage varying water levels due to climate change.					
Develop a strategy to reintroduce streaked horn lark on McNeil Island by 2026.	Consider creating streaked horn lark nesting habitat within areas on McNeil Island.					
Collaborate with partners to establish protection measures for developing wildlife corridors adjacent to the wildlife area units in Kitsap County.	Collaborate with local governments and stakeholders to seek new opportunities for increased habitat and open space protection.					
Goal 6: Protect and restore estuarine, nearshore, and riparian habitat on the wildlife area for salmonid recovery.						
Collaborate with the Mason Conservation District on restoration activities at RM 6.5 on the Skokomish River by 2024.	Consider future climate in restoration design and implementation – include changes in streamflow, sea level rise, wetlands, and riparian vegetation (Raymond et al. 2018).					
Improve 7 acres of Union River Estuary interconnectivity by 2025.	Consider future climate in restoration design and implementation – include changes in streamflow, sea level rise, wetlands, and riparian vegetation (Raymond et al. 2018).					
Goal 11: Maintain safe, highly functional, and cost-effective administrative facilities and						

# Goal 11: Maintain safe, highly functional, and cost-effective administrative facilities and equipment.

Develop feasibility and design analysis to redesign or replace Nisqually Nature Reach Center by 2027.

A sea level rise analysis should be done in advance of a feasibility study. The building is a learning center for shoreline and nearshore resilience.

# Part IV. References

- Michel, N., T. Bayard, A. Summers, G. Slater, and K. Spragens. 2021. Avian Habitat Suitability Models for Puget Sound Estuary Birds. Prepared for the Puget Sound Ecosystem Monitoring Program, Puget Sound Partnership. Tacoma, WA. (https://pspwa.app.box.com/v/AvianHabModel assessed 22 Dec. 2021).
- Bender, L. C., G. A. Schirato, R. D. Spencer, K. R. McCallister, and B. L. Murphie. 2004a. Survival, cause-specific mortality and harvesting of black-tailed deer in Washington. Journal of Wildlife Management 68(4): 870-878.
- Bender, L. C., J. C. Lewis, and D. P. Anderson. 2004b. Population ecology of Columbian black-tailed deer in urban Vancouver, WA. Northwestern Naturalist 85:53-59.
- Bildfell, R. J., J. W. Mertins, J. A. Mortenson, and D. F. Cottam. 2004. Hair-loss syndrome in black-taileddeer of the Pacific Northwest. Journal of Wildlife Diseases 40:670–681.
- Brown, E. R. 1961. The black-tailed deer of western Washington. Washington State Game Department. Biological Bulletin No. 13.
- Butler, E., and M. Tirhi. 2012. Western Pond Turtle head-starting and reintroduction, South Puget Sound, Pierce County, Washington. Progress report, Washington Department of Fish and Wildlife, Lakewood, WA.
- Climate Impacts Group. 2013. Washington State of the Knowledge Report Climate Change Impacts and Adaptation to Washington State: Technical Summaries for Decision Makers, Climate Change in the Puget Sound. Seattle, WA.
- Ecology. 2016. 305(b) report and 303(d) list of impaired waters. Washington Department of Ecology. Found online at: https://apps.ecology.wa.gov/ApprovedWQA/ApprovedPages/ApprovedSearch.aspx assessed 22 Dec. 2021

- Finlayson, D. 2006. The geomorphology of Puget Sound beaches. Puget Sound Nearshore Partnership Report No. 2006-02. Published by Washington Sea Grant Program, University of Washington, Seattle, Washington. Available at PSNERP technical reports.
- Franklin, Jerry F, Dyrness, C.T. 1973. Natural Vegetation of Oregon and Washington. Gen. Tech. Rep. PNW-GTR-008. Portland, OR Department of Agriculture, Forest Service, Pacific Northwest Research Station. 427 pp.
- Hallock, Lisa. 2013. Draft State of Washington Oregon Spotted Frog Recovery Plan. Washington Department of Fish and Wildlife, Olympia. 93 +v pp.
- Hallock, L. A., A. McMillan, and G. J. Wiles. 2017. Periodic status review for the Western Pond Turtle in Washington. Washington Department of Fish and Wildlife, Olympia, WA. 19+v pp.
- Hays, D. W., K. R. McAllister, S. A. Richardson, and D. W. Stinson. 1999. Washington state recovery plan for the western pond turtle. Wash. Dept. Fish and Wild., Olympia. 66 pp.
- Hays, D. W., and R. Milner. 2003. Purple martin. Pages 31-1 31-4 in E. Larsen, J. M. Azerrad, N. Nordstrom, editors. Management Recommendations for Washington's Priority Species, Volume IV: Birds. Washington Department of Fish and Wildlife, Olympia, WA, USA.
- Jeffries, S. J., P. J. Gearin, H. R. Huber, D. L. Saul, and D. A. Pruett. 2000. Atlas of Seal and Seal Lion Haulout Sites in Washington. Washington Department of Fish and Wildlife, Wildlife Science Division. Olympia, WA. 150pp.
- Kitsap Public Utility District. 1997. Kitsap County Initial Basin Assessment. Technical Report No. 97-04. (https://www.kpud.org/downloads/kc\_init-basinassmnt.pdf assessed 22 Dec. 2021) 155pp

- McCoy, R. H., S. L. Murphie, M. Szykman-Gunther, and B. L. Murphie. 2014. Influence of hair loss syndrome on black-tailed deer fawn survival. The Journal of Wildlife Management 78(7):1177-1188.
- McCorquodale, S. M. 1999. Movements, survival, and mortality of black-tailed deer in the Klickitat Basin of Washington. Journal of Wildlife Management 63:861-871.
- Mumford, T. F. 2007. Kelp and Eelgrass in Puget Sound. Puget Sound Nearshore Partnership Report No. 2007-05. Published by Seattle District, U.S. Army Corps of Engineers, Seattle, WA.
- Murphie, S. L. 2010. Effect of hair loss syndrome on survival, behavior, and habitat-selection of black-tailed deer fawns. Thesis, Humboldt State University, Arcata, CA, USA.
- Nelson, J., D. Cottam, E. W. Holman, D. J. Lancaster, S. McCorquodale, D. K. Person. 2008. Habitat guidelines for black-tailed deer: coastal rainforest ecoregion. Mule Deer Working Group, Western Association of Fish and Wildlife Agencies.
- Nisqually Indian Tribe. 2003. Nisqually Watershed Management Plan WRIA 11, # 03-06-030. Washington Department of Ecology, Olympia, WA. 165pp
  - Raymond, C., Conway-Cranos, L., Morgan, H., Faghin, N., Spilsbury Pucci, D., Krienitz, J., Miller, I., Grossman, E. and Mauger, G. 2018. Sea level rise considerations for nearshore restoration projects in Puget Sound. A report prepared for the Washington Coastal Resilience Project (https://cig.uw.edu/publications/sea-level-rise-considerations-for-nearshore-restoration-projects-in-puget-sound/assessed 22 Dec. 2021)

- Rice, C. 2012. Forest management and black-tailed deer reproduction: preliminary analysis, 2009-2011. Wildlife Program, Washington Department of Fish and Wildlife, Olympia, WA, USA.
- Ulappa, A. 2015. Using foraging dynamics to answer landscape management questions: the nutritional ecology of black-tailed deer. Dissertation, Washington State University, Pullman, WA, USA.
- Washington Department of Fish and Wildlife. 2006. South Puget Sound Wildlife Area Management Plan. Washington Department of Fish and Wildlife, Olympia, WA 66 pp
- Washington Department of Fish and Wildlife. 2008. Priority Habitat and Species List. Olympia, Washington. 292pp.
- Washington Department of Fish and Wildlife. 2015. Washington's State Wildlife Action Plan: 2015 Update. Washington Department of Fish and Wildlife, Olympia, Washington.
- Washington Department of Fish and Wildlife. 2015. 2015 – 2021 Game Management Plan. Wildlife Program, WDFW, Olympia, WA, USA.
- Wilsey, C., B. Bateman, L. Taylor, J. X. Wu, G. LeBaron, R. Shepherd, C. Koseff, S Friedman, R. Stone. 2019. Survival by Degrees: 389 Bird Species on the Brink. National Audubon Society: New York (https://nasnational-prod.s3.amazonaws.com/climatereport-2019-english-lowres.pdf assessed 22 Dec. 2021).

# **Appendices**

- A. Species and habitat information
- B. Weed management plan
- C. Fire response information
- D. Public response summary
- E. Research and other studies

# Appendix A. Species and habitat information

Table 14 - Species of Greatest Conservation Need (SGCN) relationship with Ecological Systems of Concern for South Puget Sound Wildlife Area.

X Bold indicates SGCN species that are closely associated with the ecological system. Small "x" for SGCN generally associated with the ecological system.

SGCN Relationship with Ecological Systems of Concern for the South Puget Sound WLA	North Pacific Dry Douglas-fir Forest and Woodland	North Pacific Hardwood-conifer Swamp	North Pacific Lowland Riparian Forest and Shrubland	North Pacific Oak Woodland	Temperate Pacific Freshwater Emergent Marsh	Temperate Pacific Tidal Salt and Brackish Marsh
Bald eagle	Х	Х	Х	Х	Х	Х
Barrow's goldeneye		Х			Х	х
Brown pelican						х
Cinnamon teal					X	
Common loon						х
Harlequin duck		Х			Х	х
Marbled godwit						х
Marbled murrelet	х	Х	Х			
Peregrine falcon	х		Х		X	х
Purple martin					Х	х
Red-necked grebe						х
Sandhill crane					Х	
Short-eared owl					Х	
Slender-billed white breasted nuthatch	x		Х	X		
Western bluebird	х		Х	Х		
Western high Arctic brant						х
Western screech owl	Х	Х		Х		
Fisher	х	Х	Х			
Hoary bat	х	Х	Х	Х	Х	
Keen's myotis	Х	Х	Х	Х	Х	
Silver haired bat	Х	Х	Х	Х	Х	
Townsend's big-eared bat	Х	Х	Х	Х	Х	
Western gray squirrel	Х		Х	X		
Western spotted skunk	Х	Х	Х			
Western pond turtle				X	X	

SGCN Relationship with Ecological Systems of Concern for the South Puget Sound WLA	North Pacific Dry Douglas-fir Forest and Woodland	North Pacific Hardwood-conifer Swamp	North Pacific Lowland Riparian Forest and Shrubland	North Pacific Oak Woodland	Temperate Pacific Freshwater Emergent Marsh	Temperate Pacific Tidal Salt and Brackish Marsh
Cope's giant salamander			Х			
Olympic torrent salamander			Х			
Oregon spotted frog		X	X	Х	X	
Van Dyke's salamander			Х			
Hoary elfin	X					
Mardon skipper				Х		
Propertius duskywing				X		
Puget Sound fritillary	X			X		
Taylor's checkerspot butterfly	X		X	X		Х
Valley silverspot butterfly	X		Х	X		Х

## Appendix B. Weed management plan

#### Weed control goals at the South Puget Sound Wildlife Area

The goals of weed control on Department lands within the South Puget Sound Wildlife Area, which is composed of the Big Beef Creek, Nisqually, Skokomish, South Puget Sound, Stavis Creek, Lake Koeneman, Union River, and McNeil Island units, are to maintain or improve the habitat for fish and wildlife, meet legal obligations, and protect adjacent private lands. High quality habitats are vital for the many aquatic and terrestrial species. A great deal of federal and state listed species can be found on the South Puget Sound Wildlife Area Units utilizing the varied habitats.

WDFW uses Integrated Pest (i.e., weed) Management (IPM), which is defined in RCW 17.15.010 as "a coordinated decision-making and action process that uses the most appropriate pest control methods and strategy in an environmentally and economically sound manner to meet agency programmatic pest management objectives."

In the South Puget Sound Wildlife Area, WDFW's weed management objectives are:

A. Shoreline, riparian, and aquatic: Riparian and freshwater aquatic habitat is present on all South Puget Sound Wildlife Area units. Shoreline and saltwater aquatic habitat can be found at Nisqually, Skokomish, Union River, and McNeil Island units. Complete noxious weed inventories and annual surveys of the aquatic, riparian, and wetland habitats are needed at all units. Aquatic and riparian weed species are present and require treatment, but the extent of the infestations is truly unknown. Each of the lakes, wetlands, and streams need detailed inventories and surveys conducted. Similarly, is the case for the tidelands, mudflats, and estuaries where saltwater is present. South Puget Sound, McNeil Island, and Union River units should be a primary area of focus. One known infestation of Phragmites is located on McNeil Island Unit and requires control promptly. Poison hemlock, Scotch broom, English ivy, reed canary grass, Himalayan blackberry, and Japanese knotweed are present at these units.

Maintaining breeding habitat at the South Puget Sound Unit for western pond turtle and Oregon spotted frog by annually mowing and brush cutting a 4-acre area to increase sunlight to ponds and maintain access to both nesting and breeding locations. If necessary, aquatic control herbicides can possibly be utilized. Before any weed treatment activity, surveys for listed species should be conducted to determine occupancy of the treatment site. If noxious weeds are outside of occupied Oregon spotted frog locations, herbicides can be used. If within occupied Oregon spotted frog areas, approvals will need to be obtained before any aquatic herbicides are sprayed.

The less accessible islands and deltas on wildlife area units need regular, but slightly less frequent weed inventories and surveys. It is critical to identify and control invasive species before they consume the unique and often limited habitat. These less visited sites receive reduced attention and could become easier for an invasive weed situation to get out of control. Special focus in this regard needs to be directed to McNeil Island (Gertrude and Pit Islands), Big Beef Creek- Morgan's Marsh Tract, Skokomish, Union River, and Nisqually units.

B. Forests: Hardwood forests that contain Oregon ash, alder, madrone, and many other species are prevalent within the South Puget Sound Wildlife Area. Similar is the case for conifer forest and mix conifer/hardwood forests. In each forest type reed canary grass, blue bindweed, English ivy, Himalayan blackberry, and English holly are invasive species that compete with and exclude native understory vegetation. These weeds displace native species and shade out a wide variety of native canopy and understory species. Reed canary grass is the dominant understory species in many areas. Blue bindweed contributes to the toppling of riparian deciduous trees due to added weight during storms. Currently these species are generally minor components of the understory with the exceptions of the McNeil Island Unit where there are larger individual colonies throughout the island. They all should be controlled as soon as possible to avoid greater challenges later. Control of these species would be a good activity for volunteers on some of the units.

C. Puget prairies and oak woodlands: Remnant high quality prairie and oak woodlands are essential for several pollinators and birds. Presently five acres on the 72-acre South Puget Sound Unit are either mowed or sprayed each year to protect and enhance habitat to maintain the low-growing prairie structure as well as reduce fuel loads in the oak understory. South Puget Sound Unit has remnant prairie soils and should receive increased treatments to enhance prairie vegetation in the future. Scotch broom is the most prevalent and problematic broadleaf weed to control on this upland site. Up to five additional acres should be treated per year with broadleaf applications of herbicide where prudent. Other broadleaf weeds of concern include hairy cats-ear, ox-eye daisy, tansy ragwort, common tansy, common groundsel, sulfur cinquefoil. Hairy cats-ear and ox-eye daisy are widespread on this prairie site and containment needs to be tied into a suite of restoration practices. Tansey ragwort and common groundsel should be monitored annually and hand-pulled where they occur sparsely.

Several legacy oaks and young oak seedings are found throughout this unit. Himalayan blackberry, Scotch broom, common hawthorn, English ivy, and spurge laurel are significant threats to oak regeneration within the present oak savannah habitat. All these invasive species compete with and exclude young, slow-growing oaks within the understory. Conifer encroachment also outcompetes oaks and should be monitored or removed where feasible. Efforts need to be made to cut back and spray where oaks occur, while also avoiding damage to seedling and saplings. An attainable goal for management on this unit would be to treat 1-2 acres per year treated for oak management.

Furthermore, spurge laurel and tansy that occur on the South Puget Sound Unit, more monitoring is needed to understand the extent of its coverage in addition to continuing annual treatments. With more information about the extent of the infestation, IPM can be put into place more readily. Mechanical control measures should be the first to be explored in most cases.

D. Parking areas, roads, and trails: Survey all unit parking areas and roads a minimum of twice per year and treat weeds located when prudent. Besides general weeds, problematic species such as tansy ragwort, Scotch broom, and Canada thistle pose a risk of spreading to new areas if not treated and controlled. It is estimated that 3-5 acres require annual maintenance at most units and will be necessary to address these invasive species around parking areas and along both roads and trails. Japanese knotweed has been known to occur occasionally near the parking areas at Union River Unit and will be treated or removed on sight. Himalayan blackberry is an issue at several sites and is most prevalent at the South Puget Sound Unit and McNeil Island Unit along roadways. Those units with Himalayan blackberry should be cut back on a biannual basis and is estimated that 1-5 acres require annual maintenance.

### Weed species of concern on South Puget Sound Wildlife Area

Weed species of concern on the South Puget Sound Wildlife Area include but are not limited to:

Himalayan blackberry (Rubus armeniacus), English Ivy (Hedera helix), poison hemlock (Conium maculatum), Canada thistle (Cirsium arvense), English Holly (Ilex aquifolium), common groundsel (Senecio vulgaris), ox-eye daisy (Leucanthemum vulgare), Scotch broom (Cytisus scoparius), reed canary grass (Phalaris arundinacea), sulfur cinquefoil (Potentilla recta), tall oatgrass (Arrhenatherum elatius), tansy ragwort (Jacobaea vulgaris), rat-tail fescue (Vulpia myuros), bull thistle (Cirsium vulgare), common St. John's wort (Hypericum perforatum), common tansy (Tanacetum Vulgare), English hawthorn (Crataegus Monogyna), English ivy (Hedera Hibernica), field bindweed (Convolvulus arvensis), Japanese knotweed (Reynoutria japonica), Herb Robert (Geranium robertianum), and phragmites (Phragmites australis).

Weeds occurring in the wildlife area and on associated units are listed in Table 15. The table also describes the weed's classification, an estimate of the acreage affected by the weed, how many acres were treated, the relative density of

infestation, the general trend the weed infestation has been exhibiting, the control objective for the weed and finally, which wildlife units have the weed present.

Detailed descriptions and natural history information for each of the above state-listed weed species listed above can be found at the Washington State Noxious Weed Control Board website <a href="http://www.nwcb.wa.gov/search.asp">http://www.nwcb.wa.gov/search.asp</a>. Information on other species contained in the list can be found at the University of California's IPM website: <a href="http://www.ipm.ucdavis.edu/PMG/weeds">http://www.ipm.ucdavis.edu/PMG/weeds</a> intro.html.

Weed management information for individual weed species can be found at the PNW Weed Management Handbook online at: http://pnwhandbooks.org/weed/control-problem-weeds.

Table 15 - South Puget Sound Wildlife Area weed table including weed class and unit locations within the wildlife area.

Weed Species	Noxious Weed Region 2 Class	2020 Estimated Affected Acres	2020 Treated Acres	Annual Trend	Control Objective	Wildlife Area Unit Weed Distribution
Himalayan Blackberry	С	unknown	1	increasing	control	All
Canada thistle	С	unknown	0	increasing	control	South Puget Sound, Big Beef Creek, McNeil Island
English ivy	С	unknown	1	increasing	control	South Puget Sound, Nisqually, McNeil Island, Union River
Poison hemlock	B-Designate	unknown	1	decreasing	control	South Puget Sound
Scotch broom	С	unknown	30	decreasing	control	South Puget Sound, McNeil Island, Big Beef Creek
Tansy ragwort	В	unknown	3	decreasing	control	South Puget Sound, McNeil Island, Big Beef Creek
Japanese knotweed	В	unknown	0	increasing	control	South Puget Sound, McNeil Island, Skokomish
Phragmites	В	<1	0	increasing	control	McNeil Island
English Holly	С	unknown	0	increasing	control	All

B-Designates area required to be controlled

### Appendix C. Fire response information

Agency	Units Covered	Contact number
Central Kitsap Fire and Rescue District	Big Beef and Stavis Creek	360-447-3550
Belfair Fire District	Union River	360-275-6711
South Kitsap Fire and Rescue District	Lake Koeneman	360-871-2411
Skokomish Valley Fire District	Skokomish	360-427-7426
Lacey Fire District #3	Nisqually	360-491-2410
Lakewood Fire District #2	South Puget Sound	253-582-4600
McNeil Island Fire Department	McNeil Island	253-512-6520
Department of Natural Resources, South Puget Sound Region	All	360-825-1631

#### Department of Fish and Wildlife Contacts

Contact	Phone Number
Darric Lowery, Wildlife Area Manager	360-701-5145
Brian Calkins, Region 6 Wildlife Program Manager	360-742-4561

### Fire district information / Washington Department of Natural Resources

Nearly all the South Puget Sound Wildlife Area Units fall into seven different fire protection districts, but all are within jurisdiction of the Department of Natural Resources' South Puget Sound Region (Figure 13). The Big Beef and Stavis Creek units are in the Central Kitsap Fire and Rescue District. The Union River unit is in the Belfair Fire District. Lake Koeneman is in the South Kitsap Fire and Rescue District. Skokomish Valley Fire District responds to fire issues where the Skokomish unit resides. Likewise, is the case for the Lacey Fire District #3 for the Nisqually unit. The South Puget Sound Unit is in Lakewood's Fire District #2 area. The McNeil Island has its own fire department, McNeil Island Fire Department, and it addresses issue on the McNeil Island Unit. When a wildlife fire is reported, the fire districts are usually the first to respond because most people call 911, and fire districts are often the closest resource. When a fire occurs within a fire district, county resources will engage in suppression efforts primarily. If additional resources are needed, the county resources will bring in WDNR fire resources to help address the situation. Fire district personnel are well trained in structural fires and further training in wildland fire suppression through WDNR. The WDNR has the primary protection responsibility for state and private forest land and takes the lead on wildland fire suppression efforts. Both organizations have fire engines and other resources to suppress wildland fires.

Fire Protection and Response South Puget Sound Wildlife Area Fire Protection Districts Associated With a Wildlife Area Unit Big Beef Creek CENTRAL KITSAP FIRE AND RESCUE South Puget Sound LAKEWOOD FD 2 Stavis Creek CENTRAL KITSAP FIRE AND RESCUE SKOKOMISH VALLEY Lake Koeneman SOUTH KITSAP FIRE AND RESCUE Union River BELFAIR Billy Frank Jr. Nisqually National Wildlife Refuge LACEY FIRE DISTRICT 3 McNeil Island McNEIL ISLAND FIRE DEPART

Figure 13 - Fire District Map for the South Puget Sound Wildlife Area.

Miles

4/27/2021

## Appendix D. Public response summary

Comment

Table 16 - WDFW Response to public comments received during public review of the South Puget Sound Wildlife Area Management Plan draft under the State Environmental Policy Act (SEPA) – DNS 21-049 from Sept. 14, 2021 until Oct. 14, 2021.

**WDFW** Response

#### The WDFW mission is "to preserve, protect and perpetuate The WDFW Recreation Strategy is expected to be available the state's fish and wildlife species, while also providing for public review in November 2021. The document is sustainable recreational opportunities that are compatible written at a higher level, and recreation plans will be with fish and wildlife stewardship." This is about balancing developed for each wildlife area in the future. Much of the work will be done during the implementation phase of the the recreational use of wildlife areas with ecological impacts and setting limits on acceptable change. However, plan. A pilot recreation planning process is starting in 2022 the Recreation section of this plan only lists opportunities at the Methow Wildlife Area. and does not mention what types and levels of recreation WDFW will develop and implement a recreation planning are sustainable or compatible with wildlife. The exception is module for integration into the existing ongoing wildlife the lone mention of pet-wildlife conflicts. area management planning process. The recreation planning module will include spatial analysis to determine The sensitive habitats and species will need more protection and some types of recreation will have to be the suitability of recreation uses by season in specific removed from these areas and be relocated on other less wildlife area units and help ensure that recreation uses sensitive areas. I have been told that the specifics of this support wildlife area plans and other management goals issue are being delayed until the Statewide Recreation and objectives. Plan is finished. I hope that the statewide recreation plan One of the new goals in the strategy is to accommodate includes a summary of the latest research about impacts outdoor recreation where it is compatible with conservation of recreation on wildlife. Each wildlife area unit should be goals and other management priorities. There is a section evaluated for impacts from recreation and then remedial on recreation impacts included in the introduction of the strategies should be implemented. plan. In the past few years, other issues like grazing and target shooting on WDFW lands were addressed separately and special rules were approved by the Fish and Wildlife Commission. I commented on those rules at that time. Most wildlife areas are open to dispersed target shooting according to the new rules. However, each wildlife area unit needs to be evaluated for closure areas that may be needed on a seasonal or year-round basis to protect sensitive wildlife during vulnerable periods of their life cycle. E. Rodrick, Black Hills Audubon I'm glad to see the section on local land use zoning and 2. Through Habitat Program representatives, WDFW will threats from surrounding land uses was added. Copies of ensure local jurisdictions in the South Puget Sound Wildlife the wildlife area plans should be sent to local jurisdictions Area are both aware and have access to the wildlife area with a request to notify Wildlife Area Managers when large plan. Additional language was added to tasks under developments or rezones may impact the wildlife areas. Objective 3J. The section on Habitat Connectivity does emphasize that acquisition of additional lands may be needed to buffer the wildlife areas from development and to connect existing conservation lands. E. Rodrick, Black Hills Audubon

area.

E. Rodrick, Black Hills Audubon

The Stewardship and Volunteer Opportunities table is a

how they might assist with management activities.

valued addition to the plans so local organizations can see

Thank you for your support on this item. We are hopeful

it will be beneficial for the community and for the wildlife

Con	nment	WDFW Response
4.	Listing research and other studies indicates that WDFW is trying to use a science-based approach to management including monitoring and adaptive management. The success of this approach is inevitably tied to adequacy of funding. The Goals, Objectives, and Tasks section will allow prioritization of tasks when funds are limited.  E. Rodrick, Black Hills Audubon	We appreciate your perspectives in the Goals and Objectives section for the reasons you mentioned.
5.	Skokomish Unit - The Wildlife Area Planning Framework (2021) states that planners attempt to coordinate with local Native American tribes on cultural resources early in the planning process but there is little mention of the outcome of such efforts. There is no mention of coordination with the Skokomish Tribe on management that occurs directly adjacent to their reservation. This is a significant omission. E. Rodrick, Black Hills Audubon	WDFW sent letters to nine tribes at the onset of the South Puget Sound Wildlife Area Planning process and prior to the SEPA review in July 2021. We did not receive any comments from the tribes on the draft plan. WDFW conducts a great deal of coordination with the Skokomish Tribe in the management of both lands and shared resources. WDFW will improve coordination as it relates to adjacent landownership in the South Puget Sound Wildlife Area.
6.	The plan states that "Lake Koeneman is one of the few protected and relatively undisturbed natural lakes in the vicinity and is part of the headwaters of the Rocky Creek watershed, which is relatively intact." The lake is stocked annually with trout. To improve ecological integrity, WDFW should discontinue the trout stocking and remove warm water fish. Very few lowland lakes are not stocked for fishing and at least a few should be managed for naturally-occurring species and ecological functions.  E. Rodrick, Black Hills Audubon	Thank you for taking the time to comment on Lake Koeneman. In carrying out our mission statement of preserving and protecting fish and wildlife resources, while providing recreational opportunity, WDFW is constantly balancing conservation with activities such as fishing. While we respect your perspective concerning the value of fishless waters, there is no way to remove the warmwater fish from Lake Koeneman without impacting other species.  Since WDFW received its in-holding from the UW School of Fisheries, Lake Koeneman has a long history as a sport fishery for trout and warmwater species. As development has dramatically reduced public access to other lakes, Koeneman has become increasingly important in providing a quality fishery with shore access in a natural setting. WDFW currently stocks relatively low numbers of rainbow trout which are quickly fished out, thereby spending short periods of time in the lake. We consider this modest stocking program a relatively low impact to the aquatic community, while providing a unique recreational opportunity.
7.	Goal 1. Obj D. Add new task – Discontinue stocking trout at Lake Koeneman. E. Rodrick, Black Hills Audubon	See comment #6
8.	Goal 3. Add new objective. In units with ecological systems of concern, conduct rare plant surveys and work with the WDNR Natural Heritage Program to protect the habitat. E. Rodrick, Black Hills Audubon	Your recommendation is warranted and will be added to the Goals and Objectives section. A task was added to objective 4C - "Conduct a wetland inventory on the wildlife area by 2025 and prioritize waterfowl management". This task will address some of the survey needs related to ecological systems of concern. Eelgrass surveys are being conducted on the Nisqually Unit in collaboration with WDNR and local education organizations.
9.	Goal 7 is about providing recreation opportunities in the wildlife area. A new Goal is needed to reduce recreation impacts in sensitive areas. WDFW needs to evaluate impacts and specify which types of recreation in which areas need to be monitored. Then reduce or remove recreation and restore habitat as needed.  E. Rodrick, Black Hills Audubon	During the implementation of the Recreation Strategy, each wildlife area will develop a recreation plan which will identify sensitive areas that need protection from certain recreation activities.

Con	nment	WDFW Response
10.	Table 12 lists one bird species of greatest conservation need, the surf scoter, that has moderate-high vulnerability to climate change based on a 2015 assessment.	Table 12 now includes both Barrow's goldeneye and common loon, species likely to occur near the wildlife area units.
	A more recent 2019 study (Wilsey et al.) shows three more SGCN bird species: Barrow's goldeneye, cinnamon teal, and common loon, that have moderate-high vulnerability to climate change. I suggest adding these species to Table 12.	Third paragraph reference added to task in 4B. mid-winter waterfowl surveys.
	Another new reference (Michel et al. 2021) may be useful to habitat managers. It includes avian-habitat suitability models for 5 estuary-associated species and can be used to explore suitability for estuary birds now or under future conditions in Puget Sound.	
	E. Rodrick, Black Hills Audubon	
11.	We appreciate the results of the work that the authors have put into this draft of the Washington Department of Fish and Wildlife (WDFW) South Puget Sound Wildlife Area Management Plan (WAMP). The diversity of plant and animal species, as well as the habitats, of this area may be one of the most complex in the state, and the fact that you've addressed them indicates to us the very good start on the plan that you and the advisory committee members, have made.	Thank you for the recognition and support.
	Wildlife Diversity Advisory Council	
12.	What new or more land units, specifically, would the WDFW want in order to do an even better job with this management area? An understanding of the "wants" could add more context to associated tasks related to goals. Wildlife Diversity Advisory Council	A section on future land acquisitions was added to Wildlife Area Management and Planning section of the plan. The projects listed have been through the internal land acquisition and public review process. The agency does not publicize lands we may want in the future until they have completed the internal review / public review process. All lands purchased are with willing landowners.
13.	Page 68 – Item 7c – Under tasks, add "Create checklist to include birds, mammals, and native plants found within each site." This would enhance the public awareness of the diversity of the wildlife found in this WAMP. Wildlife Diversity Advisory Council	A task was added to Objective 7C. to include this activity - Increase public awareness of wildlife viewing opportunities by 2025.
14.	Page 69 – Item 7e – Under WDFW Lead – Change to read "Wildlife area Manager/WDFW Outreach Coordinator." The WDFW has a dedicated outreach position and the Wildlife area Manager could easily use this asset for this work. Wildlife Diversity Advisory Council	Revision completed.
15.	Several Latin genus or species designations are outdated in Table 8 and the updates shown below:	Revisions completed.
	Page 83 – Band-tailed Pigeon – change "Columba" to "Patagioenas"	
	Page 83 – Black Scoter – change "nigra" to "americana"	
	Page 83 – Caspian Tern – change "Sterna" to "Hydroprogne"	
	Page 85 – White-winged Scoter – change "fusca" to "deglandi"	
	Page 86 – Hoary bat – change "Lasiurus" to "Aeorestes"	

Con	nment	WDFW Response
16.	Page 106 – When is the MOU anticipated to be in place? The date would enhance an expectation of signing. Wildlife Diversity Advisory Council	WDFW will proceed with updates to the existing deed and the timeline is – TBD subject to state and federal processes.
17.	Page 109 – Last paragraph above "Nisqually" – concerning Streaked Horned Larks – "are discussing" This should be rewritten to reflect current status of "discussion." " are discussing" leads me to believe something is actively taking place NOW. What is the status?	Streaked horned larks have and will continue to be surveyed on McNeil Island. Additional discussions are occurring about McNeil Island's benefit to the SHL species conversation and recovery.
	Wildlife Diversity Advisory Council	
18.	Page 117 – Table 13, Goal 1 (undesignated column at right)  – "Start a volunteer emergence scheme" should add at least a year. For example: "Start a volunteer emergence scheme by 2024."  Wildlife Diversity Advisory Council	Your recommendation will be considered.
19.	Eleven instances of the term "and/or" within the document (pages 45/63/64/69/72 – 2 instances/73/115/116/117/127). Review all uses of this term for logical sense. Further specific comments are shown below.	Revision completed.
	Page 63 – The table has many "and/or" usages and should be cleaned up to indicate whether it is "and" or "or." What is really meant?	
	Page 64 – Goal 2 – Change "while maintaining and/ or improving habitat" to "while maintaining or improving habitat"	
	Page 117 – Goal 2 – "Improve ecologicalmaintaining and/or improving" should read "Improve ecological maintaining or improving" Goals shouldn't be ambiguous: Which is it – "and" or "or"?	
	Page 127 – Second paragraph – "control objective and/ or strategy" It appears that all control items in Table 15 are objectives, thus the second paragraph should read "control objectives" Delete "and/or strategy." Strategies lead to objectives, but only the objective "control" is shown.	
	Wildlife Diversity Advisory Council	
20.	Page 23 – last line of first paragraph	Revision completed.
	"This change was made to improve general management and increase conservation actions this unique property."	
	Change to read: "This change was made to improve general management and increase conservation actions <u>for</u> this unique property."	
	Wildlife Diversity Advisory Council	

Con	nment	WDFW Response
21.	Page 45 – Last paragraph, last line above Table 1 – Change "assessed for repairs, removal, and replacement" to read "assessed for repairs, removal, or replacement" or " assessed for repairs or removal and replacement."  Wildlife Diversity Advisory Council	Revision completed.
22.	Page 63 – Table starting on this page has no title	Revision completed.
	Wildlife Diversity Advisory Council	·
23.	Page 65 – Item I – 3rd and 5th columns: change to "streaked horned lark" Wildlife Diversity Advisory Council	Revision completed.
24.	Page 76 – Change glacial retreat number to read "13000- 16000 years ago" vs. "13-16000 years ago." Wildlife Diversity Advisory Council	Revision completed.
25.	Page 76 – Change sea stabilization number to "5000-6000" vs. "5-6000."	Revision completed.
	Wildlife Diversity Advisory Council	
26.	Page 77 – First line under "Climate" – Change "regions" to "region's" or better yet, "climate in the region."	Revision completed.
	Wildlife Diversity Advisory Council	
27.	Page 86 – Change "Steller's sea lion" to "Steller sea lion." Wildlife Diversity Advisory Council	Revision completed.
28.	Page 99 – Under "Nisqually" – Change "Joint Base Lewis and McCord" to "Joint Base Lewis McChord" The name of the base does not include "and" and "McCord" is "McChord."  Page 101 – Under "South Puget Sound Wildlife Unit" –	Revision completed.
	Change "Joint Base Lewis and McChord" to "Joint Base Lewis McChord."	
	Wildlife Diversity Advisory Council	
29.	Page 109 – Second to last paragraph, 1st sentence: "impending" should probably be "impeding."	Revision completed.
	Wildlife Diversity Advisory Council	
30.	Page 123 – Table 14 – Consider slanting the table headings to enable better readability.	Revision completed.
	Wildlife Diversity Advisory Council	
31.	Page 123 – Table 14 – Change "Sandhill Craine" to "Sandhill Crane"	Revision completed.
	Wildlife Diversity Advisory Council	
32.	Page 127 – Table 15 – change column headed "Control Objective/Strategy" to "Control Objective." (See statement regarding this under "Usage" above.	Revision completed.
	Wildlife Diversity Advisory Council	

# Appendix E. Research and other studies

Table 17 - Summary of Research activities conducted on the South Puget Sound Wildlife Area.

Researcher	Year	Title	Description
Big Beef Creek - Re	esearch		
Clayton Kinsel and Joseph Anderson, WDFW	2004- present	Hood Canal Intensively Monitored Watershed (IMW) project- fish population monitoring	Assess fish population response to habitat restoration activities. Fish monitoring activities include adult and juvenile salmon trapping at the weir, spawning ground surveys and summer parr population surveys throughout Big Beef and adjacent watersheds.
Clayton Kinsel and Joseph Anderson, WDFW	1978 - present	Big Beef Creek coho monitoring	Estimate coho smolt abundance and apply coded wire tags to Big Beef Creek wild coho smolts.  Tagged fish are then harvested in fisheries and detected upon return to the Big Beef weir as adults.  Tag recaptures enable estimation of marine survival and harvest rates, metrics that are important for fishery management, forecasting adult returns and monitoring long-term trends in the population.
Barry Berejikian, NOAA Fisheries and Clayton Kinsel, WDFW	2006 - present	Hood Canal steelhead project	Assess population response to conservation steelhead hatchery; Big Beef is a reference stream in which no hatchery-origin steelhead were released.
Various external collaborators, including NOAA Fisheries, Simon Fraser University, and the University of Washington Clayton Kinsel and Joseph Anderson, WDFW	Ongoing	Various	Over the years, the long-term monitoring project and facilities at Big Beef Creek have permitted collaborations with researchers investigating juvenile coho ecology, climate change impacts, steelhead early marine survival, cutthroat marine movement patterns, cutthroat/rainbow trout hybridization, and spawning behavior, among other topics.

Researcher	Year	Title	Description
Marine Mammal Re	esearch - McN	eil Island	
WDFW, NOAA Marine Mammal Laboratory	California and Steller sea	Population assessment of California and Steller sea lions, Pacific harbor seals,	<ul><li>Estimate annual and seasonal population abundance and trends.</li><li>Determine if pinniped population trends are</li></ul>
		Northern elephant seals and Guadalupe fur seals along	different among populations or regions.
		the U.S. West Coast.	<ul> <li>Document shifts in breeding or migratory range distributions of all pinnipeds.</li> </ul>
			<ul> <li>Identify environmental or anthropogenic drivers of changes in abundance or distribution of all pinnipeds.</li> </ul>
WDFW, NOAA Marine Mammal Laboratory	Ongoing	Population health assessment of California and Steller sea lions, Pacific	- Identify and monitor natural sources of mortality or health impairment including diseases, predation, biotoxins, and malnutrition.
	harbor seals, northern elephant seals and Guadalupe fur seals along the U.S. West Coast.	<ul> <li>Identify and monitor anthropogenic sources of mortality or health impairment such as entanglement in debris (gillnet, packing bands, etc.), exposure to contaminants, and antimicrobial resistance.</li> </ul>	
			<ul> <li>Determine if exposure and response to health threats differs among populations or regions.</li> </ul>
		<ul> <li>Examine relationships between environmental variability and exposure and susceptibility to natural and anthropogenic sources of health threats.</li> </ul>	
			<ul> <li>These data are used to provide baseline and long-term time series of health measures on wild populations as well as identify emerging diseases that could be a threat to marine mammal or human health.</li> </ul>
WDFW, NOAA Marine Mammal	Ongoing, decreased since 2011 due to funding  Demographic assessment of Pacific harbor seals at U.S. West Coast breeding colonies.		<ul> <li>Estimate survival and natality of the South Puget Sound stock of Pacific harbor seals.</li> </ul>
Laboratory		- Examine the relationships among environmental, anthropogenic, and disease factors and survival and natality rates of harbor seals.	

Researcher	Year	Title	Description
WDFW, NOAA Marine Mammal Laboratory	Ongoing	Foraging ecology of California and Steller sea lions, Pacific harbor seals, northern elephant seals and Guadalupe fur seals along the U.S. West Coast.	<ul> <li>Describe spatial and temporal patterns in marine habitat use by harbor seals and overlap in habitat with ESA listed prey taxa or other prey species of concern.</li> <li>Examine seasonal and annual diet patterns and trophic relationships of both species in general and in relation to ESA listed prey taxa.</li> <li>Examine relationships between habitat use, foraging behavior, diet, and environmental variability in relation to habitat and prey availability and ESA listed prey ecology.</li> </ul>
West Coast Marine Mammal Stranding Network, WDFW	Ongoing	Marine mammal stranding response, large whale necropsy and land based natural decomposition site	<ul> <li>Investigate causes of mortality for all dead marine mammals.</li> <li>Respond to live stranded marine mammals.</li> <li>Allows for WCMMSN to conduct necropsies on large whales.</li> <li>Area for natural decomposition with limited access.</li> <li>Allows for the ability for skeletal parts to be collected for educational display and outreach.</li> </ul>
WDFW, WDOC/ DSHS, Cascadia Research	Past currently offline, pending upgrading	Watchable wildlife camera- Harbor seal camera	<ul> <li>Allows researcher to remotely monitor long term haul out/ rookery site of harbor seals.</li> <li>Allows public viewing of life at a harbor seal rookery.</li> <li>Security camera for Still Harbor area.</li> </ul>
Western Pond	Turtle Research	- South Puget Sound Unit	
Melissa M. Reitz, Central Washington University, Dr. Alison Scoville, Central Washington University	2010	Maternal and environmental effects on hatchling quality in Washington western pond turtles, Actinemys marmorat	This study investigates the maternal and environmental influences on WPT reproductive output to improve hatching success and hatchling quality at introduced sites.
Tammy Schmidt, WDFW Michelle Tirhi, WDFW	2010-2014	Over-winter survival and causes of mortality of head-started yearling western pond turtles in Pierce County, Washington	This project documented the over-winter survival of head-start yearling turtles from release to the following spring and determined the causes of mortality when possible.

Researcher	Year	Title	Description
Tammy Schmidt, WDFW	2015	Comparing radiographic imaging and retrospective photography to physical field assessment as methods to detect ulcerative shell disease infection in western pond turtles (Actinemys marmorata)	This project investigated if radiographic imaging and reviewing retrospective photographs of individual western pond turtles could be an effective method to identify USD prior to the onset of clinical signs of the disease.
Tammy Schmidt, WDFW	2015	Field detection & assessment of ulcerative shell disease in western pond turtles ( <i>Actinemys marmorata</i> ) in Washington.	This study developed a field assessment tool establishing a standardized scoring system that could be used to compare ulcerative shell disease prevalence between sites, through time, and across age classes.
Washington State University College of Veterinary Medicine:	2015	Determining the cause of shell disease in the Western Pond Turtle in Washington.	This study examined the relationship between "head-starting" and bone quality when compared with normal "wild" turtles through bone densitometry (DEXA), high resolution radiographs, and computed tomography (CT).
Marley Iredale, Class of 2017			
Dr. Gretchen Kaufman			
Dr. Kevin Snekvik			
Dr. Tom Wilkinson			
Monique S. Hazemi,	2017-2020	Environmental differences in the microbiome and	This study investigated the effect of the microbial rearing environment on shaping the microbiome
University of Illinois at Urbana- Champaign		exposure to the emerging fungal pathogen,  Emydomyces testavorans,	structure, hematology, and shell health of free- ranging and managed-care Western Pond Turtle ( <i>Actinemys marmorata</i> ) populations.
Professor Angela D. Kent, University of Illinois at Urbana- Champaign		in conservation rearing and release programs for the western pond turtle (Actinemys marmorata)	

Researcher	Year	Title	Description
Washington Dept. of Fish and Wildlife, Oregon Dept. of Fish and Wildlife, California Dept. of Fish and Wildlife,	2017-2021	Advancing Western Pond Turtle Conservation in Washington, Oregon, and California	This project will advance priority conservation actions aimed at understanding and improving the population status of western pond turtles (Actinemys marmorata; WPT) in WA, OR, and CA.
Center for Natural Lands Management,			
University of California Los Angeles, and			
Greenbelt Land Trust			
Katie Haman, DVM, WDFW	2019-2021	Head-starting Washington's Western Pond Turtles in the Face of Shell Disease.	Given the importance of head-starting and captive rearing for recovery of WPT, this study works to understand how time in captivity may be associated with a potential fungal pathogen and the development of shell disease.
Jennifer Pramuk, Woodland Park Zoo			
Tim Storms, DVM, Woodland Park Zoo	C	Investigating Shell Disease and Its Associated Pathobiome in Western Pond Turtles.	As conservation rearing is critical for the recovery of WPT, this study sets out to understand how managed care environments and rearing practices affect Emydomyces testavorans infections in WPT.
Kelly Flaminio, DVM, Oregon Zoo			
Karen Terio, DVM, PhD, DACVP, University of Illinois			
Shedd Aquarium WDFW			