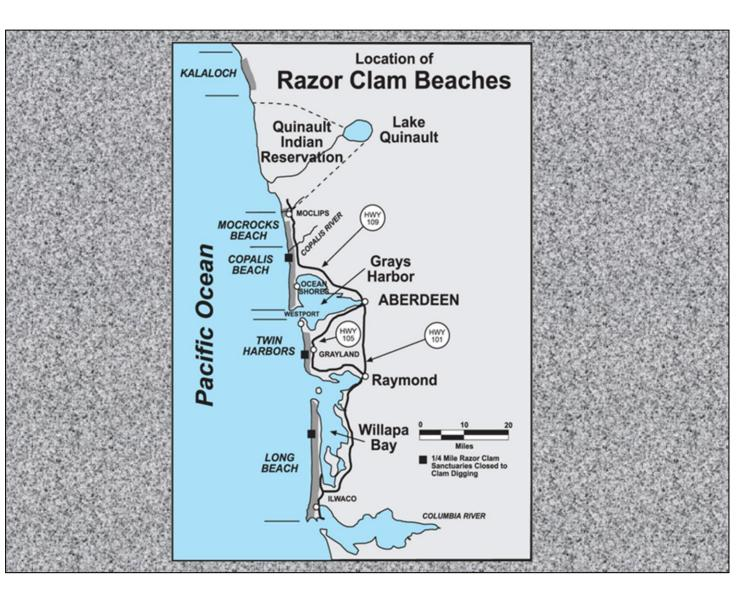


The following presentation is designed to provide you with general information on the management of the recreational razor clam fishery in Washington and specific information on what to expect for the 2021-22 season.

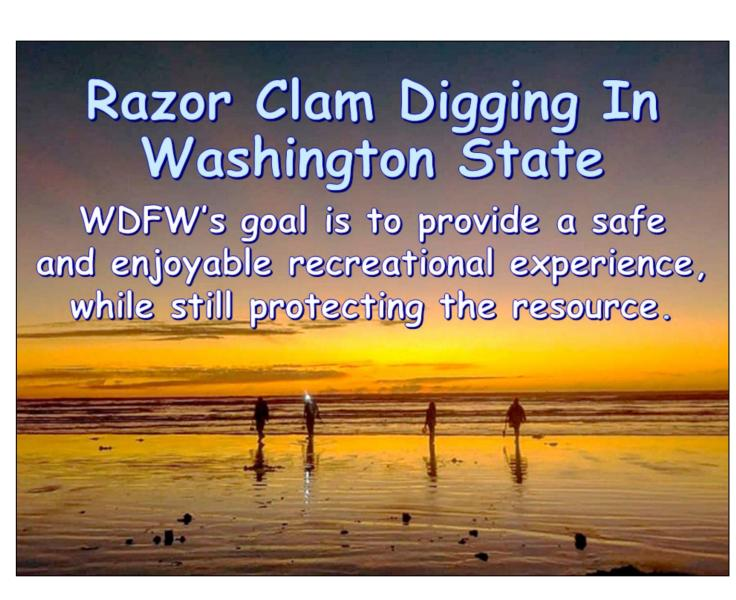
Thanks for taking the time to view this presentation. Any specific comments or questions can be directed to : razorclams@dfw.wa.gov

What's Up? CONTENTS OF THIS PRESENTATION Review of the 2020-21 Season Marine Toxin Update / ORHAB Status of Razor Clam Stocks Tribal Co-management How to Dig Razor Clams Video Digging with Kids Season Options for 2021-22

This presentation is designed to update you on the issues listed above and hopefully spur you to let us know what you think about our management of razor clams and how we can change or improve the work we do. Thanks for taking the time to read through the following information.



Washington's razor clam habitat is divided into five management beaches. From the south, they are: Long Beach (from the Columbia River North Jetty to end of Leadbetter Point); Twin Harbors (from the northern shore of Willapa Bay to the Grays Harbor South Jetty); Copalis (from the Grays Harbor North Jetty to the Copalis River); Mocrocks (from the Copalis River to the south boundary of the Quinault Indian Reservation – just south of the Moclips River); Kalaloch (from Olympic National Park South Beach Campground to Brown's Point, just south of Olympic National Park Beach Trail # 3. Within these five management beaches there are a total of 58 miles of sandy beaches and prime habitat for the Pacific Razor Clam (*Siliqua patula*).



The razor clam fishery in Washington is not only a significant source of revenue for tourism-dependent businesses such as restaurants and motels, but also an important source of community identity and basis for tribal subsistence. Razor clam harvesting, cleaning, cooking, eating, and canning have been an important focus of family relationships and local culture in Washington coastal communities for many generations.

FISH AND WILDLIFE COMMISSION POLICY DECISION

POLICY Razor Clam Management POLICY NUMBER: POL-C3009

TITLE:

Cancels: Effective Date January 4, 1997
Termination Date (if applicable):

See Also: Approved by: /s/Lisa Pelly

Fish and Wildlife Commission Chair

The management objectives for the razor clam fishery are:

- Manage the razor clam resource on all coastal beaches for recreational use with a minor separate commercial fishery located only on detached spits of Willapa Bay.
- · Protect public health and safety.
- · Manage the resource to maintain stable and healthy populations.
- · Maximize recreational opportunity.
- · Provide a quality recreational experience.
- Independently manage the razor clam populations on Kalaloch (in cooperation with Olympic National Park), Mocrocks, Copalis, Twin Harbors and Long Beach while considering the pertinent interactions of seasons, effort, opportunity and tribal allocations.
- Provide for consistent commercial fishing opportunity that does not conflict with the recreational fishery.

The fishery is managed by WDFW staff with specific guidance provided by the Washington Fish and Wildlife Commission; nine citizen members serving six-year terms who are appointed by the governor and confirmed by the Washington State Senate. For more information see: https://wdfw.wa.gov/about/commission

In it's Policy C3009 the Fish and Wildlife Commission has provided seven objectives WDFW uses in managing this fishery.

Note that the management of the recreational razor clam fishery at Kalaloch occurs in cooperation with the Olympic National Park.

		harvest	total harvest days#	fishery
season	effort (digger trips)	+ wastage (clams)	total harvest days	value*
1997-98	166,630	1,934,256		\$15,128,365
1998-99	season	long closure due to h	nigh levels of marine tox	rins
1999-20	192,359	2,531,910		\$17,464,305
2000-01	183,375	2,479,525	20	\$16,648,646
2001-02	307,314	4,321,274	39	\$27,901,088
2002-03	season	long closure due to h	nigh levels of marine tox	rins
2003-04	267,053	3,325,575	18	\$24,245,785
2004-05	288,516	4,126,870	25	\$26,194,415
2005-06	240,768	3,284,198	26	\$21,859,366
2006-07	259,847	3,601,239	30	\$23,591,552
2007-08	242,317	3,030,840	40	\$22,000,000
2008-09	248,728	3,216,167	27	\$22,582,056
2009-10	283,444	3,805,228	46	\$25,733,927
2010-11	244,428	3,204,311	46	\$22,191,658
2011-12	194,976	2,575,693	26	\$17,701,903
2012-13	418,999	6,078,109	78	\$38,040,988
2013-14	451,046	6,285,205	105	\$40,950,540
2014-15	399,698	5,756,496	104	\$36,288,647
2015-16	327,545	4,531,856	94	\$29,737,864
2016-17	281,374	4,271,280	46	\$25,545,991
2017-18	257,004	2,840,843	20	\$23,333,435
2018-19	272,962	3,742,861	52	\$24,782,265
2019-20	253,927	3,592,727	66	\$23,054,074
2020-21	109,781	1,738,246	18	\$9,967,035
0-year average	296,731	4,141,332	61	\$26,940,274
0-year average	281,422	3,840,955	47	\$25,550,380

This table provides some perspective of how this fishery can vary by season. The number of digging days offered, number of diggers and total harvest are most influenced by the TAC (total allowable catch) that is developed each summer through of coast-wide razor clam stock assessment work. These numbers are also influenced by management changes over these years in the harvest rate WDFW uses to set the TAC. In addition, marine toxin closures, poor weather and surf conditions can also play a significant role each season. You will find more details about all of these topics in the slides to follow. Lately, it's been a one-two punch for razor clammers. First, the 2019-20 season closed on March 12, 2020 due to COVID-19 concerns. Then just after the start of the 2020-21 season, a harmful algae bloom produced high levels of the marine toxin domoic acid. Because razor clams picked that toxin up into their meat tissue and on Oct. 21 there was an emergency closure of the fishery. More details in the pages ahead.



Overall the 2020-21 season was below average in terms of harvest and effort levels (see page 7). This is due to high levels of the marine toxin, domoic acid and resulted in the closure of all beaches starting October 21, 2020. Only Mocrocks was re-opened for 6 additional days in May 2021. Projections show that had an outbreak of domoic acid not occurred, a total of 675,000 diggers would have been the season total.

Washington Recreational Razor Clam

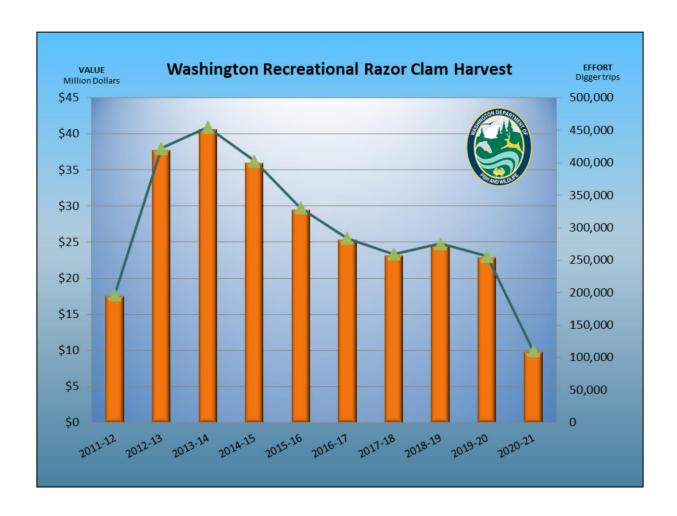
2020-21 Season Totals	HARVEST	EFFORT	Average Daily Catch (clams/digger)	Total Digging Days
Long Beach	520,200	32,020	15.0	12
Twin Harbors	307,172	19,403	15.0	12
Copalis	245,870	15,177	15.0	6
Mocrocks	665,004	43,182	15.0	12
Kalaloch	0	0		0
TOTAL	1,738,246	109,781	15.0	

Each of the five beaches is managed separately (see page 3). The Total Allowable Catch (TAC) is determined for each beach using data collected in our annual summer razor clam stock assessment work (discussed more in the slides ahead). As a result, some beaches have more digging opportunities than others.

Note that the harvest listed here includes our estimates of wastage. The CPUE is calculated on the estimate of harvest, minus wastage.

	Was	_	ton R Days (Clam eason	Fish	ery		
Beach	2020-21	2019-20	2018-19	2017-18	2016-17	2015-16	2014-15	2013-14	2012-13	2011-12	2010-11	average
Long Beach	12	66	4	16	11	94	104	72	42	23	35	47
Twin Harbors	12	63	53	18	46	0	104	105	78	26	46	54
Copalis	6	31	20	12	33	18	21	24	28	13	15	22
Mocrocks	12	32	33	20	35	26	43	54	30	20	30	32
Kalaloch	0	0	6	0	2	0	0	0	0	3	12	2

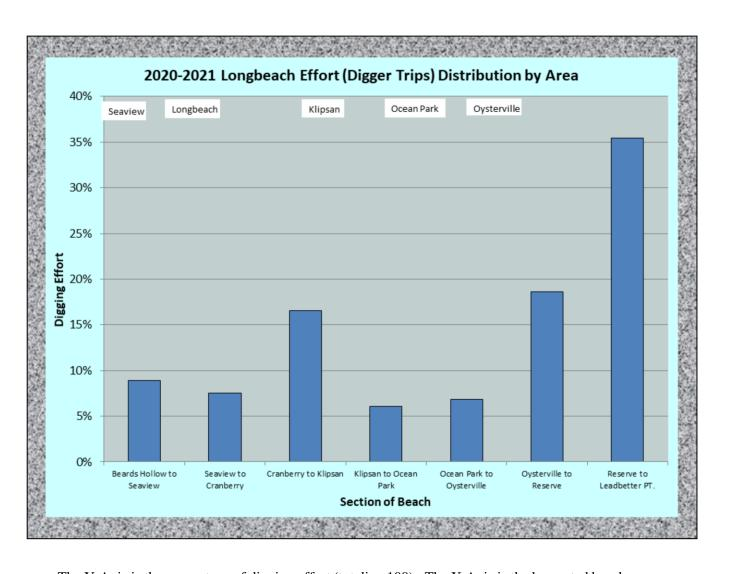
This table and the following chart that follows, provide some additional perspective of how this fishery can vary by season. The number of digging days offered, number of diggers and total harvest are most influenced by the TAC (total allowable catch) that is developed each summer through of coast-wide razor clam stock assessment work. These numbers are also influenced by management changes over these years in the harvest rate WDFW uses to set the TAC. In addition, marine toxin closures, poor weather and surf conditions can also play a significant role each season. The season was abruptly suspended on the last day of our second tide series in October 2020 due to an observed spike in domoic acid. DA levels remained high into 2021 and only Mocrocks reopened before end of the season. You will find more details about all of these topics in the slides to follow.



This chart and the previous table provide some additional perspective of how this fishery can vary by season. The number of digging days offered, number of diggers and total harvest are most influenced by the TAC (total allowable catch) that is developed each summer through of coast-wide razor clam stock assessment work. These numbers are also influenced by management changes over these years in the harvest rate WDFW uses to set the TAC. In addition, marine toxin closures, poor weather and surf conditions can also play a significant role each season. You will find more details about all of these topics in the slides to follow. Note the 2020-201 season closed on October 21, 2021 due to elevated levels of domoic acid.

Mor	nth	Long Beach					
1101	1011		Long Beach				
Septemb	er 2020	7 Days	Wed - Tue				
Octobe	r 2020	5 Days	Fri - Tue				
Tota	als:	12 Days					
		Effort =32,020 digger trips					
		Harvest = 520,200 clams					
		(Incl	uding wastage of 39,902 clams)				
		Por	tion of TAC Harvested = 5.2%				

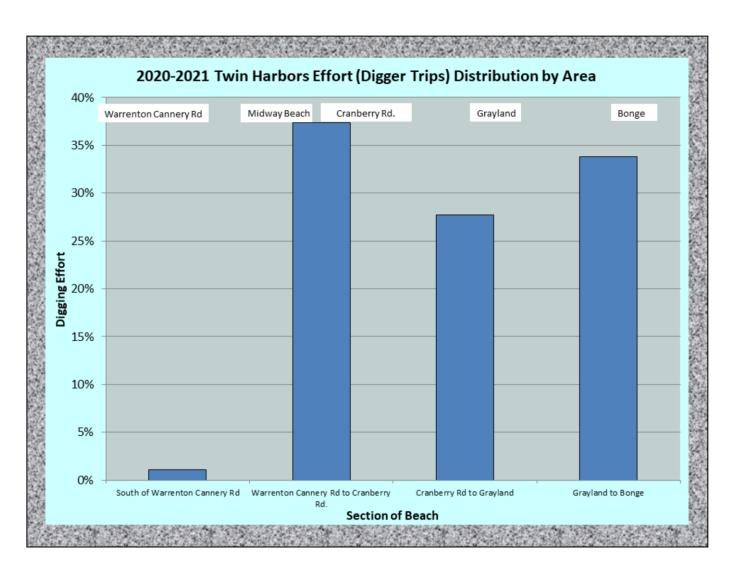
In our 2020-21 update of Long Beach razor clam stocks we pointed out that the 2020 stock assessment results for Long Beach showed a slight decrease from the prior year which was a 25 year high number of recruit clams. Unfortunately we could not take advantage because of the domoic acid closure, the toxin levels never fell low enough to reopen before the season ended. The day with the highest digger turnout was Saturday October 17 (9,680 diggers).



The Y-Axis is the percentage of digging effort (totaling 100). The X-Axis is the harvested beach area, moving from south to north (left to right) and broken up into 7 sections. Half of the digging effort is concentrated north of Klipsan Approach.

Month		Twin Harbors				
September 2020	7 Days	Wed – Tue				
October 2020	5 Days	Fri - Tue				
Totals:	12 Days					
	Effort = 19,403 digger trips					
	Harvest = 307,172 clams					
	(Including wastage of 16,014 clams)					
	Portion of TAC Harvested = 14.7%					

A strong population of harvestable sized recruit clams, but only 12 days of digging due to domoic acid closures. The largest harvest day was Saturday October 17 with 5,600 diggers.

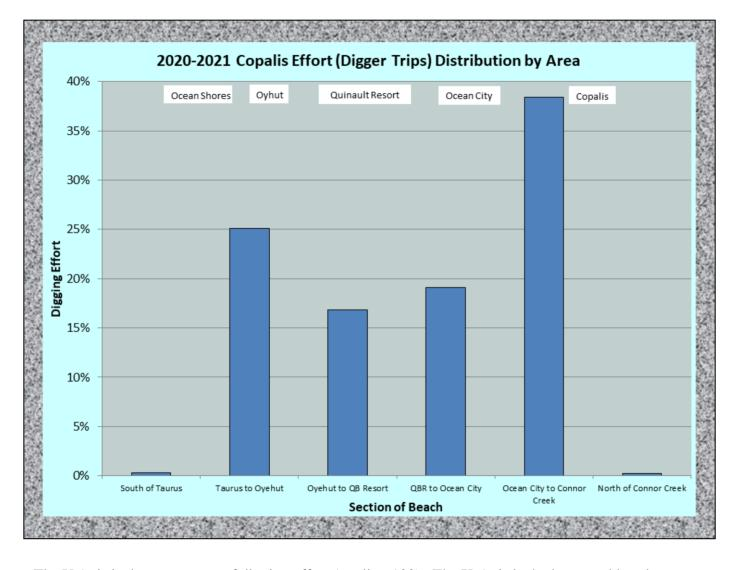


The Y-Axis is the percentage of digging effort (totaling 100). The X-Axis is the harvested beach area, moving from south to north (left to right) and broken up into 4 sections. The most frequented digging area near the Grayland Beach State Park off Cranberry Road.

Month	Copalis				
September 2020	4 Days	Wed, Fri, Sun, Tue			
October 2020	2 Days	Sat, Mon			
Totals:	6 Days				
	Effort = 15,177 digger trips				
	Harvest = 245,870 clams				
	(Including wastage of 18,213 clams)				
	Portion of TAC Harvested = 10.4%				

As many are aware, the Copalis razor clam management beach is one of three beaches WDFW comanages with tribal governments. The Quinault Indian Nation (QIN) has federally adjudicated fishing rights on this beach and we share the total allowable catch (TAC) 50/50 with the QIN. More details on state/tribal co-management of razor clams in Washington are found later in this presentation.

As we have since the 2015-16 season, during the 2020-21 season some of the harvest schedules on Copalis and Mocrocks were a result of efforts to share weekend days between state and tribal fishers. In all cases diggers saw Mocrocks and Copalis open on alternate weekend days. This is one tool that state and tribal fishery managers can use to provide weekend opportunities to both state and tribal fishers. The Copalis day with the largest crowds during this season was on Saturday, Oct. 17, 2020 (10,127 diggers).

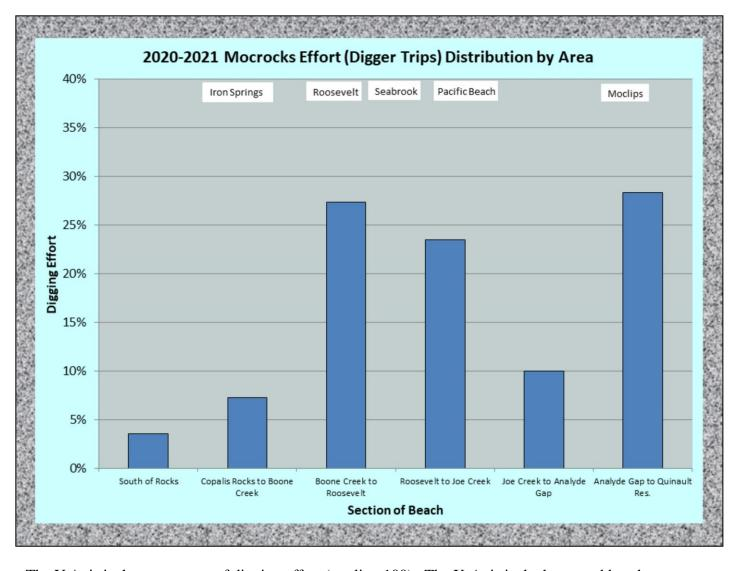


The Y-Axis is the percentage of digging effort (totaling 100). The X-Axis is the harvested beach area, moving from south to north (left to right) and broken up into 6 sections. The most frequented section was between the Ocean City approach to Conner Creek.

Month	Mocrocks					
September 2020	3 Days	Thu, Sat, Mon				
October 2020	3 Days	Fri, Sun, Tue				
May 2021	6 Days	Sat, Mon; Mon, Wed, Fri, Sun				
Totals:	12 Days					
	Effort = 43,182 digger trips					
	Harvest = 665,004 clams					
	(Including wastage of 17,273 clams)					
	Portion of TAC Harvested = 28.5%					

As many are aware, the Copalis razor clam management beach is one of three beaches WDFW comanages with tribal governments. The Quinault Indian Nation (QIN) has federally adjudicated fishing rights on this beach and we share the total allowable catch (TAC) 50/50 with the QIN. More details on state/tribal co-management of razor clams in Washington are found later in this presentation.

As we have since the 2015-16 season, the 20-21 season harvest schedules on Copalis and Mocrocks were a result of efforts to share weekend days between state and tribal fishers. In all cases diggers saw Mocrocks and Copalis open on alternate weekend days. This is one tool that state and tribal fishery managers can use to provide weekend opportunities to both state and tribal fishers. The Mocrocks days with the largest crowds during this season were Saturday May 15, 2021 (7,500 diggers) and Sunday May 30, 2021 (8,700 diggers). Mocrocks was the only beach where domoic acid levels dropped below the action level and that allowed 6 additional Mocrocks only days of digger in May.



The Y-Axis is the percentage of digging effort (totaling 100). The X-Axis is the harvested beach area, moving from south to north (left to right) and broken up into 6 sections. Majority of digging effort occurred near Roosevelt Beach and Moclips approaches.

No razor clam harvest occurred on Kalaloch beach during the 2020-21 season.

Kalaloch remains a puzzle. The 2020-21 population assessment indicated there were a smaller population of small clams. We waited to open hoping to give them time to grow. However, the Covid closure of all recreational fishing derailed any possible opportunity. Razor clams continue to struggle to reach a mature age, or at least a harvestable size on this beach. Our best guess is that there are a combination of forces working to keep Kalaloch razor clam populations unsuccessful. Current populations of harvestable clams at Kalaloch are very low. See details on page 66.



Now, onto a topic that can really play havoc with shellfish harvesting – as experienced razor clammers know all too well.

Naturally occurring Harmful Algal Blooms (HAB) produce toxins that are ingested by razor clams and then concentrate in their meat tissue.

The razor clam fishery has been closed three times for a full season and many times for shorter periods, due to levels of two marine toxins in razor clam tissue that have exceeded state and federal action levels. Coastwide since 1992, a total of 25% of all potential harvest days have been cancelled due to marine toxins produced by HAB events.

Domoic Acid

Amnesic Shellfish Poisoning (ASP)

- > Produced by a diatom (Pseudo-nitzschia sp.)
- > Domoic acid neurotoxin
- > Nausea, dizziness, memory loss
- > Stroke-like symptoms that can lead to death
- > No antidote
- > Not destroyed by cooking/freezing
- > Not easily detected

The marine toxin domoic acid has been the most prevalent toxin affecting razor clams harvest along the Washington coast. It is produced by a naturally occurring member of the marine plankton community – a diatom – named *Pseudo-nitzschia*. Recent research has lead to better understanding of where these diatoms originate and what oceanographic and weather conditions must be present to allow them to move closer to shore and affect razor clam populations. Since 1992 when domoic acid was first found in razor clam meat tissue a total of 20% of planned razor clam digging opportunities have been lost due to high marine toxin levels, with the vast majority due to domoic acid.

This slide details the dangers domoic acid – in high levels – presents.

PSP Toxin

Paralytic Shellfish Poisoning (PSP)

- > Produced by a dinoflagellate (Alexandrium sp.)
- > Saxitoxin- neurotoxin
- Numbness, finger tingling/toes, lips
- > Can paralyze the diaphragm and lead to death
- > No antidote
- > Not destroyed by cooking/freezing
- Not easily detected

The toxin that causes paralytic shellfish poisoning (PSP) is produced by another naturally occurring member of the marine plankton community. This species is the dinoflagellate named *Alexandrium*. PSP has historically been less of a problem for the razor clam fishery. However, in past seasons there have been razor clam closures due to PSP.

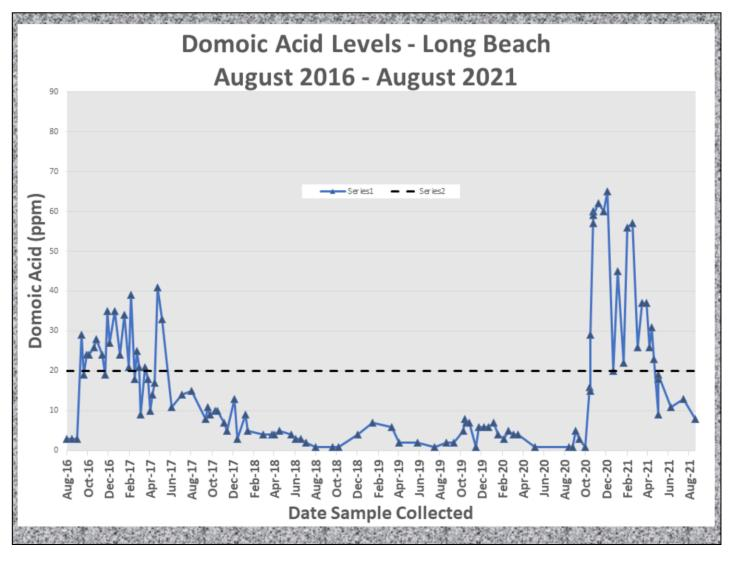
WDFW is required to collect samples per strict WDOH protocol:

To open or remain open, ALL samples must test below
The action level...

- · Samples from 3 areas per beach.
- · 12 adult clams per sample.
- 2 collections 7-10 days apart (often means digging on poorer tides).
- Last collection as close to opening as possible.
- In-season collections also 7-10 days apart.



As a result of concern for the health of the many people who enjoy razor clams, WDFW works closely with staff at the Washington Department of Health (WDOH) to collect and transport clams to the WDOH lab (north of Seattle in Shoreline) for processing. These clams are collected on a strict schedule that allows for the final sample to be collected as close to the day of each period razor clamming is open. This is the reason our openers are always announced as tentative, until final marine toxin results are available."

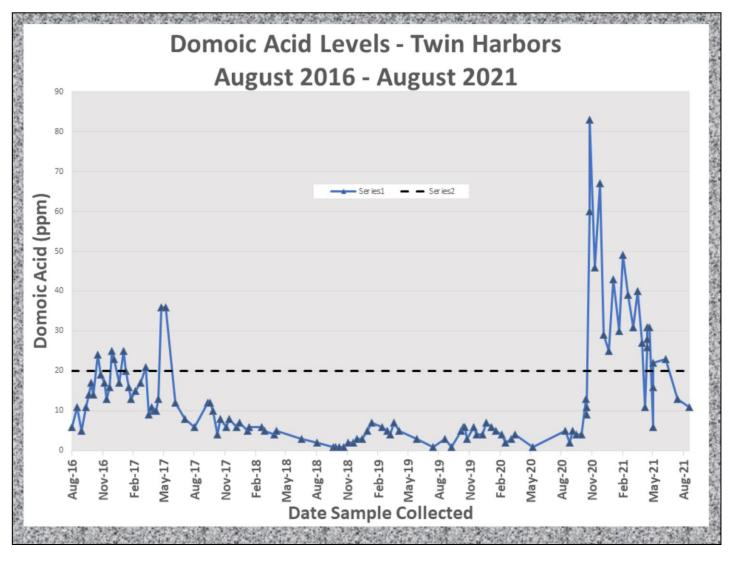


Recall, before a beach can be opened for the harvest of razor clams, WDOH protocol requires that all razor clam samples collected from that beach must test under the action level (20 ppm for domoic acid; $80 \,\mu g/100g$ for PSP; and $16 \,\mu g/100g$ for DSP) on both of the two required sample collections.

The most recent levels can be found at: https://wdfw.wa.gov/fishing/basics/domoic-acid/levels

For more information about domoic acid, see:

https://www.doh.wa.gov/Community and Environment/Shell fish/Recreational Shell fish/Illnesses/Biotoxins/Amnesic Shell fish Poisoning

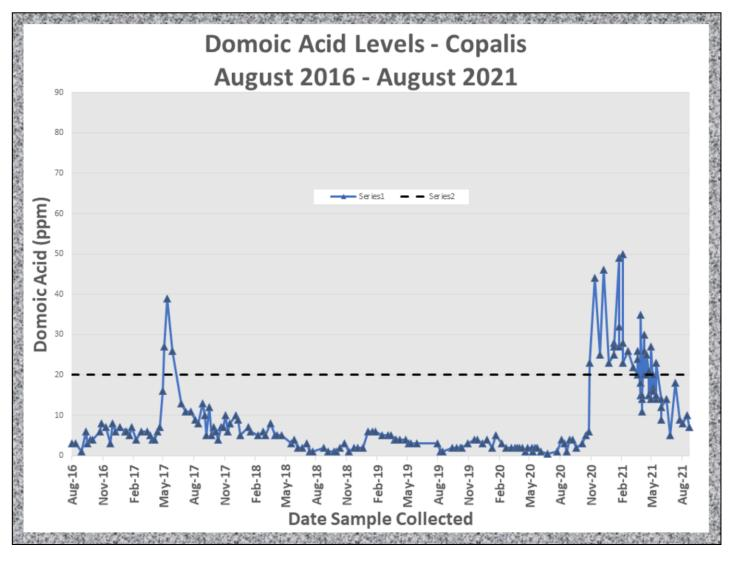


Recall, before a beach can be opened for the harvest of razor clams, WDOH protocol requires that all razor clam samples collected from that beach must test under the action level (20 ppm for domoic acid; $80 \,\mu\text{g}/100\text{g}$ for PSP; and $16 \,\mu\text{g}/100\text{g}$ for DSP) on both of the two required sample collections.

The most recent levels can be found at: https://wdfw.wa.gov/fishing/basics/domoic-acid/levels

For more information about domoic acid, see:

https://www.doh.wa.gov/CommunityandEnvironment/Shellfish/RecreationalShellfish/Illnesses/Bio toxins/AmnesicShellfishPoisoning

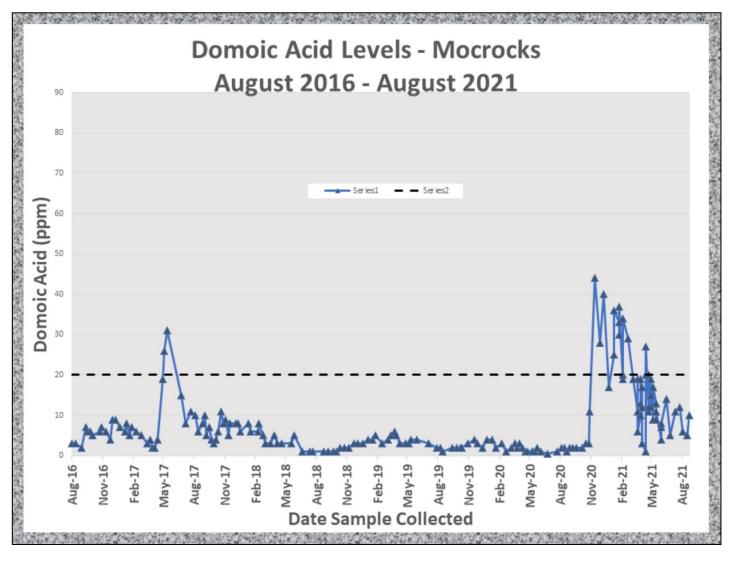


Recall, before a beach can be opened for the harvest of razor clams, WDOH protocol requires that all razor clam samples collected from that beach must test under the action level (20 ppm for domoic acid; 80 µg/100g for PSP; and 16 µg/100g for DSP) on both of the two required sample collections.

The most recent levels can be found at: https://wdfw.wa.gov/fishing/basics/domoic-acid/levels

For more information about domoic acid, see:

https://www.doh.wa.gov/CommunityandEnvironment/Shellfish/RecreationalShellfish/Illnesses/Bio toxins/AmnesicShellfishPoisoning

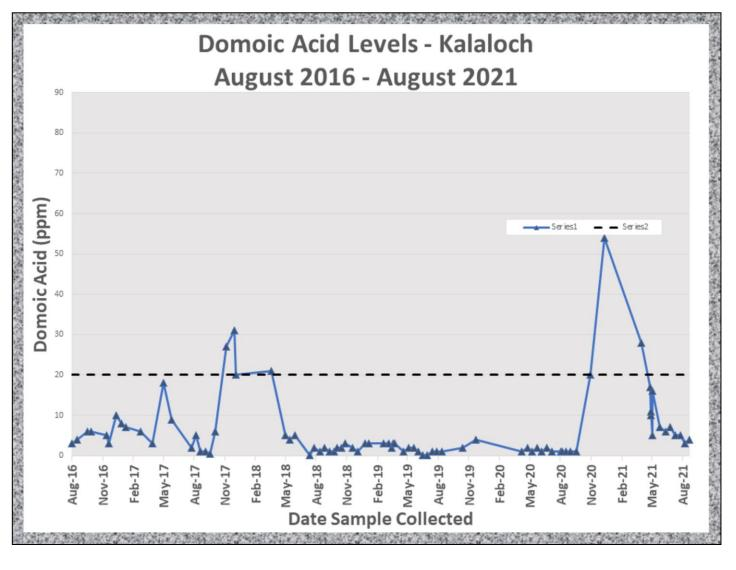


Recall, before a beach can be opened for the harvest of razor clams, WDOH protocol requires that all razor clam samples collected from that beach must test under the action level (20 ppm for domoic acid; $80 \,\mu\text{g}/100\text{g}$ for PSP; and $16 \,\mu\text{g}/100\text{g}$ for DSP) on both of the two required sample collections.

The most recent levels can be found at: https://wdfw.wa.gov/fishing/basics/domoic-acid/levels

For more information about domoic acid, see:

https://www.doh.wa.gov/CommunityandEnvironment/Shellfish/RecreationalShellfish/Illnesses/Biotoxins/AmnesicShellfishPoisoning



Recall, before a beach can be opened for the harvest of razor clams, WDOH protocol requires that all razor clam samples collected from that beach must test under the action level (20 ppm for domoic acid; $80 \,\mu\text{g}/100\text{g}$ for PSP; and $16 \,\mu\text{g}/100\text{g}$ for DSP) on both of the two required sample collections.

The most recent levels can be found at: https://wdfw.wa.gov/fishing/basics/domoic-acid/levels

For more information about domoic acid, see:

https://www.doh.wa.gov/CommunityandEnvironment/Shellfish/RecreationalShellfish/Illnesses/Biotoxins/AmnesicShellfishPoisoning



ORHAB PARTNERSHIP

Harmful algal blooms (HABs) pose a significant threat to human health and fish and wildlife including threatened and endangered marine mammals and birds. Washington state's coastal economies also depend on revenue generated by recreational and commercial fisheries which can be disrupted by HAB events.


To better understand and mitigate for the impact of HABs managers and researchers from local state, federal, academic and tribal nations partnered to form Olympic Region Harmful Algal Bloom Monitoring (ORHAB) collaboration in 1999 . Initially funded through a NOAA-MERHAB grant ORHAB was successfully transitioned to state funding in 2004. The collaboration is focused on building early waring capabilities for HABs in Washington state and providing sound scientific data to contribute to the understating of HAB events coast wide.



For more information see: http://wdfw.wa.gov/conservation/research/projects/algal_bloom/index.html

The impacts of harmful algal blooms (HAB) on razor clam fisheries along the coast of Washington State was the impetus that brought together Seattle based NOAA HAB researchers, University of Washington oceanographers and marine algae experts, state and tribal fishery managers and human health experts to form a successful partnership - the Olympic Region Harmful Algal Bloom (ORHAB) project. Beginning in 2000 with five-years of funding from NOAA's Monitoring and Event Response for Harmful Algal Blooms (MERHAB) Program the ORHAB partnership provided for a host of activities that included the necessary scientific equipment and for the unique training of local technicians as HAB specialists. With the end of federal funding and primary reliance on state dollars generated by a surcharge on recreational shellfish licenses, the focus of the partnership is primarily on HAB event prediction and monitoring. These state funds provide for two HAB specialists, one working for WDFW and the other for the University of Washington. In addition, funding from the Quinault Indian Nation (QIN) provides a third HAB specialist who works for QIN. While employed by separate agencies these local experts work closely together to monitor for HAB events along the entire Washington coast. The ORHAB specialists regularly present and discuss their findings with staff biologists and public health experts from WDFW, QIN and the Washington Department of Health (WDOH). In addition, scientists from NOAA and the UW provide oversight and advice on a regular basis. Insight gained from the ORHAB partnership and the recently completed ECOHAB-PNW project has led to a better understanding of where HAB events originate and what environmental factors promote their growth. While much is yet to be learned, we can better manage our important shellfish fisheries because of these insights, good science, and hard work produced by well trained - and locally based - HAB specialists.

WDFW regularly monitors surf zone plankton, toxins, and water quality...







...to determine the environmental conditions associated with blooms of harmful species.



WDFW uses standardized processing and analysis of samples to generate data on HABs and the presence of biotoxins. The data received from this monitoring program can provide managers advance notice of pending problems for potential openers as well as give razor clammers a heads up of what may be coming.



Transferring sample dilutions to a microplate



Adding domoic acid control to dilution series



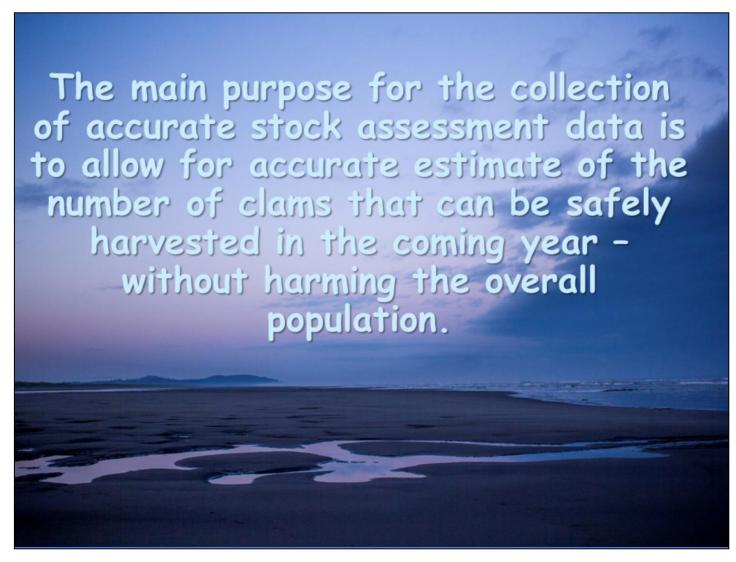
Loading microplate reader

WDFW is now able to conduct a rapid field test using the ELISA method for the presence of domoic acid in shellfish and seawater

One major goal of the ORHAB project has been to develop and implement rapid detection technologies. This technology offers the promise of allowing field staff to determine the presence of toxins in seawater samples shellfish tissue without having to wait for the current time-consuming transport of samples to a distant laboratory. This process does not replace the regulatory testing conducted by the Washington Department of Health, but it does provide managers with an early warning of potential pending HAB issues.

Status of the Razor Clam Stocks Up to 700' of 1 1/2 " hose Up to 150 ' of 1 1/2 " hose HORSEPOWER 1/2 sq. meter.

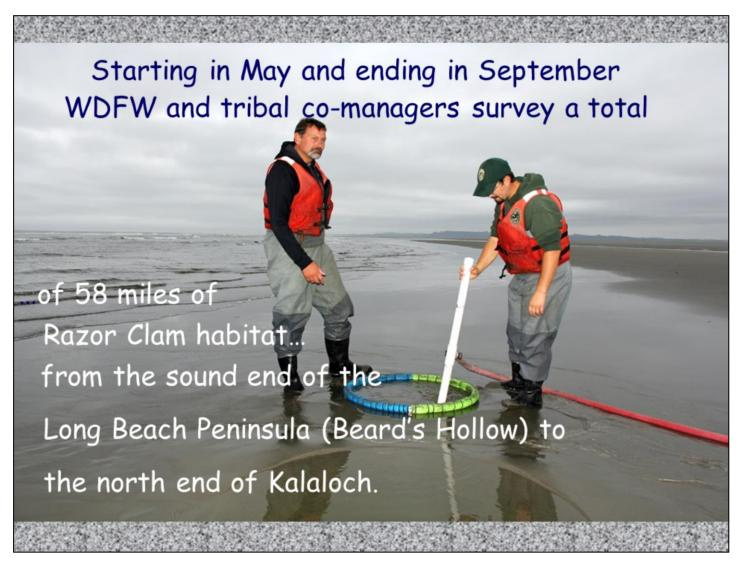
We now turn our attention to the work WDFW does to annually determine the number of razor clams available on each beach. This diagram is a simplified version of how our razor clam stock assessment process works. You'll find more details in the following pages.



The main purpose for the collection of accurate stock assessment data is to allow for an accurate estimate of the number of clams that can be safely harvested in the coming year – without harming the overall population.

The stock assessment data provides us with estimates of the total number of clams and their average size. We are then able to determine the total number of clams that are at or over 3 inches, this size at which razor clams generally begin to make a clear "show" and are harvestable. The total allowable catch (TAC) for each beach is then calculated "variable" harvest rate applied to the total number of clams at or over 3 inches. See page 40-41 for details.

Know that razor clams that are 3 inches during our summer stock assessment will quickly grow and become a more suitable size as the season progresses.



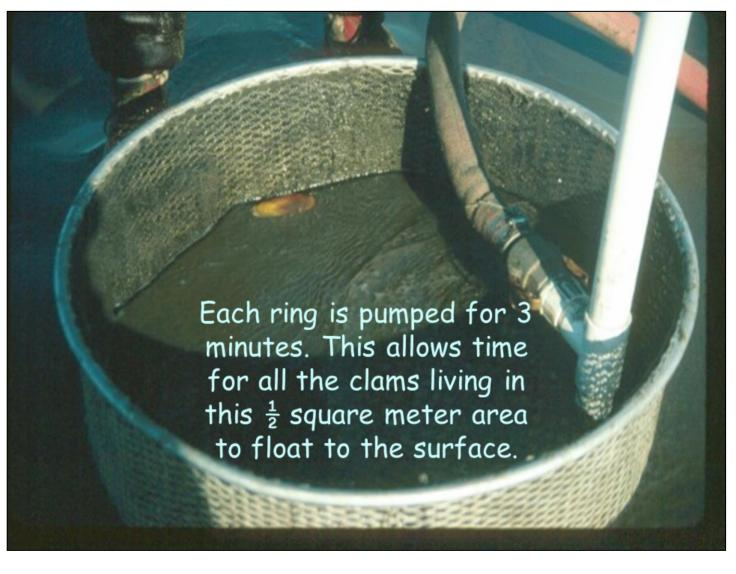
This year's work started on May 24 and was completed on August 10.

Surveying razor clams is not as easy as just digging all the clams in a known area. Razor clam digging requires the clam to "show" and not all clams "show" at the same time. As a result, it is not possible to dig every clam in a known area. The sampling method we use takes this into account and removes all the clams from a known area. WDFW uses the Pumped Area Method of sampling to provide accurate estimates of razor clam density. Read on for more information.

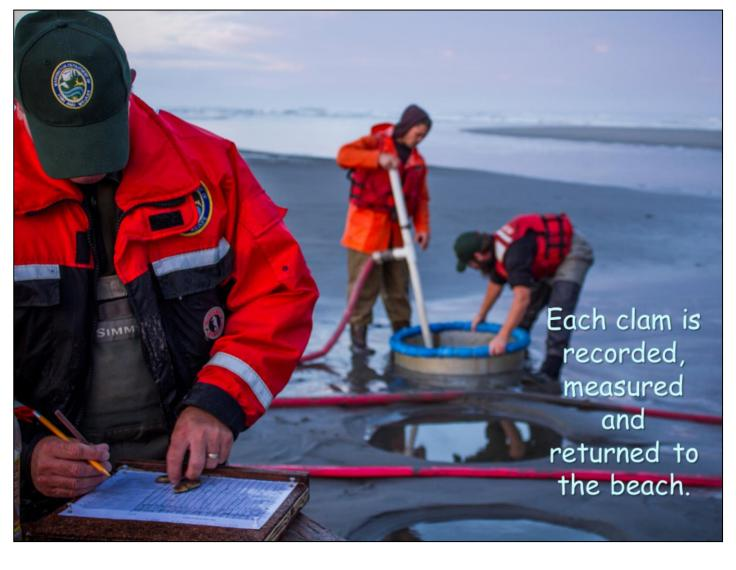


Water is pumped up
the beach
and used to liquefy the
sand
within a ½ square meter
aluminum ring.

The Pumped Area Method uses water (pumped from the surf or a nearby lagoon) to liquefy the sand within an aluminum ring that is exactly $\frac{1}{2}$ square meter in area. Every clam that is within the area of the ring will float to the surface and can be counted and measured as part of the random sample. The clams sample range in size from full grown adults (152 mm or 6 inches plus) down to very small newly "set" juvenile clams that are as small as 5 mm or $\frac{1}{4}$ inch and have only recently settled into the sand from the larval stage. This provides us a way to make estimates for both the recruit sized clams (> or = 76 mm or 3 inches) and the pre-recruits clams (<76 mm or 3 inches). Previously used stock assessment methods did not provide a good bases for estimating pre-recruits.

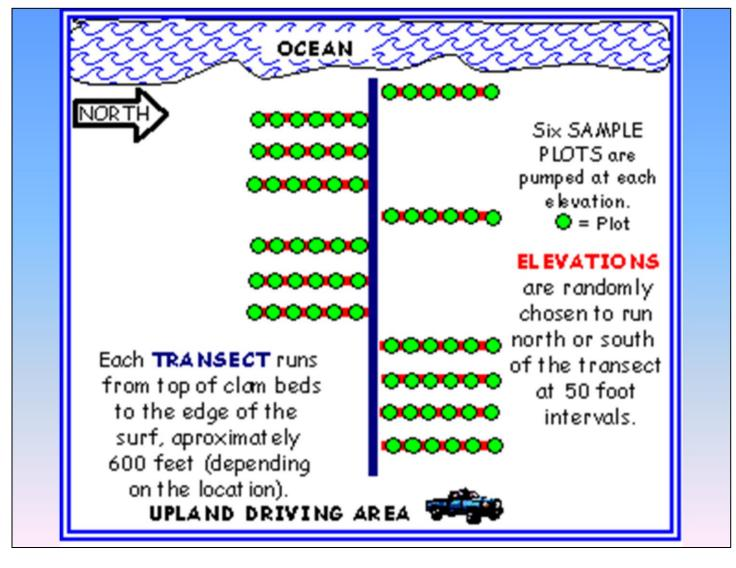


Each ring is pumped for 3 minutes allowing time for all the clams in the area of the ring to float to the surface and be counted.

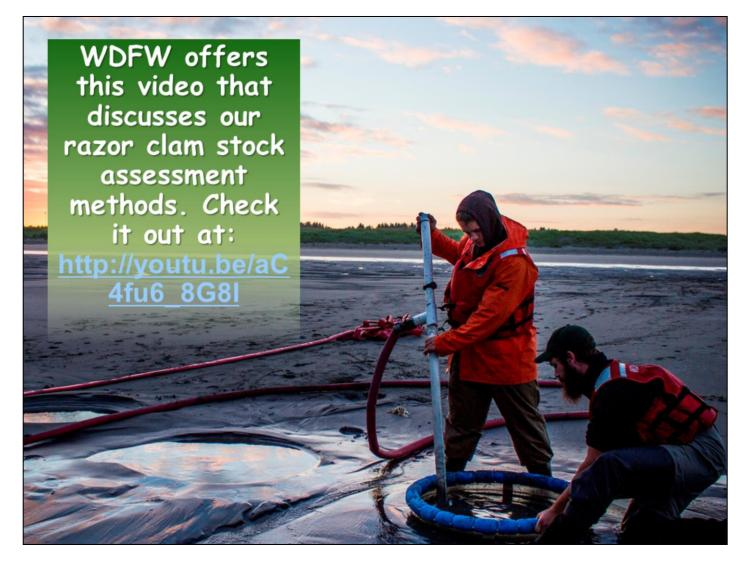


Each clam is measured and recorded and returned to the beach.

The Pumped Area Method allows biologists to obtain the full data set needed to estimate both recruit clams and pre-recruit clams. This is in contrast with previous razor clam population sampling methods that were unable to estimate pre-recruits.



Each of the five management beaches is sampled with randomly selected transects chosen approximately one-mile apart. The sampling occurs during a good low tide, and begins at the top of the razor clam beds and moves out to the edge of the surf. Six plots (sample rings) are pumped at each 50 foot interval.



A recently produced video that demonstrates the WDFW stock assessment methods is now available on line. This will give you a better picture of the work we do each summer all along the Washington coast to make the best possible razor clam population estimates to be used in the management of the fishery. The video can be found at; http://youtu.be/aC4fu6_8G81

Or go to https://Youtube.com and search for "Razor clams in Washington Stock Assessment"

How many days can we dig?

Stock assessment data:

- 1. Estimate of the number clams
- 2. Estimate of the average size

TAC (total allowable catch) =

Total clams 3 inches or greater x

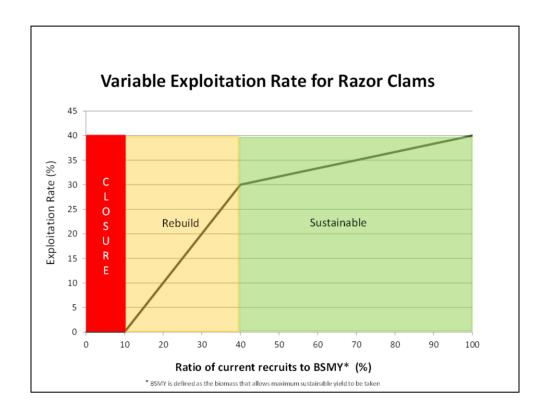
variable harvest rate.

During the 2012-13 season, WDFW began using a new "variable" harvest rate on two beaches (rather than using a fixed harvest rate of 30%.)

On these beaches we determine the harvest rate based on the ratio of the **current population** of razor clams (as measured by our most recent stock assessment on each beach) and the **highest population** level measured (again on each beach). The maximum harvest rate possible (using the variable harvest rate method) is 40%.

This methods allows for more harvest during times of abundant populations while still preserving the spawning capacity of the population. It also includes an automatic rebuilding strategy (with a reduced harvest rate) during times when stocks are weak.

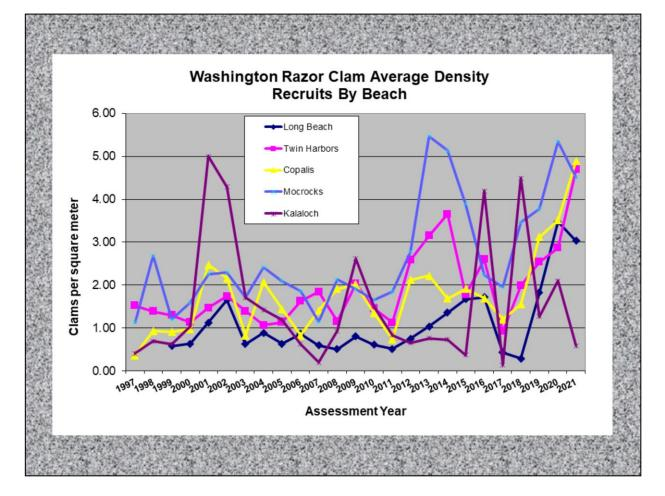
The variable harvest rate is being used to determine the TAC (total allowable catch) for Long Beach, Twin Harbors, Copalis and Mocrocks.



Starting with the 2012-13 recreational razor clam season, WDFW has used a modified management strategy. Rather than using a Static Exploitation Rate (ER) of 30%, we have adopted a Variable Exploitation Rate. As a result, the *harvest rate* used to develop the TAC will be *re-calculated* for each beach, each season. That rate will be based on the ratio of the current population of recruit sized clams (clams 3 inches or larger) compared to the entire biomass that allows the maximum sustained yield, or BSMY. The BSMY is practically defined as the highest historical density of clams for each beach. This method has two advantages. It allows the harvest of more clams (to a maximum of a 40% ER) when clam density is high (populations considered to be abundant) and it allows for a reduced harvest levels when densities are lower (smaller populations). When populations drop below 40% of BSMY an automatic rebuilding strategy is employed. Anytime a population drops below 10% of BSMY the fishery will be closed.



The 2021 assessment of razor clam populations in the midst of yet another season under the threat of the Covid-19. WDFW safety protocol kept our crew safe, and we completed all the work with no complications.



The best way to compare razor clam populations between beaches is to look at the average density (on the razor clam beds over the entire length of each beach) as measured in our annual stock assessment work. This graph displays average density on each beach back over the last ten years. It is clear from this data that razor clam populations naturally change in abundance a fair amount. This is not an unexpected pattern in a shellfish population that is so heavily dependent on favorable oceanographic and weather conditions to allow for successful spawning and setting. As with any natural population, there are also disease processes that contribute to the variability in population levels. The 2021 results show improved or very strong populations on all beaches, with the exception of Kalaloch. More details to follow.

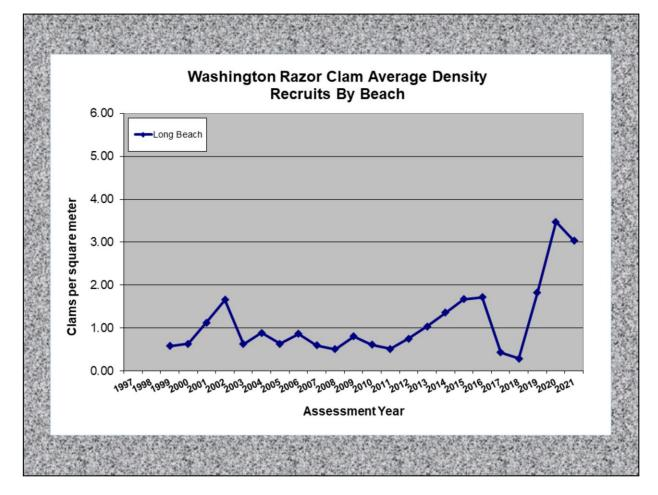
The 2021 the average density (clams per square meter) by beach was: Long Beach = 3.03 Twin Harbors = 4.70; Copalis = 4.90; Mocrocks = 4.51; Kalaloch = 0.06

For comparison: The 2020 average densities were; Long Beach = 3.47; Twin Harbors = 2.87; Copalis = 3.61; Mocrocks = 5.34; Kalaloch = 2.10.

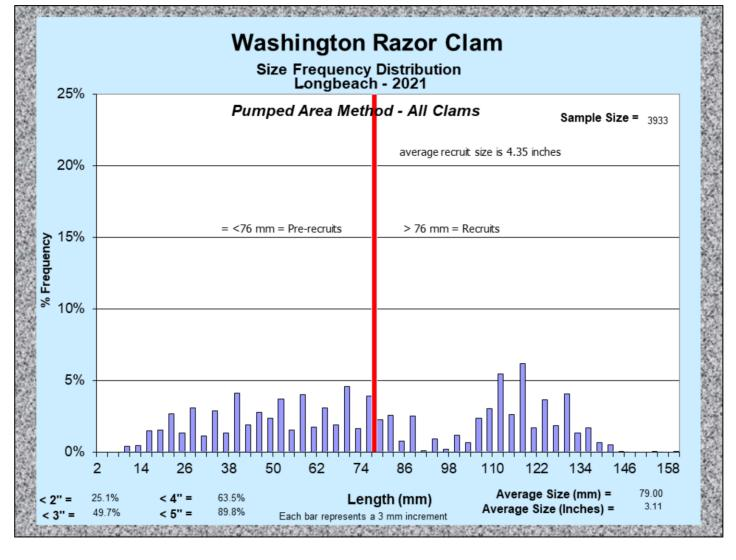
LONG BEACH RAZOR CLAM POPULATION, TOTAL ALLOWABLE CATCH (TAC) AND HARVEST DATA						
	POPULATIO	ON (clams)	TAC (clams)	HARVEST	% of TAC	
YEAR	RECRUITS	PRE- RECRUITS	of recruits	TOTAL (clams)	harvested	
2017-18	3,062,033	191,526	872,680	839,747	96.2%	
2018-19	2,084,734	9,947,737	333,557	645,290	193.5%	
2019-20	13,013,667	25,598,579	5,205,467	1,644,196	31.6%	
2020-21	24,791,968	34,470,221	9,916,787	520,200	5.2%	
2021-22	21,648,063	21,923,271	8,659,225			
AVERAGE	12,920,093	18,426,267		912,358		

You will recall that the 2019 stock assessment results for Long Beach indicated that the number of harvestable (recruit) size clams was at a 25-year high with a strong stock of pre-recruits. The 2020 assessment on Long Beach showed a number of recruits that was nearly double 2019's high, with even stronger numbers of the smaller pre-recruit clams. The 2021 stock assessment showed releatively smalldecreases in both recruits and a pre-recruits compared to last year, but the resulting TAC is only slightly less.

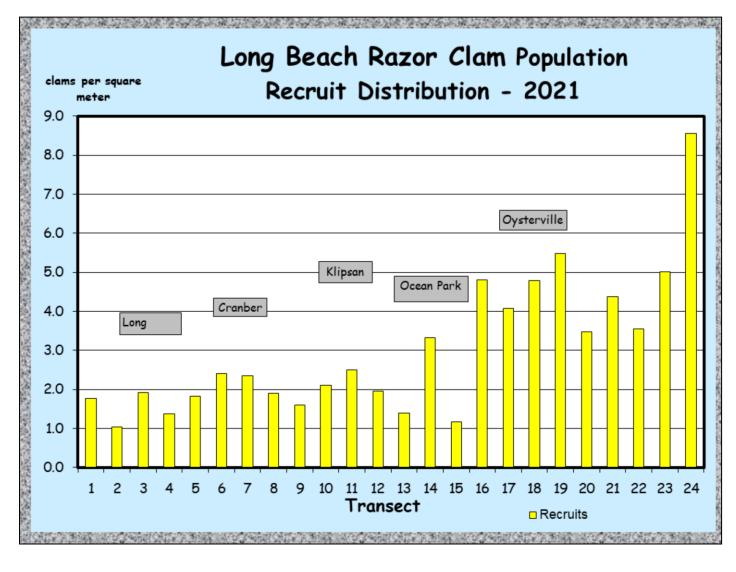
Recall; recruits are defined as clams => 76 mm (3 inches); pre-recruits are < 76 mm (3 inches)."



This is the same data that we presented in slide 41, although only the Long Beach historical population densities are included.



The average size of the Long Beach recruit clams found in our 2021 surveys was 4.35 inches. This compares to the average size in our 2020 survey was 4.3 inches; 2019 average of 3.68 inches; 2018 average of 4.2 inches; 2017 average of 4.5; 2016 average of 4.3; 2015 average of 4.0 inches; and the 2014 average of 3.8 inches.



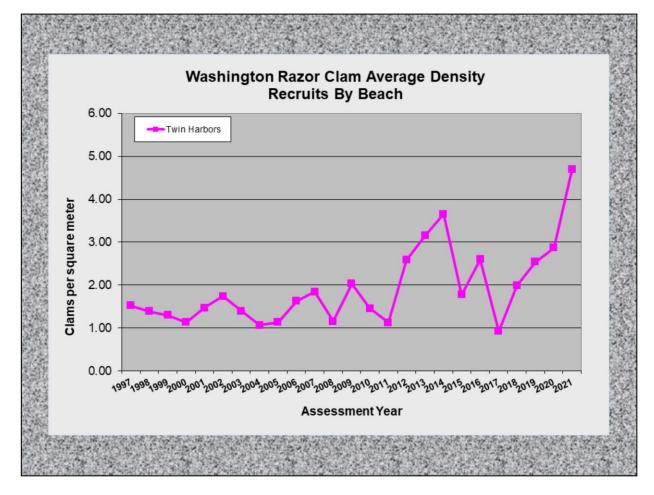
The 2021 densities point to a more northern recruit concentration, with all areas showing densities above 1 clam per square meter. The highest density (y-axis) is the top of the peninsula with ~8.5 clams per square meter.

TWIN HARBORS RAZOR CLAM POPULATION, TOTAL ALLOWABLE CATCH (TAC) AND HARVEST DATA

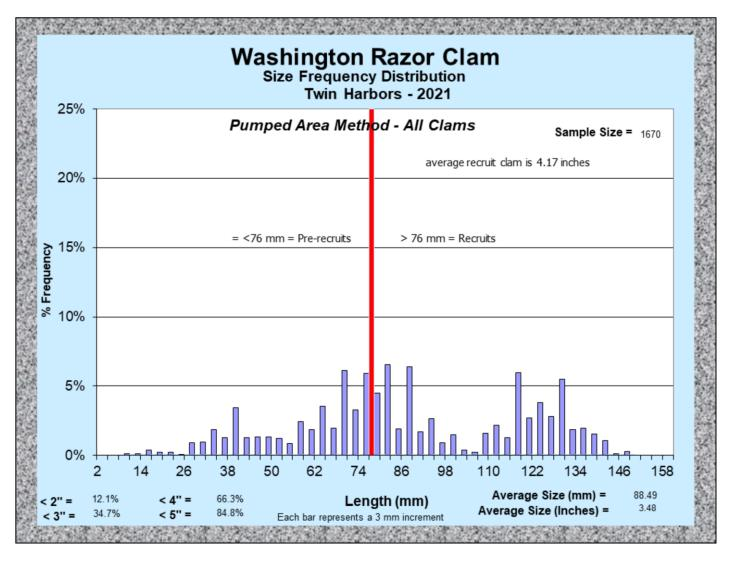
POPULATION (clams)				HARVEST	
			TAC (clams)	(clams)	% of TAC
YEAR	RECRUITS	PRE- RECRUITS	of recruits	TOTAL	harvested
2017-18	1,677,810	1,533,197	506,699	632,295	124.8%
2018-19	3,614,103	1,752,009	1,373.359	1,188,410	86.3%
2019-20	4,608,068	1,391,989	1,843,227	755,166	41.0%
2020-21	5,210,727	2,878,451	2,084,291	307,172	14.7%
2021-22	8,529,445	4,559,006	3,411,778		
AVERAGE	4,728,031	2,422,930		720,761	

There is definitely some great news here for Twin Harbors diggers. Populations are in good shape and there will be a lot of digging days offered in the coming season.

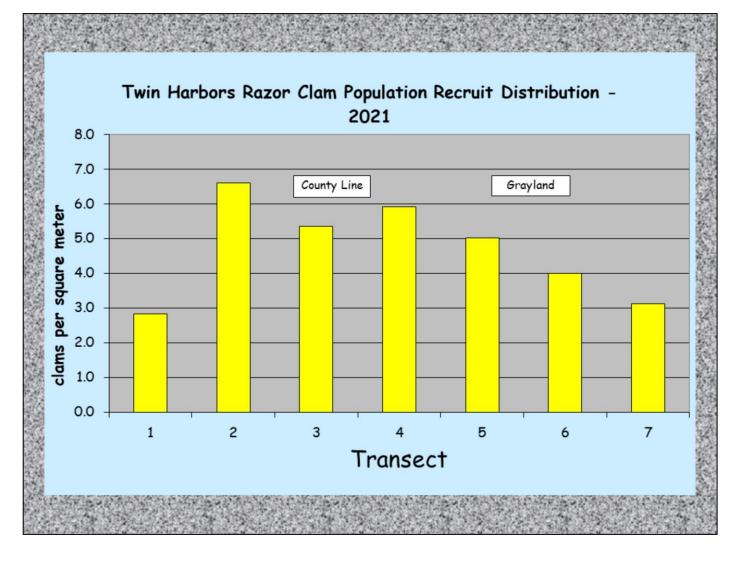
Recall; recruits are defined as clams => 76 mm (3 inches); pre-recruits are < 76 mm (3 inches).



This is the same data that we presented in slide 41, although only the Twin Harbors historical population densities are included.



The average size of the Twin Harbors recruit clams found in our summer 2021 surveys was 4.2 inches. This compares to 4.2 in 2020; 4.3 in 2019, 3.9 in 2018; 3.9 inches in 2017; and 4.4 inches in 2016.

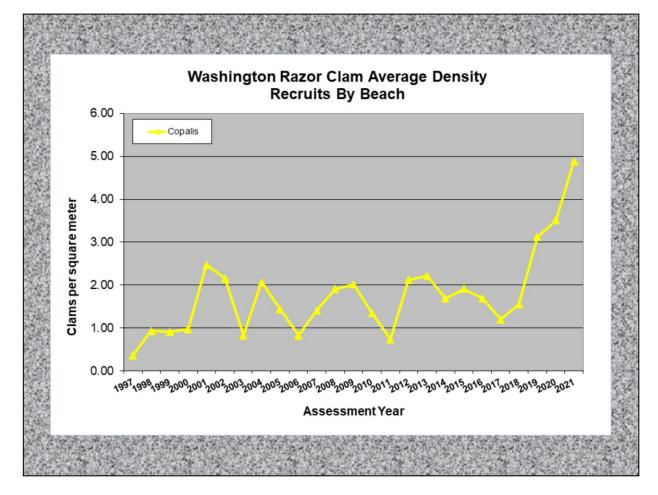


Diggers will find good razor clam populations on most of the Twin Harbors beach, with mid beach digging looking to be the densest. Overall razor clam populations continue to move north with good digging now also north of Bonge beach approach. We have shifted our survey area to the north almost 1 mile. Correspondingly the very south end of the beach off Warrenton Cannery Road has very poor population density.

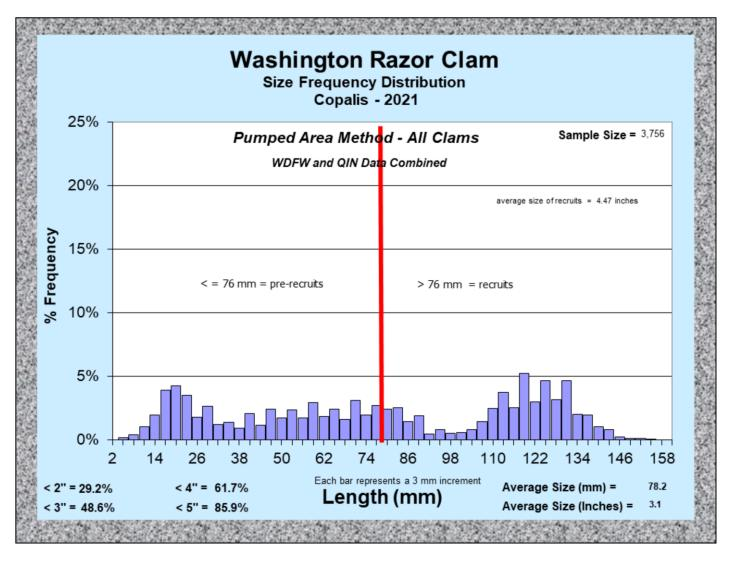
COPALIS RAZOR CLAM POPULATION, TOTAL ALLOWABLE CATCH (TAC) AND HARVEST DATA POPULATION (clams) Total State's Share State's **HARVEST** TAC (clams) (50% w/ % of share (clams) PREharvested YEAR RECRUITS RECRUITS of recruits adjustments) TOTAL 2017-18 4,040,482 6,232,276 1,325,278 591,366 577,191 97.6% 2018-19 5,236,188 8,332,329 1,864,083 860,768 869,470 101% 6,375,231 725,451 2019-20 10,536,758 4,214,703 2,036,079 35.6% 2020-21 11,848,503 12,560,196 4,739,401 2,369,701 245,870 10.4% 2021-22 16,519,110 15,426,336 6,607,644 3,303,822 **AVERAGE 9,636,208** 604,496 9,785,274

An increase in recruits at Copalis will result in additional digging during the 2021-22 season. In addition, the strong addition of over 15 million pre-recruit clams bodes well for the future.

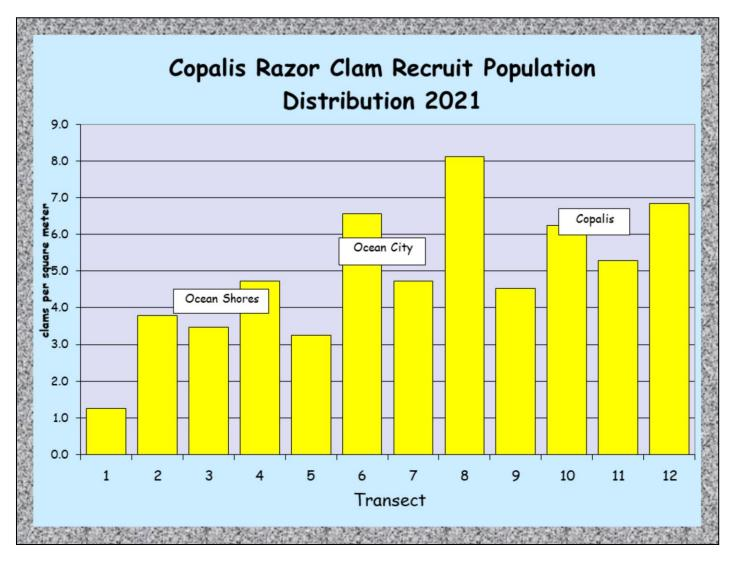
Recall; recruits are defined as clams => 76 mm (3 inches); pre-recruits are < 76 mm (3 inches).



This is the same data that we presented in slide 41, although only the Copalis historical population densities are included.



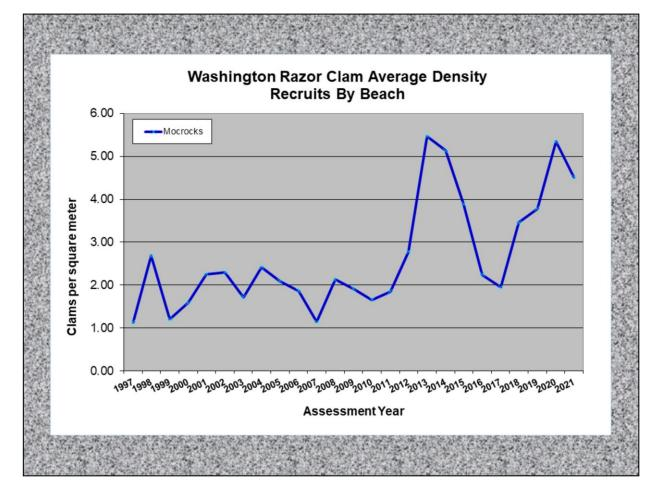
The average size of the Copalis recruit clams found in our 2021 summer surveys was 4.5 inches; compared to 4.1 in 2020; 4.2 in 2019; 3.9 inches in 2018; 4.3 inches in 2017; 4.4 inches 2016.



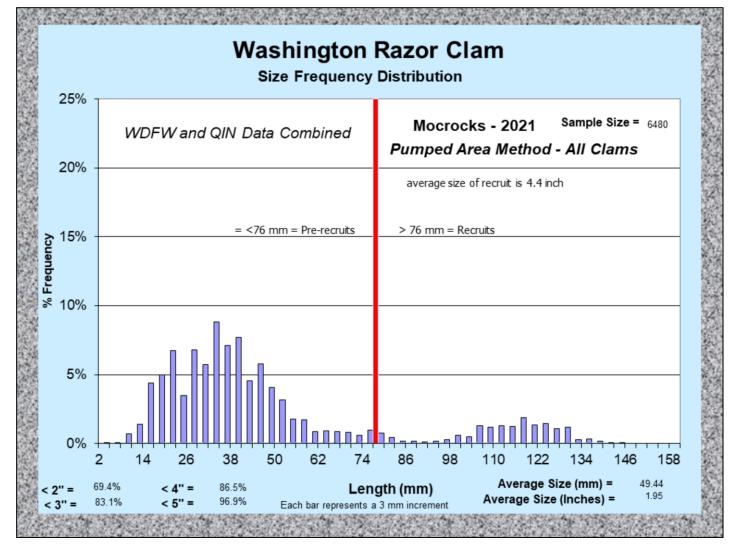
Digging should be very good in almost every area of Copalis beach during the 2021-22 season.

MOCROCKS RAZOR CLAM POPULATION, TOTAL ALLOWABLE CATCH (TAC) AND HARVEST DATA POPULATION (clams) Total State's Share State's **HARVEST** TAC (clams (50% w/ (clams) % of share PRE-YEAR RECRUITS RECRUITS of recruits adjustments) **TOTAL** harvested 2017-18 4,253,303 11,427,124 1,556,709 778,355 791,610 101.7% 2018-19 7,536,298 6,947,904 3,014,519 1,507,260 1,146,233 76.0% 7,500,707 467,915 2019-20 8,249,452 3,299,781 1,649,890 28.4% 11,653,105 7,140,413 2,330,621 665,004 28.5% 2020-21 4,661,242 9,844,546 48,183,071 2021-22 3,937,819 1,968,909 AVERAGE 8,307,341 16,239,844 767,691

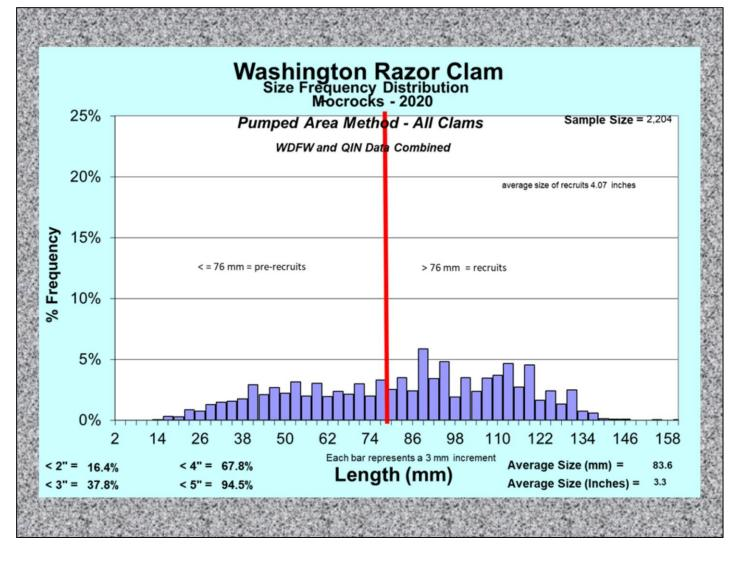
The 2021 stock assessment on Mocrocks showed a slight decrease in recruit clams and a large increase in pre-recruits.



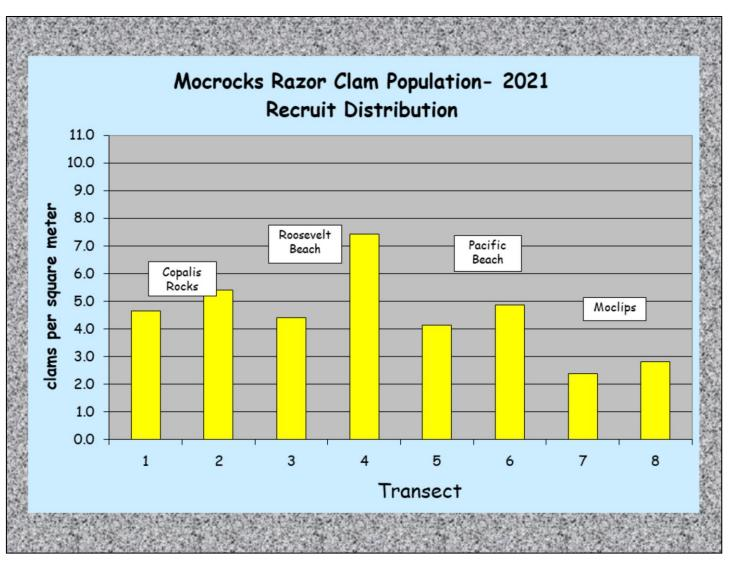
This is the same data that we presented in slide 41, although only the Mocrocks historical population densities are included.



The average size of the Mocrocks recruit clams found in our 2021 summer survey was 4.4 inches. This compares to 4.07 in 2020, 4.3 in 2019; 3.7 inches in 2018; 4.2 inches in 2017; and 4.7 inches in 2016. This summer we saw a high abundance of small set clams, hence the distribution graph being heavily shifted towards pre-recruits. Compare this distribution to the previous year on the next slide.



The average size of the Mocrocks recruit clams found in our 2020 summer surveys was 4.1 inches. This compares to 4.3 in 2019; 3.7 inches in 2018; 4.2 inches in 2017; and 4.7 inches in 2016.



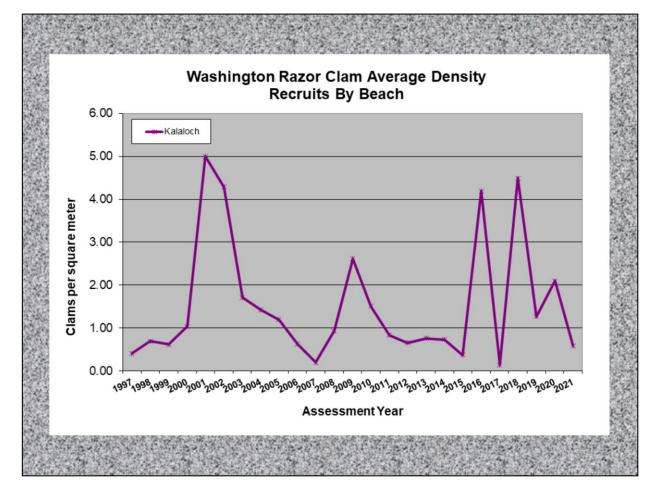
The Mocrocks densities on recruit clams are historically more consistently strong than any other razor clam management beach. The 2021 densities tells us again that digging will be very good on this beach. Compare this to the 2020 and 2019 distribution in the next slides and you can see the changes in abundance.

KALALOCH RAZOR CLAM POPULATION, TOTAL ALLOWABLE CATCH (TAC) AND HARVEST DATA					
	POPULATION (clams)		TAC (clams) harvest rate 25.4%	50%	State's HARVEST (clams)
YEAR	RECRUITS	PRE-RECRUITS	of recruits	SHARES	TOTAL
2017-18	192,476	100,324,349	48,8898	24,444	0
2018-19	6,121,148	1,868,151	1,554,772	777,386	3,599
2019-20	1,728,824	10,990,139	439,121	219,561	0
2020-21	2,854,354	7,215,994	725,006	362,503	0
2021-22	800,434	97,441,944	203,310	101,655	
AVERAGE	2,339,447	43,568,115			

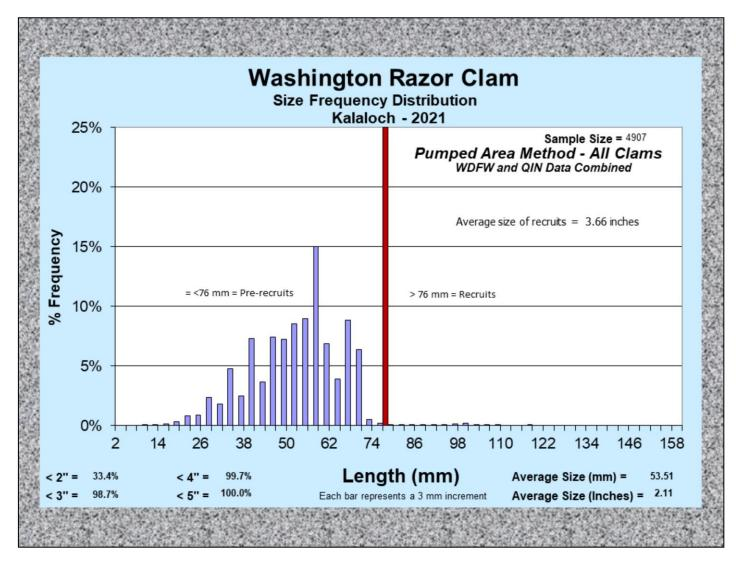
The "on-again/off-again" nature of razor clam populations at Kalaloch seems to continue. While we found a nice population of razor clams at the time of our summer assessment at Kalaloch, you'll see in the next slide that they are very small. No digging has yet been scheduled for this beach and we are interested to know what you think about making the trek out to this beach to dig clams that average of just 3.2 inches or smaller, with very few clams even a little larger?

Recall; recruits are defined as clams => 76 mm (3 inches); pre-recruits are < 76 mm (3 inches).

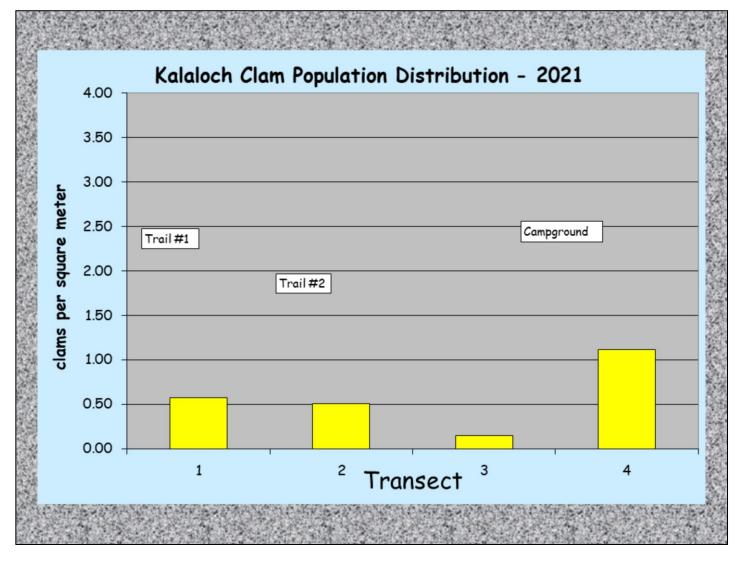
Because Kalaloch lies within the boundaries of the Olympic National Park, their staff works closely with WDFW staff in the management of the recreational fishery here. WDFW has the lead in the population assessment work. ONP has the lead in harvest monitoring and enforcing the recreational fishery. Both groups work together to set specific dates when harvest will occur on this beach.



This is the same data that we presented in slide 41, although only the Kalaloch historical population densities are included.



The number of recruit clams found at Kalaloch in July 2021 was once again very small. Those we found in our survey transects had an average size of just 2.1 inches. There were very few clams over 3 inches. However, similar to Mocrocks beach, we experienced a very large number of pre-recruit clams this summer. Because of that, we have no plans to pursue an opening on this beach in the near future.



The densities of recruit clams (those greater than 3 inches) remain very low on Kalaloch.

Co-Management With Coastal Tribes

- Share the resource and share the work
 ...complete joint stock assessments
 ...determine TACs jointly
- Sign Fishery Management Plans annually
- Different seasons for different reasons
 ...tribal C&S and or commercial seasons
 ...State recreational seasons
- Each group monitors their own fishery
 ...make individual harvest estimates / share data
 ...provide enforcement

As was mentioned earlier, WDFW works closely with two coastal tribes in the management razor clam populations.



The Quinault Indian Nation (QIN) shares the labor of the stock assessment work - with their own crews of biologists and technicians who also use the Pumped Area Method. Working side by side QIN and WDFW staff assess razor clam populations at Copalis, Mocrocks and Kalaloch. On each of these beaches half of the sample transects are completed by QIN staff and half by WDFW staff. The data is pooled and a joint population estimate is made.

At Kalaloch, the Hoh Tribe provides additional staff to assist in the assessment on that beach. Because there is no vehicle access on the Kalaloch beach – having extra people available to move the gear up and down trails to the beach is critical to the success of the work.

2007-08 INTERIM RAZOR CLAM MANAGEMENT AGREEMENT FOR COPALIS AND MOCROCKS BEACHES

ENTERED INTO BY THE STATE OF WASHINGTON AND QUINAULT INDIAN NATION

August 28, 2007

This agreement establishes principles, concepts, and procedures, which will govern the non-Indian and treaty tribal fisheries for razor clams at Copalis and Mocrocks Beaches.

1. EFFECTIVE DATE

This agreement is effective on August 28, 2007.

2. TERM

The term of this agreement is until August 27, 2008, unless superseded by another agreement.

Each year in August WDFW and the costal tribes sit down and discuss the population estimates and proposed total allowable catch (TAC) for the co-managed beaches; Copalis, Mocrocks and Kalaloch. The result of those discussion is a an agreed to Fishery Management Plan signed by policy representatives of each group that guides the management of the fisheries in the coming season.

	2021-22 TAC Share (clams)	Projected average daily harvest (clams)
Long Beach	8,659,225	45,000
Twin Harbors	3,411,778	20,000
Copalis	3,303,822	43,000
Mocrocks	1,968,909	26,000
Kalaloch	101,655	

This is a recap of the Total Allowable Catch that will guide WDFW during the 2021-22 season. We also list here our projected average daily catch, by beach. Note that the average daily catch includes days with large crowds, excellent weather and good digging success and days with fewer people or poorer success (usually due to bad weather). It can be tricky to project this number, and we find daily harvest goes down when we have more days to offer.



We are pleased to offer you a new video that should help new diggers learn how to dig razor clams. See it at: https://youtu.be/RBM9b5r6rMQ Or search You Tube for "Digging Razor Clams in Washington"

If you are one of our first time diggers we want to welcome you to this fun recreational activity that anyone can easily learn to do. After you've watch this video, and have additional questions, feel free to contact us at the email or phone numbers listed later in this document. Another good piece of advice, if you are on the beach and struggling to successfully dig clams, look around for an experienced digger and ask for advice. Most diggers are friendly and will be more than willing to give you some on-the-spot pointers. To you "old salts" who can dig a clam without blinking – consider offering some advice to those who might be new to razor clamming and look like they could use a few pointers.

Dig with your kids, not for them . . .

Razor clamming is a fun and easy-to-learn activity that draws generations of families and friends to the Washington coast each year.

We understand that children have varying abilities when it comes to handling digging equipment. Adults may assist kids, but kids need to actively participate in the entire process of digging and gathering razor clams.

Watch our YouTube video online to see an example of how to dig razor clams with kids: http://www.youtube.com/thewdfw



Also, please remember:

- Adults and youth age 15 and older need a license to dig razor clams; licenses are available at many local sporting goods retailers and online at wdfw.wa.gov;
- Everyone needs to dig his or her own limit, bring a separate container for his or her clams, and not dig more than the 15 clam limit;
- It is unlawful to dig for someone else or dig part of someone's limit, unless digging for a disabled harvester with a designated harvester card.
- You are required to keep the first 15 clams dug, regardless of size and condition. Wasting razor clams is against the law.

The Washington Department of Fish and Wildlife is asking for your help to ensure current and future generations continue to enjoy bountiful razor clam harvests.



For more on razor clam seasons, regulations, digging, and cooking your clams, visit WDFW's recreational razor clam website: http://wdfw.wa.gov/fishing/shellfish/razorclams/

We hope you and your family have a great time at the beach.



Still have questions about razor clam digging?
Call 360-249-4628



WDFW also
has a video
titled: "Razor
Clams in
Washington
Digging with
Kids"

Check it out at:

http://youtu.be/gl9p PparVk

Razor clamming is a fun and easy-to-learn activity that draws generations of families and friends to the Washington coast each year. We understand that children have varying abilities when it comes to handling digging equipment. Adults may assist kids, but kids need to actively participate in the entire process of digging and gathering razor clams. Check out the video at: http://youtu.be/gl9p_PparVk Also, please remember:

- Adults and youth age 15 and older need a license to dig razor clams; licenses are available at many local sporting goods retailers and online at wdfw.wa.gov;
- Everyone needs to dig his or her own limit, bring a separate container, and not dig more than the current clam limit;
- It is unlawful to dig for someone else or dig part of someone's limit, unless digging for a disabled harvester with a designated harvester card.
- You are required to keep the first 15 clams dug, regardless of size and condition. Wasting razor clams is against the law. The Washington Department of Fish and Wildlife is asking for your help to ensure current and future generations continue to enjoy bountiful razor clam harvests. For more information on razor clam seasons, regulations, digging, and cooking your clams, visit WDFW's recreational razor clam website: http://wdfw.wa.gov/fishing/shellfish/razorclams/

Washington 2021-22 Recreational Razor Clam Tentative* Fall Harvest dates

Page 1 of 6

*Pending final marine toxin test results

NOTE: open beaches vary by day. Please pay close attention to this list of dates and beaches open.

AM TIDES ONLY

Sept. 17, Friday, 4:30 A.M.; -0.4 feet; Long Beach, Twin Harbors, Mocrocks

Sept. 18, Saturday, 5:22 A.M.; -0.5 feet; Long Beach, Twin Harbors, Copalis

Sept. 19, Sunday, 6:06 A.M.; -0.6 feet; Long Beach, Twin Harbors, Mocrocks

Sept. 20, Monday, 6:45 A.M.; -0.5 feet; Long Beach, Twin Harbors, Copalis

Sept. 21, Tuesday, 7:21 A.M.; -0.2 feet; Long Beach, Twin Harbors, Mocrocks

Sept. 22, Wednesday, 7:54 A.M.; +0.3 feet; Long Beach, Twin Harbors, Copalis

PM TIDES ONLY

Sept. 23, Thursday, 8:58 P.M.; +0.3 feet; Long Beach, Twin Harbors, Mocrocks

Sept. 24, Friday, 9:36 P.M.; +0.4 feet; Long Beach, Twin Harbors, Copalis

Sept. 25, Saturday, 10:15 P.M.; 0.5 feet; Long Beach, Twin Harbors, Mocrocks

Page 1 of 6. These dates remain tentative until final marine toxin tests have been completed, generally 5 days before the opening is scheduled to occur. This is to ensure the clams you harvest are safe to eat.

Feed back WDFW has received over the last several years is that most clam diggers like the season structure we've been using that allows for a few days of digging – each month – on as many beaches as possible.

Many coastal businesses have also said that such a season structure helps them by drawing people to coastal communities during periods of the year when fewer people would normally visit.

A.M. TIDES ONLY:

Page 2 of 6

Oct. 3, Sunday, 4:52 A.M.; 0.2 feet; Long Beach, Twin Harbors, Copalis

Oct. 4, Monday, 5:33 A.M.; 0.0 feet; Long Beach, Twin Harbors, Mocrocks

Oct. 5, Tuesday, 6:12 A.M.; -0.1 feet; Long Beach, Twin Harbors, Copalis

P.M. TIDES ONLY:

Oct. 6, Wednesday, 7:20 P.M.; -0.3 feet; Long Beach, Twin Harbors, Mocrocks

Oct. 7, Thursday, 8:04 P.M.; -0.8 feet; Long Beach, Twin Harbors, Copalis

Oct. 8, Friday, 8:50 P.M.; -1.1 feet; Long Beach, Twin Harbors, Mocrocks

Oct. 9, Saturday, 9:38 P.M.; -1.1 feet; Long Beach, Twin Harbors, Copalis

Oct. 10, Sunday, 10:32 P.M.; -0.8 feet; Long Beach, Twin Harbors, Mocrocks

Oct. 11, Monday, 11:32 P.M.; -0.4 feet; Long Beach, Twin Harbors, Copalis

Oct. 19, Tuesday, 6:47 P.M.; 0.3 feet; Long Beach, Twin Harbors, Copalis

Oct. 20, Wednesday, 7:23 P.M.; 0.0 feet; Long Beach, Twin Harbors, Mocrocks

Oct. 21, Thursday, 7:58 P.M.; -0.1 feet; Long Beach, Twin Harbors, Copalis

Page 2 of 6. These dates remain tentative until final marine toxin tests have been completed, generally 5 days before the opening is scheduled to occur. This is to ensure the clams you harvest are safe to eat.

Feed back WDFW has received over the last several years is that most clam diggers like the season structure we've been using that allows for a few days of digging – each month – on as many beaches as possible.

Many coastal businesses have also said that such a season structure helps them by drawing people to coastal communities during periods of the year when fewer people would normally visit.

Oct. 22, Friday, 8:32 P.M.; -0.1 feet; Long Beach, Twin Harbors, Mocrocks Oct. 23, Saturday, 9:07 P.M.; 0.0 feet; Long Beach, Twin Harbors, Copalis Oct. 24, Sunday, 9:43 P.M.; +0.2 feet; Long Beach, Twin Harbors, Mocrocks Oct. 25, Monday, 10:25 P.M.; +0.5 feet; Long Beach, Twin Harbors, Copalis

Nov. 3, Wednesday, 6:16 P.M.; -0.3 feet; Long Beach, Twin Harbors, Mocrocks Nov. 4, Thursday, 7:01 P.M.; -1.1 feet; Long Beach, Twin Harbors, Copalis Nov. 5, Friday, 7:46 P.M.; -1.6 feet; Long Beach, Twin Harbors, Mocrocks Nov. 6, Saturday, 8:33 P.M.; -1.8 feet; Long Beach, Twin Harbors, Copalis SWITCH TO STANDARD TIME

Nov. 7, Sunday, 8:23 P.M.; -1.6 feet; Long Beach, Twin Harbors, Mocrocks
Nov. 8, Monday, 9:16 P.M.; -1.2 feet; Long Beach, Twin Harbors, Copalis
Nov. 9, Tuesday, 10:13 P.M.; -0.6 feet; Long Beach, Twin Harbors, Mocrocks
Nov. 10, Wednesday, 11:16 P.M.; 0.0 feet; Long Beach, Twin Harbors, Copalis

Page 3 of 6

Page 3 of 6. These dates remain tentative until final marine toxin tests have been completed, generally 5 days before the opening is scheduled to occur. This is to ensure the clams you harvest are safe to eat.

Feed back WDFW has received over the last several years is that most clam diggers like the season structure we've been using that allows for a few days of digging – each month – on as many beaches as possible.

Many coastal businesses have also said that such a season structure helps them by drawing people to coastal communities during periods of the year when fewer people would normally visit.

Nov. 16, Tuesday, 4:50 P.M.; 0.5 feet; Long Beach, Twin Harbors, Copalis Nov. 17, Wednesday, 5:28 P.M.; 0.1 feet; Long Beach, Twin Harbors, Mocrocks

Nov. 18, Thursday, 6:03 P.M.; -0.2 feet; Long Beach, Twin Harbors, Copalis

Nov. 19, Friday, 6:37 P.M.; -0.3 feet; Long Beach, Twin Harbors, Mocrocks

Nov. 20, Saturday, 7:10 P.M.; -0.3 feet; Long Beach, Twin Harbors, Copalis

Nov. 21, Sunday, 7:44 P.M.; -0.2 feet; Long Beach, Twin Harbors, Mocrocks

Nov. 22, Monday, 8:21 P.M.; 0.0 feet; Long Beach, Twin Harbors, Copalis

Nov. 23, Tuesday, 9:00 PM +0.2 feet; Long Beach, Twin Harbors, Mocrocks

Nov. 24, Wednesday, 9:43 P.M.; +0.5 feet; Long Beach, Twin Harbors, Copalis

Page 4 of 6. These dates remain tentative until final marine toxin tests have been completed, generally 5 days before the opening is scheduled to occur. This is to ensure the clams you harvest are safe to eat.

Feed back WDFW has received over the last several years is that most clam diggers like the season structure we've been using that allows for a few days of digging – each month – on as many beaches as possible.

Many coastal businesses have also said that such a season structure helps them by drawing people to coastal communities during periods of the year when fewer people would normally visit.

Dec. 1, Wednesday, 4:09 P.M.; +0.1 feet; Long Beach, Twin Harbors, Copalis

Dec. 2, Thursday, 4:58 P.M.; -0.8 feet; Long Beach, Twin Harbors, Mocrocks

Dec. 3, Friday, 5:45 P.M.; -1.5 feet; Long Beach, Twin Harbors, Copalis

Dec. 4, Saturday, 6:32 P.M.; -1.9 feet; Long Beach, Twin Harbors, Mocrocks

Dec. 5, Sunday, 7:20 P.M.; -2.0 feet; Long Beach, Twin Harbors, Copalis

Dec. 6, Monday, 8:09 P.M.; -1.7 feet; Long Beach, Twin Harbors, Mocrocks

Dec. 7, Tuesday, 8:59 P.M.; -1.2 feet; Long Beach, Twin Harbors, Copalis

Dec. 8, Wednesday, 9:51 P.M.; -0.6 feet; Long Beach, Twin Harbors, Mocrocks

Dec. 9, Thursday, 10:45 P.M.; +0.1 feet; Long Beach, Twin Harbors, Copalis

Page 5 of 6. These dates remain tentative until final marine toxin tests have been completed, generally 5 days before the opening is scheduled to occur. This is to ensure the clams you harvest are safe to eat.

Feed back WDFW has received over the last several years is that most clam diggers like the season structure we've been using that allows for a few days of digging – each month – on as many beaches as possible.

Many coastal businesses have also said that such a season structure helps them by drawing people to coastal communities during periods of the year when fewer people would normally visit.

Dec. 15, Wednesday, 4:28 P.M.; +0.6 feet; Long Beach, Twin Harbors, Mocrocks

Dec. 16, Thursday, 5:07 P.M.; +0.1 feet; Long Beach, Twin Harbors, Copalis

Dec. 17, Friday, 5:43 P.M.; -0.2 feet; Long Beach, Twin Harbors, Mocrocks

Dec. 18, Saturday, 6:18 P.M.; -0.3 feet; Long Beach, Twin Harbors, Copalis

Dec. 19, Sunday, 6:52 P.M.; -0.4 feet; Long Beach, Twin Harbors, Mocrocks

Dec. 20, Monday, 7:27 P.M.; -0.3 feet; Long Beach, Twin Harbors, Copalis

Dec. 21, Tuesday, 8:02 P.M.; -0.2 feet; Long Beach, Twin Harbors, Mocrocks

Dec. 22, Wednesday, 8:38 P.M.; -0.1 feet; Long Beach, Twin Harbors, Copalis

Dec. 23, Thursday, 9:16 P.M.; +0.2 feet; Long Beach, Twin Harbors, Mocrocks

Dec. 30, Thursday, 3:49 P.M.; -0.1 feet; Long Beach, Twin Harbors, Mocrocks

Dec. 31, Friday, 4:42 P.M.; -0.9 feet; Long Beach, Twin Harbors, Copalis (HAPPY NEW YEAR!)

Page 6 of 6

Page 6 of 6. These dates remain tentative until final marine toxin tests have been completed, generally 5 days before the opening is scheduled to occur. This is to ensure the clams you harvest are safe to eat.

Feed back WDFW has received over the last several years is that most clam diggers like the season structure we've been using that allows for a few days of digging – each month – on as many beaches as possible.

Many coastal businesses have also said that such a season structure helps them by drawing people to coastal communities during periods of the year when fewer people would normally visit.

What do you think? Feel free to email your comments and suggestions o razorclams@dfw.wa.gov

Thank you for taking the time to review this presentation. We are interested in your opinions regarding our management of the razor clam resource and specifically any suggestions or comments you have on the way we might structure the remaining dates for 2019-20 season.

Email your comments to : razorclams@dfw.wa.gov

To be added to our e-mail update list, please send an email request to: razorclams@dfw.wa.gov

Below is an excerpt of a message sent out to this list;

On Apr 4, 2017, at 3:44 PM, Ayres, Daniel L (DFW) Daniel.Ayres@dfw.wa.gov wrote:

You are receiving this message because you have expressed interest in Washington State's recreational razor clam fishery. If you do not wish to receive future messages, please reply by return e-mail.

SEASON UPDATE: We are happy to be able to finally include Long Beach in a razor clam opener. Not wanting to delay any longer than needed, Long Beach joins Twin Harbors in opening tomorrow (4/12). Copalis and Mocrocks will also open as previously scheduled. See the details below.

- April 12, Wednesday, 8:08 a.m., 0.0 feet; Twin Harbors, Long Beach
- April 13, Thursday, 8:43 a.m., 0.0 feet; Twin Harbors, Copalis, Long Beach
- April 14, Friday, 9:18 a.m., 0.1 feet; Twin Harbors, Mocrocks, Long Beach
- April 15, Saturday, 9:55 a.m., 0.3 feet; Twin Harbors, Copalis, Long Beach
- April 16 Sunday 10:36 a.m. 0.5 feet: Twin Harbors, Mocrocks, London

beach must test under the action level (20 ppm for domoic acid; 80 $\mu g/100g$ for PSP; and 16 $\mu g/100g$ for DSP) on both of the two required sample collections.

Note that in all of these samples; only razor clam meat tissue is tested.

The following samples collected on April 9, 2017


Long Beach Area E (north):

- domoic acid = 10 ppm
- PSP = < 38 μg/100g
- DSP = none detected

Long Beach Area OY (middle):

- domoic acid = 9 ppm
- PSP = < 38 μg/100g
- DSP = none detected

You may be interested to know that we maintain an email distribution list for anyone specifically interested in razor clam related issues. The periodic updates sent out using this list include information on season openers, marine toxin levels and other pertinent topics. If you are interested in having your email address added to this list, please let us know by sending an email request to: razorclams@dfw.wa.gov



Thanks again for visiting this presentation!

Dan L. Ayres
Coastal Shellfish Manager
Washington State Department of Fish and Wildlife
Region Six
48 Devonshire Road
Montesano, WA 98563 USA

Telephone: 360-249-4628 (ext. 209)

Daniel. Ayres@dfw.wa.gov